Sunshine Utilities

10230 E. Hwy. 25 · Belleview, FL 34420-5531 Office (352) 347-8228 · Fax (352) 347-6915

DEPOSIT

DATE

D781 MAY 271998

MAY 26, 1998

* 7

DIRECTOR, DIVISION OF RECORDS AND REPORTING FLORIDA PUBLIC SERVICE COMMISSION 2540 SHUMARD OAK BOULEVARD TALLAHASSEE, FL 32399-0850

980543-WU

RE: CERTIFICATE AMENDMENT

TO WHOM IT MAY CONCERN,

PLEASE FIND ENCLOSED, THE APPLICATION TO AMEND WATER CERTIFICATE 363-W AND THE REQUIRED DOCUMENTS.

IF THERE ARE ANY QUESTIONS PLEASE CALL OR WRITE ME AT THE ABOVE PHONE NUMBER AND ADDRESS.

SINØERELY,

KIMBERLY STONE SECRETARY/MANAGER

SERVICE COMMISSION SERVICE COMMISSION 98 NAY 28 AN 8: 49 MAIL ROOM

DOCUMENT NUMBER-DATE

05799 MAY 28 8

FPSC-RECORDS/REPORTING

Sunshine Utilities

10230 E. Hwy. 25 · Belleview, FL 34420-5531 Office (352) 347-8228 · Fax (352) 347-6915

DEPOSIT

DATE

D781 🚸 MAY 2 7 1998

MAY 26, 1998

DIRECTOR, DIVISION OF RECORDS AND REPORTING FLORIDA PUBLIC SERVICE COMMISSION 2540 SHUMARD OAK BOULEVARD TALLAHASSEE, FL 32399-0850

980543-WU

TO WHOM IT MAY CONCERN,

CERTIFICATE AMENDMENT

THE APPLICATION TO WATER AMEND FIND ENCLOSED, PLEASE CERTIFICATE 363-W AND THE REQUIRED DOCUMENTS.

QUESTIONS PLEASE CALL OR WRITE ME AT THE THERE ARE ANY IF ABOVE PHONE NUMBER AND ADDRESS.

SINGERELY,

RE:

KIMBERLY STONE SECRETARY/MANAGER

TPSC-RECORDS/REPORTING

MAY 28 89

5799

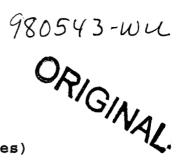
 \bigcirc

DOCUMENT NUMBER-DATE



	SUNSHINE UTILITIES OF CENTRAL FL, INC. 10230 S.E. CTY HWY. 25 BELLEVIEW, FL 34420 PHONE (352) 347-8228		SUN BANK OF NORTH CENTRAL FLORIDA OCALA, FL 34478 63-72/631 806	21183
ΡΑΥ	\$100** DOLLARS AND	0** CENTS	DATE	AMOUNT
			05/26/98	\$100.00
TOTHE	\rightarrow			SUNSHINE UTILITIES
ORDER	FLORIDA PUBLIC SERVICE 2540 SHUMARD OAK BLVD TALLAHASSEE, FL 32399-0850		Lomber	

#021183# #063100727#0806000015846# [/]



APPLICATION FOR AMENDMENT OF CERTIFICATE (EXTENSION OR DELETION)

(Pursuant to Section 367.045, Florida Statutes)

To: Director, Division of Records and Reporting Florida Public Service Commission Tallahassee, Florida 32399-0850

The undersigned hereby makes application for amendment of Water Certificate No. 363-W and/or Wastewater Certificate No. N/A to ADD (add or delete) territory located in _______ Marion County, Florida, and submits the follo _____ County, Florida, and submits the following information:

PART I APPLICANT INFORMATION

A) The full name (as it appears on the certificate), address and telephone number of the applicant:

Sunshine Utilities of Central Florida, Inc.

Name of utility

(352) 347-8228	(352))347-6915
Phone No.	Fax No.

10230 E HWY 25

Office street address

Belleview	FL	34420	
City	State	Zip Code	

N/A

Mailing address if different from street address

N/A

Internet address if applicable

The name, address and telephone number of the person to B) contact concerning this application:

Kinberly Stone		(352 347-	8228
Name		Phone No.	
10230 E HWY 25			
Street address			
Belleview,	FL	34420	
City	State	Zip Code	

PSC/WAW 8 (Rev. 8/95)

DOCUMENT NUMBER-DATE

05799 MAY 28 g

FPSC-RECORDS/REPORTING

(5) If the utility is requesting a deletion of territory, provide the number of current active connections within the territory to be deleted.

N/A

(6) Exhibit <u>e</u> - Evidence the utility owns the land where the water facilities that will serve the proposed territory are, or will be, located. If the utility does not own the land, a copy of the agreement, such as a 99-year lease, which provides for the long term continuous use of the land. The Commission may consider a written easement or other cost-effective alternative.

B) WASTEWATER

- Exhibit <u>N/A</u> A statement describing the capacity of the existing lines, the capacity of the existing treatment and disposal facilities, and the design capacity of the proposed extension.
- (2) Exhibit ______ The numbers and dates of any construction or operating permits issued by the Department of Environmental Protection for the system proposed to be expanded.
- (3) Exhibit N/A If the utility is planning to build a new wastewater treatment plant, or upgrade an existing plant to serve the proposed territory, provide a written description of the proposed method(s) of effluent disposal.
- (4) Exhibit <u>N/A</u> If (3) above does not include effluent disposal by means of reuse, provide a statement that describes with particularity the reasons for not using reuse.
- (5) Exhibit N/A A description of the types of customers anticipated to be served by the extension, i.e., single family homes, mobile homes, duplexes, golf course, clubhouse, commercial, etc.
- (6) If the utility is requesting a deletion of territory, provide the number of current active connections within the territory to be deleted.

N/A

C) SYSTEM MAPS

k − 5 k − 6 − 6 g * k − 2 − 6

> Exhibit $____$ - One copy of detailed map(s) showing proposed lines and facilities and the territory proposed to be served. Map(s) shall be of sufficient scale and detail to enable correlation with a description of the territory proposed to be served. Provide separate maps for water and wastewater systems.

PART VI NOTICE OF ACTUAL APPLICATION

- A) Exhibit _____ An affidavit that the notice of actual application was given in accordance with Section 367.045(1)(a), Florida Statutes, and Rule 25-30.030, Florida Administrative Code, by regular mail to the following:
 - the governing body of the municipality, county, or counties in which the system or the territory proposed to be served is located;
 - (2) the privately owned water and wastewater utilities that hold a certificate granted by the Public Service Commission and are located within the county in which the territory proposed to be served is located;
 - (3) if any portion of the proposed territory is within one mile of a county boundary, the utility shall notice the privately owned utilities located in the bordering counties that hold a certificate granted by the Commission;
 - (4) the regional planning council;
 - (5) the Office of Public Counsel;
 - (6) the Public Service Commission's Director of Records and Reporting;
 - (7) the appropriate regional office of the Department of Environmental Protection; and
 - (8) the appropriate water management district.

Copies of the Notice and a list of entities noticed shall accompany the affidavit. THIS MAY BE A LATE-FILED EXHIBIT

PART II <u>NEED FOR SERVICE</u>

A) EXHIBIT <u>1</u>___

SUNSHINE UTILITIES IS ATTEMPTING TO MEET A POTENTIAL GROWTH DEMAND. ALSO, A SMALL SUBDIVISION, EVANS ACRES IS BEING DEVELOPED THAT WILL BE VERY CLOSE TO THE OAKHAVEN SUBDIVISION WE NOW SERVICE.

- B) EXHIBIT N/A
- C) EXHIBIT _2____

THE WATER TO BE PROVIDED TO EVANS ACRES AND ANY OTHER POTENTIAL CUSTOMER WILL BE CONSISTENT WITH THE WATER SECTIONS OF THE LOCAL COMPREHENSIVE PLAN.

PART III SYSTEM INFORMATION

- A) <u>WATER</u>
 - 1) EXHIBIT _____

THE WATER TO BE PROVIDED WILL BE POTABLE.

2) EXHIBIT _____

THE AVERAGE GALLONS PER DAY IS - 27,424, THE MAX DAY DESIGN CAPACITY IS .288 MILLION GALLONS PER DAY

3) EXHIBIT <u>C</u>

WC-42-2066 - 7-29-83

d 4) EXHIBIT _____

SINGLE FAMILY HOMES

- 5) EXHIBIT <u>N/A</u>
- 6) EXHIBIT _____

Exhibit - 061698		<u>ор</u>	
45. WARRANTY DEED		ΒΰΰR () ().	AMCO FORM 33
IFROM CORPORATION		mate	
Inis Wartaniy Dee Millwood Oaks Corpor	ed Made and executed the RATION	jU day₀∫ August	A. D. 19 83 by
<u> </u>		rida , and having	its principal place of
RICORD AND RITURN TO postallice address is	3231 S.E. 45th Stree	t, Ocala, Florida 3267	1
hereinafter called the grav (Moverer and h the barry lead		re" include all the parties to this inst is, and the successors and assigns of co	ument and processions)
Witnesselh: That	the grantor, for and in cons ceipt whereof is hereby ackno	ideration of the sum of S], nucledged, by these presents do nuce, all that certain land situ	0.00 and other rs grant, bargatn, sell,
Lot 1, Block A, OAK 21, of the public r	HAVEN, as per plat the cords of Marion Count	ereof recorded in Plat y, Florida.	Book V, page
	no (15) = 0.0,45		DEC 29 2 DA PH
And the grantor her simple; that it has good r	ight and lawful authority to d and will defend the same	simple forever. inice that it is lawfully seize sell and convey satd land; th against the lawful claims of a	at it hereby fully war-
1 i 1			
(CORPORATE SEAL)		hereof the grantor has co , and its corporate seal to be , duly authorized, the day and ;	
ATTEST:	Secretary	MILLWOOD OAKS CORPOR	ATION
Signed, sealed and delivera	ed in the presence of:	By James M. Smith	MULA
1 · · · ·	1	authorized in the State and County afor	ruid to take atknowledgemean,
well known to me to be the	President and	respectively of the	corporation named as greater
under authority duly vested in them	y severally acknowledged everyting the : i by said eneporation and that the seat rial seal in the County and State last	allived thereto is the true corporate mail	numers berts and relations of sud corporation. IGUST . A D 19 83
		Motary Public - St	Shapell

DEC

23

PART IV FINANCIAL AND TECHNICAL INFORMATION

A) EXHIBIT 1

•

SUNSHINE UTILITIES HAS ALWAYS MET THE REQUIREMENTS SET BY THE FLORIDA DEPARTMENT OF ENVIRONMENTAL PROTECTION AND THE FLORIDA PUBLIC SERVICE COMMISSION TO PROVIDE THE BEST SERVICE POSSIBLE.

ANNUAL REPORTS STATING SUNSHINE UTILITIES FINANCIAL SITUATION HAVE BEEN FILED WITH THE COMMISSION.

B) EXHIBIT ____

THIS PROJECT WILL NOT BE FINANCED AND SHOULD HAVE NO IMPACT ON THE CAPITAL STRUCTURE

C) EXHIBIT 3

ORDER NUMBER PSC-94-0738-FOF-WU EFFECTIVE JULY 22, 1994 IS THE MOST RECENT ORDER ISSUED TO ESTABLISH RATES FOR SUNSHINE UTILITIES. EFFECTIVE SEPTEMBER 13, 1997, WE HAD A PRICE INDEX RATE ADJUSTMENT, AUTHORITY NUMBER WS-97-0125.

D) EXHIBIT ____

THE EXTENSION WILL HAVE NO SUBSTANTIAL IMPACT ON THE MONTHLY RATES AND SERVICE AVAILABILITY CHARGES.

PART V TERRITORY DESCRIPTIONS AND MAPS

A) EXHIBIT 1

•

SECTION 25 TOWNSHIP 14 SOUTH RANGE 21 EAST

THE SE 1/4 OF THE SW 1/4 OF SAID SECTION 25

SECTION 36 TOWNSHIP 14 SOUTH RANGE 21 EAST

THE NE 1/4 OF THE NE 1/4 OF THE NW 1/4 AND THE W 1/2 OF THE NE 1/4 AND THE E 1/2 OF THE E 1/2 OF THE NW 1/4 OF SAID SECTION 36

AND

BEGINNING AT THE SE CORNER OF SECTION 36 THENCE W 1330' THENCE N 0*7'W 2658.7' THENCE S 89*10'W 1331.9' THENCE S 0*14' E 2639.7' THENCE S 3*27' E 689' THENCE N 89*46'E 2615.3' THENCE N 0* 1'W 617.7' TO P.O.B.

PART VI NOTICE_OF_ACTUAL_APPLICATION

• • •

THE REQUIRED AFFIDAVITS WILL BE LATE - FILED EXHIBITS

PART VIII TARIFF AND ANNUAL REPORTS

- A) Exhibit <u>1</u> An affidavit that the utility has tariffs and annual reports on file with the Commission.
- B) Exhibit la & lb The original and two copies of proposed revisions to the utility's tariff(s) to incorporate the proposed change to the certificated territory. Please refer to Rules 25-9.009 and 25-9.010, Florida Administrative Code, regarding page numbering of tariff sheets before preparing the tariff revisions. (The rules and sample tariff sheets are attached.)

PART IX AFFIDAVIT

Kimberly Stone (applicant) do solemnly swear or affirm that the facts stated in the foregoing application and all exhibits attached thereto are true and correct and that said statements of fact thereto constitute a complete statement of the matter to which it relates.

BY: Applicant's Signature

Kimberly Stone	3		
Applicant's	Name	(Typed)	
Secretary/Trea	asurer		

Applicant's Title

Subscribed a	nd sworn to	before me this	- 310 LV	of
may	19	<u>.s</u> .		
			\sim	
		Nota	ry Public	- Jab
			- 67 8	JANE M. ROP
			The	CERCE EXPIRES AUG 25, 2000

* If the applicant is a corporation, the affidavit must be made by the president or other officer authorized by the by-laws of the corporation to act for it. If the applicant is a partnership or association, a member of the organization authorized to make such affidavit shall execute same.



PART VIII TARIFF AND ANNUAL REPORTS

SWORN TO AND SUBSCRIBED BEFORE ME THIS <u>2612</u> DAY OF ______, 19 ____, who is personally known to ME.

NOTARY PUBLIC, STATE OF FLORIDA

MY COMMISSION EXPIRES:





Certificate Number 363 - W

Upon consideration of the record it is hereby ORDERED that authority be and is hereby granted to:

SUNSHINE UTILITIES OF CENTRAL FLORIDA, INC.

Whose mailing address is:

10230 S.E. Highway 25 Belleview, FL 34420 (Marion County)

to provide water service in accordance with the provision of Chapter 367, Florida Statutes, the Rules, Regulations and Orders of this Commission in the territory described by the Orders of this Commission.

This Certificate shall remain in force and effect until suspended, cancelled or revoked by Orders of this Commission.

ORDER 11138 ORDER 11680 ORDER 14206 ORDER 14978 ORDER 15296 ORDER 17161 ORDER 17733 ORDER 18081 ORDER 20707 ORDER 22239 ORDER PSC-98-0385-FOF-WU

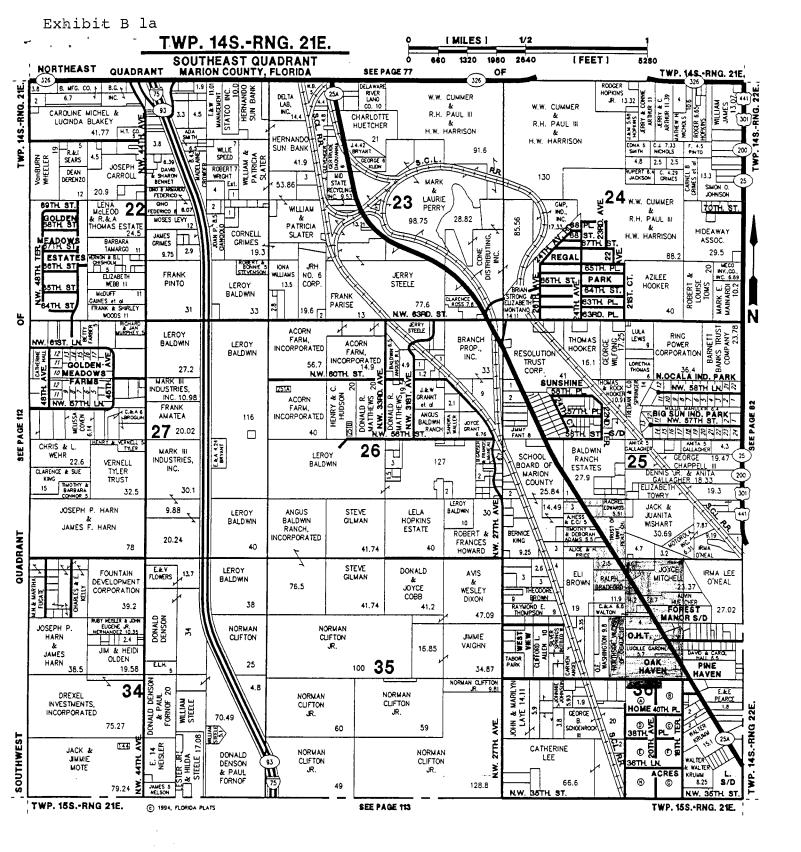
112 12

DOCKET 810386-W (MC) DOCKET 820367-W, 820408-W, 820409-W DOCKET 840087-WU DOCKET 840089-WU DOCKET 850280-WU DOCKET 861526-WU DOCKET 870181-WU DOCKET 860724-WU DOCKET 880907-WU DOCKET 891177-WU DOCKET 971297-WU

BY ORDER OF THE FLORIDA PUBLIC SERVICE COMMISSION

Director

Division of Records and Reporting



PORTION TO BE VACATED for proposed "Evans Acres"

STATE OF FURIDA JOUNTY of MARIN 355

The unsursigned Corporation, which is duly organized uncer the lines of the State of Fishias and the amors of the real estate State and included in this play do hereby buttorize the same is an recorded in the public records of Marian County, Florias, and do hereby dedicate to the paths and to the purchasers of property therein all street actions and public pieces shown on soid plat, except only in such instances as it may plainly appear from and by said plat, that such places are reserved, and does nervely warrant that it is the owner of the said graperty induded in and silvate in soid plat with full authority to authorize the record of the plat thereof, and to execute this dedication

In witness whereas said corporation has caused its name to be hereinto subscribed and its carporate seat offixed by its undersigned officials hereinto duly authorized by its board of Directors

Attest: Secretary By the Prosperate Co.

STATE of FLORIDA COUNTY of MARION 55

Ъ

Щ

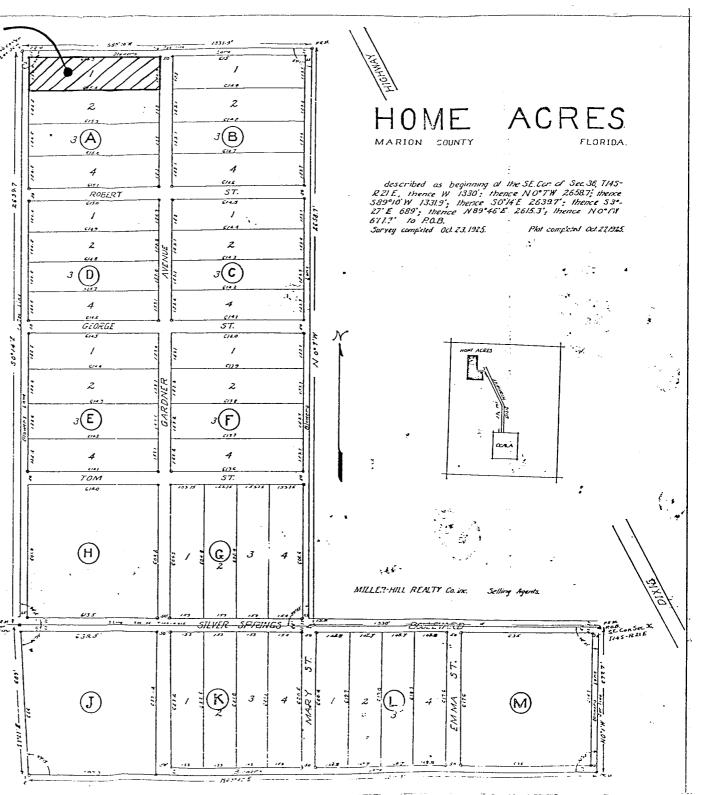
μ

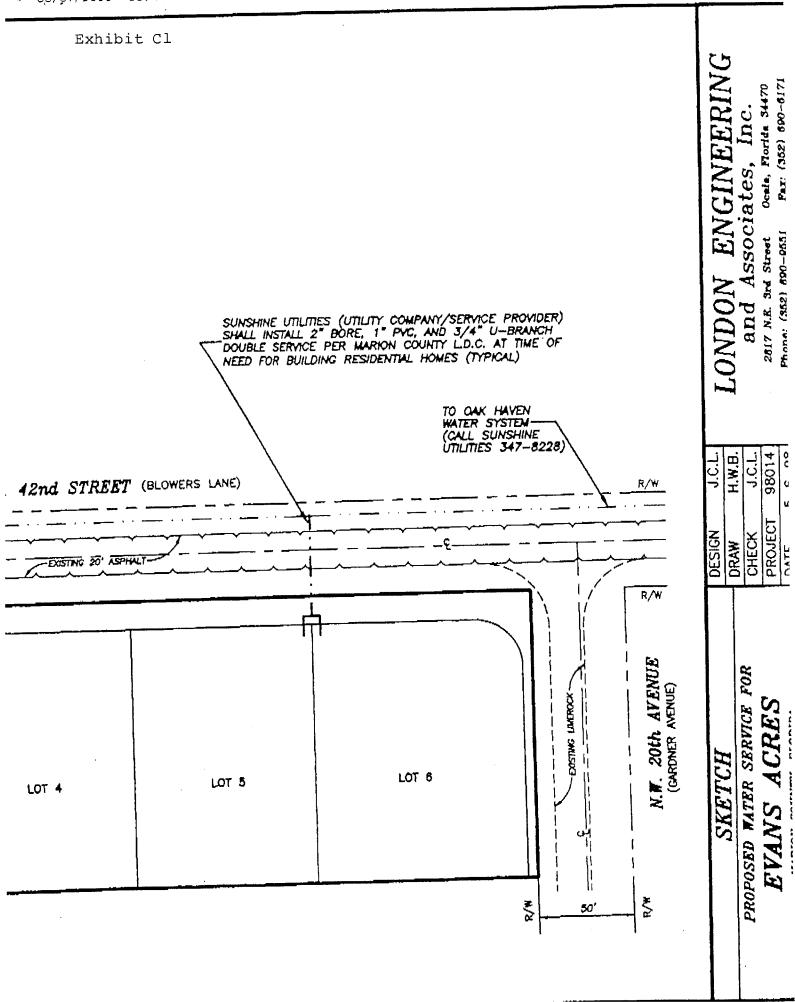
Exhibi

Notory Postic My commission expression 1124 1929

This cortifies that this plat was presented to the Evend of County Commissioners of Marion County, Parida and approved by them for record on the S. day of 1925 Attest - Cher. Chairmon

> PRAS I OF BOOK SUPPERS. Second State Second





LONDON ENGINEERING

B) EXHIBIT <u>1</u> a

FIFTH REVISED SHEET NO. 3.0 CANCELS FOURTH REVISED SHEET NO. 3.0

WATER TARIFF

NAME OF COMPANY <u>SUNSHINE UTILITIES OF CENTRAL FLORIDA, INC.</u>

TERRITORY_SERVED

<u>CERTIFICATE_NUMBER</u> - 363 W

<u>COUNTY</u> - MARION

COMMISSION ORDER(S) APPROVING TERRITORY SERVED -

<u>ORDER_NUMBER</u>	DATE_ISSUED	DOCKET_NUMBER	<u>FILING_TYPE</u>
11138	09/03/82	810386-(MC)	ORIGINAL CERTIFICATE
11680	03/07/83	820367-W	AMENDMENT
11680	03/07/83	820408-W	TRANSFER
11680	03/07/83	820409-W	TRANSFER
14206	03/21/85	840087-WU	AMENDMENT
14978	09/20/85	840089-WU	AMENDMENT
15296	10/25/85	850280-WU	AMENDMENT
17161	02/06/87	861526-WU	AMENDMENT
17733	06/22/87	870181-WU	TRANSFER
18081	09/01/87	860724-WU	AMENDMENT
20707	02/06/89	880907-WU	TRANSFER
22239	11/29/89	891177-WU	NAME CHANGE
PSC-98-0385-FOF-WU	03/11/98	971297-WI	AMENDMENT
		980543-WU	AMENDMENT

<u>JAMES_H_HODGES</u> ISSUING OFFICER

PRESIDENT TITLE

т

0

B)EXHIBIT_1 6_

• • • • • • • • • •

SECOND REVISED SHEET NO. 3.5 CANCELS FIRST REVISED SHEET NO. 3.5

NAME OF COMPANY <u>SUNSHINE UTILITIES OF CENTRAL FLORIDA, INC.</u> WATER TARIFF

(CONTINUED FROM SHEET NO. 3.4)

<u>SECTION 32</u> <u>OCKLAWAHA</u> The Southwest 1/4 of the Southeast 1/4 and the Southeast 1/4 of the Southwest 1/4 of said Section 32.

<u>SECTION 32 TOWNSHIP 16 S RANGE 23 E</u> BELLEVIEW OAKS I & II

The East 1/2 of the Southeast 1/4 of the Northwest 1/4 and the West 1/2 of the Southwest 1/4 of the Northeast 1/4 and the South 1/2 of the Northwest 1/4 of the Northwest 1/4 of said Section 32.

AND

The West 1/2 of the Northwest 1/4 of the Northeast 1/4 (ying South of U.S. 441 Alternate, except the West 210 feet and the West 1/2 of the Southwest 1/4 of the Northeast 1/4 and the East 1/2 of the Southeast 1/4 of the Northeast 1/4 and the Total Southwest 1/4 except that part of County Road 25A.

<u>SECTION 36 TOWNSHIP 14 S RANGE 21 E</u> <u>OAKHAVEN</u>

THE NE 1/4 of the NE 1/4 of the NW 1/4 of and the W 1/2 of the NE 1/4 and the E 1/2 of the E 1/2 of the NW 1/4 of said SECTION 36

And

Beginning at the SE corner of SECTION 36 thence W 1330' thence N 0*7'W 2658.7' thence S 89*10'W 1331.9' thence S 0*14' E 2639.7' thence S 3*27' E 689' thence N 89*46'E 2615.3' thence N 0* 1' W 617.7' TO P.O.B.

<u>SECTION 25 TOWNSHIP 14 SOUTH RANGE 21 EAST</u> <u>OAKHAVEN</u>

THE SE 1/4 of the SW 1/4 OF SECTION 25

JAMES H. HODGES ISSUING OFFICER

<u>PRESIDENT</u> OFFICER

(Continued to Sheet No. 3.6)