

LAW OFFICES

JANEBL ADE LINDAR AYCOCK W O ØIRCHFIELD TIMOTHYA BURLEIGH JASONE CAMPBELL CHARLEBL CRANFORD SIEPHEN H DURANT T WILLIAM GLOCKER MICHAELE GOODBREAD JR STEPHEN O HALKER SHARON ROBERTS HENDERBON MARTIN, ADE, BIRCHFIELD & MICKLER, P.A. ONE INDEPENDENT DRIVE - SUITE 3000 JACKSONVILLE, FLORIDA 32202

> MAILING ADDRESS POST OFFICE BOR 59 JACKSONVILLE FLORIDA 12701

TELEPHONE (904) 354 2050. TELECOPIER (904) 354-5842

September 17, 1998

BARBARA CHRISTIE JOHNSTON MTRA LOUGHRAN RALPH H MARTIN ROBERT O MICHER JEANNE M MICLER JOHN D MICTON JR JANEEA NOLAN II DANIEL & HUNN JR BI OTTO SCHILDBERG MICHAEL D WHALEN GARTL WIRKINGON

L PETER JOHNSON -- 942 -988-

FEDERAL EXPRESS

Ms. Blanca Bayo, Director Department of Records & Reporting Florida Public Service Commission 2540 Shumard Oak Boulevard Tallahassee, FL 32399-0850

> Re: Docket No. 980776-WS - Application for amendment of Certificate Nos. 236-W and 179-S to extend, delete, and correct service area in Nassau County by United Water Florida Inc. ("Application")

Dear Ms. Bayo:

iC⊧ E^

FI

AF

Ν.

TE

A'.

E+,

111

 $\mathbb{P}^{\mathbb{N}}$

CH EC

iTH

. L

The following is United Water Florida Inc.'s ("United Water Florida") response to the July 23, 1998, deficiency letter by the Staff of the Florida Public Service Commission ("Commission"):

Item 1. Warranty Deed

Copies of two (2) quit claim deeds in connection with the transfer of the assets of Sunray Utilities - Nassau, Inc. ("Sunray"), to United Water Florida are enclosed. As I explained to Samantha McRae, staff attorney for the Commission, the quit claim deeds were included to illustrate that United Water Florida also received deeds with "catch-all" transfer provisions in addition to the warranty deeds for the plant sites.

With respect to the use of the name "Jacksonville Suburban Utilities Corporation", please review Order PSC-95-0604-FOF-WS, Docket No. 950386-WS, in which the Commission acknowledged the change in the company's name from Jacksonville Suburban Utilities Corporation to United Water Florida Inc. Accordingly, United Water Florida has provided the proper proof for Item 1.

Item 2. Notice of Application

While United Water Florida typically includes the date of a mailed notice at the end of the notice, United Water Florida included the date in the first paragraph of the mailed notice as requested by Staff. Of course, the date of a published notice is the date of the publication in the

DOCUMENT NUMBER-DATE

10331 SEP 18 8

FFDD-BECUPUS/REPORTING

Ms. Blanca Bayo September 17, 1998 Page 2

. .

newspaper, therefore, United Water Florida will not include a date in the published notice. United Water Florida has made the revisions to the last paragraph of the Notice as requested by Staff, but the first paragraph is correct and has not been revised except for the information as to the date of the notice.

United Water Florida has mailed the Notice to the entities on the list provided by Staff, however, United Water Florida does not intended to main the notices "to all customers of record pursuant to Rule 25-30.030(6), Florida Administrative Code." Rule 25-30.030(6), Florida Rule 25-30.030(6), Florida Administrative Code." Rule 25-30.030(6), Florida Rule

(b)ecause the deletion of service area only will result in the elimination of duplications in legal descriptions of service area and not an actual reduction in territory served, there will not be a deletion of an area with current active connections or an adverse effect on the ability of any customer or potential customer in the Combined Service Area to receive water and wastewater service.

In other words, there is no system (or any customers) being deleted. The rule does not require mailing of notices to customers for extensions or corrections of service areas. Therefore, no notice of this Application is required to be sent to customers. I confirmed that no notice should be sent to the customers with Ms. McRae on September 4, 1998. The notice is scheduled to be published on September 17, 1998.

Item 3. DEP Permits

Rule 25-30.036(3)(k), Florida Administrative Code, requires numbers and dates of any permits issued for the <u>proposed</u> system by the Florida Department of Environmental Protection ("DEP"). As set forth in Paragraph 14 of the Application, "because United Water Florida has an <u>existing</u> utility system in Nassau County, there are no current DEP permits for <u>proposed</u> systems." However, United Water Florida provided the numbers and dates of its DEP permits for its treatment facilities in Exhibits A-7 and A-8. United Water Florida obtained two (2) DEP permits for the extension of lines to the DOT Project defined in Paragraph 23 of the Application. The DEP Permits for the DOT Project are numbers 0003013-005-DWC and 0003013-006-DWC, issued on March 12, 1998, and March 19, 1998.

Ms. Blanca Bayo September 17, 1998 Page 3

Item 4. Other Service Providers

Contrary to the statement in the deficiency letter, Section 367.045(2)(b), Florida Statutes, does not state that "the utility should submit a statement pertaining to the existence or nonexistence of service from other sources within the geographical area that the applicant seeks to delete or add." Section 367.045(2)(b), Florida Statutes, requires the utility company to "[p]rovide all information required by rule or order of the commission, which information may include ... the existence or nonexistence of service from other sources within geographical proximity to the area in which the applicant seeks to provide service." Accordingly, the statute does not require information on other service providers unless the Commission requires it by rule or order. Rule 25-30.036(3), FAC, does not require information on other service providers. However, United Water Florida already has the authority to serve the majority of the service area involved in the Application, because this Application is primarily designed to correct the legal description of United Water Florida's service area. United Water Florida is already serving its service area. In addition, representatives of United Water Florida have stated that, other than private wells and septic tanks, United Water Florida is not aware of any other sources of services within geographical proximity to the service area described in the Application.

Item 5. Exhibit A-13

Section 11 is the section being referred to in this paragraph. Enclosed is an original and twelve (12) copies of replacements of the following: (i) pages 6 and 7 of 19 of Exhibit A-13, (ii) pages 7 and 8 of Exhibit A-14, (iii) Exhibit A-1, and (iv) Exhibit A-2. Also enclosed are an original and two (2) copies of replacement tariff sheets corresponding to the replacement pages for Exhibits A-13 and A-14.

Item 6. ITT Rayioner Private Forest Road No. 21

A printed copy of the legal description of the road is enclosed. In addition, a WordPerfect 6.1 formatted, high double density diskette is enclosed which contains the following legal descriptions:

- 1. Complete Service Area
- 2. Yulee North Area
- 3. Yulee South Area
- 4. DOT Project Area
- 5. ITT Private Forest Road No. 21

Ms. Blanca Bayo September 17, 1998 Page 4

. . .

Item 7. Southeast Corner of Section 41

The legal description of Section 41, Township 3 North, Range 26 East does not refer to Old Forest Road No. 21. The legal description for Section 44, Township 2 North, Range 27 East in the Yulee North and Yulee South legal descriptions reference Road No. 21, as an east-west divider. As shown on Exhibit A-4 to the Application, the southwest corner of Section 44 is in Yulee-South, with the remainder, including the southeast corner of Section 44, in Yulee-North.

Item 8. Exhibit A-15

As I discussed with Ms. McRae, the legal descriptions and tariff sheets for the DOT Project are intended to be temporary in nature and replaced when the Application is granted by the Commission. Ms. McRae indicated that the Application is scheduled to be considered at the November 3, 1998 Agenda Conference and that an expedited consideration of the tariff sheets for the DOT project would not occur before that date. Accordingly, since DOT tariff sheets will not be approved before the entire Application is approved, such DOT tariff sheets and legal description will not be needed and, therefore, no expensive and time consuming revisions should be required. However, enclosed for the Staff's records is an original and twelve (12) copies of corrected page 3 of 4 of Exhibit A-16 and an original and two (2) copies of a corresponding replacement tariff sheet. If the Staff decides that it will proceed separately on the tariff sheets for the DOT Project first, please advise me so that United Water Florida can consider preparing revised legal descriptions and tariff sheets for the DOT Project.

Please file this response and distribute its copies in accordance with your usual procedures. If you have any questions, please do not hesitate to call me.

Sincerely yours,

Air 6 Julian

Scott G. Schildberg

SGS:cwb Enclosures

cc: Mr. Gary R. Moseley Mr. Randall W. Corbin

| • | NOV 7 1997 | |
|--|-----------------------------|---------------------|
| Prepared By and Retai | | BK 0 8 1 2 PG 1 587 |
| Sharon Roberts Heade Martin, Ade, Birchfiel Post Office Box 59 | | OFFICIAL RECORDS |
| Jacksonville, Fiorida 3 | Clarida Documentary Starrig | o tex |
| Property Appraise Parcel Identification Number: | 3 70 | TRON |

R10.50

OUIT CLAIM DEED

THIS DEED is made as of the 3/54 day of October, 1997, between SUNRAY UTILITIES -NASSAU, INC., a Delaware corporation, the address of which is Post Office Box 728, Fernandina Beach, Florida 32035, ("Grantor"), and UNITED WATERWORKS, INC., a Delaware corporation, the address of which is 200 Old Hook Road, Harrington Park, New Jersey 07640 ("Grantee"). (As used herein, the terms Grantor and Grantee shall include, where the context permits or requires, singular or plural, heirs, personal representatives, successors or assigns.)

WITNESSETH, that Grantor in consideration of One Dollar and other valuable considerations paid by Grantee, the receipt and sufficiency of which are hereby acknowledged, does hereby remise, release and quit-claim unto Grantee forever, all of the right, title, interest, claim, and demand which Grantor has in and to that certain property in Nassau County, Florida, more particularly described as follows:

्र<u>े</u> 1•

All easements and rights in Real Property owned by Grantor and not specifically conveyed by Special Warranty Deed dated as of <u>QCTAGEA 31</u>, 1997, recorded under Clerk's No. 97-<u>25705</u>, current public records of Nassau County, Florida.

TO HAVE AND TO HOLD the same, together with all and singular the appurtenances thereunto belonging or in anywise appertaining, and all the estate, right, title, interest, lien, equity, and claim whatsoever of Grantor, either in law or equity, to the only proper use, benefit and behoof of Grantee forever.

IN WITNESS WHEREOF, this deed has been executed as of the date first above written.

| Signed, scaled and delivered in the presence of: |
|---|
| Child) |
| Print: Edwar F. Hostomeny |
| JEllow / |
| Print: J D ROACH |

| SUNRAY UTILITIES - NASSAU, INC. BK 0812PG1588 |
|--|
| By: L. D. CRUE A OFFICIAL RECORDS |
| Print: W. D. Ericksein |
| Its: President |

STATE OF FLORIDA COUNTY OF <u>Actor</u>

The foregoing instrument was acknowledged before me this 31st day of 2st but, 1997, by 10. D. Elicken, as Its President of Sunray Utilities - Nassau, Inc., a Delaware corporation, on behalf of the corporation. He is personally known to me or has produced a valid Florida Driver's License as identification.

Anley L'Edmin Print: Notary Public, State of Florida Commission No. N/I UM My commission expires: -1-NOTARY

(Notarial Seal)

FADOCISRHNUWF-QCD.1

9725706

2

· · · · ·

97 107 -7 81 3:32

.

BK0827PG0916 MAR 2 5 1998 OFFICIAL RECORDS Prepared By and Return To: Sharon Roberts Henderson Martin, Ade, Birchfield & Mickler Florida Documentary Starhp tax Post Office Box 59 Jacksonville, Florida 32201 required by law in the ambunt to of Certifica **36-01** Property Appraiser's Parcel Identification Number: NSCS For Clerk's Use Only

OUIT CLAIM DEED

THIS DEED is made as of the 31st day of October, 1997, between UNITED WATERWORKS, INC., a Delaware corporation, the address of which is 200 Old Hook Road, Harrington Park, New Jersey 07640, ("Grantor"), and UNITED WATER FLORIDA, INC., a Florida corporation, the address of which is 1400 Millcoe Road, Jacksonville, Florida 32239-8004 ("Grantee"). (As used herein, the terms Grantor and Grantee shall include, where the context permits or requires, singular or plural, heirs, personal representatives, successors or assigns.)

WITNESSETH, that Grantor in consideration of One Dollar and other valuable considerations paid by Grantee, the receipt and sufficiency of which are hereby acknowledged, does hereby remise, release and quit-claim unto Grantee forever, all of the right, title, interest, claim, and demand which Grantor has in and to that certain property in Nassau County, Florida, more particularly described as follows:

> All easements and rights in Real Property owned by Grantor and not specifically conveyed by Special Warranty Deed dated as of October 31, 1997, recorded under Clerk's No. 9725708, current public records of Nassau County, Florida.

TO HAVE AND TO HOLD the same, together with all and singular the appurtenances thereunto belonging or in anywise appertaining, and all the estate, right, title, interest, lien, equity, and claim whatsoever of Grantor, either in law or equity, to the only proper use, benefit and behoof of Grantee forever.

IN WITNESS WHEREOF, this deed has been executed as of the date first above written.

Signed, sealed and delivered in the presence of:

a DONNA FABIANDO

BK0827PG0917 UNITED WATERWORKS, INC. CREFICIAL RE By: o

David E. Chardavoyne Its President

STATE OF NEW JERSEY COUNTY OF BERGEN

The foregoing instrument was acknowledged before me this <u>27</u> day of <u>Jenney</u>, 1998, by David E. Chardavoyne, as President of United Waterworks, Inc., a Delaware corporation, on behalf of the corporation. He is personally known to me or has produced a valid <u>Driver's License as identification</u>.

LENORA PANNO


Print: LENORA PANNO. Notary Public, State and County Aforesaid Commission No. My commission expires:

(Notarial Seal)

LENORA PANNO NOTARY PUBLIC OF NEW JERSEY MY COMMISSION EXPIRES JAN. 21, 2001

9807117

2



UNITED WATER FLORIDA INC. CANCELS ORIGINAL REVISED SHEET NO.3.75 WATER TARIFF

(Con't. from Sheet No. 3.74)

DOCKET: ____ORDER: _____DATED: ____(con't.)

that runs parallel to State Road 200, and Westerly of Lofton Creek.

That portion of Section 52 lying Westerly of Lofton Creek.

TOWNSHIP 2 NORTH. RANGE 26 EAST:

All of Section 1, 12, 13, and 24.

That portion of Section 2, lying east of Plummers Creek and southerly of a line lying one (1) mile north of and that runs parellel to State Road 200.

The East 1/2 of the Northeast 1/4 of the Northwest 1/4 of Section 11, lying southerly of the right-of-way of State Road 200.

The East 1/2 of the Southeast 1/4 of the Northwest 1/4 of Section 11.

The East 1/2 of the Northeast 1/4 of the Southwest 1/4 and the East 1/2 of the Southeast 1/4 of the Southwest 1/4 of Section 11.

The Northeast 1/4 of Section 11 lying southerly of the right-of-way of State Road 200 and the Northeast 1/4 of Section 11 lying northerly of the right-of-way of State Road 200 and easterly of Plummers Creek.

The Southeast 1/4 of Section 11.

The Northeast 1/4 and the South 1/2 of Section 14.

(Con't. to Sheet No. 3.76)

Effective

Munipalli Sambamurthi Vice President

Exhibit A-13 (Page 6 of 19)

UNITED WATER FLORIDA INC. CANCELS ORIGINAL REVISED SHEET NO.3.76 WATER TARIFF

(Con't. from Sheet No. 3.75)

.

DOCKET: _____ ORDER: _____ DATED: _____(con't.)

All of Section 39, lying southerly of a line lying one (1) mile north of and that runs parellel to State Road 200.

TOWNSHIP 2 NORTH, RANGE 27 EAS1 :

All of Sections 4, 5, 6, 7, 8, 9, 15, 16, 17, 18, 19, 20, 21, 22, 27, 28, 33, 34, 42, 43, and 45.

All land contained in Section 44, lying South of the centerline of the Right-of-Way of State Road 200 and all land lying Westerly of ITT Rayonier Private Forest Road No. 21 and lying North of State Road 200.

Those portions of Sections 13, 14, 24, and 38 lying Westerly of Lofton Creek.

All of Section 23, except that portion lying Easterly and Southerly of Lofton Creek.

All of Section 26, except that portion lying Easterly and Southerly of Lofton Creek.

Those portions of Sections 35 and 36 lying Westerly and Southerly of Lofton Creek.

TOWNSHIP 1 NORTH, RANGE 27 EAST:

All of Sections 2 and 3.

(Con't. to Sheet No. 3.77)

Effective

Munipalli Sambamurthi Vice President

Exhibit A-13 (Page 7 of 19)

UNITED WATER FLORIDA INC. CANCELS ORIGINAL REVISED SHEET NO. 3.77

WASTEWATER TARIFF

(Con't. from Sheet No. 3.76)

DOCKET: ORDER: LATED: (con't.)

Right-of-Way, Southerly of a line lying one (1) mile North of and that runs parallel to State Road 200, and Westerly of Lofton Creek.

That portion of Section 52 lying Westerly of Lofton Creek.

TOWNSHIP 2 NORTH, RANGE 26 EAST:

All of Section 1, 12, 13, and 24.

That portion of Section 2, lying east of Plummers Creek and southerly of a line lying one (1) mile north of and that runs parellel to State Road 200.

The East 1/2 of the Northeast 1/4 of the Northwest 1/4 of Section 11, lying southerly of the right-of-way of State Road 200.

The East 1/2 of the Southeast 1/4 of the Northwest 1/4 of Section 11.

The East 1/2 of the Northeast 1/4 of the Southwest 1/4and the East 1/2 of the Southeast 1/4 of the Southwest 1/4 of Section 11.

The Northeast 1/4 of Section 11 lying southerly of the right-of-way of State Road 200 and the Northeast 1/4 of Section 11 lying northerly of the right-of-way of State Road 200 and easterly of Plummers Creek.

The Southeast 1/4 of Section 11.

The Northeast 1/4 and the South 1/2 of Section 14.

(Con't. to Sheet No. 3.78)

Effective

Munipalli Sambamurthi Vice President

Exhibit A-14 (Page 7 of 23)

UNITED WATER FLORIDA INC. CANCELS ORIGINAL REVISED SHEET NO. 3.78

WASTEWATER TARIFF

(Con't. from Sheet No. 3.77)

DOCKET: ORDER: DATED: (con't.)

All of Section 39, lying southerly of a line lying one (1) mile north of and that runs parellel to State Road 200.

TOWNSHIP 2 NORTH, RANGE 27 EAST:

All of Sections 4, 5, 6, 7, 8, 9, 15, 16, 17, 18, 19, 20, 21, 22, 27, 28, 33, 34, 42, 43, and 45.

All land contained in Section 44, lying South of the centerline of the Right-of-Way of State Road 200 and all land lying Westerly of ITT Rayonier Private Forest Road No. 21 and lying North of State Road 200.

Those portions of Sections 13, 14, 24, and 38 lying Westerly of Lofton Creek.

All of Section 23, except that portion lying Easterly and Southerly of Lofton Creek.

All of Section 26, except that portion lying Easterly and Southerly of Lofton Creek.

Those portions of Sections 35 and 36 lying Westerly and Southerly of Lofton Creek.

TOWNSHIP 1 NORTH, RANGE 27 EAST:

All of Sections 2 and 3.

(Con't. to Sheet No. 3.79)

Effective

Munipalli Sambamurthi Vice President

Exhibit A-14 (Page 8 of 23)

DESCRIPTION OF COMBINED TERRITORY SERVED MASSAU COUNTY

TOWNSHIP 3 MORTH, RANGE 26 EAST:

All of Sections 39, 40 and 42.

That portion of Section 1, lying South and West of U.S. Highway No. 17 (State Road No. 5).

That portion of Section 2, lying East of U.S. Interstate Highway 95 and lying Southwest of U.S. Highway No. 17 (State Road No. 5).

All of Section 11, less and except that portion lying South of Nassau County Road 108 and lying West of U.S. Interstate Highway 95.

That portion of Section 14, lying East of U.S. Interstate Highway 95.

The Northeast 1/4 of Section 23.

All of Section 41, lying East of U.S. Interstate Highway 95 and West of U.S. Highway No. 17 (State Road No. 5), together with that portion of Section 41, lying West of U.S. Interstate Highway 95 and Southerly of a line lying one (1) mile North of and that runs parallel to State Road 200.

TOWNSHIP 3 NORTH. RANGE 27 BAST:

All of Sections 51, 52, 53, 54, 55, 56 and 57.

All of Section 50 lying south of a line drawn from the Southeast corner of Section 39 running Westerly to the centerline intersections of U.S. Highway No. 17 (State Road No. 5) and Nassau County Road 108.

TOWNSHIP 3 NORTH, RANGE 28 EAST:

All of Sections 37, 38, 44, 45 and 50.

All of Section 46 less and except that portion of land lying North of a line that intersects where the east sides of Sections 38 and 62 meet and where the west sides of Sections 61 and 63 meet.

TOWNSHIP 2 NORTH, RANGE 26 BAST:

All of Section 1, 12, 13, and 24.

Exhibit A-1

That portion of Section 2, lying east of Plummers Creek and southerly of a line lying one (1) mile north of and that runs parellel to State Road 200.

The East 1/2 of the Northeast 1/4 of the Northwest 1/4 of Section 11, lying southerly of the right-of-way of State Road 200.

The East 1/2 of the Southeast 1/4 of the Northwest 1/4 of Section 11.

The East 1/2 of the Northeast 1 4 of the Southwest 1/4 and the East 1/2 of the Southeast 1/4 of the Southwest 1/4 of Section 11.

The Northeast 1/4 of Section 11 lying southerly of the rightof-way of State Road 200 and the Northeast 1/4 of Section 11 lying northerly of the right-of-way of State Road 200 and easterly of Plummers Creek.

The Southeast 1/4 of Section 11.

The Northeast 1/4 and the South 1/2 of Section 14.

All of Section 39, lying southerly of a line lying one (1) mile north of and that runs parellel to State Road 200.

TOWNSHIP 2 MORTH. RANGE 27 EAST:

All of Sections 1, 4, 5, 6, 7, 8, 9, 11, 12, 13, 14, 15, 16, 17, 18, 19, 20, 21, 22, 24, 27, 28, 33, 34, 37, 38, 39, 40, 42, 43, 44, and 45.

All of Section 23, except that portion lying Easterly and Southerly of Lofton Creek.

All of Section 26, except that portion lying Easterly and Southerly of Lofton Creek.

All land in Sections 35 and 36 lying Westerly and Southerly of Lofton Creek.

TOWNSHIP 2 NORTH, RANGE 28 CAST:

k

All of Sections 24, 25, 26, 27, 29, 30, 39, 40, 41, and 48.

Section 32 - The Northerly 1/4 of the Section.

Section 37 - All land lying Southerly of the Right-of-Way of State Road 200.

Section 46 - The Northerly ½ of the Section, lying Westerly of the Amelia River (Intercoastal Waterway).

TOWNSHIP 1 MORTH, RANGE 27 EAST:

All of Sections 2 and 3.

.

DESCRIPTION OF TERRITORY SERVED YULEE SOUTH (Nassau County)

TOWNSHIP 3 NORTH, RANGE 26 BAST:

That portion of Section 41, lying West of U.S. Interstate Highway 95 and Southerly of a line lying one (1) mile North of and that runs parallel to State Road 200.

TOWNSHIP 3 NORTH, RANGE 27 EAST:

Those portions of Sections 50, 51 and 53 lying Easterly of the centerline of CSX Railroad (North/South Line) Right-of-Way, Southerly of a line lying one (1) mile North of and that runs parallel to State Road 200, and Westerly of Lofton Creek.

That portion of Section 52 lying Westerly of Lofton Creek.

TOWNSHIP 2 NORTH, RANGE 26 BAST:

All of Section 1, 12, 13, and 24.

That portion of Section 2, lying east of Plummers Creek and southerly of a line lying one (1) mile north of and that runs parellel to State Road 200.

The East 1/2 of the Northeast 1/4 of the Northwest 1/4 of Section 11, lying southerly of the right-of-way of State Road 200.

The East 1/2 of the Southeast 1/4 of the Northwest 1/4 of Section 11.

The East 1/2 of the Northeast 1/4 of the Southwest 1/4 and the East 1/2 of the Southeast 1/4 of the Southwest 1/4 of Section 11.

The Northeast 1/4 of Section 11 lying southerly of the rightof-way of State Road 200 and the Northeast 1/4 of Section 11 lying northerly of the right-of-way of State Road 200 and easterly of Plummers Creek.

The Southeast 1/4 of Section 11.

The Northeast 1/4 and the South 1/2 of Section 14.

EXHIBIT A-2

Page 2, Territory of Yulee South Continued:

All of Section 39, lying southerly of a line lying one (1) mile north of and that runs parellel to State Road 200.

TOWNSHIP 2 NORTH, RANGE 27 EAST:

All of Sections 4, 5, 6, 7, 8, 9, 15, 16, 17. 18, 19, 20, 21, 22, 27, 28, 33, 34, 42, 43, and 45.

All land contained in Section 44, lying South of the centerline of the Right-of-Way of State Road 200 and all land lying Westerly of ITT Rayonier Private Forest Road No. 21 and lying North of State Road 200.

Those portions of Sections 13, 14, 24, and 38 lying Westerly of Lofton Creek.

All of Section 23, except that portion lying Easterly and Southerly of Lofton Creek.

All of Section 26, except that portion lying Easterly and Southerly of Lofton Creek.

Those portions of Sections 35 and 36 lying Westerly and Southerly of Lofton Creek.

TOWNSHIP 1 NORTH, RANGE 27 EAST:

All of Sections 2 and 3.

UNITED WATER FLORIDA INC. CANCELS ORIGINAL REVISED SHEET NO.3.75 WATER TARIFF

(Con't. from Sheet No. 3.74)

DOCKET: ____ ORDER: DATED: (con't.)

that runs parallel to State Road 200, and Westerly of Lofton Creek.

That portion of Section 52 _ying Westerly of Lofton Creek.

TOWNSHIP 2 NORTH, RANGE 26 EAST:

All of Section 1, 12, 13, and 24.

That portion of Section 2, lying east of Plummers Creek and southerly of a line lying one (1) mile north of and that runs parellel to State Road 200.

The East 1/2 of the Northeast 1/4 of the Northwest 1/4 of Section 11, lying southerly of the right-of-way of State Road 200.

The East 1/2 of the Southeast 1/4 of the Northwest 1/4 of Section 11.

The East 1/2 of the Northeast 1/4 of the Southwest 1/4 and the East 1/2 of the Southeast 1/4 of the Southwest 1/4 of Section 11.

The Northeast 1/4 of Section 11 lying southerly of the right-of-way of State Road 200 and the Northeast 1/4 of Section 11 lying northerly of the right-of-way of State Road 200 and easterly of Plummers Creek.

The Southeast 1/4 of Section 11.

The Northeast 1/4 and the South 1/2 of Section 14.

(Con't. to Sheet No. 3.76)

Effective

UNITED WATER FLORIDA INC. CANCELS ORIGINAL REVISED SHEET NO.3.76 WATER TARIFF

(Con't. from Sheet No. 3.75)

DOCKET: _____ DATED: ____ (con't.)

All of Section 39, lying southerly of a line lying one (1) mile north of and that runs parellel Lo State Road 200.

TOWNSHIP 2 NORTH, RANGE 27 RAST:

All of Sections 4, 5, 6, 7, 8, 9, 15, 16, 17, 18, 19, 20, 21, 22, 27, 28, 33, 34, 42, 43, and 45.

All land contained in Section 44, lying South of the centerline of the Right-of-Way of State Road 200 and all land lying Westerly of ITT Rayonier Private Forest Road No. 21 and lying North of State Road 200.

Those portions of Sections 13, 14, 24, and 38 lying Westerly of Lofton Creek.

All of Section 23, except that portion lying Easterly and Southerly of Lofton Creek.

All of Section 26, except that portion lying Easterly and Southerly of Lofton Creek.

Those portions of Sections 35 and 36 lying Westerly and Southerly of Lofton Creek.

TOWNSHIP 1 NORTH, RANGE 27 EAST:

All of Sections 2 and 3.

(Con't. to Sheet No. 3.77)

Effective

UNITED WATER FLORIDA INC. CANCELS ORIGINAL REVISED SHEET NO. 3,77

WASTEWATER TARIFF

· · ·

(Con't. from Sheet No. 3.76)

DOCKET: _____ DATED: _____ (con't.)

Right-of-Way, Southerly of a line lying one (1) mile North of and that runs parallel to State Road 200, and Westerly of Lofton Creek.

That portion of Section 52 lying Westerly of Lofton Creek.

TOWNSHIP 2 NORTH, RANGE 26 EAST:

All of Section 1, 12, 13, and 24.

That portion of Section 2, lying east of Plummers Creek and southerly of a line lying one (1) mile north of and that runs parellel to State Road 200.

The East 1/2 of the Northeast 1/4 of the Northwest 1/4 of Section 11, lying southerly of the right-of-way of State Road 200.

The East 1/2 of the Southeast 1/4 of the Northwest 1/4 of Section 11.

The East 1/2 of the Northeast 1/4 of the Southwest 1/4and the East 1/2 of the Southeast 1/4 of the Southwest 1/4 of Section 11.

The Northeast 1/4 of Section 11 lying southerly of the right-of-way of State Road 200 and the Northeast 1/4 of Section 11 lying northerly of the right-of-way of State Road 200 and easterly of Plummers Creek.

The Southeast 1/4 of Section 11.

The Northeast 1/4 and the South 1/2 of Section 14.

(Con't. to Sheet No. 3.78)

UNITED WATER FLORIDA INC. CANCELS ORIGINAL REVISED SHEET NO. 3.78

WASTEWATER TARIFF

. . . .

(Con't. from Sheet No. 3.77)

DOCKET: ORDER: DATED: (con't.)

All of Section 39, lying southerly of a line lying one (1) mile north of and that runs parellel to State Road 200.

TOWNSHIP 2 NORTH, RANGE 27 EAST:

All of Sections 4, 5, 6, 7, 8, 9, 15, 16, 17, 18, 19, 20, 21, 22, 27, 28, 33, 34, 42, 43, and 45.

All land contained in Section 44, lying South of the centerline of the Right-of-Way of State Road 200 and all land lying Westerly of ITT Rayonier Private Forest Road No. 21 and lying North of State Road 200.

Those portions of Sections 13, 14, 24, and 38 lying Westerly of Lofton Creek.

All of Section 23, except that portion lying Easterly and Southerly of Lofton Creek.

All of Section 26, except that portion lying Easterly and Southerly of Lofton Creek.

Those portions of Sections 35 and 36 lying Westerly and Southerly of Lofton Creek.

TOWNSHIP 1 NORTH, RANGE 27 EAST:

All of Sections 2 and 3.

(Con't. to Sheet No. 3.79)

Effective

ITT Rayonier Private Forest Road No. 21 a/k/a "The Road" is described as follows:

. •

. .

Begin at the intersection of the West line of Section 44, Township 2 North, Range 27 East, Nassau County, and the Northerly right-ofway of State Road 200. Thence run northeasterly along the Northerly right-of-way line a distance of 2,400 feet, more or less, to a point of intersection of The Road with the Northerly right-ofway of State Road 200. Thence meander Northwesterly along The Road to a point of intersection with the North line of Section 44 which point of intersection is 600 feet, more or less, East of the Northwest corner of Section 44. UNITED WATER FLORIDA INC. ORIGINAL SHEET NO. 3.95

WASTEWATER TARIFF

1. 1 · · · · · · ·

(Cont. from Sheet No. 3.94)

DOCKET: _____ ORDER: _____ DATED: ____ (con't.)

STATE OF FLORIDA 1-95 WIM FACILITIES SECTION 74160-2415 STATE ROAD NO. 9(1-95) (NASSAU COUNTY) PARCEL NUMBERS 100A AND 100B AND 101A COMBINED

A PARCEL OF LAND IN SECTION 41, THE HEIRS OF B. WATERMAN MILL GRANT, AND SECTION 40 HEARY YOUNG GRANT, AND GOVERNMENT LOT 1 OF SECTION 23, TOWNSHIP 3 NORTH, RANGE 26 BAST, NASSAU COUNTY, FLORIDA, BEING DESCRIBED AS:

Commence at the Southeast corner of Section 40, of the Henry Young Grant, being also the northeast corner of Section 41, of the Heirs of E. Waterman Mill Grant, Township 3 North, Range 26 East, Nassau County, Florida; thence run along the Southerly boundary of said Section 40, and along the Northerly boundary of said Section 41, North 85°14'18" West, a distance of 613.234 meters (2,011.92 feet) to the point of beginning; thence South 16°36'59" East, a distance of 158.092 meters (518.67 feet); thence South 73°23'01" West, a distance of 7.620 meters (25.00 feet) to the easterly limited access right-of-way line of SR-9 (I-95); thence North 16°36'59" West along said rightof-way line, a distance of 1344.415 meters (4,410.80 feet); thence South 31°39'00" East, a distance of 190.951 meters (626.48 feet); thence North 73°23'01" East, a distance of 79.750 meters (261.65 feet); thence South 16°36'59" East, a distance of 438.000 meters (1,437.010 feet); thence South 73°23'01" West, a distance of 114.040 meters (374.15 feet); thence South 16°36'59" East, a distance of 107.000 meters (351.05 feet); thence South 13°42'30" East, a distance of 150.194 meters (492.76 feet); thence South 16°36'59" East, a distance of 306.908 meters (1,006.91 feet) to the point of beginning. (Containing 6.8080 hectares (15.024 acres), more or less.

(Con't. to Sheet No. 3.96)

Effective

Munipalli Sambamurthi Vice President

Exhibit A-16 (Paye 3 of 4) UNITED WATER FLORIDA INC. ORIGINAL SHEET NO. 3.95

WASTEWATER TARIFF

(Cont. from Sheet No. 3.94)

DOCKET: _____ORDER: DATED:_____(con't.)

STATE OF FLORIDA 1-95 WIM FACILITIES SECTION 74160-2415 STATE ROAD NO. 9(I-95) (NASSAU COUNTY) PARCEL NUMBERS 100A AND 100B AND 101A COMBINED

A PARCEL OF LAND IN SECTION 41. THE HEIRS OF E. WATERMAN MILL GRANT, AND SECTION 40 HEREY YOUNG GRANT, AND GOVERNMENT LOT 1 OF SECTION 23, TOWNSHIP 3 NORTH, RANGE 26 EAST, NASSAU COUNTY, FLORIDA, BEING DESCRIBED AS:

Commence at the Southeast corner of Section 40, of the Henry Young Grant, being also the northeast corner of Section 41, of the Heirs of E. Waterman Mill Grant. Township 3 North, Range 26 East, Nassau County, Florida; thence run along the Southerly boundary of said Section 40, and along the Northerly boundary of said Section 41, North 85°14'18" West, a distance of 613.234 meters (2,011.92 feet) to the point of beginning; thence South 16°36'59" East, a distance of 158.092 meters (518.67 feet); thence South 73°23'01" West, a distance of 7.620 meters (25.00 feet) to the easterly limited access right-of-way line of SR-9 (I-95); thence North 16°36'59" West along said rightof-way line, a distance of 1344.415 meters (4,410.80 feet); thence South 31°39'00" East, a distance of 190.951 meters (626.48 feet); thence North 73°23'01" East, a distance of 79.750 meters (261.65 feet); thence South 16°36'59" East, a distance of 438.000 meters (1,437.010 feet); thence South 73°23'01" West, a distance of 114.040 meters (374.15 feet); thence South 16°36'59" East, a distance of 107.000 meters (351.05 feet); thence South 13°42'30" East, a distance of 150.194 meters (492.76 feet); thence South 16°36'59" East, a distance of 306.908 meters (1,006.91 feet) to the point of beginning. (Containing 6.8080 hectares (15.024 acres), more or less.

(Con't. to Sheet No. 3.96)

Munipalli Sambamurthi Vice President

Effective



LAW OFFICES

MARTIN, ADE, BIRCHFIELD & MICKLER, P.A.

JANES L ADE L'NDA R AYCOCK W O BIRCHFIELD TIMOTHY A BURLEIGH JABONE CAMPBELL CHARLES L CRANFORD STEPHEN H OURANT T WILLIAM GLOCKER MICHAEL E GOODSREAD JR STEPHEN D HALRER SHARON ROBERTS HENDERSON

٩

ONE INDEPENDENT DRIVE - SUITE 3000 JACKSONVILLE, FLORIDA 32202

> MAILING ADDRESS POST OFFICE BOX 59 JACKSONVILLE, FLORIDA 32201

TELEPHONE 19041 354 2050 TELECOPIER 19041 354-5542

October 2, 1998

BARBARA CHRISTIE JOHNSTON MYRALOUGHRAN RALPN N MARTIN ROBERTO MICHLER JOHN D MICHON JR JOHN D MICHON JR OANIEL B NUNN JR BCOTTO BCHILDBERG MICHAEL D WHALEN GARYL WILKINSON

L. PETER JOHNSON 1042 (MMM

FEDERAL EXPRESS

Blanca Bayo, Director Division of Records and Reporting Florida Public Service Commission 2540 Shumard Oak Boulevard Tallahassee, Florida 32399-0850

> RE: Docket No. 980776-WS - Application for amendment of Certificate Nos. 236-W and 179-S to extend, delete, and correct service area in Nassau County by United Water Florida Inc. ("Application")

Dear Ms. Bayo:

In connection with the above-referenced matter, please find enclosed for filing an original and seven copies of the Notice of Filing Affidavit. Please file the original and distribute the copies in accordance with your usual procedures.

If you have any questions or comments regarding this matter, please do not hesitate to call.

Sincerely yours, chill berg +CK ____ 121 Scott G. Schildberg 1 . . . SGS7dws CIF -Enclosures C. F. cc: Mr. Gary R. Moseley - -- Mr. Randall W. Corbin ۶ Ms. Samantha McRae ŗ SD :11 ... S- 100 86 DOCHMENT HENDER-DATE ₩ 41 OCT -5 8 OTH : TPOULT OUT THEFTORTING

BEFORE THE FLORIDA PUBLIC SERVICE COMMISSION

In re: Application for Amendment of) Certificate Nos. 236-W and 179-S to) Extend, Delete, and Correct Service) Area in Nassau County by United) Water Florida Inc.)

DOCKET NO.: 980776-WS

DATE SUBMITTED FOR FILING: October 2, 1998

NOTICE OF FILING AFFIDAVIT

United Water Florida Inc. ("United Water Florida"), by and through its undersigned attorneys, hereby files the Affidavit of Randall W. Corbin in connection with the mailing of the Notice of Application For An Application For an Extension, Deletion, and Correction of Service Area in Nassau County, Florida. Said Affidavit is attached as Exhibit 1.

Dated this 2nd day of October, 1998.

Respectfully submitted,

MARTIN, ADE, BIRCHFIELD & MICKLER, P.A.

By:

James L. Ade Florida Bar No. 0000460 Scott G. Schildberg Florida Bar No. 0613990 One Independent Drive Suite 3000 Jacksonville, FL 32202 Telephone: (904) 354-2050

Attorneys for United Water Florida Inc.

DOCUMENT NEMPERADATE

10914 OCT-58

FPCC RECORDS REPORTING

CERTIFICATE OF SERVICE

I HEREBY CERTIFY that the original and seven copies of the Notice of Filing Affidavit has been furnished by Federal Express this 2nd day of October, 1998, to Blanca Bayo, Director, Division of Records and Reporting, Florida Public Service Commission, 2540 Shumard Oak Boulevard, Tallahassee, Florida 32399-0850, and a copy of the foregoing has been furnished to Samantha McRae, Attorney for the Staff of the Florida Public Service Commission, 2540 Shumard Oak Boulevard, Tallahassee, Florida 32399-0850, by U.S. Mail, this 2nd day of October, 1998.

Attorney

AFFIDAVIT

STATE OF FLORIDA) COUNTY OF DUVAL)

•

BEFORE ME, the undersigned authority, this day personally appeared RANDALL W. CORBIN, who, after being by me first duly sworn, deposes, and says that:

1. That he is an employee of United Water Florida Inc.

That he is over the age of righteen, of sound mind, 2. capable of making this Affidavit, and that in his capacity as an employee of United Water Florida Inc., he has actual knowledge of the facts and representations set forth in this Affidavit.

That on or about September 24, 1998, he caused the Nassau 3. County Record, a newspaper of general circulation in the certificated service area of United Water Florida Inc., to publish a Notice of Application For An Application For an Extension, Deletion, and Correction of Service Area in Nassau County, Florida. The proof of publication of said Notice is attached as Schedule A.

That on or about August 31, 1998, he caused copies of the 4. Notice of Application For An Application For an Extension, Deletion, and Correction of Service Area in Nassau County, Florida, ("Notice") to be mailed to those entities listed in the response by request for a list of entities to notify of the Application for an Extension, Deletion and Correction of Service Area as shown in the Affidavit of Dianne W. Smith, attached hereto as Schedule B.

That United Water Florida Inc. has received no objections 5. to the Notice.

FURTHER AFFIANT SAYETH NOT.

Sworn to and subscribed before me this 30th day of Suptember 1998, by RANDALL W. CORBIN, who

- (') is personally known to me () produced a Florida Driver's License as identification #

DRAMES AND EDUCATE

Charnen J. Amith Notary Public, State of Florida

Printed: Shannon J. Smith My Commission Expires: Commission No.:_____

EXHIBIT 1

Proof of Publication Nassau County Record P.O. Box 609 Callahan, Florida 32011

STATE OF FLORIDA 88: COUNTY OF NASSAU

Before the undersigned authority personally appeared \mathscr{D} who on oath says that he is the <u>constant</u> of the Nassau County Record, a weekly newspaper published at Callahan, Florida; that the attached copy of the advertisement, was published in said newspaper in the issue of

Affiant further says the said Nassau County Record is a newspaper published for Callahan, in Nassau County, Florida, and the said newspaper has heretofore been continuously published each week and has been entered as second class matter at the post office in Callahan, Nassau County, Florida, for a period of one year preceding the first publication of the attached copy of advertisement; and affiant further save that he has neither paid nor promised any person, firm, or corporation any discount, rebate, commission or refund for the purpose of securing this advertisement for publication in said newspaper.

Sworn to and subscribed before

My commission expin

SCHEDULE A

Pilling and the 9/49

AFFIDAVIT

STATE OF FLORIDA COUNTY OF DUVAL

BEFORE ME, the undersigned authority, personally appeared Dianne W. Smith, who is being by me first duly sworn, deposes and says:

1. That she is a secretary with the law firm of Martin, Ade, Birchfield & Mickler, P.A.

2. That in her capacity as a secretary with the law firm of Martin, Ade, Birchfield & Mickler, P.A., she has actual knowledge of the facts and representations set forth in this Affidavit.

3. That on Monday, August 31, 1998, she caused a copy of the Notice of Application for an Application for An Extension, Deletion, and Correction of Service Area ("Notice"), a copy of which is attached hereto as Schedule A1, to be mailed postage prepaid, certified mail, return receipt requested, to each of the parties listed in Schedule A2.

FURTHER AFFIANT SAYETH NOT.

- H. Smith

Dianne W. Smith

Sworn to and subscribed before me this day of September, 1998. Affiant is personally known to me an did take an oath.

Not/ary Publi lorida Print My commission Commission No

HOTICE OF APPLICATION FOR AN APPLICATION FOR AN EXTENSION, DELETION, AND CORRECTION OF SERVICE AREA

Notice is hereby given this 31st day of August, 1998, pursuant to Section 367.045, Florida Statutes, of the application of United Water Florida Inc., to amend its Certificate Nos. 236-W and 179-S to extend, delete and correct its service area located in Nassau County, Florida:

TOWNSHIP 3 NORTH, RANGE 26 BAST:

All of Sections 39, 40 and 42.

That portion of Section 1, lying South and West of U.S. Highway No. 17 (State Road No. 5).

That portion of Section 2, lying East of U.S. Interstate Highway 95 and lying Southwest of U.S. Highway No. 17 (State Road No. 5).

All of Section 11, less and except that portion lying South of Nassau County Road 108 and lying West of U.S. Interstate Highway 95.

That portion of Section 14, lying East of U.S. Interstate Highway 95.

The Northeast 1/4 of Section 23.

All of Section 41, lying East of U.S. Interstate Highway 95 and West of U.S. Highway No. 17 (State Road No. 5), together with that portion of Section 41, lying West of U.S. Interstate Highway 95 and Southerly of a line lying one (1) mile North of and that runs parallel to State Road 200.

TOWNSHIP 3 NORTH. RANGE 27 EAST:

All of Sections 51, 52, 53, 54, 55, 56 and 57.

All of Section 50 lying south of a line drawn from the Southeast corner of Section 39 running Westerly to the centerline intersections of U.S. Highway No. 17 (State Road No. 5) and Nassau County Road 108.

TOWNSHIP 3 NORTH, RANGE 28 BAST:

All of Sections 37, 38, 44, 45 and 50.

All of Section 46 less and except that portion of land lying North of a line that intersects where the east sides of Sections 38 and 62 meet and where the west sides of Sections 61 and 63 meet.

1

TOWNSHIP 2 MORTH. RANGE 26 EAST:

و مسر

.

All of Section 1, 12, 13, and 24.

That portion of Section 2, lying east of Plummers Creek and southerly of a line lying one (1) mile north of and that runs parellel to State Road 200.

The East 1/2 of the Northeast 1/4 of the Northwest 1/4 of Section 11, lying southerly of the right-of-way of State Road 200.

The East 1/2 of the Southeast 1/4 of the Northwest 1/4 of Section 11.

The East 1/2 of the Northeast 1/4 of the Southwest 1/4 and the East 1/2 of the Southeast 1/4 of the Southwest 1/4 of Section 11.

The Northeast 1/4 of Section 11 lying southerly of the rightof-way of State Road 200 and the Northeast 1/4 of Section 11 lying northerly of the right-of-way of State Road 200 and easterly of Plummers Creek.

The Southeast 1/4 of Section 11.

The Northeast 1/4 and the South 1/2 of Section 14.

All of Section 39, lying southerly of a line lying one (1) mile north of and that runs parellel to State Road 200.

TOWNSHIP 2 NORTH. RANGE 27 BAST:

All of Sections 1, 4, 5, 6, 7, 8, 9, 11, 12, 13, 14, 15, 16, 17, 18, 19, 20, 21, 22, 24, 27, 28, 33, 34, 37, 38, 39, 40, 42, 43, 44, and 45.

All of Section 23, except that portion lying Easterly and Southerly of Lofton Creek.

All of Section 26, except that portion lying Easterly and Southerly of Lofton Creek.

All land in Sections 35 and 36 lying Westerly and Southerly of Lofton Creek.

TONEGHIP 2 HORTH, BANGE 28 BAST:

All of Sections 24, 25, 26, 27, 29, 30, 39, 40, 41, and 48.

Section 32 - The Northerly 1/4 of the Section.

Section 37 - All land lying Southerly of the Right-of-Way of State Road 200.

Section 46 - The Northerly % of the Section. lying Westerly of the Amelia River (Intercoastal Waterway).

TOWNSHIP 1 MORTH, RANGE 27 RAST:

All of Sections 2 and 3.

Any objection to the application must be made in writing and filed within thirty days from this date with the Director, Division of Records and Reporting, Florida Public Service Commission, 2540 Shumard Oak Boulevard, Tallahassee, Florida 32399-0850. A copy of said objection should be mailed to the applicant whose address is: United Water Florida Inc., 1400 Millcoe Road, P.O. Box 8004, Jacksonville, Florida 32239-8004.

LIST OF WATER AND WASTEMATER UTILITIES IN DUNAL COUNTY

.

(WALID FOR 60 DAYS) 07/23/1998-09/20/1998

UTILITY NAME

-

• •

.

.

MANAGER

.

DANK COUNTY

| COMMERCIAL UTILITIES, DIVISION OF GRACE AND COMPANY, INC. (NS090) 865 SOUTH LANE AVENUE JACKSONVILLE, FL. 32205-4420 | ELROY C. GRACE (904) 781-0970 |
|--|--------------------------------------|
| FLORIDA WATER SERVICES CORPORATION (WS226) P. 0. 80X 609520 ORLANDO, FL 32860-9520 | 8RIAN P. ARMSTRONG (407) 880-0058 |
| FLORIDA WATER SERVICES CORPORATION (WU721) P. O. BOX 609520 ORLANDO, FL 32860-9520 | BRIAN P. ARNSTRONG (407) 680-0056 |
| J. STRAUSS UTILITY (SU305) P. O. BOX 953 BOLINAS, CA 94924 | C. STONE (415) 868-2975 |
| NEIGHBORHOOD UTILITIES. INC. (HU383) 200 NORTH LAURA STREET - 10TH FLOOR JACKSONVILLE, FL 32202-3517 | W. LARRY O'STEEN (904) 350-9824 |
| ORTEGA UTILITY COMPANY (WS182) 905 NORTH STREET JACKSONVILLE, FL 32211-5793 | Alan W. Potter (904) 725-4616 |
| REGENCY UTILITIES, INC. (WS203) P. 0. BOX 52506 JACKSONVILLE, FL 32201-2506 | G. W. WHITMIRE, JR (904) 358-2529 |
| UNITED WATER FLORIDA INC. (WS127) P. O. BOX 8004 JACKSONVILLE, FL 32239-0004 | GARY R. MOSELEY (904) 721-4600 |

LIST OF WATER AND WASTEMATER UTILITIES IN OWAL COUNTY

(VALID FOR 60 DAYS) 07/23/1990-09/20/1998

UTILITY NME

. —

MANAGER

.

GOVERNMENTAL AGENCIES

.

• •

CITY OF JACKSONVILLE PLANNING BOARD 128 E. FORSYTH STREET JACKSONVILLE, FL 32202

CLERK, BOARD OF COUNTY CONHISSIONERS, DUVAL COUNTY 103 COURTHOUSE JACKSONVILLE, FL 32202

DEP NORTHEAST DISTRICT 7825 BAYMEADONS WAY, SUITE 2008 JACKSONVILLE, FL 32256-7577

MAYOR, CITY OF ATLANTIC BEACH 800 SEMINOLE ROAD ATLANTIC BEACH, FL 32233-5400

MAYOR. CITY OF JACKSONVILLE CITY HALL - 220 EAST BAY STREET JACKSONVILLE. FL 32202

MAYOR, CITY OF JACKSONVILLE BEACH CITY HALL 11 NORTH 3RD STREET JACKSONVILLE BEACH, FL 32250-6930

MAYOR, CITY OF NEPTUNE BEACH 116 FIRST STREET NEPTUNE BEACH, FL 32266-6140

MAYOR, TOWN OF BALDWIN 10 U.S. 90 WEST BALDWIN, FL 32234-1832

LIST OF WATER AND WISTEMATER UTILITIES IN OWAL COUNTY

(VALID FOR 60 DAYS) 07/23/1998-09/20/1998

UTILITY NAME

NANAGER

-

N.E. FLORIDA REGIONAL PLANNING COUNCIL 9143 PHILLIPS HMY, SUITE 350 JACKSONVILLE, FL 32256

ST. JOHNS RIVER WTR WANAGEMENT DISTRICT P.O. BOX 1429 PALATKA, FL 32178-1429

STATE OFFICIALS

· · · · ·

STATE OF FLORIDA PUBLIC COURSEL C/O THE HOUSE OF REPRESENTATIVES THE CAPITOL TALLAHASSEE, FL 32399-1300

DIVISION OF RECORDS AND REPORTING FLORIDA PUBLIC SERVICE COMMISSION 2540 SHUMARD GAK BOULEVARD TALLAHASSEE, FL 32399-0850

LIST OF WATER AND WASTEWATER UTILITIES IN WASSAU COUNTY

(VALID FOR 60 DAYS) 07/23/1998-09/20/1998

UTILITY NOVE

1

MANAGER

-

MASSAU COUNTY

FLORIDA PUBLIC UTILITIES COMPANY (MU077) P. O. BOX 3395 WEST PALM BEACH, FL 33402-3395

•

FLORIDA WATER SERVICES CORPORATION (WS574) P. O. BOX 609520 ORLANDO, FL 32860-9520

UNITED WATER FLORIDA INC. (WS127) P. 0. BOX 8004 JACKSONVILLE, FL 32239-0004 FRANK C. CRESSMAN (561) 838-1763

8RIAN P. ARMSTONG (407) 880-0058

GARY R. MOSELEY (904) 721-4600

-

.

LIST OF WATER AND WASTEWATER UTILITIES IN WASSAU COUNTY

(VALID FOR 60 DAYS) 07/23/1998-09/20/1998

UTILITY NHE

NANAGER

- -

GOVERNMENTAL AGENCIES

•

CLERK, BOARD OF COUNTY COMMISSIONERS, MASSAU COUNTY P. O. BOX 456 FERNANDINA BEACH, FL 32034-5456

DEP NORTHEAST DISTRICT 7825 BAYHEADDIS WAY, SUITE 2008 JACKSONVILLE, FL 32256-7577

MAYOR, CITY OF FERMANDINA BEACH P. O. BOX 668 FERNANDINA BEACH, FL 32034-0668

MAYOR, TOWN OF CALLAMAN P. O. BOX 5016 CALLAMAN, FL 32011-5016

MAYOR, TOWN OF HILLIARD P. O. BOX 249 HILLIARD, FL 32046-0249

N.E. FLORIDA REGIONAL PLANNING COUNCIL 9143 PHILLIPS HWY. SUITE 350 JACKSONVILLE, FL 32256

ST.JOHNS RIVER WTR MANAGEMENT DISTRICT P.O. BOX 1429 PALATKA, FL 32178-1429

LIST OF WATER AND WASTEMATER UTILITIES IN MASSAU COUNTY

(WALID FOR 60 DAYS) 07/23/1998-09/20/1998

UTILITY NAME

-

NUMBER OF

1 👞

.

STATE OFFICIALS

STATE OF FLORIDA PUBLIC COUNSEL C/O THE HOUSE OF REPRESENTATIVES THE CAPITOL TALLAHASSEE, FL 32399-1300

DIVISION OF RECORDS AND REPORTING FLORIDA PUBLIC SERVICE COMMISSION 2540 SHUMARD OAK BOULEVARD TALLAMASSEE, FL 32399-0850

.



LAW OFFICES



JAMEBL ADE LYNDAR AYCOCK W O BIRCHFIELD TINOTHY & BURLEIGH JASON & CAMPBELL CHARLES L CRANFORD STEPHEN H DURANT T WILLIAM GLOCKER NICHAEL & GOODBREAD JR STEPHEN D HALKER SHARON ROBERTS HENDERSON

ONE INDEPENDENT DRIVE SUITE 3000 JACKBONVILLE, FLORIDA 32202

> MAILING ADDRESS POST OFFICE BOX 59 JACKBONVILLE, FLORIDA 32201

TELEPHONE 19041 354 2050 TELECOPIER (904) 354 5842

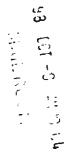
October 8, 1998

HYPALOUGHRAN BALEN H. MARTIN ROBERTO MICALER JEANNE MILLER JOHNO MILTON JR JAMEBA NOLAN IN DANIEL & NUNN JR ACT 11 G BC HILD BE HO HICHAELD WHALEN GARY L WILKINGON

1 PETER JOHNSON - WAR - WAR

VIA FEDERAL EXPRESS

Ms. Blanca Bayo, Director Department of Records & Reporting Florida Public Service Commission 2540 Shumard Oak Boulevard Tallahassee, FL 32399-0850



Dear Ms. Bayo:

This letter is in response to the September 24, 1998, letter from Charles H. Hill. containing the September 10, 1998, Memorandum ("Memorandum") by the Department of Community Affairs ("DCA") regarding the Application by United Water Florida Inc. ("United Water Florida") for an Extension, Deletion and Correction of Service Area in Nassau County, Florida, Docket No. 980776-WS ("Application").

As set forth in the Application:

The combination of the original service area of United Water Florida ("United Water Florida Original Area" or "Yulee South Area") with the former service area of Sunray-Nassau ("Sunray Area" or "Yulee North Area") has resulted in the duplication of service areas and gaps in service areas. United Water Florida also has received requests for service from applicants in areas in close proximity to its existing service area and needs to expand its service area in order to be able to serve such applicants. In addition, although the current legal descriptions of the United Water Florida Original Area and the Sunray Area were approved by the Commission, such legal descriptions do not comply with the requirements of Rule 25-30.030(2), Florida Administrative Code ("FAC").

According to the Memorandum, the DCA is concerned about the following four areas:

COCUMPANTA CORPORTE 11139 GCT-9 of 400174

Ms. Blanca Bayo October 8, 1998 Page 2

4

. .

- 1. The area west of Plummers Creek ("Area 1");
- 2. The area immediately north of the Nassau River and bordered on the west by the CSX Railroad line and on the east by Lofton Creek ("Area 2");
- 3. Eastern expansion in Township 2 North, Range 28 East ("Area 3"); and
- 4. Eastern expansion in Township 3 North, kange 28 East ("Area 4").

The approval of United Water Florida's corrected, extended, and deleted service area, as set forth in the Application, including the four referenced areas, is in the public interest. First, the legal description of the proposed service area complies with the Florida Public Service Commission's ("Commission") requirements set forth in Rules 25-30.030(2) and 25-30.036(3)(e), FAC. United Water Florida's extensive use of natural boundaries and section references provides an easier legal description for review and comparison purposes. The proposed service area does not have gaps. Gaps in service areas can cause expensive and time consuming problems.

The approval of the Application will also have other benefits. One benefit is that existing septic tank users will be connected to United Water Florida's centralized wastewater system, which is clearly in the public interest. For example, in Area 3, United Water Florida received an application for service for a restaurant. The restaurant is using a septic tank which will be taken out of service when the restaurant is connected to United Water Florida's system. Another benefit is that the approval will add planned development to United Water Florida's service area. A subdivision in Area 4 requested service from Sunray Utilities-Nassau, Inc., for 272 single family residences. It is United Water Florida's understanding that the subdivision has been through the Nassau County planning process and construction of 49 home sites already has commenced. Approval of the Application will include this previously approved subdivision in United Water Florida's service area. In Area 1, United Water Florida has received an application for service for 800 acres. A copy of the application for service is enclosed.

United Water Florida has requested a service area which is as clear as possible. United Water Florida responded to Staff's requests for a corrected service area with the Application. United Water Florida also revised the proposed legal description of the service area by eliminating a reference to Edwards Road as requested by Staff and instead used a description based on portions of sections. The requested service area squares off United Water Florida's service area and results in a legal description of its service area which is simpler, easier to understand, and easier to plot on a map than a legal description. It is in the public interest for the public to be able to understand the extent of a utility company's service area, for the

Ms. Blanca Bayo October 8, 1998 Page 3

Commission to be able to easily plot the service area on its statewide maps, and for the utility company to easily explain and refer to its service area.

The DCA's proposed approach would result in service areas being comprised of a series of complex legal descriptions like the one attached to the application for service. Furthermore, it is likely that gaps would develop between "areas of urban development" through the use of such a series of legal descriptions. A utility company's system runs between its plants and its customers and even runs through territory which is not an "area of urban development." The DCA's approach would result in a service area consisting of patches of territory separated by gaps. DCA's proposed service area would not include the gaps between urban developments, even if the company's lines were located in the gaps or, as in this case, there is only one water and wastewater utility system in the immediate area. It is not in the public interest to use the DCA's approach.

The Memorandum indicates that the DCA believes that central water and wastewater service should only be provided in areas of urban development. Accordingly, DCA's approach promotes the use of septic tanks in other areas. Promotion of the use of septic tanks is contrary to the Florida Legislature's policy. The Florida Legislature has established a statutory scheme to reduce the number of septic tanks. In adopting Section 381.00655, Florida Statutes, the Florida Legislature has required the owners of septic tanks to connect to sewer systems when the systems are available.

United Water Florida provides service to the development in its service area in accordance with the rules of the Commission and the provisions of its tariff. If the landowners in its service area can only develop their property in a limited manner because the land is classified as Agricultural, Rural and Wetlands, then United Water Florida will only serve the limited development. In Area 2, United Water Florida squared off its service area with the Nassau River even though there is substantial wetlands by the river. If a property were nondevelopable wetlands, there will not be any development for United Water Florida to serve. However, the use of the river is helpful for establishing United Water Florida's service area. Changing the development level of a property is regulated by zoning and the amendment of local comprehensive plans: such rights should be regulated in that context and not in an application for an extension of service area. The need to comply with zoning and local comprehensive plans was acknowledged by the applicant for service in its statement that it needs to get a "Comp Plan Amendment to change the designation to 'Low Density Residential.'"

United Water Florida has devoted a great deal of time and expense to correct the legal descriptions of the service areas in Nassau originally granted by the Commission for its service area in Nassau County. The description of its Combined Service Area used by United Water Florida does not rely on references to government lots, local streets, recorded plants or lots, tracts, or other recorded instruments. Instead, as required by Rules 25-30.030(2) and 25-

Ms. Bianca Bayo October 8, 1998 Page 4

. .

30.036(3)(e), FAC, United Water Florida used section descriptions together with some metes and bounds descriptions to prepare a legal description of its service area without gaps or duplication. It is in the public interest to approve the service area in the Application.

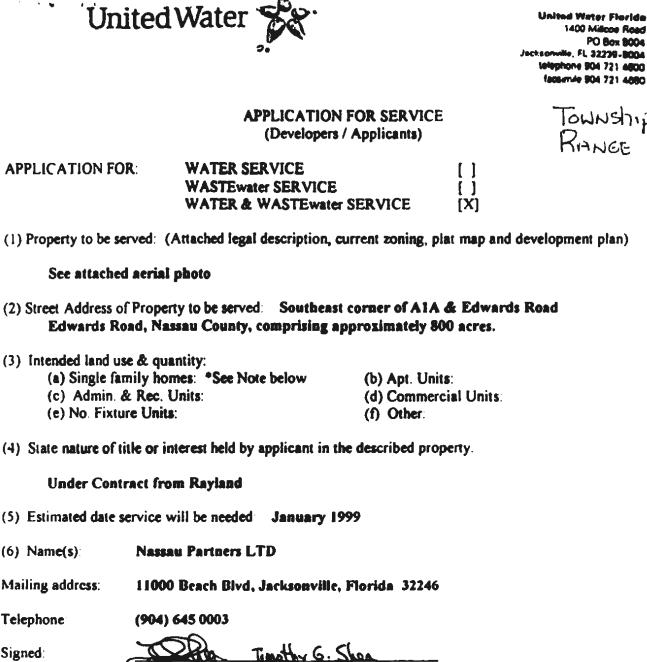
Sincerely yours,

At Sinthing

Scott G. Schildberg

SGS:cwb Enclosure

cc: Mr. Gary R. Moseley Mr. Randall W. Corbin



United Water Floride 1400 Millooe Road PO Box 8004

telephone 904 721 4800 facturele 904 721 4680

Township 2 N Riange 26 E

Signed:

Title **General Partner**

Date May 1, 1998

Service Utility will respond to this application in accordance with its written Service Availability Policy and the Rules and Regulations of the Florida Public Service Commission.

Service Utility shall be obligated to furnish Water and Wastewater to an applicant only as a result of and under the terms of a properly executed Developer's agreement or Contract.

Note: The property consists of approximately 800 acres, gross, of which 600 is potentially usable for single family homes. We will be seeking a Comp Plan Amendment to change the designation to "Low Density Residential" which allows for two dwelling units per acre.



JUN 0 3 1998



PRIVETT & ASSOCIATES, INC. 200 SHADOWLAWN DRIVE ST. MARYS, GEORGIA 31558

UNITED WATER FLORIDA

Teinphune: 912/062-3738 Fax: 912/062-2728

May 26, 1998

LEGAL DESCRIPTION OF THE PLUMMERS CREEK PROJECT IN SECTIONS 11,12, 13 AND 14, TOWNSHIP 2 NORTH, RANGE 26 EAST, NASSAU COUNTY, FLORIDA.

FOR: RAYLAND COMPANY, INC.

ALL THAT CERTAIN TRACT OR PARCEL OF LAND LYING AND BEING IN SECTIONS 11, 12, 13 AND 14, TOWNSHIP 2 NORTH, RANGE 26 EAST, NASSAU COUNTY, FLORIDA AND BEING MORE PARTICULARLY DESCRIBED AS FOLLOWS: FOR A POINT OF BEGINNING COMMENCE AT THE POINT WHERE THE EASTERLY RIGHT-OF-WAY LINE OF EDWARDS ROAD (AN SO-FOOT RIGHT-OF-WAY AS NOW ESTABLISHED) INTERSECTS THE CURVED SOUTHERLY RIGHT-OF-WAY LINE OF STATE ROAD NO. 200/A-1-A (A VARIABLE WIDTH RIGHT-OF-WAY AS MONUMENTED) AND RUN IN AN EASTERLY DIRECTION ALONG THE ARC OF A CURVE IN SAID SOUTHERLY RIGHT-OF-WAY LINE. SAID CURVE BEING CONCAVE NORTHERLY AND HAVING A RADIUS OF 5779.58 FEET, A CHORD DISTANCE OF 1213.96 FEET TO THE POINT OF TANGENCY OF SAID CURVE, THE BEARING OF THE AFOREMENTIONED CHORD BEING NORTH 78-20'-43" EAST. RUN THENCE WORTH 72°-19'-01" EAST, CONTINUING ALONG THE SOUTHERLY RIGHT-OF-WAY LINE OF SAID STATE ROAD NO. 200/A-1-A. A DISTANCE OF 972.07 FEET TO A ONE-HALF INCH IRON PIPE AT THE WESTERLY MEAN HIGH WATER LINE OF PLUMMERS CREEK FOR A POINT HEREAFTER CALLED POINT "A"; THENCE RETURN TO THE POINT OF BEGINNING AND RUN SOUTH 08-11'-00" EAST. ALONG THE EASTERLY RIGHT-OF-WAY LINE OF SAID EDWARDS ROAD, A DISTANCE OF 890.87 FEET TO A POINT OF CURVATURE; RUN THENCE IN A SOUTHERLY DIRECTION ALONG THE ARC OF A CURVE IN SAID EASTERLY RIGHT-OF-WAY LINE, SAID CURVE BEING CONCAVE EASTERLY AND HAVING A RADIUS OF 4006.70 FEET, A CHORD DISTANCE OF \$50.76 FEET TO THE POINT OF TANGENCY OF SAID CURVE, THE BEARING OF THE AFOREMENTIONED CHORD BEING SOUTH 14"-16'-40" EAST; RUN THENCE SOUTH 20°-22'-20" EAST, CONTINUING ALONG SAID EASTERLY RIGHT-OF-WAY LINE, A DISTANCE OF 277.95 FEET TO A POINT OF CURVATURE; RUN THENCE IN A SOUTHERLY DIRECTION ALONG THE ARC OF A CURVE IN SAID EASTERLY RIGHT-OF-WAY LINE, SAID CURVE BEING CONCAVE WESTERLY AND HAVING A RADIUS OF 3859.75 FEET, A CHORD DISTANCE OF 965.28 FEET TO THE POINT OF TANGENCY OF SAID CURVE, THE BEARING OF THE AFOREMENTIONED CHORD BEING SOUTH 13"-11'-20" EAST; RUN THENCE SOUTH 06"-00'-20" EAST, CONTINUING ALONG SAID EASTERLY RIGHT-OF-WAY LINE, A DISTANCE OF 2634.11 FEET TO A POINT; RUN THENCE SOUTH 06"-30"-20" EAST, CONTINUING

۰.

Page 1 of 2

ALONG SAID EASTERLY RIGHT-OF-WAY LINE A DISTANCE OF 1387.83 FEET TO A POINT ON A SOUTHERLY LINE OF LANDS NOW OR FORMERLY OF RAYLAND COMPANY, INC. ACCORDING TO DEED RECORDED IN BOOK 579, PAGE 407 OF THE OFFICIAL RECORDS OF SAID COUNTY: RUN THENCE THE FOLLOWING FOUR (4) COURSES ALONG SAID SOUTHERLY LINE: NORTH 89°-28'-47" EAST. A DISTANCE OF 347.04 FEET TO A POINT; NORTH 88"-55'-34" EAST, A DISTANCE OF 415.56 FEET TO A POINT: NORTH \$5"-51'-56" EAST. A DISTANCE OF 769.07 FEET TO A POINT: NORTH 88°-53'-14" EAST. A DISTANCE OF 523.40 FEET TO A POINT: RUN THENCE SOUTH 01°-20'-31" EAST, A DISTANCE OF 761.38 FEET TO A POINT ON THE NORTHERLY LINE OF NASSAU LANDING SUBDIVISION; RUN THENCE THE FOLLOWING TIREE (3) COURSES ALONG LAST MENTIONED NORTHERLY LINE; SOUTH 73*-16'-31" EAST, A DISTANCE OF 1281.46 FEET TO A POINT: SOUTH 73*-14'-27" EAST. A DISTANCE OF 40.00 FEET TO A POINT; SOUTH 73"-14'-27" EAST, A DISTANCE OF 1054.65 FEET TO A POINT; RUN THENCE THE FOLLOWING EIGHT (8) COURSES NORTH 06°-58'-18" EAST. A DISTANCE OF 597.82 FEET TO A POINT: NORTH 69°-33'-54" EAST, A DISTANCE OF 269.44 FEET TO A POINT: SOUTH 01 - 35'-10" EAST, A DISTANCE OF 285.21 FEET TO A POINT; NORTH 76"-32"-47" BAST, A DISTANCE OF 627.55 FEET TO A POINT: NORTH 38°-28'-33" WEST, A DISTANCE OF 305.90 FEET TO A POINT; NORTH 48°-03'-14" WEST, A DISTANCE OF 311.24 FEET TO A POINT: NORTH 13"-28"-05" EAST, A DISTANCE OF \$12,21 FEET TO A POINT: SOUTH \$3*-21'-44" EAST, A DISTANCE OF 325 FEET. MORE OR LESS. TO THE WESTERLY MEAN HIGH WATER LINE OF PLUMMERS CRFEK THAT BEARS SOUTH 31-29'-45" EAST, \$330.52 FEET FROM SAID POINT "A"; RUN THENCE GENERALLY IN A NORTHERLY DIRECTION ALONG THE MEANDERINGS OF THE WESTERLY MEAN HIGH WATER LINE OF PLUMMERS CREEK, A DISTANCE OF 14.475 FEET, MORE OR LESS TO SAID POINT "A"; RUN THENCE SOUTH 72-19'-01" WEST, ALONG THE SOUTHERLY RIGHT-OF-WAY LINE OF SAID STATE ROAD NO 200/A-I-A. A DISTANCE OF 972.07 FEET TO A POINT OF CURVATURE; RUN THENCE IN A WESTERLY DIRECTION ALONG THE ARC OF A CURVE IN SAID SOUTHERLY RIGHT-OF-WAY LINE, SAID CURVE BEING CONCAVE NORTHERLY AND HAVING A RADIUS OF 5779.58 FEET, A CHORD DISTANCE OF 1213.96 FEET TO THE POINT OF BEGINNING. THE BEARING OF THE AFOREMENTIONED CHORD BEING SOUTH 78°-20'-43" WEST.

TAINBLE T ANN A

TAL #140044149

- **- -**

4.4.4.4.4

10. J. V. J.

LESS AND EXCEPT 48.59 ACRES IN THE SOUTHEAST QUADRANT OF THE ABOVE DESCRIBED LANDS

THE LAND THUS DESCRIBED CONTAINS 716 ACRES, MORE OR LESS AND IS SUBJECT TO ANY EASEMENTS OF RECORD LYING WITHIN.

