Florida Public Service Commission 2540 Shumard Oak Boulevard Tallahassee, Fl 32399

990194-WS

Re: Transfer of Owner ship of Lake Yale Utility Company

Enclosed please find original certificates from Lake Yale Utility Company. and Tariff for Water and Wastewater, along with check for 750.00.

leur IM

Norma Davis

Check received with filing and forwarded to Flocal for deposit. Flocal to factored a copy of check to Real with proof of deposit.

Initaje of person who forwarded check:

DOCUMENT NUMBER-DATE

FPSC-RECORDS/REPORTING

DEPOSIT DATE D 0 9 0 - FEB 2 2 1999

.

Florida Public Service Commission 2540 Shumard Oak Boulevard Tallahassee, Fl 32399

.

Re: Transfer of Owner ship of Lake Yale Utility Company

Enclosed please find original certificates from Lake Yale Utility Company. and Tariff for Water and Wastewater, along with check for 750.00.

Norma Davis

Check repaired with filling and for, the c or doparte. 1120 T o look Initials of person who forwarded check:

Florida Public Service Commission 2540 Shumard Oak Boulevard Tallahassee, Fl 32399

Re: Transfer of Owner ship of Lake Yale Utility Company

Enclosed please find original certificates from Lake Yale Utility Company. and Tariff for Water and Wastewater, along with check for 750.00.

en

Norma Davis

LAKE YALE TREATMENT ASSOCIATION 30600 TELEGRAPH ROAD, SUITE 2250 BINGHAM FARMS, MI 48025 NO 001031

NATIONS BANK, N.A. OF FLORIDA

63-4/630 FL AMOUNT:

\$750.00

DATE: 01/28/1999

Seven Hundred Fifty Dollars and 00 Cents

PAY TO THE PUBLIC SERVICE COMMISSION ORDER OF

LAKE YALE TREATMENT ASSOCIATI SIGNATUREV

STATE OF FLORIDA



DIVISION OF WATER & WASTEWATER CHARLES H. HILL DIRECTOR (850) 413-6900

Commissioners: Julia L. Johnson, Chairman J. Terry Deason Susan F. Clark Joe Garcia E. Leon Jacobs, Jr.

Public Service Commission

(TCER.PKG)

DATE

Re: Application for Transfer of Water Certificate No. 560 and/or Wastewater Certificate No. <u>4885</u> from <u>LAKEYALE UTILITY</u> in <u>LAKE</u> County Dear

Enclosed with this letter is an application package for transfer of a certificate of authorization for a regulated water and/or wastewater utility. Included in this package are:

- 1. Application for transfer of certificate pursuant to Section 367.071, Florida Statutes.
- 2. Chapter 367, Florida Statutes, contains the Commission's jurisdiction over private water and wastewater utilities in Florida. A copy of Section 367.071, which addresses applications for transfer of certificates is enclosed for your information.
- 3. Chapter 25-30, Florida Administrative Code, details the rules promulgated to carry out the jurisdiction of the Commission over private water and wastewater utilities. Copies of Rules 25-30.020, .025, .030, .032 and .037 regarding an application for transfer of certificate are enclosed for your information.
- 4. Sample publication/legal notice format and a list of utilities and governmental/regulatory agencies that must be notified in accordance with Commission Rule 25-30.030, Florida Administrative Code. Please note the expiration date on the list. If you have not performed the noticing by this date, you must request an updated list by contacting the undersigned.

5. Model water and wastewater tariffs which contain all of the utility's rules, regulations, rates and charges. Pursuant to Rule 25-30.037, Florida Administrative Code, the transferee is required to file the appropriate tariff

.

Page 2 Date

revisions reflecting the change in ownership. A computer disk containing the tariffs in word perfect format may be obtained by contacting the staff.

The original and five copies of the application and supporting documentation and the original and two copies of the tariff(s) must be filed with:

Director, Division of Records and Reporting Florida Public Service Commission 2540 Shumard Oak Boulevard Tallahassee, Florida 32399-0850

If you have any questions concerning this material, please feel free to contact either myself or a member of my staff, _____, at (850) 413-6900.

Sincerely,

John D. Williams Chief of Industry Structure and Policy Development

JDW/___/jn Enclosures

APPLICATION FOR SALE, ASSIGNMENT OR TRANSFER OF CERTIFICATE OR FACILITIES

(Pursuant to Section 367.071, Florida Statutes)

TO: Director, Division of Records and Reporting Florida Public Service Commission 2540 Shumard Oak Blvd. Tallahassee, Florida 32399-0850

The undersigned hereby makes application for the sale, assignment or transfer of (all or part) of Water Certificate No. <u>566</u> and/or Wastewater Certificate No. <u>4885</u> or facilities in

LAKe _____ County, Florida, and submits

the following information:

PART I APPLICANT INFORMATION

A) The full name (as it appears on the certificate), address and telephone number of the applicant:

LAKe VALE UTILITY COMPANY (352) 483-1377 (352) 483 -0208 Phone No. Fax No 11643 MARTEL COURT Lees burg FL 34788 City State Zin Code

Mailing address if different from street address

Internet address if applicable

PSC/WAW 7 (Rev. 8/95)

- B) The name, address and telephone number of the person to contact concerning this application: Norma DAVIS 353 + 83 - 1377Name Phone No. <u>116 Y 3 MARTE L CT</u> Street address <u>Lees Lurg FL 34788</u> City State Zip Code
- C)

т *і*

The full name (as it will appear on the certificate), address and telephone number of the buyer:

LAKE VALE TREATMENT ASSOC, INC Name of utility (352) 483-1377 (352) 483-0208 PHone No. Fax No.

<u>11643 MARTEL COURT</u> Office street address <u>Lees Burg FL 34788</u> City State Zip Code

Mailing address if different from street address

Internet address if applicable

D) Indicate the organizational character of the buyer: (circle one)

Corporation	Partnership	Sole Proprietorship
Other:	LLC	
	(specify)	

E) The date and state of incorporation or organization of the buyer:

STATUS:		ervice Commission sections on Back of Form)	FOR PSC USE ON Check#
Actual Return Estimated Return PERIOD COVERED: 01/01/1998 TO 10/27/1998	WS700 Lake Yale Utility Compard/b/a) 11643 Martel Court Leesburg, FL 34788-810 Please Complete Below If Office	- ·	S S Postmark Date Initials of Preparer
· · · · · · · · · · · · · · · · · · ·		······	
(SYSTEM'S NAME))	(ADDRESS)	(CITY/STATE)
 Unmetered Water Revenues (460) MEASURED WATER REVENUES Residential Revenues (461.1) Commercial Revenues (461.2) Industrial Revenues (461.3) Revenues from Public Authorities Multiple Family Dwelling Revenu TOTAL METERED SALES FIRE PROTECTION REVENUES Public Fire Protection (462.1) Private Fire Protection (462.2) TOTAL FIRE PROTECTION R Other Sales to Public Authorities (12) SALES FOR RESALE (466) Interdepartmental Sales (467) TOTAL WATER REVENUES Guaranteed Revenues (Include Re Forfeited Discounts (470) Miscellancous Service Revenues (472) Interdepartmental Rents (473) Other Water Revenues (474) Descent 	(461.4) es (461.5) (461.5) (461.5) (464) (464) (464) (471) (471)	\$ <u>\$</u> <u>\$</u> <u>\$</u> <u>\$</u> <u>\$</u> <u>\$</u> <u>\$</u> <u>\$</u>	
 TOTAL WATER OPERATING LESS: Expense for Purchased W NET WATER OPERATING REV Regulatory Assessment Fee Duc- LESS: Approved Prior-Period C NET REGULATORY ASSESSM Penalty for Late Payment Interest for Late Payment TOTAL AMOUNT DUE 	Vater From FPSC-Regulated Utility VENUES (Linc 23 Less Linc 24) (Multiply Line 25 by 0.045) redit ENT FEE (Linc 26 Less Line 27)	\$ <u>-327,972.46</u> \$	sss sss s_1,48470 s_1,48470 s_1,48470 s_1,48470 s_1,48470
*These amounts must agree with Annu- If service was purchased from a regul	ated utility, please insert its name:		·····


-1	uma K Dama	
-6	(Signature of System Official)	
	(Picase Print Nanic)	

(Title) Telephone Number (35.2) 589-28621	Eax Number ()
F.E.I. No.	

PSC/WAW-10 (Rev. 4/98)

Waste	water System Regulatory As	sessment ree ret	
Jul STATUS:	Florida Public Service Con (See Filing Instructions on Back of	mmission	FOR PSC USE ONL Check#
Estimated Return PERIOD COVERED: 01/01/1998 TO 10/27/1998	S700 ake Yale Utility Company (Lake V b/a) 643 Martel Court eesburg, FL 34788-8103	Yale Corporation	SS SPostmark Datc Initials of Preparer :
nove	· · · · · · · · · · · · · · · · · · ·		
	Please Complete Below If Official Mailing Ac	ddress Has Changed	· · · · · · · · · · · · · · · · · · ·
(System's Name)	(Address)	<u></u>	(City/State)
 Florida Public Service Commission Certificate WASTEWATER OPERATING REVENUES FLAT-RATE REVENUES Residential Revenues (521.1) Commercial Revenues (521.3) Revenues from Public Authorities (521.4) Multiple Family Dwelling Revenues (521.5) Other Revenues (521.6) TOTAL FLAT-RATE REVENUES Residential Revenues (522.1) Commercial Revenues (522.2) Industrial Revenues (522.3) Revenues from Public Authorities (522.4) Multiple Family Dwelling Revenues (522.3) Revenues from Public Authorities (522.4) Multiple Family Dwelling Revenues (522.5) TOTAL MEASURED REVENUES Revenues from Public Authorities (523) Revenues from Other Systems (524) Interdepartmental Revenues (525) TOTAL Lines 7+13+14+15+16) OTHER WASTEWATER REVENUES Guaranteed Revenues (Include Revenues fa Sales of Sludge (531) Forfeited Discounts (532) Rents From Wastewater Property (534) Interdepartmental Rents (535) Other WasTEWATER OPERATING REVENUES TOTAL OTHER WASTEWATER REVENUES Comer Wastewater Revenues (536) Describ TOTAL WASTEWATER OPERATING REVENUES LESS: Expense for Purchased Wastewate FPSC-Regulated Utility NET WASTEWATER OPERATING REVENUES Regulatory Assessment Fee Due – (Multip LESS: Approved Prior-Period Credit NET REGULATORY ASSESSMENT FE Penalty for Late Payment TOTAL AMOUNT DUE These amounts must agree with Annual If service was purchased from a regulate AS PROVUEE 	where A is the formula of the for	2,384.09 s	S S S S S S S S S S S S S S
	· · · · · · · · · · · · · · · · · · ·		
and correct statement. I am aware that pursua	ve-named vendor, have read the foregoing and dec int to Section 837.06, Florida Statutes, whoever know shall be guilty of a misdemeanor of the second de fficial Telephone N F.E.I. No	wingly makes a false statemen	

70ge1 - 55 ~ 一個能能開始的 2198 -125 LAKE YALE UTILITY COMPANY DIV OF LAKE YALE CORPORATION (4 ¹ 6 1 11643 MARTEL CT. LEESBURG, FL 34788 63-826/631 2 PH. 352-483-1377 PAY TO THE ORDER OF 70 100 OL D £ 1 052-001 100 North Bay Street Eustis, Fiorida 32726 arneti 11 Date G FOR STATE CONTRACTOR . ~ -ALLER REAL FORM CALARKE AMERICAN 11.20101412 177 M 11 22 14 LAKE YALE UTILITY COMPANY DIV OF LAKE YALE CORPORATION 2197 11643 MARTEL CT. 63-626/63 LEESBURG, FL 34788 12 Ν, PH. 352-483-1377 PAY TO THE ORDER OF 4 RS . **M** 052-001 100 North Bay Street Eustis, Florida 32728 ണ U FOR 1 PO36-GREATIKE AMERICAN



10/15/98 L Bythebet J Dage J As

Lake Yale Utility-98 **Balance Sheet** As of October 15, 1998

	Oct 15, '98
ASSETS	
Current Assets	
Checking/Savings LAKE YALE UTILI	5,723.11
	5,723.11
Total Checking/Savings	5,725.17
Accounts Receivable Receivables	3,640.07
Total Accounts Receivable	3,640.07
Total Current Assets	9,363.18
Fixed Assets	2 2
Chlorine Pump Water Conceptor Regulator	267.50 790.14
Water Generator Regulator Rebuild/lift station MP30pumps	3,933.52
Disc/Sewer Plant	475.00
AIR COMPRESSOR	139.09
Detecto Scale	150.00
Blower	1,007.00
Chlorinator	642.00 1,545.84
Flange- Spool- Meters	15,714.84
Motor/ Sewer Pl	1,623.30
Printer	504.99
Propeller Assem	382.30
Sewer Plant	94,050.25
Utility Equip	1,444.43
Accum Deprec	
Total Fixed Assets	52,123.36
Other Assets	656.25
Loan Origination fee	· · · · · · · · · · · · · · · · · · ·
Total Other Assets	656.25
TOTAL ASSETS	62,142.79
LIABILITIES & EQUITY Liabilities	
Current Liabilities	
Other Current Liabilities	
Lake Yale Estates	10,406.11
Payroll-FL-SUI	93.81 160.39
Payroll-FUTA Barnett Loan	108,468.36
Payroll-FICA	95.12
Payroll-FWH	134.00
Payroll-MCARE	-5.86
Total Other Current Liabilities	119,351.93
Total Current Liabilities	119,351.93
Long Term Liabilities	10 F00 00
Lake Yale Corp	62,500.00
Total Long Term Liabilities	62,500.00
Totel Liabilities	181,851.93
Equity	77 5 40 4 4
Earnings	-27,540.11 19,558.24
Net Income Utility Foulty	-111,727,27
Utility Equity	A
Total Equity	-119,709.14
TOTAL LIABILITIES & EQUITY	62,142.7B

Page 1

EXN' G FLAKE YALE UTILITY CO.

1 - Well House Located in Sandpiper with a 5000 Gal. Storage

1 - 6" Well with Submersible Pump and Standby Generator with all the Equipment.

Total Supply of Plastic Pipe and Fittings.

Extra Pumps and Parts for Water Operation.

1 - Extra Generator (Self Contained) Not in Service.

Christmas Decorations and Lights.

1 - Well House Located In Lake Yale Estates with a 5000 Gal. Storage Tank.

1 - 4" Well with a Submergible Pump.

1 - 10" Well with a Surface Pump.

1 Gas Chlorination Room with Tank of Gas.

All Water and Waste Water Lines Running Throughout Lake Yale Estates, Sandpiper Mobile Home Manor and Kings Peninsula.

The 55000 Gallon Waste Water Treatment Plant Located In Lake Yale Estates with Storage Area Fenced.

All Equipment for the Operation of the Waste Water Plant.

2 Lift Stations Located on Lake Yale Estates Property.

3 Lift Stations Located on Sandpiper Property.

- C) Exhibit ______ - A copy of the contract for sale and all auxiliary or supplemental agreements, which shall include, if applicable:
 - (1) Purchase price and terms of payment. 300,000 CASh
 - (2) A list of and the dollar amount of the assets purchased and liabilities assumed or not assumed, including those of nonregulated operations or entities.
 - (3) A description of all consideration between the parties, for example, promised salaries, retainer fees, stock, stock options, assumption of obligations.

The contract for sale shall also provide for the disposition, where applicable, of the following:

- (a) Customer deposits and interest thereon;
- (b) Any guaranteed revenue contracts;
- (c) Developer agreements;
- (d) Customer advances;(e) Debt of the utility; and
- (f) Leases.
- A statement regarding the disposition D) Exhibit ____ of any outstanding regulatory assessment fees, fines or refunds owed.
- Exhibit (ASH) A statement describing the financing the purchase. E)
- Exhibit ASH A list of all entities upon which the F) applicant is relying to provide funding to the buyer, and an explanation of the manner and amount of such funding, which shall include their financial statements and copies of any financial agreements with the utility. This requirement shall not apply to any person or entity holding less than 10 percent ownership interest in the utility.
- G) Exhibit - The proposed net book value of the system as of the date of the proposed transfer. If rate base (or net book value) has been established previously by this Commission, state the Order No. and date issued. Identify all adjustments made to update this rate base (or net book value) to the date of the proposed transfer.
- Exhibit . ____ - A statement setting forth the reasons H) for the inclusion of an acquisition adjustment, if one is requested. (An acquisition adjustment results when the purchase price of the utility differs from the original cost calculation.)

- F) If the buyer is a corporation, list the names, titles, and addresses of corporate officers and directors. (Use additional sheet if necessary). Peter Beer 18700W/OMINERd Southfield, mi 48075 (Managung Member IVAN Bhoch 30600 Tehe gRAPHRA 2250 Bingham FARMS, MI 48025
- G) If the buyer <u>is not</u> a corporation, list the names, titles, and addresses of all persons owning an interest in the organization. (Use additional sheet if necessary.)

PART II FINANCIAL AND TECHNICAL INFORMATION

- A) Exhibit <u>N</u> A statement indicating how the transfer is in the public interest, including a summary of the buyer's experience in water and/or wastewater utility operations, a showing of the buyer's financial ability to provide service and a statement that the buyer will fulfill the commitments, obligations and representations of the seller with regard to utility matters.
- B) List the names and locations of other water and/or wastewater utilities owned by the buyer and PSC certificate numbers, if any.

3

Explusive Reege S

Second Revised Sheet No. 17.0 Cancels First Revised Sheet No. 17.0

NAME OF COMPANY: Lake Yale Utility Company

WATER TARIFF

RESIDENTIAL SERVICE

RATE SCHEDULE RS

AVAILABILITY Available throughout the area served by the Company.

APPLICABILITY For water service for all purposes in private residences and individually metered apartment units.

LIMITATIONS Subject to all of the Rules and Regulations of this tariff and General Rules and Regulations of the Commission.

BILLING PERIOD Monthly

RATE	-	<u>METER SIZE</u>	BASE FACILITY CHARGE
		5/8" x 3/4"	\$ 9.40
		3/4"	14.10
		1"	23.50
		1 1/2"	47.00
		2"	75.20
	•	3"	150.39
		4 "	235.00
		6"	469 . 99
		8 " · · · ·	751.98
		Gallonage Charge	
		Per 1,000 Gallons	1.72

Base Facility Charge MINIMUM CHARGE

TERMS OF PAYMENT -Bills are due and payable when rendered and become delinquent if not paid within twenty (20) days. After five (5) working days written notice is mailed to the customer separate and apart from any other bill, service may then be discontinued.

08/01/1998 EFFECTIVE DATE Leroy K. New ISSUING OFFICER

TYPE OF FILING 1998 Price Index President

TITLE

FLORIDA PUBLIC SERVICE COMMISSION

APPROVED

.

 $\frac{1}{2}$

 $\sqrt{1}$

з.,

Ϊ.

A.,

DOCKET NO. ____N/A

ORDER NO. ____N/A

EFFECTIVE DATE ____ August 1, 1998

Charle H theo

DIRECTOR DIVISION OF WATER AND WASTEWATER

Second Revised Sheet No. 16.0 Cancels First Revised Sheet No. 16.0

NAME OF COMPANY: Lake Yale Utility Company

WATER TARIFF

GENERAL SERVICE

RATE SCHEDULE GS

<u>AVAILABILITY</u> - Available throughout the area served by the Company.

<u>APPLICABILITY</u> - For water service to all customers for which no other schedule applies.

LIMITATIONS - Subject to all of the Rules and Regulations of this tariff and General Rules and Regulations of the Commission.

BILLING PERIOD - Monthly

-	<u>METER_SIZE</u>	BASE FACILITY CHARGE
	5/8" x 3/4"	\$ 9.40
	3/4"	14.10
	1"	23.50
	1 1/2"	47.00
	2"	75.20
•	3"	150.39
	4 "	235.00
	6"	469.99
	8"	751.98
	Gallonage Charge	
	Per 1,000 Gallons	1.72
	-	5/8" x 3/4" 3/4" 1" 1 1/2" 2" 3" 4" 6" 8" Gallonage Charge

MINIMUM CHARGE - Base Facility Charge

<u>TERMS OF PAYMENT</u> - Bills are due and payable when rendered and become delinquent if not paid within twenty (20) days. After five (5) working days written notice is mailed to the customer separate and apart from any other bill, service may then be discontinued.

EFFECTIVE DATE-08/01/1998Leroy K. NewISSUING OFFICERTYPE OF FILING-1998 Price IndexPresident

President TITLE

APPROVED

AUTHORITY NO. <u>WS-98-0104</u>

DOCKET NO. N/A

ORDER NO. N/A

EFFECTIVE DATE August 1, 1998

Charle H Hiel

DIRECTOR DIVISION OF WATER AND WASTEWATER

Second Revised Sheet No. 18.0 Cancels First Revised Sheet No. 18.0

NAME OF COMPANY: Lake Yale Utility Company

WASTEWATER TARIFF

RESIDENTIAL SERVICE

RATE SCHEDULE RS

- AVAILABILITY Available throughout the area served by the Company.
- <u>APPLICABILITY</u> For wastewater service for all purposes in private residences and individually metered apartment units.
- LIMITATIONS Subject to all of the Rules and Regulations of this tariff and General Rules and Regulations of the Commission.
- BILLING PERIOD Monthly

RATE - All meter sizes \$ 9.78 Gallonage Charge Per 1,000 Gallons \$ 2.48

- MINIMUM CHARGE Base Facility Charge
- <u>TERMS OF PAYMENT</u> Bills are due and payable when rendered and become delinquent if not paid within twenty (20) days. After five (5) working days written notice is mailed to the customer separate and apart from any other bill, service may then be discontinued.

EFFECTIVE DATE - 08/01/1998 Leroy K. New ISSUING OFFICER

<u>TYPE OF FILING</u> - <u>1998 Price Index</u>

President TITLE FLORIDA PUBLIC SERVICE COMMISSION

APPROVED

AUTHORITY NO. <u>WS-98-0104</u>

DOCKET NO. N/A

ORDER NO. N/A

EFFECTIVE DATE _____ August 1, 1998

Charles H. H.E.

1

DIRECTOR DIVISION OF WATER AND WASTEWATER

Second Revised Sheet No. 17.0 Cancels First Revised Sheet No. 17.0

NAME OF COMPANY: Lake Yale Utility Company

WASTEWATER TARIFF

GENERAL SERVICE

RATE SCHEDULE GS

AVAILABILITY	-	Available throughout the area served by the Company.
<u>APPLICABILITY</u>	-	For wastewater service to all customers for which no other schedule applies.
LIMITATIONS	-	Subject to all of the Rules and Regulations of this tariff and General Rules and Regulations of the Commission.
BILLING PERIOD	-	Monthly
RATE	_	METER SIZE BASE FACILITY CHARGE 5/8" x 3/4" \$ 9.78 3/4" 14.67 1" 24.43 1 1/2" 48.88 2" 78.20 3" 156.40

	2"	78.20
	3"	156.40
•	4"	244.38
	6"	488.74
	8"	782.00
	Gallonage Charge	
	Per 1,000 Gallons	2.97

MINIMUM CHARGE - Base Facility Charge

<u>TERMS OF PAYMENT</u> - Bills are due and payable when rendered and become delinquent if not paid within twenty (20) days. After five (5) working days written notice is mailed to the customer separate and apart from any other bill, service may then be discontinued.

<u>EFFECTIVE DATE</u>		08/01/1998	<u>Leroy K. New</u> ISSUING OFFICER
TYPE OF FILING	-	1998 Price Index	<u>President</u> TITLE

FLORIDA PUBLIC SERVICE COMMISSION

APPROVED

AUTHORITY NO.	WS-98-0104	
---------------	------------	--

DOCKET NO. N/A

ORDER NO. N/A

EFFECTIVE DATE _____ August 1, 1998

Charle H the

DIRECTOR DIVISION OF WATER AND WASTEWATER

Lake Yale Utility Profit and Loss January through December 1995

Jan - Dec '95

Income Change Owner Gallons New Service Service Charge sprinkler only Wastewater Base Water Base Rate	270.00 23,646.39 7,335.00 15.00 332.93 25,266.08 24,443.34 81,308.74
Total Income	
Expense Accountant Avatar Utility Bank Charges Chemicals computer consul Dues Electric Insurance Interest Licenses & Fees Meter Reader Office Payroll Comp FICA Comp MCARE Payroll - Other	350.00 1,977.05 113.00 432.10 550.00 106.40 5,968.19 1,403.08 15,904.93 565.00 1,342.00 691.72 1,861.38 434.73 15,912.72
Total Payroll	18,208.83
Postage Property taxes Regulatory Fee sewer	148.50 7,948.80 1,624.52
- Clean Lines Repairs Service sewer - Other	2,856.14 9.04 6,000.00 1,682.56
Total sewer	10,547.74
Telephone testing Travel employee water	426.31 4,742.00 155.40 517.47
Total Expense	73,723.04
Net Income	7,585.70

)2/15/96

01/15/97

Lake Yale Utility-96 Profit and Loss January through December 1996

	Jan - Dec '96
Income Change Owner Gallons New Service sprinkler only Wastewater Base Water Base Rate	270.00 24,349.85 3,425.00 1,217.76 26,170.48 25,327.50
Total Income	80,760.59
Expense repairs generator check printing Accountant Avatar Utility Bank Charges Chemicals computer consul Dues Electric Insurance Interest Licenses & Fees Meter Reader Office Payroll	32.28 75.53 375.00 2,190.02 201.65 373.94 210.00 106.40 5,968.03 2,027.85 14,468.68 1,392.50 1,435.50 44.07 82.37
FL-SUI FUTA Gross Wages Comp FICA Comp MCARE Payroll - Other	60.20 9,705.67 29.74 -311.42 6,210.05
Total Payroll	15,776.61
Postage Property taxes Regulatory Fee sewer	153.68 3,000.00 3,332.68
Clean Lines Repairs Service sewer - Other	2,239.50 148.54 6,000.00 203.90
Total sewer	8,591.94
Telephone testing Travel employee water	297.08 1,325.00 467.47 1,645.46
Total Expense	63,491.37
Net Income	17,269.22



Department of Environmental Protection

Lawton Chiles Governor Central District 3319 Maguire Boulevard, Suite 232 Orlando, Florida 32803-3767

Virginia B. Wetherell Secretary

OCD-C-WW-97-0823

LAKE YALE CORPORATION 11643 MARTEL COURT LEESBURG FL 34788

ATTENTION WILLIAM C. MILLER SECRETARY

> Lake County - DW Lake Yale Estates Wastewater Facility - Permit No. FLA010547

Dear Mr. Miller:

On October 6, 1997, Department personnel conducted a routine inspection of your wastewater treatment plant. At the time of the inspection, the overall operation of your facility was found to be in substantial compliance with the terms and conditions in Permit No. FLA010547. A copy of the inspection report is enclosed for your review.

Your continued cooperation with our domestic waste program is appreciated. If you have any questions, contact me at the above address or at (407) 893-3317.

Sincerely,

Environmental Specialist Wastewater Compliance/Enforcement

Date: Movember 4, 1997

PFD/lak

Enclosure

cc: Lake County Code Enforcement

"Protect, Conserve and Manage Florida's Environment and Natural Resources"



Department of **Environmental Protection**

Lawton Chiles Governor

 $i_i B$

Central District 3319 Maguire Boulevard, Suite 232 Orlando, Florida 32803-3767

Virginia B. Wethereli Secretary

STATE OF FLORIDA DOMESTIC WASTEWATER FACILITY PERMIT

PERMITTEE:

Lake Yale Utility Company Mr. William C. Miller Secretary 11643 Martel Court Leesburg, FL 34788 PERMIT NUMBER: ISSUANCE DATE: EXPIRATION DATE: FACILITY I.D. NO: PATS NUMBER: GMS I.D. NO.: FLA010547 _5/8/97 April 30, 2002 FLA010547 301302 3035P00471

FACILITY:

Lake Yale Estates WWTF 37802-32 C.R. 452 Lake County Leesburg, FL Latitude: 28° 54' 05" N Longitude: 81° 45' 40" W

This permit is issued under the provisions of Chapter 403, Florida Statutes, and applicable rules of the Florida Administrative Code. The above named permittee is hereby authorized to operate the facilities shown on the application and other documents attached hereto or on file with the Department and made a part hereof and specifically described as follows:

TREATMENT FACILITIES:

An existing 0.055 mgd annual average daily flow (AADF) permitted capacity extended aeration domestic wastewater treatment plant consisting of influent screening, aeration, denitrification (anoxic tanks), secondary clarification, chlorination, and aerobic digestion of residuals with:

REUSE:

Land Application: An existing 0.055 mgd AADF permitted capacity rapid-rate infiltration basin (R001) consisting of three percolation ponds with a total wetted area of 0.23 acres (10,000 square feet). Land application system R001 is located approximately at latitude 28° 52' 55" N, longitude 81° 41' 35" W.

IN ACCORDANCE WITH: The limitations, monitoring requirements and other conditions as set forth in Pages 1 through 15 of this permit.

"Protect, Conserve and Manage Florida's Environment and Natural Resources"

- I) The full name, address and telephone number of the person who has possession of the books and records of the seller: $\frac{W_{1}LL_{1}Am}{Name} C MILLeR (352) 589-2882$ Phone No. Phone No. $\frac{119}{Street address} Face CIRCLE$ Street address FL 34778City State Zip Code
- J) Exhibit ______ If the books and records of the seller are not available for inspection by the Commission or are not adequate for purposes of establishing the net book value of the system, a statement by the buyer that a good faith, extensive effort has been made to obtain such books and records for inspection by the Commission and detailing the steps taken to obtain the books and records.
- K) Exhibit ______ A statement from the buyer that is has obtained or will obtain copies of all of the federal income tax returns of the seller from the date the utility was first established, or rate base was last established by the Commission or, if the tax returns have not been obtained, a statement from the buyer detailing the steps taken to obtain the returns.
- L) Exhibit _____ A statement from the buyer that after reasonable investigation, the system being acquired appears to be in satisfactory condition and in compliance with all applicable standards set by the Department of Environmental Protection (DEP)

If the system is in need of repair or improvement, has any outstanding Notice of Violation of any standard set by the DEP or any outstanding consent orders with the DEP, the buyer shall provide a list of the improvements and repairs needed and the approximate cost to make them, a list of the action taken by the utility with regard to the violation, a copy of the Notice of Violation(s), a copy of the consent order and a list of the improvements and repairs consented to and the approximate cost to make them.

PART III NOTICE OF ACTUAL APPLICATION

A) Exhibit ______ - An affidavit that the notice of actual application was given in accordance with Section 367.045(1)(a), Florida Statutes, and Rule 25-30.030, Florida Administrative Code, by regular mail to the following: the governing body of the municipality, county, or counties in which the system or the territory proposed to be served is located;

ι I

- (2) the privately owned water and wastewater utilities that hold a certificate granted by the Public Service Commission and that are located within the county in which the utility or the territory proposed to be served is located;
- (3) if any portion of the proposed territory is within one mile of a county boundary, the utility shall notice the privately owned utilities located in the bordering counties and holding a certificate granted by the Commission;
- (4) the regional planning council;
- (5) the Office of Public Counsel;
- (6) the Public Service Commission's Director of Records and Reporting;
- (7) the appropriate regional office of the Department of Environmental Protection; and
- (8) the appropriate water management district.

Copies of the Notice and a list of entities noticed shall accompany the affidavit. THIS MAY BE A LATE-FILED EXHIBIT.

- B) Exhibit ______ An affidavit that the notice of actual application was given in accordance with Rule 25-30.030, Florida Administrative Code, by regular mail or personal delivery to each customer of the system being transferred. A copy of the Notice shall accompany the affidavit. THIS MAY BE A LATE-FILED EXHIBIT.
- C) Exhibit ______ Immediately upon completion of publication, an affidavit that the notice of actual application was published once in a newspaper of general circulation in the territory in accordance with Rule 25-30.030, Florida Administrative Code. A copy of the proof of publication shall accompany the affidavit. THIS MAY BE A LATE-FILED EXHIBIT.

PART IV FILING FEE

Indicate the filing fee enclosed with the application:

	(for	water)	and	750.00	(for
wastewater).					

<u>Note</u>: Pursuant to Rule 25-30.020, Florida Administrative Code, the amount of the filing fee as follows:

- (1) For applications in which the utility to be transferred has the capacity to serve up to 500 ERC's, the filing fee shall be **\$750**.
- (2) For applications in which the utility to be transferred has the capacity to serve from 501 to 2,000 ERC's the filing fee shall be **\$1,500**.
- (3) For applications in which the utility to be transferred has the capacity to serve from 2,001 ERC's to 4,000 ERC's the filing fee shall be **\$2,250**.
- (4) For applications in which the utility to be transferred has the capacity to serve more than 4,000 ERC's the filing fee shall be \$3,000.

PART V OTHER

- A) Exhibit ______ Evidence that the utility owns the land where the utility treatment facilities are located. Or, where the utility does not own the land, a copy of the agreement which provides for the long term, continuous use of the land, such as a 99-year lease. The Commission may consider a written easement or other cost-effective alternative.
- B) Exhibit _____ The original and two copies of sample tariff sheets reflecting the new name of the utility, the existing rates and charges and territorial description of the water and/or wastewater systems. Sample tariff(s) are attached.
- C) Exhibit ______ The utility's current certificate(s) or, if not available, an explanation of the steps the applicant took to obtain the certificate(s).

PART VI AFFIDAVIT

I Ivan Bloch (applicant) do solemnly swear or affirm that the facts stated in the foregoing application and all exhibits attached thereto are true and correct and that said statements of fact thereto constitute a complete statement of the matter to which it relates.

BY:

Applicant's Signature

IVAN BLOCH Applicant's Name (Typed)

MEMBER Applicant's Title *

Subscribed and sworn to before me this 28^{4}

1999 of Lary

Notary Public DIANE GUIDEPT NOTARY PUBLIC - OAKLAND CONSTY, MI MY COMMISSION EXPIRES 01/10/01

* If the applicant is a corporation, the affidavit must be made by the president or other officer authorized by the by-laws of the corporation to act for it. If the applicant is a partnership or association, a member of the organization authorized to make such affidavit shall execute same.

Notice to customer of Lake Yale Utility Company

LEGAL NOTICE

Notice is hereby given on <u>Hul</u> <u>999</u> pursuant to_ Section 367.071, Florida Statues, of the application for a transfer of Water Certificate No<u>560 W</u> and Wastewater Certificate No <u>488s held by Lake Yale Corporation/dba Lake Yale Utility Company</u> to <u>Lake Yale Treatment Associates</u>, <u>Inc.</u> providing service to the following described in <u>Lake County Florida</u>

Begin 1802.38 feet North of the Southeast corner of the NE 1/4 of Section 25, Township 18 South, Range 25 East, Lake County, Florida. From said point of beginning Run North along the East line of the NE 1/4 section 25 to the Southeast corner of Section 24, Township 18 South, Range 25 East; Thence continue North along East line of the Southeast 1/4 of section 24 to the waters of Lake Yale. Thence run Westerly along and with said waters to the West line of E 1/2 of the SE 1/4 of the SE 1/4 Section 24; Thence run South along said West line to the South line of Section 24. Thence along said Section line run West to the East line of the W 1/2 of the SE 1/4 of Section 24. Thence along said East line run North to the waters of Lake Yale.

Any objection to the said application must be made in writing and filed with the Director, Division of Records and Reporting, Florida Public Service Commission, 2540 Shumard Oak Boulevard, Tallahassee, Florida 32399-0850, within thirty (30) days from the date of this notice. At the same time, a copy of said objection should be mailed to the applicant whose address is set forth below. The objection must state the ground for the objection with particularity.

Transfer will not effect rates, that are presently charged.

Lake Yale Utility Treatment Assoc. Inc 11643 Martel Court Leesburg, Fl 34788

Phone 352-483-1377

N.

		\sim		
5	ACCOUNT NUMBER	NAME	SIL ADDRESS	CL. W
5	8-3-01-0070-1-2	ALAKS, EDWARD	107 LAKE SHORE CIR	R
2	8-3-01-0071-1-1	ALAKS, EDWARD ALEXANDER, ED	107 LAKE SHORE CIR 121 MAYWOOD DR	R
	<u>8-3-01-1335-1-1</u> 8-3-01-0875-1-9	APPLEBY, CARLENE	1101 SUNSET CT	R B
2	8-3-01-0465-2-3	BAKER, KENNETH P	509 CARDINAL DR	R
3	8-3-01-0490-14	BALKWILL, CHARLES	513 CARDINAL DR	R
4	8-3-01-0425-1-4	BARANZYK, GERALD BASILA, JOSEPH	LOT 15 KINGS PENS	R R
6	8-3-01-0117-1-7	BEALL, THOMAS	809 PINE DR	R
7	8-3-01-1300-1-2	BEALLIE, PAIRICK	127 MONTICELLO ST - 709 FLAMINGO DR	· R
8	⁶ / ₈₋₃₋₀₁₋₀₇₂₅₋₂₋₉	BEEBE, GENE A	ICK 613 SANCPIPER DR	
9	8-3-01-0580-2-3	BISHOP, BARNEY	Second AID ALALLA DA	Real Second
11	8-3-01-0980-1-1- 8-3-01-0275-1-5	BINCH ORGANIZATIC	NEEZZS N LAKE SHOKE SK	R
12	8-3-01-0020-1-3	BLOCK ORGANIZATIO	N SAND PIPER	R
13 14	8-3-01-0025-1-8	BLUCK ORGANIZATIC	IN 229 LAKE SHORE CIR	R
15	8-3-01-0035-1-6 8-3-01-0060-1-4	BLOCK-ORGANIZATIC	N LAKE SHORE DR	R
16	8-3-01-0625-1-2	BLOCK ORGANIZATI	IN SUNSEL & SANDITICK	R S
17 No	8-3-01-0955-1-2	BLOCK ORGANIZATIO	IN 1412 AZALEA DR	A CONTRACTOR OF A CONTRACT
18	8-3-01-0985-1-6 8-3-01-0995-1-4	BLOCK ORGANIZATI	IN FRONT ENTRANCE	R
20	8-3-01-1000-1-5	BLOCK URGANIZATI	UN FRUNI ENIRANCE	<u> </u>
21	8=3-01-1005-1-0-	BLOCK-ORGANIZATI		R See
22	¹ 8-3-01-1220-1-9	BLOCK ORGANIZATI BLOCK ORGANIZATI	ON MAYWOOD/MONTICELLO	R R
23	8-3-01-1315-1-5 8-3-01-1540-1-2	BLOCK-ORGANIZATI		R
25	8-3-01-1545-1-7	BUDCK ORGANIZATI	GN MATHUGU UN	R
26	8-3-01-1550-1-9	BLOCK ORGANIZATI BLOCK ORGANIZATI		8
27	8-3-01-1555-1-4-	BI DCK ORGANIZATI	ON 32 MARTEL CT	R III
29	8-3-01-1800-1-7 8-3-01-0660-1-8	Selamenta in the second of the A-NI 🗖	STRAMMANA PINC UN	R
30	8-3-01-0840-1-1-	BRICKER, PHYLLIS	814 PINE DR	R
31	8-3-01-0910-2-4	BROOKS, LORINDA BROWN, STANLEY	708 FLAMINGO DR	R.
32 33	8-3-01-0785-3-4 8-3-01-0205-3-6-	BROWN - W-DUDLEY	307 MAGNOLIA DR	R
34	8-3-01-0940-1-0	BURKE, ROBERT	909 QUAIL DR 232 N LAKE SHORE DR	R
35	8-3-01-0290-3-2	BURMAN , ANNA	109 LAKE SHORE CIR	
36	8-3-01-0065-3-5-	BURNS, CARMEN BURNS, RUBERT	117 LAKE SHOKE CIR	R R
37 38	8-3-01-0040-1-9 8-3-01-0815-1-2	BUTTON, WADE	704 FLAMINGO DR	
39	-8=3=01=0015=1=0		N 234 N LAKE SHORE DE	R
40	8-3-01-0915-5-2			Real Real
41	8-3-01-0475-1-3 8-3-01-0476-1-2	transformer and the second	412 OAK DR	R
43	8-3-01-0525-1-3	CARPENTER, MARI	E 424 DAK DR BOZ FINE DR	R
. 44	8-3-01-0045-1-8	CHAIN, DOROTHY	802 FINE DR	R.
45	8-3-01-0805-1-4		310 MAGNULIA DR	
47	8-3-01-0375-3-0 8-3-01-0410-1-1	CLAUSER, JOHN	302 MAGNOLIA DR	R
40	8-3-01-0740-1-2	COFFINIJIM		R
49 50	8-3-01-0635-1-0	CUNNURS; LILLIN	703 FLAMINGO DR	R R
51	8-3-01-0675-1-1 8-3-01-0268-1-4	COTTONCALVIN	321 MAGNULIA DR	R
52	8-3-01-0270-1-0		ZZA N LANE SHUNE H	
· 53				
55		•		
56	F	, ,		
🗇 C7	i			

فننه				
6 [a de la companya 🦰 de la companya de la compa			
5	ACCOUNT NUMBER AME		S TH ADDRESS	CL W
\$ 4				
3	8-3-01-0695-1-7 COYLE, GRACE		614 SANDPIPER DR	R
2	8-3-01-0555-1-6 CRANE, MILT		619 SANDPIPER DR	R
SIL		. <u>L</u> a la	123 MAY WOOD DR	Real Real
	8-3-01-0178-1-3 DON, JEANE		38522 LANGLOIS PL LOT	4 R
2	8-3-01-0162-1-1 DONNELLAN, THOMAS	À		· R
Q . 3			505 CARDINAL DR	<u> </u>
u . 4			88 MAYWOOD DR	R
- 5		•	SE MAYNOOD DR	
5		-	42 SUSSEX WAY	R
×			228 N LAKE SHORE DR	R
, R			107 STANWOOD WAY	R
5 0			107 STANWOOD WAY	T
2, 9 10			319 MAGNOLIA DR	R
11			813 PINE DR	R A
		15	11348 SUSSEX HILL WAY	R
6 12	8-3-01-1050-1-4 EVANS, DUUG		11848 SUSSEX HILL WAY	
13	8-3-01-1051-1-3 EVANS, DOUG		208 N LAKE SHORE DR	R
, 14 , 15	8-3-01-0215-2-5 FAUCETT; JONH		. 305 MAGNULIADR	<u>R</u>
<u>ک</u> ا	8-3-01-0400-3-9 FEDDRCHAK, DONALD	· · · · · · · · · · · · · · · · · · ·	315 MAGNOLIA DR	R
16	8-3-01-0240-3-3 FERGUSUN, ROBERT		B12 PINE DR	R
17	8-3-01-0905-1-3 FOX, GWEN		504 CARCINAL DR	R
1 18	8-3-01-0620-1-7 FRANTZ, LYNN		710 FLAMINGD OR	R
19	8-3-01-0770-1-5 FUNK, WILLIAM		427 UAK DR	R
20	8-3-01-0295-1-1 GAGE, ROSE MARIE		- 427 UAN DR 809 PINE DR	R
12 21	8-3-01-0835-2-6 GANACHE, RUBERT A		413 DAK DR	R
22	8-3-01-0355-2-6 GARRETT, ATHLEEN		1102 SUNSET CT	R I
23	8-3-01-0880-2-0 GARRISON, HALTER		125 MONTICELLO ST	RIA RIA
C2 24	8-3-01-1-305-2-5			R
25	8-3-01-1175-1-4 GERWIG, WILLIAM		68 MAYWOOD DR	
26			68 MAYHOUD DR (SPRINK	
(<u>2</u> 27	9-3-01-1015-1=8		35 MAYNOUD DR	
28	8-3-01-1016-1-7 GHIOTO, JOE		LOT 35	D.
29		1	706 FLAMINGO DR	
(¹ 3, 30	8-3-01-0925-1-9 GOBBI, MICHAEL			
77 31			708 FLAMINGO DR	R
32	8-3-01-0495-1-9 GDERES, ELEANORE		515 CARDINAL DR	K.
تة ع <u>ن</u>	8-3-01-0775-1-0GOLDEY, LELA	7	823 PINE DR	
	·		LOT 3 KINGS PENS	R
3:	1 8-3-01-0050-2-4 GRIFFIS, CHUCK	1. 1847 -	113 LAKE SHORE CIR	R T
(g) ³⁰		بردا: مشمط به	113 LAKE SHORE DR	المعدارة وسيعيد ويتبائدها لأريهم والمسيرين
3			36 MAYWUJU DR	R
3	8-3-01-0615-1-4 HARDING, IRMA		605 SANDPIPER DR	R
(3 ^{, 3}	8-3-01-0045-1-4 HARRIS, CORALAN		115 LAKE SHORE CIR	
4	8-3-01-1535-1-9 HARVEY, GEURGE		84 MAYWOUD DR	
.1	8-3-01-1536-1-8 HARVEY, GEORGE			T
4: 1		(0),5	311 MAGNULIA DR	R R
1	8-3-01-0685-1-9 HENKEL, ROSE		612 SANDPIPER DR	R
4	8-3-01-0395-2-8 HENLEY, JAMES		405 DAK DR	R
(45 A	6-3-01-0310-1-2 HENRY - RUBERT		423 UAK DR	R
	6 8-3-01-0825-1-0 HERMSEN, JUSEPH		702 FLAMINGO DR	R
	7 8-3-01-0305-2-7 HULETTE, NORRIS		1304 DAK CT	R
Ge 1	8 8-3-01-0320-1-0 HULLER, DON			R
	8-3-01-0420-1-9 HUTCHINSUN, WAYN	Ξ	401 DAK DR	R
	8-3-01-0965-1-0 JEWELL, WANDA	_	1404 AZALEA DR	2
(5)	B-3-01-0545-1-9 JOHNSON, HARULD	R	621 SANDPIPER DR	R
	8-3-01-0750-1-9 JOHNSON, MRS R		827 PINE DR	
	3] 이 것 이 나는 것 이 가지는 것이 가지 않는 것같은 가슴을 만들는 것 같아요. 이 것 같아요. 이 가지 않는 것			
9				a - yan a sana an an a sana <mark>a sana an </mark>
	35 J			
_	i6			
67.	57 (
-				

0 45 8-3-01-0720-1-6 MYERS, BILL 0.20 JANDTILL OIL 40 8-3-01-0176-1-5 MYERS, LA 38436 LANGLOIS PL 41 8-3-01-0460-2-8 NADON, ROBERT 410 DAK DR 43 8-3-01-0415-1-6 NAYARKAS, RUTH 403 DAK DR 44 8-3-01-0235-2-2 NICHDLS, WILLIAM 216 N LAKE SHORE DR 49 8-3-01-0735-2-7 NOECKER, KENNETH 711 FLAMINGO DR 50 8-3-01-0705-1-5 DGDEN, BOHDEN 615 SAN DP IPER DR 51 8-3-01-0505-2-5 PAINE, DON 518 CARDINAL DR	·			an a	
C 1 9 3-01-00600-1:5. JDENSTON, STUART 1432 AZALEA DR 9 3-01-0360-1:7. JDENSTON, STUART 120 MAYMODO DR 0 3-01-0230-2-7 JDENSTON, STUART 120 MAYMODO DR 0 3-01-0230-2-7 JDENSTON, STUART 214 N LAKE SHORE DR 0 3-01-0230-2-7 JDENSTON, NELLINE 214 N LAKE SHORE DR 0 3-01-0230-2-7 JDENSTON, NELLINE 214 N LAKE SHORE DR 0 3-01-0230-2-7 JDENSTON, STUART 214 N LAKE SHORE DR 0 3-01-0230-2-7 JDENSTON, STUART 214 N LAKE SHORE DR 0 3-01-0230-2-7 MARKFA, JDEHP 600 SANDPIFER DR 0 3-01-0240-124 KARFFA, JDEHP 600 KARFFA 0 3-01-0240-124 KARFFA, JDEHP 600 KARFFA 0 3-01-0240-124 KARFFA, JDEHP 600 KARFFA 0 4 5-01-0240-124 KARFFA, JDEHP 600 KARFFA 0 5-01-0240-124 KARFFA, JDEHP 700 KARFFA 0 5-01-0240-124 KARFF	<u> </u>	ACCOUNT	С. ПАМЕ	TE ADURESS	GL-V
7 0:3:0:1:33:0:1:07:0:0005. CENKE 120 MAYMOUD DR 8:3:0:1:33:0:1:07:0:0005. CENKE 121 MAYMOUD DR 8:3:0:1:0:30:1:07:0:0005. CENKE 214 MLAKE SHORE DR R 8:3:0:1:0:30:1:07:0:0005. CHARLED AIT LAKE SHORE DR R 8:3:0:1:0:30:1:07:0:0005. CHARLED AIT LAKE SHORE DR R 8:3:0:1:0:30:1:07:0:0005. CHARLED AIT CAKE DR R 8:3:0:1:0:30:1:07:0:0005. CHARLED AIT CAKE DR R 8:3:0:1:0:30:1:07:0:0005. CHARLED AIT CAKE DR R 8:3:0:1:0:30:0:1:07:0:0005. CHARLED J33 MONTIGELO ST R 8:3:0:1:0:30:0:1:07:0:0:0:0:0:1:0:0:0:0:0:1:0:0:0:0	$\left(\frac{1}{4} \right)$			1 ()) A 7 AL E A D2	
1 2 2 2 AVAODA DR 2 AVAODA DR 2 2 3 0 3 0 1014 SUNSET UR 2 3 0 3 0 1014 SUNSET UR 2 4 0 1014 SUNSET UR 0 1014 SUNSET UR 2 5 0 0 5 MATKODO DR 5 MATKODO VR 6 -3 0 1010 SUNSET UR 0 5 MATKODO VR 5 6 -3 0 10 </th <th>2</th> <th></th> <th></th> <th></th> <th></th>	2				
0-3-01-0230-2-7 JUNES, CURNUNALINE 214 M LARC FIGUR DATA 0 0.3-01-0230-2-1 JUNES, CURNUNALINE 214 M LARC FIGUR DATA 0 0.3-01-0230-2-1 JUNES, CURNUNALINE 214 M LARC FIGUR DATA 0 0.3-01-0230-2-1 JUNES, CURNUNALINE 214 M LARC FIGUR DATA 0 0.3-01-0230-2-1 JUNES, CURNUNALINE 210 M LARCOR 0 0.3-01-0230-2-2 XARAFFAA, JOSEHP 000 SARDPIPER DR 0 0.3-01-0230-2-2 XILSODAK, ROBENT 122 FLAMINGELOD ST 0 0.3-01-0240-2-2 XILSODAK, ROBENT 122 FLAMINGELOD ST 0 0.3-01-0240-2-2 XILSODAK, ROBENT 122 FLAMINGELOD ST 0 0.3-01-0240-2-3 XILCX, FRANK 023 SANDFIFER DR 0 0.3-01-0540-1-3 KUCK, FRANK 023 SANDFIFER DR 0 0.3-01-0540-1-3 KUCK, FRANK 023 SANDFIFER DR 0 0.3-01-0540-1-4 LETHER, JUNNELLE 511 CARDINALDOR 0 0.3-01-0540-1-5 LETHER, JUNEL 511 CARDINALDOR 0 0.3-01-0540-1-5 LETHER, JUNEL 511 CARDINALDOR 0 0.3-01-0540-1-5 LUCKR, ED<			JONES, GEORGE	120 MAY WOOD DR	
0 0	1	8-3-01-0230-2-7			R
8-3-01-0500-1-3 AMER. DANTEL 55 MAYNEDD DR 8-3-01-02100-186 REEFE.FEMA. DIB SANDPIFER DR R 8-3-01-02100-186 REEFE.FEMA. DIB SANDPIFER DR R 8-3-01-0115-1-9 RELY, LEOMARD BB316 LANGDIFER DR R 8-3-01-01263-700 RLSCOMR. COMBERT 712 FLANMOD.RR R 8-3-01-01263-700 RLSCOMR. COMBERT 712 FLANMOD.RR R 8-3-01-017221-7 COCCH. ODNALD E C10 28 KINGS FENS R 8-3-01-0541-3-3 KUICK.FRAMK C23 SANDFIFER DR R 8-3-01-0541-3-3 KUICK.FRAMK C23 SANDFIFER DR R 8-3-01-0541-3-3 KUICK.FRAMK C33 SANDFIFER DR R 8-3-01-0541-3-1 KAWANDE OLIDAN 1301 DAK CT R 8-3-01-0531-4 LISHEK, JUNNELLE 514 CARDINAL DR R 8-3-01-0531-5 LUGHUT, NICTULD 235 PINE DR R 8-3-01-0530-71-5 LUGK.FRAMK C32 SANDFIFER DR R 8-3-01-0630-71-5 LUGHUT, NICTULD S25 PINE DR R 8-3-01-0630-125 <th>2 10 10 10 10</th> <th></th> <th></th> <th></th> <th>R</th>	2 10 10 10 10				R
G-3-01-02665-22-1 KARAFFA, JUSEHP OUS SAUGT PER DR. G-3-01-0115-1-3 KELTY, LEDNARD 30318 LANCLOIS PL G-3-01-0265-2-0 KILSDONK, ROBERT 712 FLANNGOLDS G-3-01-0265-2-0 KILSDONK, ROBERT 712 FLANNGOLDS G-3-01-0265-2-0 KILSDONK, ROBERT 712 FLANNGOLDS G-3-01-0260-1-4 KUCK, FRANK C23 SANDFIFER DR G-3-01-0260-1-4 KUCK, FRANK C23 SANDFIFER DR G-3-01-0360-1-5-1 LAVANNE, ODNALD 1301 OAK GT G-3-01-0360-1-5-2 LEMERT, JOHN 1 602 SANDFIFER DR G-3-01-0360-1-5-2 LEMERT, JOHN 1 602 SANDFIFER DR G-3-01-0360-1-5 LEMERT, JOHN 1 602 SANDFIFER DR G-3-01-0360-1-5 LEMERT, SUMAN 201 OAK GT G-3-01-0360-1-5 LEMERT, SUMAN 201 OAK GT G-3-01-0360-1-5 LEMERT, JOHN 1 602 SANDFIFER DR G-3-01-0360-1-5 LEMERT, JOHN 1 602 SANDFIFER DR G-3-01-0360-1-5 LEMERT, JOHN 1 144 AZALEA DR G-3-01-0360-1-5 LOMERT, YINIAN 410 DAK GR G-3-01-0360-1-5 LOMERT, YINIAN 420 DAK DR G-3-01-0360-1-5	4	8-3-01-1530-1-4	KANE, DANIEL	85 MAYWCOD DR	
B-3-01-0115-1-7 KELLY, LEDARD 38318 LANCLOIS PL R B-3-01-0115-1-7 KERRIDGE, CHARLES 133 MORTICELO ST R B-3-01-02107-1-7 KEUCK, AIRLIE 200 H LAKE SHORE DR R B-3-01-02107-2:1-7 KUCK, AIRLIE 200 H LAKE SHORE DR R B-3-01-02107-2:1-7 KUCK, FRARK 623 SANDFIFER DR T B-3-01-0515-3-1 LAVANNE, DUNALD E 200 H LAKE SHORE DR T B-3-01-0515-3-1 LAVANNE, DUNALD E 623 SANDFIFER DR T B-3-01-0515-1-1 KUCK, FRARK 623 SANDFIFER DR T B-3-01-0507-1-2 LETEHETT, JOHN 602 SANDFIFER DR T B-3-01-0507-1-3 LIDHER, JERRY 514 CARDINAL DR R B-3-01-0300-1-4 LIDHER, JERRY 514 CARDINAL DR R B-3-01-0300-1-5 LUMELY EVINIAN 622 PINE DR R B-3-01-0300-1-6 LIDHER, JERRY 514 CARDINAL DR R B-3-01-0400-2-7 MACHILAN, VINIAN 622 DINE DR R B-3-01-0400-2-16 LUNEX.FERNY 1405 AZALEA DR R	5	8-3-01-0665-2-1			
* ************************************	8 6 3			•	R
● 3-301-0265-20 LLSDONK, RDSEKT 712_FLAMINGO_DR ● 3-301-0172-11-9 COVACH, DDNALD E LOT 28 KINGS PENS ● 3-301-0540-11-4 KUCK, FRANK 623 SANDPIPER DR T ● 3-301-0541-1-3 KUCK, FRANK 623 SANDPIPER DR T ● 3-301-0541-1-3 KUCK, FRANK 623 SANDPIPER DR T ● 3-301-0535-3-1 LAYANDE, DONALD 1301 DAK CT R ● 3-301-0530-126 LETHEIT, JOHN 602 SANDPIPER DR R ● 3-301-0565=1-44 LISHER, JURRY 514 CARDINALDR R ● 3-01-0707-1-5 LEHIS, LEDNA J 1414 AZALEA DR R ● 3-01-0300-1-8 LOHE, VERA 419 DAK OR R ● 3-01-0300-1-8 LOHE, VERA 419 DAK OR R ● 3-01-0975-128 LUKE EO 1405 AZALEA DR R ● 3-01-0975-128 LUNDALL, VIVIAN 422 DAK DR R ● 3-01-0975-128 LUNDALL, VIVIAN 422 DAK DR R ● 3-01-09650-1-6 MACMILLAN, VINCH 422 DAK DR R ● 3-01-09650-1-6 MACMILLAN, VINCH 422 DAK DR R ● 3-01-09650-1-7 MAC	. 8		KERRIDGE, CHARLES	130 MONTICELO ST	R
0-3:01:0172:15 COYACH, DONALD E. LUT 26 KINCS PENS. 0-3:01:0572:15:3:-3:1 LAVANDE, CONALD E. LUT 26 KINCS PENS. 0-3:01:053:-14:1:3 KUICK, FRANK. C23 SANDPIPER DR. T. 0-3:01:053:-15:1:1 LAVANDE, ODNALD 1301 CAK CT S. 0:3:01:053:-16:2 LETERETT, JOHN 602 SANDPIPER DR S. 0:3:01:0560:1:5:0 LETERETT, JOHN 602 SANDPIPER DR S. 0:3:01:0560:1:6:0 LETERETT, JOHN 511 CARDINAL DR S. 0:3:01:0560:1:6:0 LETERETT, JOHN 511 CARDINAL DR S. 0:3:01:0570:1:6:1 LUKE, PENS 511 CARDINAL DR S. 0:3:01:0570:1:6:1 LUKE, FO 1405 AZALEA DR S. 0:3:01:0570:1:6:1 LUKE, FO 1405 AZALEA DR S. 0:3:01:050:1:6:0 LUKE, FO 1405 AZALEA DR S. 0:3:01:050:1:6:0 LUKE, FO 1405 AZALEA DR S. 0:3:01:050:0:1:0 LUKE, FO 1405 AZALEA DR S. 0:3:01:050:0:1:0 MACMILL, VIVIAN 102 SUNSET DR S. 0:3:01:050:0:1:0 MARCHL, RAPM 1003 ALMACME S.	ି 🌑 ୁା	8-3-01-0765=2-0	KILSDONK, ROBERT		
© 1 0	10 11				યે કે પ્ર
B-3-01-0541-1-3 KUICK, FRANK 623 SANUPPEK UK B-3-01-0515-3-1 LAYANNE, DUNALD 1301 DAK CT B-3-01-0630-11-3 LETEHEIT, JOHN 602 SANDPIPER UR B-3-01-0630-11-3 LETEHEIT, JOHN 602 SANDPIPER UR B-3-01-0630-11-3 LETEHEIT, JOHN 602 SANDPIPER UR B-3-01-0635-12-4 LISHER, JERNY 514 CARDINAL DR B-3-01-030-1-8 LUKE, JOHNLLE 511 CARDINAL DR B-3-01-0375-120 LUKE, ED 1408 AZLEA DR B-3-01-0650-1-8 LUKE, HERMAN 1008 AZLEA DR B-3-01-0650-1-8 LUKE, HERMAN 1008 SUNSET OR B-3-01-0650-1-8 LUKE, HERMAN 1003 SUNSET OR B-3-01-0640-2-1 MACMILLAN, THOMAN 100 SUNSET DR B-3-01-0640-2-1 MACMILLAN, THOMAN 100 SUNSET OR B-3-01-0640-2-1 MACMILLAN, THOMAN 100 SUNSET DR B-3-01-0640-2-1 MACMILLAN, THOMAN 100 SUNSET DR B-3-01-030-1-2 MACTIN, HILLIAM 100 SUNSET DR B-3-01-030-1-2 MACTIN, RALPH 200 AK DR B-3-01-030-1-2 MACRAL, RAYMOND 705 FLAMINGO DR B-3-01-030-1-2 MC CALL, BAR	@ 12		KUCIK-ERANK	623 SANDPIPER DR	C
C 10 0-2-01-1035-1-7 LAY BOBBY 41. MAYHOOL DR 0 8 2-201-1035-1-7 LEHTSFLEDNA J 1414 AZALEA DR 9 8-3-01-0030-1-2 LEHTSFLEDNA J 1414 AZALEA DR 9 8-3-01-0030-1-2 LEHTSFLEDNA J 1414 AZALEA DR 8 8-3-01-0030-1-8 LISHER, JERRY 514 CARDINAL DR 8 8-3-01-0030-1-8 LUKE, VENA 419 UAK DR 8 8-3-01-00752-128 LUKE, ED 1406 AZALEA DR 8 8-3-01-00452-1-5 MCLIN, NICHLU 422 DAK DR 8 8-3-01-00452-1-5 MAC MILLIAN, THOMAS 1003 SUNSET DR 8 8-3-01-0040-2-1 MACMILLAN, THOMAS 1003 SUNSET DR 8 8-3-01-0050-1-8 LYLLE, HERMAN 1003 SUNSET DR 8 8-3-01-0050-1-8 MACMIL, MAYNOND 1004 NLARE SHORE DR 8 8-3-01-0050-1-8 MACMIL, NA, THOMAS 1000 SUNSET DR 8 8-3-01-0050-1-8 MACTIN, HILLIAN, THOMAS 1003 SUNSET DR 8 8-3-01-0030-1-2 MARTIN, HILLIAN 420 UAK DR 8 8 8-3-01-0030-1-4 MC CALL, BARBARA		8-3-01-0541-1-3	KUICK, FRANK		R
6-3-01-00300-1-53 LEHEFLET, JONN 602 SANDP JPEK VOK 8-3-01-00505=1-44 LISHER, JERNY 514 CARDINAL DR 8 8-3-01-04700-1-8 F LISHER, JERNY 514 CARDINAL DR 8 8-3-01-0330-1-8 LDME, VERA 419 DAK DR 8 201-03050-1-8 LDME, VERA 419 DAK DR 8 218-3-01-0300-1-8 LUKE, ED 1406 AZALEA DR 8 227 8-3-01-0975-173 LUKE, ED 1406 AZALEA DR 8 228 8-3-01-0945-1-5 MACMILLAN, VINCENT 422 DAK DR 8 23-01-0640-2-1 MACMILLAN, THOMAS 1010 SUNSET DR 8 8 3-3-01-0640-2-2 MANDRO, MENRY 1003 SUNSET DR 8 8 3-3-01-0640-2-2 MANDRO, MENRY 1003 SUNSET DR 8 8 3-3-01-0630-2-1 MAC CALL, BARBARA 803 PINE DR 8					R
0 8-3-01-0990-1-03 1414 AZALEA OR 0 6-3-01-0535=1-4 LISHER, JERRY 514 CARDINAL DR 0 8-3-01-0330-1-8 LUME, VERA 511 CARDINAL DR 0 8-3-01-0330-1-8 LUME, VERA 419 DAK OR 0 8-3-01-0320-1-8 LUME, VERA 419 DAK OR 0 8-3-01-0520-1-8 LUME, VERA 419 DAK OR 0 8-3-01-0520-1-8 LUME, VIVIA 422 DAK DR 0 8-3-01-0640-2-1 MACMILLAN, THOMAS 1003 SUNSET-DR 0 8-3-01-0640-2-1 MACMILLAN, THOMAS 1003 SUNSET DR 0 8-3-01-0640-2-1 MACMILLAN, THOMAS 1003 SUNSET DR 0 8-3-01-0510-1-5 MACMILLAN, THOMAS 1003 SUNSET DR 0 8-3-01-0500-2-5 MARTIN, MILLIAN 420 UAK DR 0 8-3-01-0500-2-1 MC CARLY, RAYMOND 705 FLAMINGLA DR 0 8-3-01-0460-2-1 MC CARLY, RAYMOND 705 FLAMINGLA DR 0 8-3-01-0490-1-7 MC CARLY, RAYMOND 705 FLAMINGLA DR 0 8-3-01-0490-1-7 MILLER, MIKE 100 MAKDP IPER DR 0 8-3-			LEIEHEIT, JOHN		
8-3-01-0470-1-8 F LISHER, JONNELLE 511 CARDINAL DR 8 9-3-01-0330-1-8 LOME, VERA 419 UAK DR 8 9-3-01-03760-2-5 LUCLID, NICILLO 225 PINE_DR 8 8-3-01-097591-8 LUKE, ED 1408 AZ LEA DR 8 8-3-01-097591-8 LUKE, ED 1408 AZ LEA DR 8 8-3-01-0650-1-8 LUNDALL, VIVIAN 422 DAK DR 8 8-3-01-0640-2-1 MAC MILLAN, THOHAS 1000 SUNSET DR 8 8-3-01-0640-2-1 MAC MILLAN, THOHAS 1001 SUNSET DR 8 8-3-01-0640-2-1 MACMILAN, VINCENT 1022 PINE DR 8 8-3-01-0640-2-1 MACMILAN, THOHAS 1003 SUNSET DR 8 8-3-01-0640-2-1 MACMILAN, THOHAS 1004 SUNSET DR 8 8-3-01-0640-2-5 MARTIN, WILLIAN 420 DAK DR 8 8-3-01-0630-1-2 MASSIO_RAUL 805 PINE DR 8 8-3-01-0195-3-8 MC COLUUM, RALPH 303 MACMOL DR 8 8-3-01-0195-3-8 MC CULUW, RALPH 303 MACMOL DR 8 8-3-01-0285-1-7 MILLER, MIKE 108 MAYMODD DR 8 8-3-01-0285-1-		8-3-01-0990-1-9	LEWIS, LEDNA J		
D-3-01-0300 1-0 LDHE, VERA 419 DAX OR R D-3-01-07402-25 LUCTLID, NICILLO 225. PINE DK 8 C d-3-01-07402-25 LUCTLID, NICILLO 225. PINE DK 8 C d-3-01-09757126 LUKE, ED 1408 AZ ALEA DR 8 d-3-01-09757126 LUNDWALL, VIVIAN 422 OAX DR 8 d-3-01-09450-1-8 LYTLE, HERMAN 1008 SUNSET DR 8 d-3-01-0640-2-1 MACMILLAN, THOMAS 1000 SUNSET DR 8 d-3-01-019052-5 MARTIN, JOHN 204 N LAKE SHORE DR 8 d-3-01-01902-5 MARTIN, WILLIAM 420 DAK DR 8 d-3-01-019030-1-2 MASID, PAUL 801B PINE DR 8 d-3-01-00300-1-2 MAC CALL, BARBARA 805 PINE DR 8 d-3-01-06301-2-1 MC CALL, BARBARA 805 PINE DR 8 d-3-01-06301-2-1 MC CALL, BARBARA 805 PINE DR 8 d-3-01-06301-2-1 MC CALL, BARBARA 805 PINE DR 8 d-3-01-06301-2-2 MC CALL, BARBARA 805 PINE DR 8 </th <th></th> <th></th> <th>_</th> <th></th> <th>R</th>			_		R
Q-3 Q-3 Q-3 Q-2				419 DAK DR	R
23 0:3-01-0520:1-6 LUNDHALL, VIVIAN 422 DAK DR 23 0:3-01-0650:1-8 LYTLE, HERMAN 100 & SUNSET_DR 3 34 0:3-01-0640:2-1 MACMILLAN, VINCENT 022 PINE DR 3 35 0:3-01-0640:2-1 MACMILLAN, THOMAS 1010 SUNSET_DR 3 35 0:3-01-0640:2-1 MANDRU, HENRY 1003 SUNSET_DR 3 36:3-01-0240:2-5 MARTIN, JOHN 204 N LAKE SHORE DR 3 36:3-01-0390:1-2 MASSIO, PAUL 618 PINE DR 8 37:3:01-0630:1-10 MARTIN, HILLIAM 420 DAK DR 8 38:3:01-0103:01:2 MASSIO, PAUL 618 PINE DR 8 39:3:01-010:05:01:1 MAC COLLUM, RALPH 30 MACNOLIA DR 8 40:3:0:0:0:0:0:0:0:0:0:0:0:0:0:0:0:0:0:0		8-3-01-0760-2-5	LUCILIO, NICILLO		
C 24 6-3-01=0650=1-8 LYTUE, HERMAN 1008 SUNSET DR 28 8-3-01-0640=2-1 MAC MILLIAN, VINCENT 022 PINE DR 8 29 8-3-01-0640=2-1 MACMILLAN, THOMAS 1010 SUNSET DR 8 20 8-3-01-0640=2-1 MACMILLAN, THOMAS 1003 SUNSET DR 8 20 8-3-01-0640=2-1 MANDRO, HENRY 1003 SUNSET DR 8 21 8-3-01-0640=2-1 MACMILLAN, THOMAS 1000 SUNSET DR 8 22 8-3-01-0640=2-1 MACMIL, HENRY 1003 SUNSET DR 8 23 8-3-01-0630=2-1 MC CALL, BARBARA 605 PINE DR 8 24 8-3-01-0690=1-2 MC CALL, BARBARA 305 MACMOL IA DR 8 25 8-3-01-0745=1-7 MILLER, MIKE 108 MAYHODO DR 8 25 8-3-01-0285=1-3 MILLER, MIKE 108 MAYHODO DR 8 26 8-3-01-0030=1-1 MILLER, MIKE 200 N LAKE SHORE CIR 8 36 8-3-01-0030=1-1 MILLER, MIKE 200 N LAKE SHORE CIR 8 37 8-3-01-0030=1-1 MILLER, MIKE 200 N LAKE SHORE CIR 8	2				
23 8-3-01-0945-1-5 MAC MILLIAN, VINCENT 022 PINE DR 5 24 8-3-01-0640-2-1 MACMILLAN, THOMAS 1010 SUNSET DR 25 8-3-01-0640-2-5 MARTIN, JOHN 204 N LAKE SHORE DR 26 8-3-01-0510-1-0 MARTIN, JOHN 204 N LAKE SHORE DR 27 8-3-01-0510-1-0 MARTIN, HILLIAM 420 UAKE SHORE DR 28 8-3-01-0530-1-2 MASSID, PAUL 818 PINE DR 29 8-3-01-0630-2-1 MC CALL, BARBARA 805 PINE DR 20 8-3-01-0630-1-2 MC CALL, BARBARA 805 PINE DR 8 20 8-3-01-0630-1-2 MC CALL, BARBARA 805 PINE DR 8 21 8-3-01-0630-1-2 MC CALL, BARBARA 805 PINE DR 8 23 8-3-01-0630-1-2 MC CALL, BARBARA 805 PINE DR 8 23 8-3-01-0630-1-2 MC CALL, BARBARA 805 PINE DR 8 24 8-3-01-02651-1-7 MILLER, HIXE 108 MAYHODD DR 8 25 8-3-01-0285-1-3 MILLER, MIXE 230 N LAKE SHORE CIR 8 26 8-3-01-0285-1-3 MONNETT, ROBERT 1416 AZALEA DR	1		LYTLE, HERMAN	1008_SUNSET_DR	P.C.
© 20 0.33-01-0065-2-9 MANDRO, HENRY 1003 SUNSET_DR 0 22 8-3-01-0040-2-5 MARTIN, JOHN 204 N LAKE SHORE DR 0 23 8-3-01-0190-2-5 MARTIN, HLLIAM 420 OAK DR 0 24 8-3-01-030-1-2 MASSIO, PAUL B1B PINE DR 0 25 8-3-01-0430-2-1 MC CALL, BARBARA 805 PINE DR R 26 8-3-01-0195-3-8 MC COLLUM, RALPH 303 MAGNOLIA DR R 27 8-3-01-0195-3-8 MC COLLUM, RALPH 303 MAGNOLIA DR R 27 8-3-01-0745-1-7 MILLER, HAVRENCE 624 SANDPIPER DR R 28 8-3-01-0285-1-3 MILLER, MIKE 108 MAYWODD DR R 28 8-3-01-030-1-1 MILLER, MIKE 108 MAYWODD DR R 38 8-3-01-030-1-9 MOEHL, HARRY 40 MAYWODD DR R 38 8-3-01-0440-1-5 HOKLAR, DORDIY, 505 CARDINAL DR R 40 8-3-01-0530-1-6 MORNETT, ROBERT 1416 AZALEA DR R 41 8-3-01-0250-2-2 F MULLIS, RALPH 218 N LAKE SHORE DR R 42	25	8-3-01-0945-1-5	MAC MILLIAN, VINCENT		A A A A A A A A A A A A A A A A A A A
28 38-3-01-0190-2-5 MARTIN, JOHN 204 N LAKE SHORE DR 28 8-3-01-0510-1-0 MARTIN, WILLIAM 420 OAK OR 31 8-3-01-0630-2-1 MC CALL, BARBARA 805 PINE DR 32 8-3-01-0195-3-8 MC COLLUM, RALPH 303 MAGNOLIA DR 8 34 8-3-01-0195-3-8 MC COLLUM, RALPH 303 MAGNOLIA DR 8 35 8-3-01-0265-1-7 MILLER, MARTIN 705_FLAMINGO DR 8 36 8-3-01-0265-1-7 MILLER, MIKE 108 MAYNOD DR 8 37 8-3-01-0265-1-3 MILLER, MIKE 108 MAYNOD DR 8 38-3-01-0265-1-3 MILLER, MIKE 230 N LAKE SHORE CIR 8 38 8-3-01-0265-1-3 MILLER, MIKE 200 N LAKE SHORE CIR 8 38 8-3-01-0265-1-3 MILLER, MIKE 200 N LAKE SHORE CIR 8 38 8-3-01-0265-1-3 MORLAR, DOROHY 505 CARDINAL DR 8 48 8-3-01-0250-2-5 MORNET, ROBERT 1416 AZALEA DR 8 49 8-3-01-0220-2-2 MORNET, RAPH 218 N LAKE SHORE DR 8 49 8-3-01-0220-2-2 <th>4</th> <th></th> <th></th> <th></th> <th></th>	4				
23 8-3-01-0510-1-0 MARTINT, HILLIAM 420 UAN UR 31 8-3-01-0830-2-1 MC CALL, BARBARA 805 PINE DR 8 32 8-3-01-0195-3-8 MC COLLUM, RALPH 303 MACNOLIA DR 8 33 8-3-01-0690-1-2 MC CARY, RAYMOND 705 FLAMINGD_DR 8 34 8-3-01-0745-1-7 MILLER, LAURENCE 624 SANDP IP ER DR 8 35 8-3-01-0285-1-3 MILLER, MIKE 108 MAYMODD DR 8 36 8-3-01-0285-1-3 MILLER, MIKE 230 N LAKE SHORE DR 8 37 8-3-01-030-1-1 MILLER, MIKE 108 MAYMODD DR 8 37 8-3-01-030-1-1 MILLER, MIKE 109 LAKE SHORE CIR 8 38 8-3-01-030-1-5 MOKLAR, DOROTHY 505 CARDINAL DR 8 38 8-3-01-0440-1-5 MORNETT, ROBERT 1416 AZALEA DR 8 40 8-3-01-0455-1-7 MORROW, FRANK 507 CARDINAL DR 8 41 8-3-01-0250-2-2 F MULLIS, RALPH 218 N LAKE SHORE DR 8 42 8-3-01-0250-2-2 F MURAY, HILLIAM 622 SANDPIPER OR 8	28			204 N LAKE SHORE DR	8 - 15 (STA) - R
8-3-01-0830-2-1 MC CALL, BARBARA 805 PINE DR 8 3 8-3-01-0830-2-1 MC CALL, BARBARA 303 MAGROLIA DR 8 3 8-3-01-0195-3-8 MC COLUM, RALPH 303 MAGROLIA DR 8 3 8-3-01-0690-1-2 MC GARY, RAYMOND 705 FLAMINGO_DR 8 4 8-3-01-0745-1-7 MILLER, LAURENCE 624 SANOP IPER DR 8 5 8-3-01-1040-4-5 MILLER, MIKE 108 MAYWODD DR 8 6 8-3-01-0030-1-1 MILLER, MIKE 230 N LAKE SHORE DR 8 7 8-3-01-0030-1-9 MOEHL, HARRY 40 MAYWODD DR 8 8-3-01-0030-1-9 MOEHL, HARRY 40 MAYWODD DR 8 8-3-01-0040-1-5 MOKLAR, DOROTHY 505 CARDINAL DR 8 8-3-01-00530-1-6 MORTON, HERBERT 1416 AZALEA DR 8 8-3-01-0250-2-2 F MURRAY, WILLIAM 218 N LAKE SHORE DR 8 4 8-3-01-0250-2-2 F MURRAY, WILLIAM 620 SANDPIPER DR 8 4 8-3-01-0250-2-2 F MURRAY, WILLIAM 620 SANDPIPER DR 8 6-3-01-0250-2-2 F MURRAY, WILLIAM	1	8-3-01-0510-1-0			$\mathbf{\hat{n}} = \mathbf{\hat{n}}$
23 8-3-01-0195-3-8 MC COLLUM, RALPH 303 MAGNOLIA DR 8 34 8-3-01-0690-1-2 MC CARY, RAYMOND 705 FLAMINGD DR 8 35 8:3-01-0745-1-7 MILLER, LAURENCE 624 SANDP IP ER DR 8 35 8:3-01-1400-4-5 MILLER, MIKE 108 MAYHOOD DR 8 36 8:3-01-10030-1-1 MILLER, MIKE 230 N LAKE SHORE CIR R 36 8:3-01-0030-1-1 MILLER, WILLIAM C 119 LAKE SHORE CIR R 37 8:3-01-0040-1-5 MORDHL, HARRY 40 MAYHOUD DR 8 36:3-01-0040-1-5 MORDHY, DOBCHL 505 CARDINAL DR 8 37 8:3-01-0040-1-5 MORROW, FRANK 507 CARDINAL DR 8 38:3-01-00455:1-7 MORROW, FRANK 507 CARDINAL DR 8 48:3-01-0250-2-2 F MURINAY, WILLIAM 622 SANDPIPER DR 8 49:3-01-0730-2-2 MURAY, WILLIAM 620 SANDPIPER DR 8 40:3-01-0720-1-6 MYERS, BILL 620 SANDPIPER DR 8 40:3-01-0720-1-5 MYERS, BILL 620 SANDPIPER DR 8 41:3-3-01-0720-1-5 MYERS, BILL <t< th=""><th><u> </u></th><th></th><th>MASSIU, PAUL</th><th></th><th>R</th></t<>	<u> </u>		MASSIU, PAUL		R
C 33 8-3-01-0690-1-2 MC_GARY, RAYMOND 703-FLAAINGU DA 34 8:3-01-0745-1-7 MILLER, LAURENCE 624 SANDPIPER DR 35 8-3-01-1400-4-5 MILLER, MIKE 108 MAYMODD DR 46 8-3-01-0285-1-3 MILLER, MIKE 230_N LAKE_SHORE_DR R 37 8-3-01-030-1-1 MILLER, MIKE 230_N LAKE_SHORE_CIR R 38 8-3-01-030-1-9 MOEHL, HARRY 40 MAYWODD DR R 38 8-3-01-0440-1-5 MOKLAR, DOROTHY 505_CARDINAL_DR R 40 8-3-01-0455:1-7 MORROW, FRANK 507 CARDINAL_DR R 41 8-3-01-0455:1-7 MORROW, FRANK 507 CARDINAL_DR R 42 8-3-01-0250:2-2 MURRAY, WILLIAM 622 SANDPIPER DR R 43 8-3-01-0730:2-2 MURRAY, WILLIAM 622 SANDPIPER DR R 44 8-3-01-0720:1-5 MYRES, BILL 620_SANDPIPER DR R 45 8-3-01-0730:2-27 NURRAY, WILLIAM 620_SANDPIPER DR R 46 8-3-01-0735:2-27 NICHOLS, WILLIAM 620_SANDPIPER DR R<	32		MC COLLUM, RALPH		R
35 35-3-01-040-4-5 MILLER, MIKE 108 MAYWOOD DR 36 37-3-01-0285-1-3 MILLER, MIKE 230 N LAKE SHORE DR R 37 8-3-01-0030-1-1 MILLER, WILLIAM C 119 LAKE SHORE CIR R 38 8-3-01-1030-1-9 MOEHL, HARRY 40 MAYWOUD DR R 38 8-3-01-040-1-5 MORNATT, ROBERT 1416 AZALEA DR R 39 8-3-01-0455-1-7 MORNOH, FRANK 507 CARDINAL DR R 40 8-3-01-0455-1-7 MORROH, FRANK 507 CARDINAL DR R 41 8-3-01-0250-2-2 F MULLIS, RALPH 218 N LAKE SHORE DR R 42 8-3-01-0250-2-2 F MURAY, WILLIAM 622 SANDPIPER DR R 43 8-3-01-0250-2-2 F MURAY, WILLIAM 622 SANDPIPER DR R 44 8-3-01-0730-2-2 MURAY, WILLIAM 620 SANDPIPER DR R 45 8-3-01-0730-2-2 MURAY, WILLIAM 620 SANDPIPER DR R 46 8-3-01-0735-2-7 NADON, ROBERT 410 DAK DR R 47 8-3-01-0235-2-2 NICHOLS, WILLIAM 216 N LAKE SHORE DR R <	Sec. 1	8-3-01-0690-1-2	MC GARY, RAYMOND		
6-3-01-0285-1-3 MILLER, MIKE 230 N LAKE SHORE DR 37 8-3-01-0030-1-1 MILLER, WILLIAM C 119 LAKE SHORE CIR R 38 8-3-01-1030-1-9 MOEHL, HARRY 40 MAYWOUD DR R 39 8-3-01-0440-1-5 MOKLAR, DOROTHY 505 CARDINAL DR R 40 6-3-01-0455-1-7 MORNETT, ROBERT 1416 AZALEA DR R 40 6-3-01-0455-1-7 MORROW, FRANK 507 CARDINAL DR R 41 6-3-01-0250-2-2 F MURROW, HERBERT 1302 DAK CT R 42 8-3-01-0730-2-2 F MURRAY, WILLIAM 622 SANDPIPER DR R 43 8-3-01-0720-1-6 MYERS, BILL 620 SANDPIPER DR R 44 8-3-01-0720-1-6 MYERS, L A 38436 LANGLDIS PL R 45 8-3-01-04455-1-6 NAYARKAS, RUTH 400 DAK DR R 46 8-3-01-0455-1-6 NAYARKAS, RUTH 400 DAK DR R 47 8-3-01-0455-2-2 NICHDLS, WILLIAM 215 N LAKE SHORE DR R 48 8-3-01-0735-2-7 NOECKER, KENNETH 711 FLAMINGO DR R 49 8-3-01-0705-1-5<		8-3-01-0745-1-7	MILLER, LAUKENGE	108 MAYWOOD DR	
37 8-3-01-0030-1-1 MILLER, WILLIAM C 119 LAKE SHORE CIK R 38 8-3-01-1030-1-9 MOEHL, HARRY 40 MAYWOUD DR R 39 8-3-01-00440-1-5 MOKLAR, DOROTHY 505 CARDINAL_DR R 40 8-3-01-00455+1-7 MORROH, FRANK 507 CARDINAL_DR R 41 8-3-01-0255-1-7 MORROH, FRANK 507 CARDINAL_DR R 42 8-3-01-0250-2-2 F MULLIS, RALPH 1302_DAK_CT R 43 8-3-01-0730-2-2 F MURRAY, WILLIAM 622 SANDPIPER DR R 44 8-3-01-0700-2-2 F MURRAY, WILLIAM 622 SANDPIPER DR R 45 8-3-01-0720-1-6 MYERS, BILL 020 SANDPIPER DR R 46 8-3-01-076-1-5 MYERS, LA 38436 LANGLOIS PL R 47 8-3-01-0460-2-8 NADON, ROBERT 410 DAK DR R 48 8-3-01-0235-2-2 NICHOLS, WILLIAM 215 N LAKE SHORE DR R 49 8-3-01-0735-2-7 NOECKER, KENNETH 711 FLAMINGO DR R 50 8-3-01-0705-1-5 INGDEN, BOHDEN 615 SAN DPIPER DR R 51 8-3-01-07055-2-5 IN PAINE, DON			MILLER, MIKE	230 N LAKE SHURE UK	R .
30 30-3-01-0440-1-5 MOKLAR, DOROTHY 505 CARDINAL DR 8 41 8-3-01-0455-1'-7 MONNETT, ROBERT 1416 AZALEA DR 8 41 8-3-01-0455-1'-7 MORROW, FRANK 507 CARDINAL DR 8 41 8-3-01-0455-1'-7 MORROW, FRANK 507 CARDINAL DR 8 42 8-3-01-0530-1-6 MORTON, HERBERT 1302 DAK CT 8 43 8-3-01-0250-2-2 F MULLIS, RALPH 218 N LAKE SHORE DR 8 44 8-3-01-0730-2-2 MURRAY, WILLIAM 622 SANDP IPER DR 8 45 8-3-01-0720-1-6 MYERS, BILL 620 SANDP IPER DR 8 46 8-3-01-04660-2-8 NADON, ROBERT 410 0AK DR 8 47 8-3-01-0445-1-6 NAYARKAS, RUTH 403 0AK DR 8 48 8-3-01-0235-2-2 NICHOLS, WILLIAM 215 N LAKE SHORE DR 8 49 8-3-01-0235-2-7 NOECKER, KENNETH 711 FLAMINGO DR 615 SANOP IPER DR 8 51 <		8-3-01-0030-1-1			S R
40 8-3-01-0010-2-3 MONNETT, ROBERT 1416 AZALEA DR 41 8-3-01-0455-1-7 MORROW, FRANK 507 CARDINAL DR 42 8-3-01-0530-1-6 MORTON, HERBERT 1302 DAK CT 43 8-3-01-0250-2-2 F MULLIS, RALPH 218 N LAKE SHORE DR 44 8-3-01-0730-2-2 F MURRAY, WILLIAM 622 SANDPIPER OR 45 8-3-01-0720-1-6 MYERS, BILL 620 SANDPIPER DR 8 46 8-3-01-0720-1-6 MYERS, LA 38436 LANGLDIS PL 8 47 8-3-01-046072-8 NADON, ROBERT 410 DAK DR 48 8-3-01-0435-2-2 NICHOLS, WILLIAM 215 N LAKE SHORE DR 49 8-3-01-0735-2-7 NOECKER, KENNETH 711 FLAMINGO DR 40 8-3-01-0705-1-5 DGDEN, BOMDEN 615 SAN DP IPER DR 51 8-3-01-0505-2-5 PATNE, DON 518 CARDINAL DR			MOEHL, HARKT MOKLAR, DOROTHY		R
42 8-3-01-0530-1-6 MORTON, HERBERT 1302 OAK CT Herbert Herbert 43 8-3-01-0250-2-2 F MULLIS, RALPH 218 N LAKE SHORE DR R 44 8-3-01-0730-2-2 HURRAY, WILLIAM 622 SANDPIPER DR R 45 8-3-01-0720-1-6 HYERS, BILL 620 SANDPIPER DR R 46 8-3-01-0761-5 HYERS, LA 38436 LANGLOIS PL 47 8-3-01-046072-8 NADON, ROBERT 410 DAK DR R 48 8-3-01-0235-2-2 NICHOLS, WILLIAM 216 N LAKE SHORE DR R 49 8-3-01-0235-2-2 NICHOLS, WILLIAM 216 N LAKE SHORE DR R 50 8-3-01-0735-2-7 NOECKER, KENNETH 711 FLAMINGO DR R 51 8-3-01-0705-1-5 DGDEN, BOHDEN 615 SANDP IPER DR R 51 8-3-01-0505-2-25 PAINE, DON 518 CARDINAL DR 7 52 8-3-01-0505-2-25 PAINE, DON 518 CARDINAL DR 7			MONNETT, ROBERT		
43 8-3-01-0250-2-2 F MULLIS, RALPH 218 N LAKE SHORE DR 8 44 8-3-01-0730-2-2 MURAY, WILLIAM 622 SANDPIPER DR 8 45 8-3-01-0720-1-6 MYERS, BILL 620 SANDPIPER DR 8 46 8-3-01-07671-5 MYERS, LA 38436 LANGLOIS PL 8 47 8-3-01-046072-8 NADON, ROBERT 410 DAK DR 9 48 8-3-01-0235-2-2 NICHOLS, WILLIAM 215 N LAKE SHORE DR 8 49 8-3-01-0735-2-7 NOECKER, KENNETH 711 FLAMINGD DR 8 50 8-3-01-0705-1-5 HGDEN, BOHDEN 615 SANDPIPER DR 8 51 8-3-01-0505-2-5 PAINE, DON 518 CARDINAL DR 8			(22) 전화 이 · · · · · · · · · · · · · · · · · ·		
44 8-3-01-0730-2-2 MURRAY, WILLIAM 622 SANDPIPER OR 45 8-3-01-0720-1-6 MYERS, BILL 620 SANDPIPER OR 46 8-3-01-076-1-5 MYERS, LA 38436 LANGLOIS PL 47 8-3-01-0460-2-8 NADON, ROBERT 410 DAK DR 48 8-3-01-0415-1-6 NAYARKAS, RUTH 403 DAK DR 49 8-3-01-0235-2-2 NICHOLS, WILLIAM 215 N LAKE SHORE DR 50 8-3-01-0705-1-5 HGDEN, BOHDEN 615 SANDPIPER OR 51 8-3-01-0705-1-5 HGDEN, BOHDEN 516 CARDINAL DR 52 8-3-01-0505-2-5 PAINE, DON 518 CARDINAL DR	42	8-3-01-0250-2-2 f		218 N LAKE SHORE DR	R
46 8-3-01-0176-1-5 MYERS, L A 38436 LANGLOIS PL 47 8-3-01-0460-2-8 NADON, ROBERT 410 DAK DR 48 8-3-01-0415-1-6 NAYARKAS, RUTH 403 DAK DR 49 8-3-01-0235-2-2 NICHDLS, WILLIAM 215 N LAKE SHORE DR 49 8-3-01-0735-2-7 NDECKER, KENNETH 711 FLAMINGD DR 50 8-3-01-0705-1-5 HGDEN, BDMDEN 615 SANDP IPER_DR 51 8-3-01-0505-2-5 PAINE, DON 518 CARDINAL DR		8-3-01-0730-2-2	MURRAY, WILLIAM		
47 8-3-01-0460-2-8 NADON, ROBERT 410 DAK DR 48 8-3-01-0415-1-6 NAYARKAS, RUTH 403 DAK DR 49 8-3-01-0235-2-2 NICHDLS, WILLIAM 215 N LAKE SHORE DR R 50 8-3-01-0735-2-7 NOECKER, KENNETH 711 FLAMINGO DR R 51 8-3-01-0705-1-5 IGDEN, BOHDEN 615 SANDP IPER DR R 51 8-3-01-0505-2-5 PAINE, DON 518 CARDINAL DR		8-3-01-0720-1-6			
 		8-3-01-01/6-1-2		410 DAK DR	
50 8-3-01-0735-2-7 NOECKER, KENNETH 711 FLAMINGD DR 51 8-3-01-0705-1-5 IIGDEN, BOHDEN 615 SAN DP IPER DR 52 8-3-01-0505-2-5 PAINE, DON 518 CARDINAL DR 53 54 55 56	48	8-3-01-0415-1-6	NAYARKAS, RUTH	403 DAK DR	R
51 8-3-01-0705-1-5 0GDEN, BOHDEN 615_SAN OP IPER_DR 52 8-3-01-0505-2-5 PAINE, DON 518 CAR DINAL DR 53 54 54		8-3-01-0235-2+2		711 FLAMINGO DR	R
52 8-3-01-0505-2-5 PAINE, DON 518 CARDINAL DR 518 518 CARDINAL DR		a=3=01=0705+1 ⁺ =5 [−]	NGDEN. BOHDEN	615 SANDPIPER DR	NAME OF COMPANY
54 55 56	52	8-3-01-0505-2-5	PAINE, DON	518 CARDINAL DR	
55 56	_	1.1.1.1.1.1.1.1.1.1.1.1.1.1.1.1.1.1.1.			
如果如何用来自己的问题。 1991年——————————————————————————————————			n na		
	5 (ئ	· (All the second s

5	ACCOUNT NUMBE NAME	SITE ADDRESS	
<u>م</u>		512 CARDINAL DR	
	8-3-01-0575-2-0 PAINE, VELMA 8-3-01-0340-2-4 PALMER, LEUN	1203 DAK ST	4. (1997) - Alt - Marine Control (1997) - Alt - Marine Control (1997)
	8-3-01-0340-2-4 PALMER, LEUN 8-3-01-0920-1-4 PATTUN, BETTY JEAN	016 PINE DK	
1	8-3-01-0110-1-4 PEARSON, RICHARD	38310 LANGLEIS PL	
2	8-3-01-0895-2-3 PELKEY, GLADYS	BIO PINE DK	
9 . ³	8-3-01-0820-3-1 PELT, GEURGE	611 PINE DR	
	8-3-01-0405-2-6 PELT, RALPH	707 FLAMINGO DR	
·· 6	8-3-01-0700-1-0 PERREAULT, CHESTER 8-3-01-0385-1-2 PLANK, WILLIAM	308 MAGNULIA DR	
7	8-3-01-0055-1-1 POST, KENNETH	111 LAKE SHORE CIR	
- 8	8-3-01-0056-1-0 POST, KENNETH	111 LAKE SHORE CIR	
6 0	8-3-01-1310-1-0 PRICE, BUYCE	125 MAYWJOU DR	
	8-3-01-0670-2-4 PRINCE REINCE	701 FLAMINUO DR 414 JAK DR	
i i	8-3-01-0480-1-8 KEADINOF KALLEXT	1413 AZALEA DR	
	8-3-01-05-55-1-1-1 XEDERT (AXI)	405 DAK UR	
l		011 SANDPIPER DR	
¢ 1	8-3-01-1365-2-2 RICHMOND, RICHARD	115 STANWOOD WAY	
. 1	8-3-01-1366-1-3 RICHMOND, RICHARD	11911 STANWOOD WAY	
· · · · ·	8-3-01-1520-1-6 ROBERTS, LUCINDA	82 SALINA WAY 82 SALINA WAY	
N 1	8-3-0-1-1521-1-5 KOBCK 134 COCCU	415 DAK DR	
	8=3=01=0345=1=1 KUDER BORY SUP	220 N LAKE SHORE DR	
a ti 2		212 N LAKE SHORE DK	
	8-3-01-0170-1-1 RUTROFF, JOHN	LOT 27 KINGS CRES	
	3 8-3-01-1045-2-0 SAGER, NURMA	43 SUSSEX WAY	• ī.
N 2 ^{- 2}	4 8-3-01-0800-1-9 SARTWELL, JANES	B17 PINE DR	
:	8-3-01-0855-2-1 SAUNDERS, JUDITH A	1006 SUNSET DR 428 DAK DR	
	6 8-3-01-0005-1-2 SAYER, WILLIAM	37 MAYHGUD DR	
k 2	8-3-01-1025-1-5 SCALZO, ED 8-3-01-0250-3-0 SCHALBURG, LINDA	218 N LAKE SHORE DR	
	8-3-01-0250-3-0 SCHALBURG, LINDA 8-3-01-0550-2-9 SCHWENK, CALVIN	516 CARDINAL DR	
	B-3-01-0350-2-1 SEALE, BASIL E	315 MAGNOLIA DR	
	8-3-01-0595-2-6 SEATH, JAMES	SOS CARDINAL DR	457
	8-3-01-1060-1-2 SEIFERT, JUHN	37802-51 COUNTY ROAD 37802-51 COUNTY ROAD	452
6 , 2	33 8-3-01-1062-1-0 SEIFERT, JOHN	312 MAGNULIA DR	
	8-3-01-0365-1-0 SERAMA, CARL 8-3-01-0845-1-6 SHATTUCK, JOHN	BO4 PINE DR	
		605 SANDPIPER OR	a and a second
€ ¢	36 8-3-01-0655-2-3 SHERWOOD SR, BROCE 37 8-3-01-0970-2-1 SHIFLET, STEPHEN	1406 AZALEA UR	
	8-3-01-0220-1-1 SIBD, LUCILLE	309 NAGNULIA DR	
, Va	30 8-3-01-0222-1-9 SIMPSON, MRS	210 N LAKE SHORE DR.	
•.	10 8-3-01-0570-1-7 SINGHURSE, DULUKES	5 515 SANDPIPER DR 314 MAGNOLIA DR	• 1)
•	41 8-3-01-0360-1-1 SMITH, EDWIN	510 CARDINAL DR	a appropriate an and a set
h _1	42 8-3-01-0585-1-0 SMITH, JDSEPH 43 8-3-01-0780-1-3 SMDTHERS, WALLACE	821 PINE DR	
		385 38 LANLOIS PL	
Ņ 4	41 8-3-01-0175-1-6 SNAPP, HUBERT 45 8-3-01-0680-1-4 SDRENSON, DONALD	610 SANDPIPER DR	· · · · · · · · · · · · · · · ·
	46 9-3-01-0500-2-0 SPILLERS, JAMES	413 DAK DR	· .
	47 8-3-01-0080-1-0 SPRDATT, CARL J	103 LAKE SHORE CIR 103 LAKE SHORE CIR	n erstensk rik i stille kom
₹. A.	-40 SPROATT+ CARL J	1204 DAK ST	
	49 8-3-01-0325-1-5 STERGAR, EDITH 50 8-3-01-0560-1-9 STERLING, MARGARE	T 517 SANDPIPER DR	
4 r		317 MAGNULIA DR	
ني د	8-3-01-0245-2-0 STEVENS, CLAUDIE 8-3-01-0160-1-3 STIEBER, MARVIN	LOT 24 KINGS PENS	
	$[53] \qquad \qquad$		• 5
6)) 54		
	- 35 (
<i>(</i> 4)	56 - 57		
	5 87		

	· .			
	<u> </u>		SITE ADDRESS	
		ACCOUNT NUMBE NAME	STIE ADDRESS	
		8-3-01-0890-3-5 STINGLE, REUBEN A	1001 SUNSET DR	
	2		34 MAYWOOD DR	
-	c^{-1}		37904 MAYWOOD BAY DR	1. 1. 1. 1. 1. 1. 1. 1. 1. 1. 1. 1. 1. 1
· .			511 CARDINAL OR	
	2		1405 AZALEA DR	
	C 3		38301 LANGLOIS PL	· .
	4		501 CARDINAL DR	
	· 5	8-3-01-0300-2-2 SUTTON, JOSEPH	425 DAK DR	
	C 6	8-3-01-0112-1-2 TAYLOR, STEPHEN	LUT IB KINGS PENS.	
	7	8-3-01-0128-2-2 TAYLOR, SUSAN	LOT 14 KINGSPENS	
	8,	8-3-01-0600-2-9 THATINEN, RICHARD	509 SANDPIPER DR	
	C. 9	8-3-01-1305-1-7 F THESMAN, RUBEN	126 MONTICELLO ST.	
	10	8-3-01-0315-2-5 THOMAS, KIM	421 DAK DR	
		8-3-01-0935-1-7 THOMPSON, CORALEE	820 PINE DR	
	C 12		607 SANDPIPER DR	
	13 14	8-3-01-0360-1-7 TRUMP, CHARLES	409 DAK DR	
		8-3-01-0885-1-7 VAN DYKE, FRED	JUZ QUAIL DN UNX AHATI DR	
	C 15 16	8-3-01-0900-2-6 VAN HANDEL, WILFRED	11330 SUSSEX HILL WA	Y
	17	a=2-01-1049+1+0 VARADY, RUS	SPRINKLER	
	C 18		1005 SUNSET DR	
	19	8-3-01-0650-1-0 VOLK, FRED	504 SANDPIPER DR	
	20		305 PINE DR	
	🙄 21	8-3-01-0155-1-0WADE, BRANT	38444 LANGLOIS PL	
	22	8-3-01-0145-1-3 WADE, WAYNE	38508 LANGLOIS PL	
,	23	8-3-01-0450-1-2 WALSH. THUMAS	408 UAK DR	
	🔂 24	8-3-01-0185-1-4 WARMINGHAM, MRS IRMA	202 N LAKE SHORE DR	
	25		38315 LANGLOIS PL	
	26 🕘 27		619 PINE DR () LOT 23 KINGS PENS ()	
	28		911 QUAIL DR	
	29		305 MAGNULIA DR	
	C 30	8-3-01-0200-1-5 WHITMAN, WARREN 8-3-01-0370-1-9 WHITSON, JOHN	411 JAK DR	2
	31	8-3-01-0860-1-6 WICHSER, WALTER	BOB PINE DR	
	32	8-3-01-0991-1-8 WILDENSERG, RAY	11554 MARVEL WAY 🗆	
	6 33		11554 MARVEL WAY	
	34	8-3-01-0890-2-8 F WILDENBERG, RAYMOND J	1001 SUNSET DR	
	N 35	8-3-01-0075-1-7 WILLIAMS, JACK	105 LAKE SHORE CIR	
	6 36		105 LAKE SHORE CIR 38412 LANGLOIS PL	
	37	8-3-01-0125-1-7 WILLIAMS, KOBERT A	905 QUAIL DR	
	38 C 39	8-3-01-0915-4-5 F WISE, JAMES H	222 N LAKE SHORE DK	
	- G ar - 40 - 40	8-3-01-0265=2-5 WIITEN, WINERED. 8-3-01-0431-1-6 WOLF, JAMES	404 DAK DR	
	41		404 DAK DR	
	(407 UAK DR	a data ta angla ang ang ang ang ang ang ang ang ang an
	-1.3	8-3-01-0485-1-1 WYTHE, JUSEPH	416 BAK DE	
	44			
	6 . 45			
	4f 47	1 · · · · · · · · · · · · · · · · · · ·		
	્ય ના			
	- N L - 14 45	a second s		
	54			
	C 5			·····
	- 			
	5			• *
	٩			
	5			
	5 6 5			
	ι. D			

...

Clerk of Board of County Commissioners, Lake County P. O. Box 7800 Tavares, Fl 32778-7800

Mayor, City of Eustis P. O. Drawer 68 Eustis, Fl 32727

-

- ,

-

Lake Utility Services, Inc. 25201 US Highway 27 Leesburg, Fl 34788

Brendewood Water Systems (W020) P. O. Box 350924 Grand Island, Fl 32735

Raintree Utilities Inc 37731 State Road 19 Umatilla, Fl 32784

Sangri-La By The Lake Utilities Inc 11654 Long Lake Drive Sparta, Mi 49345

Sun Communities Finance Limited Partnership 31700 Middlebelt Road Suite 145 Farmington Hills, Mi 48334

LAKE YALE UTILITY COMPANY 11643 MARTEL COURT LEESBURG, FL 34788-8103

۰.

Brendewood Water System P. O. Box 350294 Grand Isalnd, Fl 32735



LAKE YALE UTILITY COMPANY 11643 MARTEL COURT LEESBURG, FL 34788-8103

Brendewood Water System P. O. Box 350294 Grand Isalnd, Fl 32735



E YALE UTILITY COMPANY 11643 MARTEL COURT ESBURG, FL 34788-8103

11



Mayor, City of Eustis P. O. Drawer 68 Eustis, Fl 32727-0068

P. O. Box 7800

Tavares, Fl

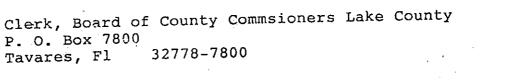
AKE YALE UTILITY COMPANY 11643 MARTEL COURT LEESBURG, FL 34788-8103

1 1

KE YALE UTILITY COMPANY 11643 MARTEL COURT EESBURG, FL 34788-8103

> Lake Utility Services, Inc 25201 U S Hwy 27 Leesburg, Fl 34748 ٠.







E YALE UTILITY COMPANY 1643 MARTEL COURT ESBURG, FL 34788-8103

 i_i



Sun Communities Finance Limited Partnership 31700 Middlebelt Road Suite 145 Farmington Hills, Mi 48334

AKE YALE UTILITY COMPANY 11643 MARTEL COURT LEESBURG, FL 34788-8103

.

i'

Shangri-La By The Lake Utilities 11654 Long LaKE Drive Sparta Mi 49345

LAKE YALE UTILITY COMPANY 11643 MARTEL COURT LEESBURG, FL 34788-8103

> Raintree Utilities Inc 37731 State Road 19 Umatilla, Fl 32784-9618

LEGAL NOTICE

EXMIBIT

Notice is hereby given on <u>Jul 10, 1999</u> pursuant to_ Section 367.071, Florida Statues, of the application for a transfer of Water Certificate No<u>560 W</u> and Wastewater Certificate No<u>488s held by Lake Yale Corporation/dba Lake Yale Utility Company</u> to <u>Lake Yale Treatment Associates</u>, Inc. providing service to the following described in <u>Lake County Florida</u>

Begin 1802.38 feet North of the Southeast corner of the NE 1/4 of Section 25, Township 18 South, Range 25 East, Lake County, Florida. From said point of beginning Run North along the East line of the NE 1/4 section 25 to the Southeast corner of Section 24, Township 18 South, Range 25 East; Thence continue North along East line of the Southeast 1/4 of section 24 to the waters of Lake Yale. Thence run Westerly along and with said waters to the West line of E 1/2 of the SE 1/4 of the SE 1/4 Section 24;Thence run South along said West line to the South line of Section 24. Thence along said Section line run West to the East line of the W 1/2 of the SE 1/4 of Section 24. Thence along said East line run North to the waters of Lake Yale.

Any objection to the said application must be made in writing and filed with the Director, Division of Records and Reporting, Florida Public Service Commission, 2540 Shumard Oak Boulevard, Tallahassee, Florida 32399-0850, within thirty (30) days from the date of this notice. At the same time, a copy of said objection should be mailed to the applicant whose address is set forth below. The objection must state the ground for the objection with particularity.

> Lake Yale Utility Treatment Assoc. Inc 11643 Martel Court Leesburg, Fl 34788

Phone 352-483-1377

LAKE YALE TREATMENT ASSOCITION CK#: 001031 PUBLIC SERVICE COMMISSION

DATE 01/28/1999	INVOICE# ERC	DESCRIPTI TRANF UTI		AMT. PAID 750.00
				$\frac{1}{4} \frac{1}{2} \frac{1}$
			• ·	
· · · · · ·				
				14 - 2014 17 16 - 2014 14 - 2014
PUSECO	01/28/99	1031		750.00
	TMENT ASSOCIAT	ION		NO 001031
30600 TELEGRAPH ROAD, S BINGHAM FARMS, MI 4802		N	ATIONS BANK, N.A. OF FLORIDA	
	DATE: 01/2	6 28/1999	3-4/630 FL AMOUNT:	\$750.00
Seven Hur	dred Fifty Doll	lars and 00 C	Cents	an a

PAY TO THE PUBLIC SERVICE COMMISSION ORDER

OF

١

LAKE YALE TREATMENT ASSOCIATI

D Δ n \mathbf{x} AUTHORIZED SIGNATURE

Part V A

TRANSFER OF SEWER AND WATER INFRASTRUCTURE TO LAKE YALE UTILITY COMPANY WITH ACCESS EASEMENTS

By authority and direction of the Board of Directors of the Lake Yale Corp (" Corporation") and for good and valuable consideration, the undersigned officers, being duly qualified and authorized to 'execute this document, Do Hereby:

1. assign, convey, transfer and deliver all right, title and interest in and to the entire water and sewer systems located on and within the perimeters and boundaries set forth and described in the attached legal description, incorporated herein by reference and marked "Exhibit A" to: LAke Yale Utility Company, 37802-32 County Road 452, Leesburg, Fl 34788.

2. the undersigned do assert and proclaim that the corporation is the owner of all water and sewer systems located within the boundaries set forth in Exhibit A with the sole exception of those lines, lift stations or other appurtenances located within the territory knownas "King's Peninsula", which infrastructure is owned by individual property owners, subject to control and access to said lines by the corporation for the continued transmission of water and sewer to and from Kings Peninsula, under the added control of the Florida Public Service COmmission, its rules and regulations.

3. In addition to the infrastructure herein transferred, the corporation also grants a 25 foot access easement on either side of any line, conduit, pump, lift station or well house used for or in connection with any and all portions of the water and sewer systems herein conveyed and transferred.

4. In addition to the transfer of the physical water and sewer systems for Sandpiper LAke YAle Estates and King's Peninsula, and all rights thereunder, corporation transfers with such systems pro rata portions of any and all debt service outstanding against the corporation, as such debt service may apply to and be need for the water and sewer plants and lines apply to and be needed for the date of this document of transfer.

5. Accordingly, and debt service, lien, not or mortgage then due against the water and sewer systems, shall be paid directly to appropriate creditor to whom such debt is due.

6. The value of the water system here transferred, as of the date of transfer, is and shall be \$224,450.97, together with all meters now on line or to be added in the future. The value of the sewer and wastewater system here transferred as of the date of transfer is and shall be \$350,409.22, for an aggregate total of \$574,860.08. 7. From and after the date of this document of transfer, the Lake Yale Utility Company, as transferee, shall have exclusive right of possession, maintenance, replacement and repair of the systems here transferred, together with all obligations and duties, both legal and implied, connected therewith.

i

Witness our Signatures this <u>29th</u> day of <u>March</u> 1994

("corporation") Lake Yale Con President By: I, eroy N Κ. t⁄est: ler William с. Mi BEFORE ME THIS 29th DAY OF MARCH, 1994 SWORN TO AND SUBSCRI 251750 state of Florida) (Signature of Notary USLIC STAT BOTH PARTIES / Personally Known to Me XXX

-2-

LEGAL DESCRIPTION LAKE YALE CORP. UTILITY TERRITORY

BEGIN 1802.38 FEET NORTH OF THE SOUTHEAST CORNER OF THE NE1/4 OF SECTION 25, TOWNSHIP 1'8 SOUTH, RANGE 25 EAST, LAKE COUNTY, FLORIDA; FROM SAID POINT OF BEGINNING RUN NORTH-ALONG THE EAST LINE OF THE NE1/4 OF SECTION 25 TO THE SOUTHEAST CORNER OF SECTION 24, TOWNSHIP 18 SOUTH, RANGE 25 EAST; THENCE CONTINUE NORTH ALONG THE EAST LINE OF THE SOUTHEAST 1/4 OF SECTION 24 TO THE WATERS OF LAKE YALE; THENCE RUN WESTERLY ALONG AND WITH SAID WATERS TO THE WEST LINE OF THE E1/2 OF THE SE1/4 OF THE SE1/4 OF SECTION 24; THENCE RUN SOUTH ALONG SAID WEST LINE TO THE SOUTH LINE OF SECTION 24; THENCE ALONG SAID SECTION LINE RUN WEST TO THE EAST LINE OF THE W1/2 OF THE SE1/4 OF SECTION 24; THENCE ALONG SAID EAST LINE RUN NORTH TO THE WATERS OF LAKE YALE; THENCE RUN NORTHWESTERLY ALONG AND WITH SAID WATERS TO A LINE THAT IS 25 FEET SOUTH OF THE NORTH LINE OF THE SE1/4 OF SECTION 24; THENCE RUN WEST TO THE WEST LINE OF THE SE1/4; THENCE CONTINUE WEST 125 FEET; THENCE SOUTH TO A POINT THAT IS 138.44 FEET NORTH OF THE NORTH LINE OF THE S1/2 OF THE SE1/4 OF SECTION 24; THENCE S86°47'40"E 316.98 FEET; THENCE S00°14'40"E 261.54 FEET; THENCE S89°58'06"W 191.41 FEET TO THE WEST LINE OF THE SE1/4 OF SECTION 24; THENCE ALONG SAID WEST LINE RUN S00°14'40"E 1176.80 FEET TO THE NORTH 1/4 CORNER OF AFORESAID SECTION 25; THENCE RUN SOUTH ALONG THE MID-SECTION LINE TO THE NORTHEASTERLY RIGHT-OF-WAY LINE OF COUNTY ROAD C-452; THENCE SOUTHEASTERLEY ALONG SAID RIGHT-OF-WAY LINE TO THE EAST LINE OF THE NW1/4 OF THE NE1/4 OF SECTION 25; THENCE RUN NORTH ALONG SAID EAST LINE TO A POINT THAT IS WEST OF THE POINT OF BEGINNING; THENCE RUN EAST TO THE POINT OF BEGINNING.

NOTES:

SKETCH ON SEPARATE SHEET. THIS DESCRIPTION PREPARED IN ACCORDANCE WITH CLIENT'S INSTRUCTIONS FOR THE SOLE PURPOSE OF IDENTIFYING A UTILITY TERRITORY AND SHOULD NOT BE USED FOR CONVEYANCE PURPOSES.

PREPARED IN THE OFFICE OF: FARNER, BARLEY & ASSOCIATES, INC. 350 N. SINCLAIR AVENUE TAVARES, FL 32778 (904) 343-8481 JOB NO. 931100

ACCOUNT NUMBER 7	TOW CD ASSESSED A 272,700		272,700	MILLAGE CODE 0001
0080170 01 AV 0.236 *AUTO Inilinini Inilini Inilini LAKE YALE UTILITY 11643 MARTEL CT LEESBURG FL 34788	COMPANY	1		
EXhiBi	TA			
		· · · · · · · · · · · · · · · · · · ·		
	AD VALORI MILLAGE RATE (DO	LLARS PER \$1,000 OF TAX	ABLE VALUE)	TAXES LEVIED
CONT LAKE COUNTY SCH LAKE COUNTY SCHOOL E CURRENT CAPITAL OUTLAY 016 ST JOHNS RIVER WM DJ 009 OKLAWAHA BASIN WATEF	STRICT CONS DIST	4.7330 7.1900 2.0000 .4820 .3838 1.0000		1,960.71 545.40 131.44 104.66 272.70 73.08
OIS LAKE COUNTY AMBULANC	E DISTRICT	.2680	, ^{, ,}	73.08
TOTAL MI	LLAGE	16.0568 AD VALORE	M TAXES	\$4,378.68
	NON-AD VALORE	MASSESSMENTS		
LEVVING AUTHORITY		RATE		AMOUNT
				n. Altor
· · · · · · · · · · · · · · · · · · ·		NON-AD VALOREM ASSE		
COMBINED TAXES AND ASSESSMENTS	\$4,3	78.68		neverse side for prtant information. Mar 31
If Paid By: Nov 30 Please Pay 4,203.53	Dec 31 4,247.32	Jan 31 4,291.11	Feb 28 4,334.89	4,378.68
BOB MCKEE	1998 NOTICE 0	TANGIBLE PERSO	NAL PROPERTY	35146530000 M ASSESSMENTS
LAKE COUNTY TAX COLLECTOR	ESCROW CD ASSESSE		IS TAXABLE VAL	UE MILLAGE CODE
000000000.000-86146	272,70	00	272,700	0001
AV0000170 P LAKE YALE UTILITY COMPAN 11643 MARTEL CT LEESBURG FL 34788-8103	4Y			

Affidavit of Pullication The Daily Commercial

Leesburg, Lake County, Florida

Case No. _____

STATE OF FLORIDA COUNTY OF LAKE

Before the undersigned authority personally appeared Jim Perry who on oath says that he is Publisher of The Daily Commercial, a daily newspaper published at Leesburg in Lake County, Florida, that the attached copy of advertisement, being

in the matter of <u>Legal Motice</u> in the <u>Court</u>,

Feb- 10, 1999

was Inserted in said newspaper in the issues of

Affiant further says that the said Daily Commercial is a newspaper published in said Leesburg, in said Lake County, Florida, and that the said newspaper has heretofore been continuously published in said Lake County, Florida each day and has been entered as second class matter at the post office in Leesburg in said Lake County, Florida, for a period of one year preceding the first publication of the attached copy of advertisement; and affiant further says that he has neither paid nor promised any person, firm or corporation any discount, rebate, commission or refund for the purpose of securing this advertisement for publication ipsaid newspaper.

Signed Three	
	rry, Publisher
E	
Sworn to and subscribed before me this	day of
Debrevory, 1	9 <u>97</u> , by Jim Perry,
Publisher, who is personally know to me.	

Elizabeth K. Newberry, Notacy Public

NOTARY PUBLIC - STATE OF FLORIDA ELIZABETH K. NEWBERRY COMMISSION # CC770855 EXPIRES 8/28/2002 BONDED THRU ASA 1-888-NOTARY1

Attach Notice Here

LEGAL NOTICE

Notice is hereby given on February 9, 1999 pursuant to Section 367.071, Florida Statutes, of the application for a transfer of Water Certificate No. 560 W and Wastewater Certificate No 488s held by Lake Yale Corporation/dba Lake Yale Corporation/dba Lake Yale Yale Treatment Associates, Inč. providing service to the following described in Lake County Florida.

Begin 1802.38 feet North of the Southeast corner of the NE 1/4 of Section 25, Township 18 South, Range 25 East, Lake County, Florida. From said point of begin-ning Run North along East line of the NE 1/4 section 25 to the Southeast corner of Section 24, Township 18 South, Range 25 East; Thence continue North Thence continue North along East line of the Southeast 1/4 of section 24 to the waters of Lake Yale. Thence run Westerly along and with said waters to the West line of E 1/2 of the SE 1/4 of the SE 1/4 Section 24: Thence run South along said West line to the South line of Sec-tion 24. Thence along said Section line run West to the East line of the W 1/2 of the SE 1/4 of Section 24. Thence along said East line run North to the waters of Lake Yale

Any objection to the said application must be made in writing and filed with the Director, Division of Records and Reporting, Florida Public Service Commission, 2540 Shumard Oak Boulevard, Tallahassee, Florida 32399-0850, within thirty (30) days from the date of this notice. At the same time, a copy of said objection should be mailed to the applicant whose address is set forth below. The objection must state the ground for the objection with particularity.

Lake Yale Utility Treatment Assoc. Inc. 11643 Martel Court Leesburg, FL 34788

No. 04517146 February 10,1999

(Seal)

Name of Company Lake Yale TREATMENT ASSOC. INC. Page 16

WASTEWATER TARIFF

,

GENERAL Service Rate Schedule

Availability Available throughout the area served by the Company

Applicability For wastewater service to any customer for which no other schedule applies

Limitations Subject to all of the Rules and Regulations of this Tariff and General Rules and Regulations of the Commission

Billing Period Monthly

Rate	Meter Sizes	Basic Facility Charge
	5/8 x 3/4 "	9.98
	3/4 ⁿ	14.98
	1"	24.93
	1 1/2"	49.88
	2"	79.80
	3"	159.59
	4 "	249.37
	6 "	498.74
	8"	797.99

Gallonage Charge	per 1,000 gallons \$ 3.03
Minimum Charge	Base Facility Charge

- Terms of Payment Bills are due and payable when rendered and become delinquent if not paid within twenty days. After five (5) working days written notice is mailed to the customer separate and apart from any other bill, service may be discontinued.
- Effective Date August 1, 1998
- Type of Filing 1997 Price Index

PETER BEERS Issuing Officer

Title President

Name of Company <u>Lake Yale TREATMENT & ASSOC.INC. Page 16</u> WASTEWATER TARIFF

Residential Service Rate Schedule

Availability Available throughout the area served by the Company

Applicability For wastewater service to any customer for which no other schedule applies

Limitations Subject to all of the Rules and Regulations of this Tariff and General Rules and Regulations of the Commission

Billing Period Monthly

Rate	Meter Sizes	Basic Facility Charge
	5/8 x 3/4 "	9.78
	3/4"	14.67
	1"	24.43
	1 1/2"	48.88
	2"	76.20
	3"	156.40
	4 "	244.38
	6"	496.74
	8"	792.00

Gallonage Charge per 1,000 gallons \$ 2.48

Minimum Charge Base Facility Charge

- Terms of Payment Bills are due and payable when rendered and become delinquent if not paid within twenty days. After five (5) working days written notice is mailed to the customer separate and apart from any other bill, service may be discontinued.
- Effective Date August 1, 1998
- Type of Filing 1997 Price Index

PETER BEERS Issuing Officer

Page 17

NAME OF COMPANY LAKE YALE TREATMENT & ASSOC.INC.

WATER TARIFF

General Services RATE SCHEDULE

AVAILABILITY	AVAILABLE THROUGHOUT THE AREA SERVED BY THE
	COMPANY
APPLICABILITY	FOR WATER SERVICE TO ALL CUSTOMERS FOR WHICH
	NO OTHER SCHEDULE APPLIES
LIMITATION	SUBJECT TO ALL OF THE RULES AND REGULATIONS OF
	THIS TARIFF AND GENERAL RULES AND REGULATIONS
	OF THE COMMISSION

BILLING PERIOD MONTHLY

RATE	METER SIZES	1	BASE FACILITY	CHARGE
	5/8X 3/4"		9.40	
	3/4"		14.10	
	1"		23.50	
	1 1/2"		47.00	
	2"		75.20	
	3"		150.49	
	4"		235.00	
	6"		469.99	
	8"		751.98	
	GALLONAGE CHARGE	PER 1,000	GALLONS	\$1.72

MINIMUM CHARGE BASE FACILITY CHARGE

TERMS OF PAYMENT BILLS ARE DUE AND PAYABLE WHEN RENDERED AND BECOME DELINQUENT IF NOT PAID WITHIN TWENTY (20) DAYS. AFTER FIVE (5)WORKING DAYS WRITTEN NOTICE IS MAILED TO THE CUSTOMER SEPARATE AND APART FROM ANY OTHER BILL, SERVICE MAY BE DISCONTINUED.

EFFECTIVE AUGUST 1, 1998

TYPE OF FILLING 1998 PRICE INDEX

PETER BEERS ISSUING OFFICER TITLE PRESIDENT

Page 17

NAME OF COMPANY LAKE YALE TREATMENT & ASSOC.INC.

WATER TARIFF

.

RESIDENTIAL SERVICE RATE SCHEDULE

AVAILABILITY	AVAILABLE THROUGHOUT THE AREA SERVED BY THE
APPLICABILITY	FOR WATER SERVICE TO ALL CUSTOMERS FOR WHICH NO OTHER SCHEDULE APPLIES
LIMITATION	SUBJECT TO ALL OF THE RULES AND REGULATIONS OF THIS TARIFF AND GENERAL RULES AND REGULATIONS
	OF THE COMMISSION

BILLING PERIOD MONTHLY

RATE	METER SIZES	BASE FACILITY CHARGE
	5/8X 3/4"	9.40
	3/4"	14.10
	1"	23.50
	1 1/2"	47.00
	2"	75.20
	3"	150.49
	4 ^{II}	235.00
	6"	469.99
	8"	751.98
	GALLONAGE CHARGE PE	R 1,000 GALLONS \$1.72

MINIMUM CHARGE BASE FACILITY CHARGE

TERMS OF PAYMENT BILLS ARE DUE AND PAYABLE WHEN RENDERED AND BECOME DELINQUENT IF NOT PAID WITHIN TWENTY (20) DAYS. AFTER FIVE (5)WORKING DAYS WRITTEN NOTICE IS MAILED TO THE CUSTOMER SEPARATE AND APART FROM ANY OTHER BILL, SERVICE MAY BE DISCONTINUED.

EFFECTIVE AUGUST 1, 1998

TYPE OF FILLING 1998 PRICE INDEX

PETER BEERS ISSUING OFFICER TITLE PRESIDENT

PLEASE HE TOMAT THIS STU VITH YOUR PAYMENT



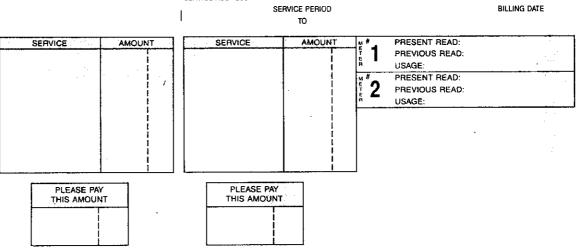
ł

ACCOUNT NUMBER:

ACCOUNT NUMBER

١,

SERVICE ADDRESS:





It C

8

FLORIDA

Public Service Commission

CERTIFICATE NUMBER

560 - W

Upon consideration of the record it is hereby ORDERED that authority be and is hereby granted to

LAKE YALE CORPORATION d/b/a LAKE YALE UTILITY COMPANY

Whose principal address is 37802 - 32 County Road 452

Leesburg, Florida 34788-8308 (Lake County)

to provide <u>water</u> service in accordance with the provisions of Chapter 367, Florida Statutes, the Rules, Regulations and Orders of this Commission in the territory described by the Orders of this Commission.

This Certificate shall remain in force and effect until suspended, cancelled or revoked by Orders of this Commission.

ORDER PSC-94-0171-FOF-WS	DOCKET
ORDER	DOCKET
ORDER	DOCKET
ORDER	DOCKET

BY ORDER OF THE FLORIDA PUBLIC SERVICE COMMISSION

Director

Division of Records & Reporting

A SHERO DARREN HARREN BARREN BARREN AND A SHERE



FLORIDA Public Service Commission

CERTIFICATE NUMBER

560 - W

Upon consideration of the record it is hereby ORDERED that authority be and is hereby granted to LAKE YALE CORPORATION d/b/a LAKE YALE UTILITY COMPANY

Whose principal address is

37802 - 32 County Road 452

8

Leesburg, Florida 34788-8308 (Lake County)

to provide <u>water</u> service in accordance with the provisions of Chapter 367, Florida Statutes, the Rules, Regulations and Orders of this Commission in the territory described by the Orders of this Commission. This Certificate shall remain in force and effect until suspended, cancelled or revoked by Orders of this Commission.

ORDER PSC-94-0171-F0F-WS	DOCKET 930133-WS
ORDER	DOCKET
ORDER	DOCKET
ORDER	DOCKET

BY ORDER OF THE FLORIDA PUBLIC SERVICE COMMISSION

Division of Records & Reporting

Department of Growth Management 315 West Main Street P.O. Box 7800 Tavares, Florida 32778-7800



Senior Director	aroy-cre (202)
Wilding Services Division	(352) 343-9653
Fax	(352) 343-9661
South Lake Annex (Clermont)	(352) 394-5962
Fax	(352) 394-0197
Code Enforcement Services Division	(352) 343-9639
Planning and Development Services Division	
Fax	(352) 343-9767
Long Range Planning	(352) 343-9632
Current Planning / Zoning	(352) 343-9739
Water Resource Management	(352) 343-9738
Fax	(352) 343-9595
SUNCOM	659-1642

January 29, 1999

Lake Yale Treatment Assn. 11643 Martel Court Leesburg, FL. 34788

Re: Lake Yale Estates Wastewater Treatment Plant

On January 19, 1999, a routine inspection of your wastewater treatment plant was conducted. At the time of the inspection, the overall operation of your facility was found to be in compliance.

Your continued cooperation with our domestic program is appreciated. If you have any questions contact me at the above address or at (352) 343-9738.

Sincerely,

Kathy Logán Environmental Specialist I

cc: Allan Hewitt, Water Resource Manager Marsha Johnson, FDEP Central District

District One Rhonda H. Gerber District Two Robert A. Pool

District Three Richard Swartz District Four Catherine C. Hanson District Five Welton G. Cadwell LAKE YALE UTILITY CO.

H

1 - Well House Located in Sandpiper with a 5000 Gal. Storage Tank.

1 - 6" Well with Submersible Pump and Standby Generator with all the Equipment.

Total Supply of Plastic Pipe and Fittings.

Extra Pumps and Parts for Water Operation.

1 - Extra Generator (Self Contained) Not in Service.

Christmas Decorations and Lights.

1 - Well House Located In Lake Yale Estates with a 5000 Gal. Storage Tank.

1 - 4" Well with a Submergible Pump.

1 - 10" Well with a Surface Pump.

1 Gas Chlorination Room with Tank of Gas.

All Water and Waste Water Lines Running Throughout Lake Yale Estates, Sandpiper Mobile Home Manor and Kings Peninsula.

The 55000 Gallon Waste Water Treatment Plant Located In Lake Yale Estates with Storage Area Fenced.

All Equipment for the Operation of the Waste Water Plant. 2 Lift Stations Located on Lake Yale Estates Property.

3 Lift Stations Located on Sandpiper Property.



Department of Environmental Protection

Lawton Chiles Governor

Central District 3319 Maguire Boulevard, Suite 232 Orlando, Florida 32803-3767

Virginia B. Wetherell Secretary

OCD-C-WW-97-0823

LAKE YALE CORPORATION 11643 MARTEL COURT LEESBURG FL 34788

ATTENTION WILLIAM C. MILLER SECRETARY

> Lake County - DW Lake Yale Estates Wastewater Facility - Permit No. FLA010547

Dear Mr. Miller:

On October 6, 1997, Department personnel conducted a routine inspection of your wastewater treatment plant. At the time of the inspection, the overall operation of your facility was found to be in substantial compliance with the terms and conditions in Permit No. FLA010547. A copy of the inspection report is enclosed for your review.

Your continued cooperation with our domestic waste program is appreciated. If you have any questions, contact me at the above address or at (407) 893-3317.

Sincerely.

Environmental Specialist Wastewater Compliance/Enforcement

Date: Movember 4

PFD/lak

Enclosure

cc: Lake County Code Enforcement

"Protect, Conserve and Manage Florida's Environment and Natural Resources"

Printed on recycled paper.

DEPOSIT DATE **D0**90 -FEB 2 2 1999

Florida Public Service Commission 2540 Shumard Oak Boulevard Tallahassee, Fl 32399

Re: Transfer of Owner ship of Lake Yale Utility Company

Enclosed please find original certificates from Lake Yale Utility Company. and Tariff for Water and Wastewater, along with check for 750.00.

Norma Davis

Check received with filing and forwarded and for deposit. Fiscal to Receive a second for deposit.

LAKE YALE TREATMENT ASSOCIATION	and the second	and the second secon	NO 001031
30600 TELEGRAPH ROAD, SUITE 2250			
BINGHAM FARMS, MI 48025	NATIONS BANK	, N.A. OF FLORIDA	사망가 가지 않는 분들은 말을 가야지. 사망가 가장 한 것을 하는 것을 하는 것
	an a	and the second	
D3M24 01/29/1	63-4/630 FL	AMOUNT:	\$750.00
DATE: 01/28/1			

Seven Hundred Fifty Dollars and 00 Cents

a na ing wa

PAY PUBLIC SERVICE COMMISSION TO THE strates to status ORDER OF 🍣

LAKE YALE TREATMENT ASSOCIATI

علاجا الأكان ألأن الملاجز الدابر الدابرأ بداور الد

3

AUTHOR PED SIGNATURE 语言情 - ni