Sunshine Utilities

10230 E. Hwy. 25 · Belleview, FL 34420-5531 Office (352) 347-8228 · Fax (352) 347-6915

ORIGINAL

**FEBRUARY 28, 2000** 

DEPOSIT

D255 🗰

DATE Mar 0 2 2000

DIRECTOR, DIVISION OF RECORDS AND REPORTING FLORIDA PUBLIC SERVICE COMMISSION 2540 SHUMARD OAK BOULEVARD TALLAHASSEE, FL 32399-0850

RE: DOCKET NO. - 991681-WU OAKHAVEN - CERTIFICATE AMENDMENT

PLEASE FIND ENCLOSED THE REQUIRED COPIES OF THE APPLICATION TO AMEND WATER CERTIFICATE 363-W AS WELL AS SUPPORTING DOCUMENTS.

THIS APPLICATION IS BEING RE-SUBMITTED AS THE TERRITORY DECRIPTION WAS INCORRECT.

IF YOU HAVE ANY QUESTIONS, PLEASE FEEL FREE TO GIVE ME A CALL.

VERY TRULY YOURS,

timela Christman

PAMELA CHRISTMAS MANAGER /pc

**ENCLOSURES** 

17:54

RICHARD REDEMANN, COMMUNICATIONS ENGINEER

DOCUMENT NUMBER-DATE 02783 MAR-18 FPSC-RECORDS/REPORTING

\* 212 2

Sunshine Utilities

10230 E. Hwy. 25 · Belleview, FL 34420-5531 Office (352) 347-8228 · Fax (352) 347-6915

## FEBRUARY 28, 2000

DEPOSIT

D255 📾

DATE MAR 0 2 2000

DIRECTOR, DIVISION OF RECORDS AND REPORTING FLORIDA PUBLIC SERVICE COMMISSION 2540 SHUMARD OAK BOULEVARD TALLAHASSEE, FL 32399-0850

RE: DOCKET NO. - 991681-WU OAKHAVEN - CERTIFICATE AMENDMENT

PLEASE FIND ENCLOSED THE REQUIRED COPIES OF THE APPLICATION TO AMEND WATER CERTIFICATE 363-W AS WELL AS SUPPORTING DOCUMENTS.

THIS APPLICATION IS BEING RE-SUBMITTED AS THE TERRITORY DECRIPTION WAS INCORRECT.

IF YOU HAVE ANY QUESTIONS, PLEASE FEEL FREE TO GIVE ME A CALL.

VERY TRULY YOURS,

imela Chivotman

OTTOTOTO /

	SUNSHINE UTILITIES OF CENTRAL FL, JNC. 10230 S.E. CTY HWY. 25 BELLEVIEW, FL 34420 PHONE (352) 347-8228		0	SUN BANK F NORTH CENTRAL FLORIDA OCALA, FL 34478 63-72/631 806	23815
PAY	\$500** DOLLARS AND	0**	CENTS	DATE	
TO THE ORDER				02/25/2000 SUNSHINE U	\$500.00 NLITIES
OF	FLORIDA PUBLIC SERVICE 2540 SHUMARD OAK BLVD TALLAHASSEE, FL 32399-0850 IND 238 151 4-			Panelach AUTHORIZED SK	NOTMOS.

#### APPLICATION FOR AMENDMENT OF CERTIFICATE (EXTENSION OR DELETION)

(Pursuant to Section 367.045, Florida Statutes)

### To: Director, Division of Records and Reporting Florida Public Service Commission Tallahassee, Florida 32399-0850

The undersigned hereby makes application for amendment of Water Certificate No. <u>363-W</u> and/or Wastewater Certificate No. <u>N/A</u> to <u>ADD/DELETE</u> (add or delete) territory located in \_\_\_\_\_ <u>MARION</u> County, Florida, and submits the following information:

### PART I APPLICANT INFORMATION

A) The full name (as it appears on the certificate), address and telephone number of the applicant:

SUNSHINE UTILITIES OF CENTRAL FLORIDA INC

(352) 347-8228	(	52 ) 347-6915	
Phone No.		Fax No.	
10230 EAST HIGH	WAY 25		
Office street ad	dress		
BELLEVIEW FLORI	DA	34420	
City	State	Zip Code	
N/A			
Mailing adduces	if different fr	om street address	
Malling address			
N/A Internet address	if applicable		
N/A Internet address B) The name, add		none number of the pers	son to
N/A Internet address B) The name, add contact conc	dress and teleph erning this app	lication:	
N/A Internet address B) The name, add	dress and teleph erning this app	—	
N/A Internet address B) The name, add contact conc PAMELA CHRISTMA	dress and teleph erning this app S, MANAGER	blication: 352 <sub>)</sub> 347-822	
N/A Internet address B) The name, add contact conc PAMELA CHRISTMA Name	dress and teleph erning this app S, MANAGER	blication: 352 <sub>)</sub> 347-822	
N/A Internet address B) The name, add contact conc PAMELA CHRISTMA Name 10230 EAST HIGH	dress and teleph erning this app S, MANAGER WAY 25	blication: 352 <sub>)</sub> 347-822	
N/A Internet address B) The name, add contact conc PAMELA CHRISTMA Name 10230 EAST HIGH Street address	dress and teleph erning this app S, MANAGER WAY 25	plication: 352 <sub>)</sub> 347-823 Phone No.	

FPSC-RECORDS/REPORTING

#### PART II <u>NEED FOR SERVICE</u>

- A) Exhibit <u>1</u> If the applicant is requesting an extension of territory, a statement regarding the need for service in the proposed territory, such as anticipated development in the proposed service area.
- B) Exhibit <u>N/A</u> If the applicant is requesting a deletion of territory, a statement specifying the reasons for the proposed deletion, demonstrating that it is in the public interest and explaining the effect of the proposed deletion on the ability of any customer, or potential customer, to receive water and/or wastewater service, including alternative source(s) of service.
- C) Exhibit <u>2</u> A statement that to the best of the applicant's knowledge, the provision of service will be consistent with the water and wastewater sections of the local comprehensive plan at the time the application is filed, as approved by the Department of Community Affairs, or, if not, a statement demonstrating why granting the amendment would be in the public interest.

#### PART III SYSTEM INFORMATION

- A) <u>WATER</u>
  - (1) Exhibit A A statement describing the proposed type(s) of water service to be provided by the extension (i.e., potable, non-potable or both).
  - (2) Exhibit <u>B</u> A statement describing the capacity of the existing lines, the capacity of the existing treatment facilities, and the design capacity of the proposed extension.
  - (3) Exhibit <u>C</u> The numbers and dates of any construction or operating permits issued by the Department of Environmental Protection for the system proposed to be expanded.
  - (4) Exhibit <u>D</u> A description of the types of customers anticipated to be served by the extension, i.e., single family homes, mobile homes, duplexes, golf course, clubhouse, commercial, etc.

(5) If the utility is requesting a deletion of territory, provide the number of current active connections within the territory to be deleted.

## N/A\_\_\_\_\_

(6) Exhibit <u>E</u> - Evidence the utility owns the land where the water facilities that will serve the proposed territory are, or will be, located. If the utility does not own the land, a copy of the agreement, such as a 99-year lease, which provides for the long term continuous use of the land. The Commission may consider a written easement or other cost-effective alternative.

#### B) **WASTEWATER**

- (1) Exhibit <u>N/A</u> A statement describing the capacity of the existing lines, the capacity of the existing treatment and disposal facilities, and the design capacity of the proposed extension.
- (2) Exhibit <u>N/A</u> The numbers and dates of any construction or operating permits issued by the Department of Environmental Protection for the system proposed to be expanded.
- (3) Exhibit <u>N/A</u> If the utility is planning to build a new wastewater treatment plant, or upgrade an existing plant to serve the proposed territory, provide a written description of the proposed method(s) of effluent disposal.
- (4) Exhibit <u>N/A</u> If (3) above does not include effluent disposal by means of reuse, provide a statement that describes with particularity the reasons for not using reuse.
- (5) Exhibit <u>N/A</u> A description of the types of customers anticipated to be served by the extension, i.e., single family homes, mobile homes, duplexes, golf course, clubhouse, commercial, etc.
- (6) If the utility is requesting a deletion of territory, provide the number of current active connections within the territory to be deleted.

N/A

(7) Exhibit <u>N/A</u> - Evidence the utility owns the land where the wastewater facilities that will serve the proposed territory are, or will be, located. If the utility does not own the land, a copy of the agreement, such as a 99-year lease, which provides for the long term continuous use of the land. The Commission may consider a written easement or other cost-effective alternative.

#### PART IV FINANCIAL AND TECHNICAL INFORMATION

- A) Exhibit <u>1</u> A statement as to the applicant's technical and financial ability to render reasonably sufficient, adequate and efficient service.
- B) Exhibit <u>2</u> A detailed statement regarding the proposed method of financing the construction, and the projected impact on the utility's capital structure.
- C) Provide the number of the most recent Commission order establishing or amending the applicant's rates and charges. 3
- D) Exhibit <u>4</u> A statement regarding the projected impact of the extension on the utility's monthly rates and service availability charges.

#### PART V TERRITORY DESCRIPTION AND MAPS

#### A) **TERRITORY DESCRIPTION**

Exhibit <u>1</u> - An accurate description of the territory proposed to be added or deleted, using township, range and section references as specified in Rule 25-30.030(2), F.A.C. If the water and wastewater territory is different, provide separate descriptions.

#### B) **TERRITORY MAPS**

Exhibit <u>1A & 1B</u> - One copy of an official county tax assessment map or other map showing township, range and section with a scale such as 1"=200' or 1"=400' on which the proposed territory to be added or deleted is plotted by use of metes and bounds or quarter sections and with a defined reference point of beginning. If the water and wastewater territory is different, provide separate maps.

#### C) SYSTEM MAPS

Exhibit <u>1C</u> - One copy of detailed map(s) showing proposed lines and facilities and the territory proposed to be served. Map(s) shall be of sufficient scale and detail to enable correlation with a description of the territory proposed to be served. Provide separate maps for water and wastewater systems.

#### PART VI NOTICE OF ACTUAL APPLICATION

- A) Exhibit <u>1</u> An affidavit that the notice of actual application was given in accordance with Section 367.045(1)(a), Florida Statutes, and Rule 25-30.030, Florida Administrative Code, by regular mail to the following:
  - the governing body of the municipality, county, or counties in which the system or the territory proposed to be served is located;
  - (2) the privately owned water and wastewater utilities that hold a certificate granted by the Public Service Commission and are located within the county in which the territory proposed to be served is located;
  - (3) if any portion of the proposed territory is within one mile of a county boundary, the utility shall notice the privately owned utilities located in the bordering counties that hold a certificate granted by the Commission;
  - (4) the regional planning council;
  - (5) the Office of Public Counsel;
  - (6) the Public Service Commission's Director of Records and Reporting;
  - (7) the appropriate regional office of the Department of Environmental Protection; and
  - (8) the appropriate water management district.

Copies of the Notice and a list of entities noticed shall accompany the affidavit. <u>THIS MAY BE A LATE-FILED</u> <u>EXHIBIT</u>

- B) Exhibit <u>2</u> An affidavit that the notice of actual application was given in accordance with Rule 25-30.030, Florida Administrative Code, by regular mail or personal delivery to each customer of the system. A copy of the notice shall accompany the affidavit. <u>THIS</u> MAY BE A LATE-FILED EXHIBIT.
- C) Exhibit <u>3</u> Immediately upon completion of publication, an affidavit that the notice of actual application was published once in a newspaper of general circulation in the territory in accordance with Rule 25-30.030, Florida Administrative Code. A copy of the proof of publication shall accompany the affidavit. THIS MAY BE A LATE-FILED EXHIBIT.

#### \* - LATE FILED EXHIBITS

#### PART VII FILING FEE

Indicate the filing fee enclosed with the application:

 $\underline{s}$  500.00 (for water) and/or  $\underline{s}$  N/A (for wastewater).

<u>Note</u>: Pursuant to Rule 25-30.020, Florida Administrative Code, the amount of the filing fee is as follows:

- For applications in which the area to be extended or deleted has the proposed capacity to serve up to 100 ERCs, the filing fee shall be \$100.
- (2) For applications in which the area to be extended or deleted has the proposed capacity to serve from 101 to 200 ERCs, the filing fee shall be \$200.
- (3) For applications in which the area to be extended or deleted has the proposed capacity to serve from 201 to 500 ERCs, the filing fee shall be \$500.
- (4) For applications in which the area to be extended or deleted has the proposed capacity to serve from 501 to 2,000 ERCs, the filing fee shall be \$1,000.
- (5) For applications in which the area to be extended or deleted has the proposed capacity to serve from 2,001 to 4,000 ERCs, the filing fee shall be \$1,750.
- (6) For applications in which the area to be extended or deleted has the proposed capacity to serve more than 4,000 ERCs, the filing fee shall be \$2,250.

- A) Exhibit <u>1</u> An affidavit that the utility has tariffs and annual reports on file with the Commission.
- B) Exhibit <u>1A & 1B</u> The original and two copies of proposed revisions to the utility's tariff(s) to incorporate the proposed change to the certificated territory. Please refer to Rules 25-9.009 and 25-9.010, Florida Administrative Code, regarding page numbering of tariff sheets before preparing the tariff revisions. (The rules and sample tariff sheets are attached.)

#### PART IX AFFIDAVIT

I JAMES HODGES JR. (applicant) do solemnly swear or affirm that the facts stated in the foregoing application and all exhibits attached thereto are true and correct and that said statements of fact thereto constitute a complete statement of the matter to which it relates.

	B	Applicant's Signature	
		JAMES HODGES JR.	
		Applicant's Name (Typed) SECRETARY/TREASURER	
		Applicant's Title *	
Subscribed	and sworn	to before me this $23^{th}$	of

9000.

JANE M. ROP COMMISSION # CC579513 EXPIRES AUG 25, 2000

Notary

\* If the applicant is a corporation, the affidavit must be made by the president or other officer authorized by the by-laws of the corporation to act for it. If the applicant is a partnership or association, a member of the organization authorized to make such affidavit shall execute same.

# PART II NEED FOR SERVICE

## A) <u>EXHIBIT 1</u>

## SUNSHINE UTILITIES IS ATTEMPTING TO CORRECT THE TERRITORY DESCRIPTION THAT HAD PREVIOUSLY BEEN FILED AND MEET THE POTENTIAL GROWTH DEMAND.

# ALSO, A SMALL SUBDIVISION, EVANS ACRES, IS BEING ADDED AS THE ENGINEER REQUESTED SUNSHINE TO PROVIDE SERVICE TO THE AREA.

C) EXHIBIT 2

THE WATER TO BE PROVIDED TO EVANS ACRES WILL BE CONSISTENT WITH THE WATER SECTION OF THE LOCAL COMPREHENSIVE PLAN.

## PART III SYSTEM INFORMATION

- A) WATER
  - 1) EXHIBIT A

POTABLE WATER WILL BE PROVIDED

2) <u>EXHIBIT B</u>

THE AVERAGE PER DAY USAGE IN 1999 WAS 39,675 GALLONS

THE WELL IS PERMITTED FOR 110,000 GALLONS PER DAY

3) <u>EXHIBIT C</u>

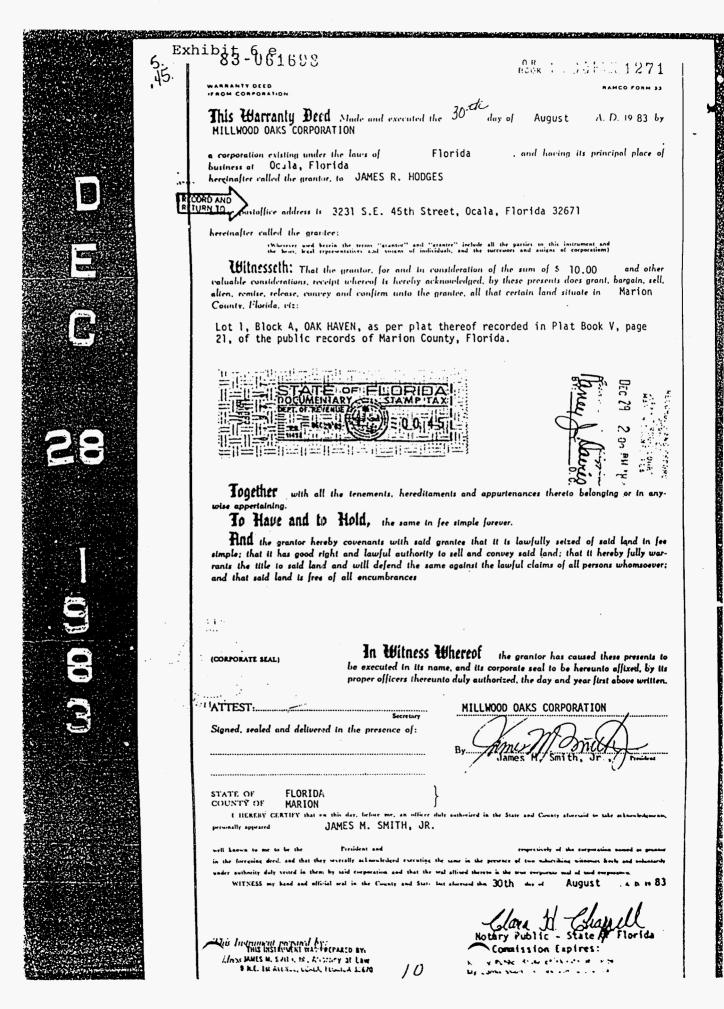
WC-42-2066 7/29/83

4) <u>EXHIBIT D</u>

SINGLE FAMILY HOMES

6) <u>EXHIBIT E</u>

SEE ATTACHED WARRANTY DEED



# PART IV FINANCIAL AND TECHNICAL INFORMATION

# A) <u>EXHIBIT 1</u>

SUNSHINE UTILITIES HAS ALWAYS MET THE REQUIREMENTS SET BY THE FLORIDA DEPARTMENT OF ENVIRONMENTAL PROTECTION AND THE FLORIDA PUBLIC SERVICE COMMISSION TO PROVIDE THE BEST SERVICE POSSIBLE.

ANNUAL REPORTS STATING THE FINANCIAL SITUATION OF SUNSHINE UTILITIES HAVE BEEN FILED WITH THE COMMISSION.

## B) <u>EXHIBIT 2</u>

THIS PROJECT WILL NOT BE FINANCED AND SHOULD HAVE NO IMPACT ON THE CAPITAL STRUCTURE.

## C) <u>EXHIBIT 3</u>

ORDER NUMBER PSC 94-0738-FOR-WU EFFECTIVE 7/22/94 IS THE MOST RECENT ORDER ISSUED TO ESTABLISH RATES. EFFECTIVE 9/13/97, WE HAD A PRICE INDEX RATE ADJUSTMENT, AUTHORITY NUMBER WS-97-0125.

## D) <u>EXHIBIT 4</u>

THE EXTENSION WILL HAVE NO SUBSTANTIAL IMPACT ON THE MONTHLY RATES AND SERVICE AVAILABILITY CHARGES.

## PART V TERRITORY DESCRIPTION AND MAPS

## A) EXHIBIT 1

### CORRECTING AND ADDING

## SECTION 25 TOWNSHIP 14 S RANGE 21 E SECTION 36 TOWNSHIP 14 S RANGE 21 E

The SE 1/4 of the SW 1/4 of Section 25 and the NE 1/4 of the NE 1/4 of the NW 1/4 of Section 36 and the E 1/3 of the SE 1/4 of the NW 1/4 of Section 36 and the E 1/3 of the SE 1/4 of the NW 1/4 of Section 36 and the W ½ of the NE 14 of Section 36 AND Commencing at the NE corner of the SE 1/4 of Section 36; thence S 89 degrees 10'00'' W along the N boundary of said SE 1/4 a distance of 2014.05'; thence S 00 degrees 38'35'' E 25.00' to a point of the Westerly ROW line of NW 20<sup>th</sup> Ave (Gardner Ave 50.00' wide) and the point of beginning; thence S 00 degrees 38'35'' E along said Westerly ROW line 152.96' to a point of the S boundary of Lot 1, Block A of "Home Acres"; said point also being on the N boundary of Lot 2, Block A of said "Home Acres"; thence S 89 degrees 09'01'' W along said S boundary of Lot 1 and along said N boundary of Lot 2 611.86' to a point on the W boundary of said "Home Acres": thence N 00 degrees 13'06'' W along said W boundary 153.14' to a point on the S ROW line of NW 42 ST (Blowers Lane 50.00' wide) thence N 89 degrees 10'00'' E along said S ROW line 610.73' to the Point of Beginning.

SUNSHINE INTENDS TO CORRECT PART OF ORDER NO 14978 ISSUED 9/20/85. THIS DESCRIPTION WAS INCORRECT AND THE TERRITORY TO BE DELETED IS AS FOLLOWS:

DELETING

### SECTION 36 TOWNSHIP 14S RANGE 21 E

The S 7 ½ chains of the S ½ of the NE 1/4 lying W of Alternate US 441 (Old Dixie Highway) Except

Commencing at the intersection of the Westerly ROW line of Alternate US 441 and the quarter section line running E and W, said Point being 1,112' W from the quarter section corner of the E boundary of said Section 36; thence run Northwesterly 390' along the Westerly ROW line of US 441 (Alternate): thence W 1-4': thence S 31 47' 00'' E a distance of 323'to the quarter section line: thence E along the quarter section line a distance of 123' to the POB.

# PART V TERRITORY DESCRIPTION AND MAPS

B) <u>TERRITORY MAPS</u>

EXHIBIT 1A AND 1B

SEE ATTACHED CORRESPONDING EXHIBIT MAPS

C) EXHIBIT 1C

١

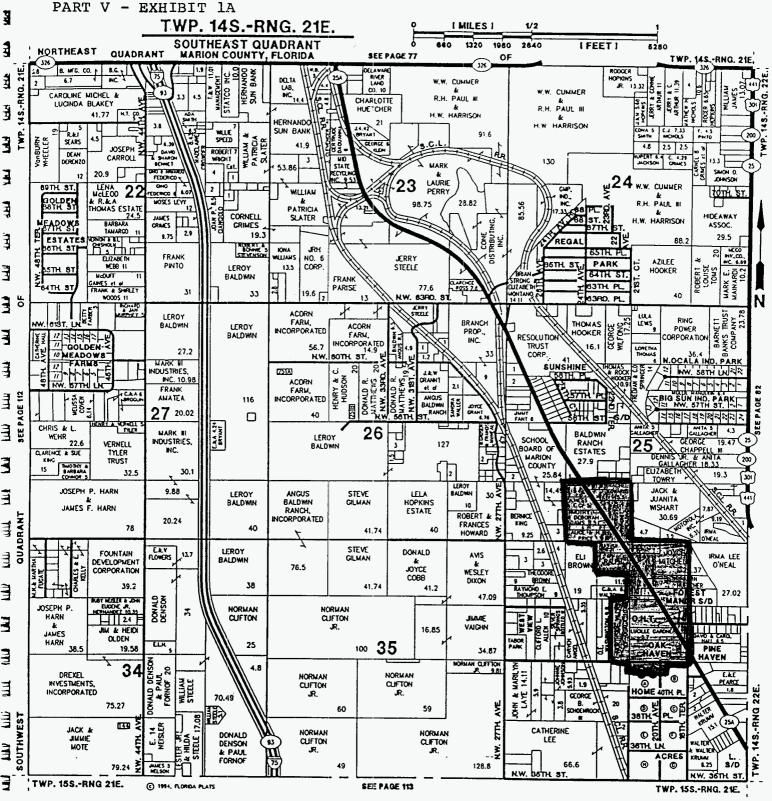
SEE ATTACHED CORRESPONDING EXHIBIT MAP

- PART VI NOTICE OF ACTUAL APPLICATION
  - A) EXHIBIT 1 1 THROUGH 8
  - B) EXHIBIT 2
  - C) EXHIBIT 3

# THE REQUIRED AFFIDAVITS WILL BE LATE FILED EXHIBITS

PART VII FILING FEE

CHECK 23815 - \$500.00 IS ATTACHED



UN NU UN NU NU

# PORTION TO BE VACATED for proposed "Evans Acres" STATE OF FLITTON J.

Fire unsurvised Corporation, which is duly organized unser the Lins of the State of Fibrics and the owners of the red estate subsected included in this play to tereby sutherize the same is an recorded in the public records of Marian County. Florids, and do hereby device to the public and to the purchasers of property therein all streets along and public fibrids shown an sold play, except only in such instances as it may plainly oppear from and by sold play. That such places are reserved, and does nerzy warrear that it is the owner of the sold property induced in and silvate in soid plat with full cultoring to authorize the record of the plat thereof, and

to execute this dedication In witness whereas said corporation has caused its name to be hereinto subscribed and its corporate seal offised by its undersigned officials hereinto duly authorized by its board of Directors

STATE of FLORIDA COUNTY of MARION 35

m

F

EXHIBIT

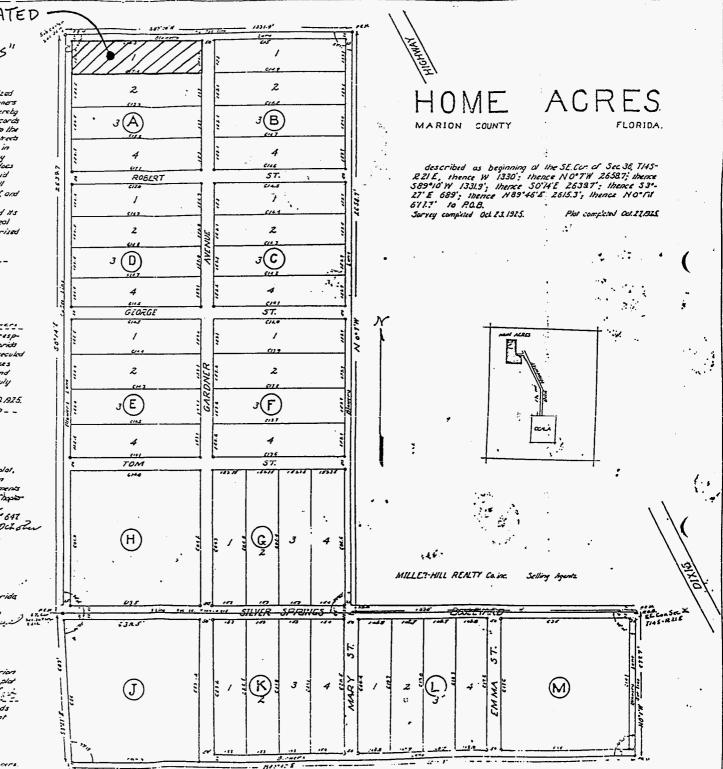
5

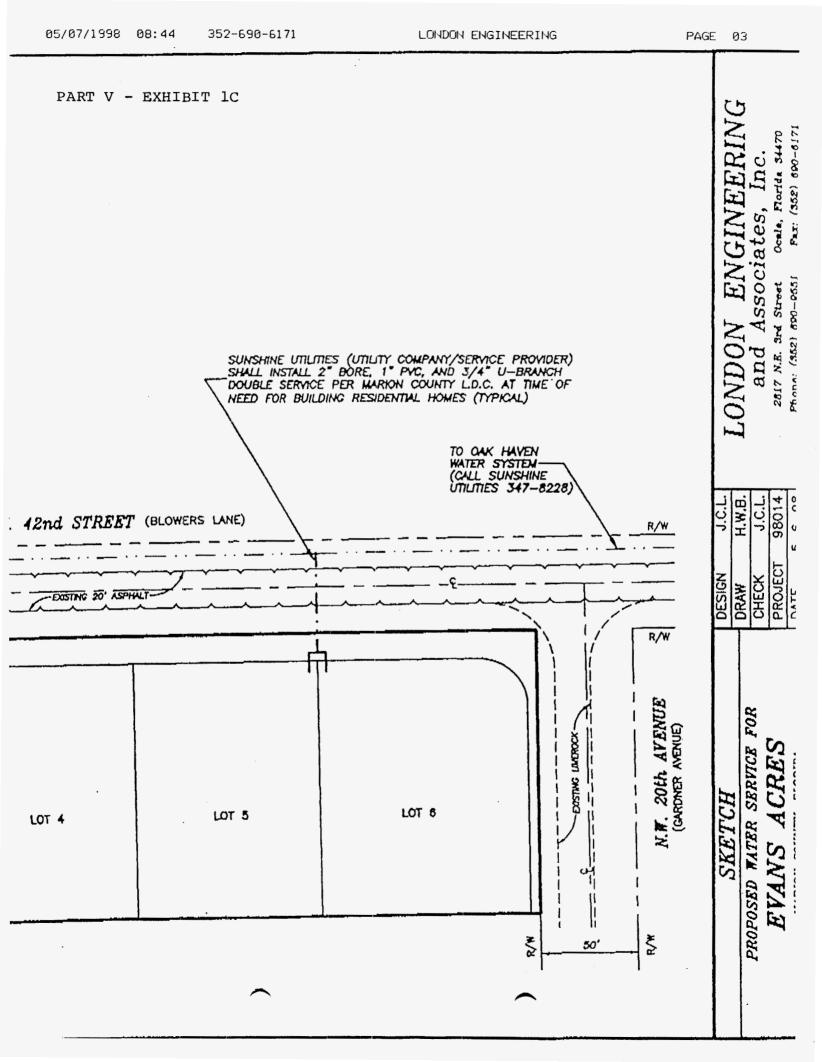
ART

Δ.

Sec. 19 17 1 214

ectively of the Blowers Lime and Phosphole Co. a Florida corporation and acknowledged before me that they executed the dedication here on shown for the uses and purposes therein stated on bahalf of said Bismors Lime and Phosphate Co. as its ad and deed, and have been duly outhorized so to do by the Board of Directors thereof. Waress my hand and seal this # day Deter AD 1925. My commission espyring 1125 1929 I, PAUL D. HOSMAN, the Engineer, maker of this plat, do hereby carling that it is a correct representation of the platted, and that permanent reference monuments have been placed therean as called for under Sec 7, Chapter 10275 Lows of Florida. Bul D. Horn Florida Stole Doense 641 Subscribed and smorn before me this difference of and smorn before me this difference of a character and a cha My commission espires June 1124 1929. This certifies that this plat was presented to the Evend of County Commissioners of Marian County, Norida and approved by them for record on the S. day of Attest - Cure Clean Currented I. T.D. Loncesser, Jr., Clark of the Circuit Court of Morion County, Florids, as meresy certify that this foregoing plat conforms to the provisions of chapter 10275 Lows of 1 Contarting to the provisions of competer judice devices of the second on the second of the second on the second of 1925, and necorded in the public records of sold curry on the day of the second 1925, in plot boot the day poperation of poperation of the second of the





# A EXHIBIT 1

I, \_\_\_\_\_\_, DO SOLEMNLY SWEAR THAT SUNSHINE UTILITIES OF CENTRAL FLORIDA INC. HAS ON FILE WITH THE FLORIDA PUBLIC SERVICE COMMISSION, TARIFF AND ANNUAL REPORTS.

SWORN TO AND SUBSCRIBED BEFORE ME THIS DAY OF \_\_\_\_\_, 2000, WHO IS PERSONALLY KNOWN TO ME.

NOTARY PUBLIC, STATE OF FLORIDA

NAY PU JANE M. ROP COMMISSION # CC579513 EXPIRES AUG 25, 2000

PART VIII

EXHIBIT 1A

## FIFTH REVISED SHEET NO 3.0 CANCELS FOURTH REVISED SHEET NO 3.0

WATER TARIFF

NAME OF COMPANY SUNSHINE UTILITIES OF CENTRAL FLORIDA INC.

**TERRITORY SERVED** 

**CERTIFICATE NUMBER - 363 W** 

COMMISSION ORDER (S) APPROVING TERRITORY SERVED -

ORDER NUMBER	DATE ISSUED	DOCKET NUMBER	FILING TYPE
11138	09/03/82	810386 (MC)	ORIGINAL CERTIFICATE
11680	03/07/83	820367 W	AMENDMENT
11680	03/07/83	820408 W	TRANSFER
11680	03/07/83	820409 W	TRANSFER
14206	03/21/85	840087 WU	AMENDMENT
14978	09/21/85	840089 WU	AMENDMENT
15296	10/25/85	850280 WU	AMENDMENT
17161	02/06/87	861526 WU	AMENDMENT
17733	06/22/97	870181 WU	TRANSFER
18081	09/01/87	860724 WU	AMENDMENT
20707	02/06/89	880907 WU	TRANSFER
22239	11/29/89	891177 WU	NAME CHANGE
PSC-98-0385-FOF-WU		971297 WU	AMENDMENT
PSC-99-2390-FOF-WU		980543 WU	AMENDMENT
0	0	991681 WU	AMENDMENT

JAMES H HODGES ISSUING OFFICER

> PRESIDENT TITLE

#### B) EXHIBIT 1B

#### SECOND REVISED SHEET NO. 3.5 CANCELS FIRST REVISED SHEET NO. 3.5

### NAME OF COMPANY - <u>SUNSHINE UTILITIES OF CENTRAL FLORIDA INC</u> WATER TARIFF

(CONTINUED FROM SHEET NO. 3.4)

SECTION 32 OCKLAWAHA

The SW 1/4 of the SE 1/4 and the SE 1/4 of the SW 1/4 of said Section 32.

SECTION 32 TOWNSHIP 16 S RANGE 23 E BELLEVIEW OAKS I & II

The E ½ of the SE 1/4 of the NW 1/4 and the W ½ of the SW 1/4 of the NE 1/4 and the S ½ of the NW 1/4 of the NW 1/4 of said Section 32.

And

The W ½ of the of the NE of the NE 1/4 lying S of US 441 Alternate, except the W 210 feet and the W ½ fo the SW 1/4 of the NE 1/4 and the E ½ of the SE 1/4 of the NW 1/4 except that part of County Road 25A.

### SECTION 25 TOWNSHIP 14 S RANGE 21 E SECTION 36 TOWNSHIP 14 S RANGE 21 E OAKHAVEN

The SE 1/4 of the SW 1/4 of Section 25 and the NE 1/4 of the NE 1/4 of the NW 1/4 of Section 36 and the E 1/3 of the SE 1/4 of the NW 1/4 of Section 36 and the W ½ of the NE 14 of Section 36 AND Commencing at the NE corner of the SE 1/4 of Section 36; thence S 89 degrees 10'00" W along the N boundary of said SE 1/4 a distance of 2014.05'; thence S 00 degrees 38'35" E 25.00' to a point of the Westerly ROW line of NW 20<sup>th</sup> Ave (Gardner Ave 50.00' wide) and the point of beginning; thence S 00 degrees 38'35" E along said Westerly ROW line 152.96' to a point of the S boundary of Lot 1, Block A of "Home Acres"; said point also being on the N boundary of Lot 2, Block A of said "Home Acres"; thence S 89 degrees 09'01" W along said S boundary of Lot 1 and along said N boundary of Lot 2 611.86' to a point on the W boundary of said "Home Acres": thence N 00 degrees 13'06" W along said W boundary 153.14' to a point on the S ROW line of NW 42 ST (Blowers Lane 50.00' wide) thence N 89 degrees 10'00" E along said S ROW line 610.73' to the Point of Beginning.

> JAMES H HODGES ISSUING OFFICER

PRESIDENT OFFICER

(Continued to Sheet No. 3.6)

PART VIII

EXHIBIT 1A

## FIFTH REVISED SHEET NO 3.0 CANCELS FOURTH REVISED SHEET NO 3.0

WATER TARIFF

NAME OF COMPANY SUNSHINE UTILITIES OF CENTRAL FLORIDA INC.

**TERRITORY SERVED** 

\_\_\_\_

CERTIFICATE NUMBER - 363 W

COMMISSION ORDER (S) APPROVING TERRITORY SERVED -

ORDER NUMBER	DATE ISSUED	DOCKET NUMBER	FILING TYPE
11138	09/03/82	810386 (MC)	ORIGINAL CERTIFICATE
11680	03/07/83	820367 W	AMENDMENT
11680	03/07/83	820408 W	TRANSFER
11680	03/07/83	820409 W	TRANSFER
14206	03/21/85	840087 WU	AMENDMENT
14978	09/21/85	840089 WU	AMENDMENT
15296	10/25/85	850280 WU	AMENDMENT
17161	02/06/87	861526 WU	AMENDMENT
17733	06/22/97	870181 WU	TRANSFER
18081	09/01/87	860724 WU	AMENDMENT
20707	02/06/89	880907 WU	TRANSFER
22239	11/29/89	891177 WU	NAME CHANGE
PSC-98-0385-FOF-WU	03/11/98	971297 WU	AMENDMENT
PSC-99-2390-FOF-WU	12/07/99	980543 WU	AMENDMENT
0	0	991681 WU	AMENDMENT

-----

JAMES H HODGES

PRESIDENT TITLE

### B) EXHIBIT 1B

#### SECOND REVISED SHEET NO. 3.5 CANCELS FIRST REVISED SHEET NO. 3.5

### NAME OF COMPANY - <u>SUNSHINE UTILITIES OF CENTRAL FLORIDA INC</u> WATER TARIFF

(CONTINUED FROM SHEET NO. 3.4)

SECTION 32 OCKLAWAHA

The SW 1/4 of the SE 1/4 and the SE 1/4 of the SW 1/4 of said Section 32.

### SECTION 32 TOWNSHIP 16 S RANGE 23 E BELLEVIEW OAKS I & II

The E  $\frac{1}{2}$  of the SE 1/4 of the NW 1/4 and the W  $\frac{1}{2}$  of the SW 1/4 of the NE 1/4 and the S  $\frac{3}{2}$  of the NW 1/4 of the NW 1/4 of said Section 32.

And

The W ½ of the of the NE of the NE 1/4 lying S of US 441 Alternate, except the W 210 feet and the W ½ fo the SW 1/4 of the NE 1/4 and the E ½ of the SE 1/4 of the NW 1/4 except that part of County Road 25A.

### SECTION 25 TOWNSHIP 14 S RANGE 21 E SECTION 36 TOWNSHIP 14 S RANGE 21 E OAKHAVEN

The SE 1/4 of the SW 1/4 of Section 25 and the NE 1/4 of the NE 1/4 of the NW 1/4 of Section 36 and the E 1/3 of the SE 1/4 of the NW 1/4 of Section 36 and the W ½ of the NE 14 of Section 36 AND Commencing at the NE corner of the SE 1/4 of Section 36; thence S 89 degrees 10'00" W along the N boundary of said SE 1/4 a distance of 2014.05'; thence S 00 degrees 38'35" E 25.00' to a point of the Westerly ROW line of NW 20<sup>th</sup> Ave (Gardner Ave 50.00' wide) and the point of beginning; thence S 00 degrees 38'35" E along said Westerly ROW line 152.96' to a point of the S boundary of Lot 1, Block A of "Home Acres"; said point also being on the N boundary of Lot 2, Block A of said "Home Acres"; thence S 89 degrees 09'01" W along said S boundary of Lot 1 and along said N boundary of Lot 2 611.86' to a point on the W boundary of said "Home Acres": thence N 00 degrees 13'06" W along said W boundary 153.14' to a point on the S ROW line of NW 42 ST (Blowers Lane 50.00' wide) thence N 89 degrees 10'00" E along said S ROW line 610.73' to the Point of Beginning.

#### JAMES H HODGES ISSUING OFFICER

PRESIDENT OFFICER

(Continued to Sheet No. 3.6)

PART VIII

EXHIBIT 1A

## FIFTH REVISED SHEET NO 3.0 CANCELS FOURTH REVISED SHEET NO 3.0

WATER TARIFF

NAME OF COMPANY SUNSHINE UTILITIES OF CENTRAL FLORIDA INC.

**TERRITORY SERVED** 

**CERTIFICATE NUMBER - 363 W** 

COMMISSION ORDER (S) APPROVING TERRITORY SERVED -

ORDER NUMBER	DATE ISSUED	DOCKET NUMBER	FILING TYPE
11138	09/03/82	810386 (MC)	ORIGINAL CERTIFICATE
11680	03/07/83	820367 W	AMENDMENT
11680	03/07/83	820408 W	TRANSFER
11680	03/07/83	820409 W	TRANSFER
14206	03/21/85	840087 WU	AMENDMENT
14978	09/21/85	840089 WU	AMENDMENT
15296	10/25/85	850280 WU	AMENDMENT
17161	02/06/87	861526 WU	AMENDMENT
17733	06/22/97	870181 WU	TRANSFER
18081	09/01/87	860724 WU	AMENDMENT
20707	02/06/89	880907 WU	TRANSFER
22239	11/29/89	891177 WU	NAME CHANGE
PSC-98-0385-FOF-WU	03/11/98	971297 WU	AMENDMENT
PSC-99-2390-FOF-WU	12/07/99	980543 WU	AMENDMENT
0	0	991681 WU	AMENDMENT

JAMES H HODGES ISSUING OFFICER

> PRESIDENT TITLE

#### B) EXHIBIT 1B

#### SECOND REVISED SHEET NO. 3.5 CANCELS FIRST REVISED SHEET NO. 3.5

### NAME OF COMPANY - <u>SUNSHINE UTILITIES OF CENTRAL FLORIDA INC</u> WATER TARIFF

(CONTINUED FROM SHEET NO. 3.4)

SECTION 32 OCKLAWAHA

The SW 1/4 of the SE 1/4 and the SE 1/4 of the SW 1/4 of said Section 32.

#### SECTION 32 TOWNSHIP 16 S RANGE 23 E BELLEVIEW OAKS I & II

The E ½ of the SE 1/4 of the NW 1/4 and the W ½ of the SW 1/4 of the NE 1/4 and the S ½ of the NW 1/4 of the NW 1/4 of said Section 32.

And

The W ½ of the of the NE of the NE 1/4 lying S of US 441 Alternate, except the W 210 feet and the W ½ fo the SW 1/4 of the NE 1/4 and the E ½ of the SE 1/4 of the NW 1/4 except that part of County Road 25A.

### SECTION 25 TOWNSHIP 14 S RANGE 21 E SECTION 36 TOWNSHIP 14 S RANGE 21 E OAKHAVEN

The SE 1/4 of the SW 1/4 of Section 25 and the NE 1/4 of the NE 1/4 of the NW 1/4 of Section 36 and the E 1/3 of the SE 1/4 of the NW 1/4 of Section 36 and the W ½ of the NE 14 of Section 36 AND Commencing at the NE corner of the SE 1/4 of Section 36; thence S 89 degrees 10'00" W along the N boundary of said SE 1/4 a distance of 2014.05'; thence S 00 degrees 38'35" E 25.00' to a point of the Westerly ROW line of NW 20<sup>th</sup> Ave (Gardner Ave 50.00' wide) and the point of beginning; thence S 00 degrees 38'35" E along said Westerly ROW line 152.96' to a point of the S boundary of Lot 1, Block A of "Home Acres"; said point also being on the N boundary of Lot 2, Block A of said "Home Acres"; thence S 89 degrees 09'01" W along said S boundary of Lot 1 and along said N boundary of Lot 2 611.86' to a point on the W boundary of said "Home Acres": thence N 00 degrees 13'06" W along said W boundary 153.14' to a point on the S ROW line of NW 42 ST (Blowers Lane 50.00' wide) thence N 89 degrees 10'00" E along said S ROW line 610.73' to the Point of Beginning.

#### JAMES H HODGES ISSUING OFFICER

~

PRESIDENT OFFICER

(Continued to Sheet No. 3.6)