Rose, Sundstrom & Bentley, LLP

2548 Blairstone Pines Drive TALLAHASSEE, FLORIDA 32301

(850) 877-6555

CHRIS H. BENTLEY, P.A. F. MARSHALL DETERDING MARTIN S. FRIEDMAN, P.A. JOHN R. JUNKINS, P.A. STEVEN T. MINDLIN, P.A. JOSEPH P. PATTON DAREN L. SHIPPY, LL.M. TAX WILLIAM E. SUNDSTROM, P.A. DIANE D. TREMOR, P.A. JOHN L. WHARTON

December 27, 2000

MORE 27 PM ?

TELECOPIER (850) 656-4029

VIA HAND DELIVERY

ROBERT M. C. ROSE OF COUNSEL

Blanca S. Bayo, Director Division of Records and Reporting Florida Public Service Commission 2540 Shumard Oak Boulevard Tallahassee, FL 32399-0850

Re:

Parkland Utilities, Inc.

001825-WS

ORIGINAL

Application for Amendment of Service Territory in Broward and Palm Beach Counties Our File No. 21206.07

Dear Ms. Bayo:

Attached in accordance with the requirements of Commission Rule 25-30.036 and Section 367.045, Florida Statutes, is a completed form application for amendment of service territory of Parkland Utilities, Inc.

This Application for Extension of Service Territory is being undertaken with the agreement with all the property owners affected therein, all of whom have been formally noticed of this application on this same date. All of the areas proposed for inclusion in the Utility's service territory are immediately adjacent to the existing territory (see Exhibit "D" to the application), and service is available through existing facilities located in or immediately adjacent to the proposed new areas (see Exhibit "E" to the application).

As discussed with Richard Redemann of the PSC staff, the Utility enlisted the services of a surveyor in order to provide with a description of the territory as amended, rather than simply a legal description of the new properties by metes and bounds or referenced quarter sections. As such, the notice provided includes the entire legal description of the existing and new areas combined for simplicity's sake. We have utilized that description in our noticing, and have modified our standard notice accordingly. Mr. Redemann agreed with this proposal for noticing.

There are areas within this proposed territory that are in need of water to individual residents as quickly as possible and, as such, we are requesting that the Commission move expeditiously to approve this certificate extension.

I have enclosed filing fees of \$200 each for the water and sewer systems for a total of \$400, which represents the filing fee required pursuant to Commission Rule 25-30.020, Florida Administrative Code.

Blanca S. Bayo, Director December 27, 2000 Page 2

Should you or any members of the staff have any questions in this regard, please let me know.

Sincerely,

ROSE, SUNDSTROM & BENTLEY, LLP

F. Marshall Deterding For The Firm

FMD\tmg Enclosure

cc:

Richard Redemann, P.E.

Mr. Ron Nunes

APPLICATION FOR AMENDMENT OF CERTIFICATE (EXTENSION OR DELETION)

(Pursuant to Section 367.045, Florida Statutes)

To: Director, Division of Records and Reporting
Florida Public Service Commission
Tallahassee, Florida 32399-0850

The undersigned hereby makes application for amendment of Water Certificate No. <u>242-W</u> and/or Wastewater Certificate No. <u>185-S</u> to <u>add</u> (add or delete) territory located in Broward County, Florida, and submits the following information:

PART I	APPLICANT IN	FORMATION				
	A) The full name (as it appears on the certificate), address and telephone number of the applicant: Parkland Utilities, Inc.					
						Name of utility
	(954) 753-7902		(954) 344-9966			
		Phone No.		Fax No.		
	8001 Parkside Drive					
	Office street address					
	Parkland	FL	33067			
	City	State	Zip Code			
	N.A.					
	Mailing address if different from street address					
	N.A					
	Internet address if applicable					
	B) The name, address and telephone number of the person to contact concerning this application:					
	Ron Nunes		(954) 753-7902			
	Name		Phone No.			
	8001 Parkside I)rive				
	Street address	,				
	Parkland	FL	33067			
	City	State	Zin Code			

PART II NEED FOR SERVICE

- A) Exhibit A If the applicant is requesting an extension of territory, a statement regarding the need for service in the proposed territory, such as anticipated development in the proposed service area.
- B) Exhibit <u>NA</u> If the applicant is requesting a deletion of territory, a statement specifying the reasons for the proposed deletion, demonstrating that it is in the public interest and explaining the effect of the proposed deletion on the ability of any customer, or potential customer, to receive water and/or wastewater service, including alternative source(s) of service.
- C) Exhibit A-A statement that to the best of the applicant's knowledge, the provision of service will be consistent with the water and wastewater sections of the local comprehensive plan at the time the application is filed, as approved by the Department of Community Affairs, or, if not, a statement demonstrating why granting the amendment would be in the public interest.

PART III SYSTEM INFORMATION

A) WATER

- (1) Exhibit A A statement describing the proposed type(s) of water service to be provided by the extension (i.e., potable, non-potable or both).
- (2) Exhibit A A statement describing the capacity of the existing lines, the capacity of the existing treatment facilities, and the design capacity of the proposed extension.
- (3) Exhibit NA The numbers and dates of any construction or operating permits issued by the Department of Environmental Protection for the system proposed to be expanded.
- (4) Exhibit A A description of the types of customers anticipated to be served by the extension, i.e., single family homes, mobile homes, duplexes, golf course, clubhouse, commercial, etc.
- (5) If the utility is requesting a deletion of territory, provide the number of current active connections within the territory to be deleted. NA

(6) Exhibit B - Evidence the utility owns the land where the water facilities that will serve the proposed territory are, or will be, located. If the utility does not own the land, a copy of the agreement, such as a 99-year lease, which provides for the long term continuous use of the land. The Commission may consider a written easement or other cost-effective alternative.

B) <u>WASTEWATER</u>

- (1) Exhibit A A statement describing the capacity of the existing lines, the capacity of the existing treatment and disposal facilities, and the design capacity of the proposed extension.
- (2) Exhibit NA The numbers and dates of any construction or operating permits issued by the Department of Environmental Protection for the system proposed to be expanded.
- (3) Exhibit NA If the utility is planning to build a new wastewater treatment plant, or upgrade an existing plant to serve the proposed territory, provide a written description of the proposed method(s) of effluent disposal.
- (4) Exhibit NA If (3) above does not include effluent disposal by means of reuse, provide a statement that describes with particularity the reasons for not using reuse.
- (5) Exhibit A A description of the types of customers anticipated to be served by the extension, i.e., single family homes, mobile homes, duplexes, golf course, clubhouse, commercial, etc.
- (6) If the utility is requesting a deletion of territory, provide the number of current active connections within the territory to be deleted. NA
- (7) Exhibit B Evidence the utility owns the land where the wastewater facilities that will serve the proposed territory are, or will be, located. If the utility does not own the land, a copy of the agreement, such as a 99-year lease, which provides for the long term continuous use of the land. The Commission may consider a written easement or other cost-effective alternative.

PART IV FINANCIAL AND TECHNICAL INFORMATION

- A) Exhibit A A statement as to the applicant's technical and financial ability to render reasonably sufficient, adequate and efficient service.
- B) Exhibit A A detailed statement regarding the proposed method of financing the construction, and the projected impact on the utility's capital structure.
- C) Provide the number of the most recent Commission order establishing or amending the applicant's rates and charges. <u>PSC-96-0177-FOF-WS</u>
- D) Exhibit A A statement regarding the projected impact of the extension on the utility's monthly rates and service availability charges.

PART V TERRITORY DESCRIPTION AND MAPS

A) TERRITORY DESCRIPTION

Exhibit <u>C</u> - An accurate description of the territory proposed to be added or deleted, using township, range and section references as specified in Rule 25-30.030(2), F.A.C. If the water and wastewater territory is different, provide separate descriptions.

B) <u>TERRITORY MAPS</u>

Exhibit <u>D</u> - One copy of an official county tax assessment map or other map showing township, range and section with a scale such as 1"=200' or 1"=400' on which the proposed territory to be added or deleted is plotted by use of metes and bounds or quarter sections and with a defined reference point of beginning. If the water and wastewater territory is different, provide separate maps.

C) SYSTEM MAPS

Exhibit ____E__ - One copy of detailed map(s) showing proposed lines and facilities and the territory proposed to be served. Map(s) shall be of sufficient scale and detail to enable correlation with a description of the territory proposed to be served. Provide separate maps for water and wastewater systems.

"No improvements planned or needed at this time, other than service connections by developers and owners to existing systems.

PART VI NOTICE OF ACTUAL APPLICATION

- A) Exhibit <u>F</u> An affidavit that the notice of actual application was given in accordance with Section 367.045(1)(a), Florida Statutes, and Rule 25-30.030, Florida Administrative Code, by regular mail to the following:
 - (1) the governing body of the municipality, county, or counties in which the system or the territory proposed to be served is located;
 - (2) the privately owned water and wastewater utilities that hold a certificate granted by the Public Service Commission and are located within the county in which the territory proposed to be served is located;
 - (3) if any portion of the proposed territory is within one mile of a county boundary, the utility shall notice the privately owned utilities located in the bordering counties that hold a certificate granted by the Commission;
 - (4) the regional planning council;
 - (5) the Office of Public Counsel;
 - (6) the Public Service Commission's Director of Records and Reporting;
 - (7) the appropriate regional office of the Department of Environmental Protection; and
 - (8) the appropriate water management district.

Copies of the Notice and a list of entities noticed shall accompany the affidavit. THIS MAY BE A LATE-FILED EXHIBIT

- B) Exhibit __G _ An affidavit that the notice of actual application was given in accordance with Rule 25-30.030, Florida Administrative Code, by regular mail or personal delivery to each customer of the system. A copy of the notice shall accompany the affidavit. THIS MAY BE A LATE-FILED EXHIBIT.
- C) Exhibit H Immediately upon completion of publication, an affidavit that the notice of actual application was published once in a newspaper of general circulation in the territory in accordance with Rule 25-30.030, Florida Administrative Code. A copy of the proof of publication shall accompany the affidavit. THIS MAY BE A LATE-FILED EXHIBIT.

PART VII FILING FEE

Indicate the filing fee enclosed with the application:

\$ 200.00 (for water) and/or \$ 200.00 (for wastewater).

Note: Pursuant to Rule 25-30.020, Florida Administrative Code, the amount of the filing fee is as follows:

- (1) For applications in which the area to be extended or deleted has the proposed capacity to serve up to 100 ERCs, the filing fee shall be \$100.
- (2) For applications in which the area to be extended or deleted has the proposed capacity to serve from 101 to 200 ERCs, the filing fee shall be \$200.
- (3) For applications in which the area to be extended or deleted has the proposed capacity to serve from 201 to 500 ERCs, the filing fee shall be \$500.
- (4) For applications in which the area to be extended or deleted has the proposed capacity to serve from 501 to 2,000 ERCs, the filing fee shall be \$1,000.
- (5) For applications in which the area to be extended or deleted has the proposed capacity to serve from 2,001 to 4,000 ERCs, the filing fee shall be \$1,750.
- (6) For applications in which the area to be extended or deleted has the proposed capacity to serve more than 4,000 ERCs, the filing fee shall be \$2,250.

PART VIII TARIFF AND ANNUAL REPORTS

- A) Exhibit <u>I</u> An affidavit that the utility has tariffs and annual reports on file with the Commission.
- B) Exhibit <u>J</u> The original and two copies of proposed revisions to the utility's tariff(s) to incorporate the proposed change to the certificated territory. Please refer to Rules 25-9.009 and 25-9.010, Florida Administrative Code, regarding page numbering of tariff sheets before preparing the tariff revisions. (The rules and sample tariff sheets are attached.)

PART IX AFFIDAVIT

Ţ	Ronald M Nunes		(applicant) do solemnly swear or affirm that t	he facts		
stated	in the forgoing applie	cation and all exhi	bits attached thereto are true and correct and t	hat said		
statem	ients of fact thereto c	onstitutes a compl	ete statement of the matter to which it relates.			
			18 Mills			
		BY:				
			Applicant's Signature			
			Ronald M. Nunes			
	•		Applicant's Name (Typed)			
	,		Executive Vice President			
	•		Applicant's Title *	••		
		•				
. .		·		•		
Subsc	ribed and sworn to be	efore me this	15 day in the month of December			
in tha	1/40m of 2000 has	Donald M. N.	and the form and the leaves to man	V 05		
	year of <u>2000</u> by _ seed identification	Prousia IAT IAA	nes who is personally known to me	_A01		
produ	red identification	The of Marke	nation The deep of			
Type of Identification Produced						
	:		the black			
г	OFFICIAL HOTARY	West]	Non-1911 Signatura			
	AND CALL	LNA	Notary Fablic's Signature	·		
8	COMMISSION		EUEDNI UENEDING			
	OF ILO APR. 17.20	OH .	SHERYL HEMERLING	Nama		
Ŀ			Print, Type or Stamp Commissioned	Name		
			of Notary Public			

* If applicant is a corporation, the affidavit must be made by the president or other officer authorized by the by-laws of the corporation to act for it. If applicant is a partnership or association, a member of the organization authorized to make such affidavit shall execute same.

EXHIBIT A

Statements for the Application for Amendment of Certificate Parkland Utilities, Inc., December 2000

Part II Need for service

A) The request to extend the service area of Parkland Utilities, Inc. is based upon the request of several owners or managers of immediately adjacent properties to provide them with potable water and sanitary sewer service. All areas have an immediate need for water service either because of the development of new homes or because existing wells are inadequate for their existing water needs and there is no other utility in the area willing and capable of providing water and sewer service at a reasonable cost.

B) NA

C) To the best of our knowledge, the provision of service by Parkland will be consistent with the water and wastewater sections of the local comprehensive plan at the time the application is filed, as approved by the Department of Community Affairs.

Part III System Information

A) WATER

- (1) All areas are currently zoned agricultural and will receive potable water service to the residences and ancillary buildings located within the properties. Water to these undeveloped properties will be through a temporary service connection until developed. There are currently no plans for these properties to be developed.
- (2) Existing water distribution lines are currently sized to provide sufficient capacity to the planed expansion. Undeveloped property is adjacent to the treatment plant property and new transmission lines will be added based on any future developments actual needs. The water treatment plant has a design capacity of .576 MGD and has an emergency interconnect with Palm Beach County Utilities. The near term impact of the service area expansion should be no more than 125 ERC's, which does not require the expansion of the water treatment facilities.
- (3) There are no construction or operating permits required for the planned expansion.
- (4) There are 100 single family homes planned for a new development, several existing single family and mobile homes are currently located on the agricultural properties and two small commercial sites that have an immediate need for potable water only.
- (5) N.A.

B) WASTEWATER

(1) Existing lines have sufficient capacity to accommodate the additional wastewater flow from the 100 ERC's that are part of the property that is planned for development. No improvements or upgrades to our existing system are expected. When and if the agricultural area is developed, the developer will be required to extent lines to connect to existing force mains of the county for treatment. Parkland Utilities, Inc. transmits all its wastewater to Broward County for treatment and disposal. We currently have reserved an average of .310 MGD of capacity in their system and are currently flowing an average of .210 MGD. There is sufficient reserved capacity to cover the flow from the 100 ERC's that

- are part of the prope_that is planned for development. If the gricultural area is developed additional capacity will be reserved with Broward County.
- (2) No DEP permits are currently required to service the immediate needs of the extension area.
- (3) Broward County treats and disposes of all wastewater.
- (4) N.A.
- (5) There are 100 single family homes planned for a development that will connect to wastewater. It is anticipated that id the Agricultural land is developed it will be a mix if single family and commercial.

Part IV <u>System Information</u>

- A) Parkland Utilities, Inc. has been serving its existing service area since 1980. All annual reports are ion file with the Public Service Commission.
- B) Any extension of lines to serve the new customers property will be paid for by the property owner in cash or constructed and dedicated by a developer pursuant to a developer agreement. Since the utility will incur little or no material costs related to those line extensions, there is no expected impact of this expansion to the Utilities' capital structures.
- C) The last commission order establishing or amending the rates of the Utility was the 1996 Indexing under Order No. PSC-96-0177-FOF-WS.
- D) Considering the minor amount of added customers and required expenditures by the utility, there is no projected impact of the extension on the utilities' monthly rates or service availability charges. When and if the agricultural area is developed, the service availability charge may need to be addressed. Until we know how much and when the capacity will be needed, we cannot determine what the impact on service availability will be. When these properties are developed, we will then be able to determine the incremental cost of increasing water treatment capacity or bulk purchasing water and the cost of reserving wastewater treatment capacity with Broward County.

Parkland Utilities, Inc. Application for Amendment of Certificates

Evidence of Ownership of Land Where Water and Wastewater Facilities are Located

Exhibit "B"

The Utility currently operates a water treatment facility, but does not operate a sewage treatment facility. As such, attached hereto is a special Warranty Deed and sketch which is part of that recorded Deed, showing ownership of the tract of land on which the water facilities are located. The sewer facilities utilized by Parkland Utilities, Inc. are those of Broward County, from whom the Utility purchases bulk wastewater service.

parkland\2001extension\exhibitb

Exhibit "B"

This instrument was prepared by: BRO ADJELLA GUSTAFSON, STEPHENS, FERRIS, FORMAN & HALL, P.A. 540 Northeast Fourth Street Fort Lauderdale, Florida 33301

SPECIAL WARRANTY DEED

THIS INDENTURE, made December 10, 1986, BETWEEN

whose post office NARCO REALTY, INC., a Pennsylvania corporation, address is 7501 S. CypressHead Drive, Parkland, Florida 33067.

of the County of Broward, State of Florida, Grantor, and

PARKLAND UTILITIES, INC., a florida corporation,

whose post office address is 7501 S. CyprasaHead Drive. Parkland. County of Broward, State of Florida, Grantee,

WITNESSETH, That said Grantor, for and in consideration of the sum of (\$10.00) TEN DOLLARS, lawful money of the United States of Americs and other good and valuable considerations, to said Grantor in hand paid by said Grantee, the receipt of which is hereby acknowledged, has granted, bargained, sold, sliened, remised, released, conveyed and confirmed and by these presents does grant, bargain, sell, alien, remise, release, convey and confirm unto the said Grantee, and Grantee's successors and assigns forever, the following piece, parcel or tract of land, situate, lying and being in the County of Broward, State of Florida, and more particularly described as follows:

That portion of Tract G of the Plat of Parkland Lakes P.U.D. according to the Plat thereof as recorded in Plat Book 107 at Page 44 of the Public Records of Broward County, Florids, more particularly described on "Exhibit A" attached hereto and made a part hereof.

That certain mortgage in favor of Allomon Corporation recorded under Official Records Book 5365, Page 798 dated July 17, 1979, which mortgage Grantee does not assume and agree to pay and which mortgage Grantor agrees to pay in full.

TOGETHER with all and mingular the tenements, hereditaments and appurtanances thereunto belonging or in anywise appertaining, and the reversion and reversions, remainder and remainders, rents, issues and profits thereof, and also all the estate, right, title, interest, dower and right of dower, separate estate, property, possession, claim and demand whatsoever, in law as well as in equity, of the said Grantor, of, in and to the same, and every part and parcel thereof, with the appurtenances.

TO HAVE AND TO HOLD the above granted, bargained and described premises with the appurtenances unto the said Grantee, its heirs and assigns, to own proper use, benefit and behoof forever.

And the said Grantor, for it and for its heirs, warrants the above described and hereby granted and released premises, and every part and parcel thereof, with the appurtenances, unto the said Grantes, its successors and , anglass against the said Grantor, his heirs and assigns, and against all and every person or persons whomsoever, lawfully claiming or to claim same, by, through and under the Grantor herein, shall and will warrant and by these presents forever defend.

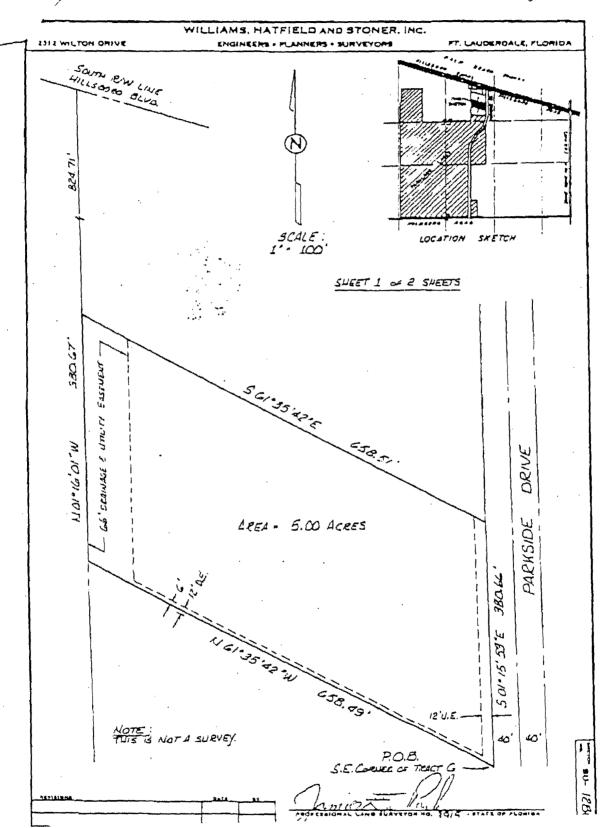
IN WITHESS WHEREOF, The said Grantor has hereunto set its hand and seal the day and year first above written.

Signed, sealed and delivered in the presence of us:

NARCO REALTY, INC.

BY: FALL HELL OF RONALD H. NUNES ON Dehalt of

Narco Realty, Inc.



Parkland Utilities, Inc. Application for Amendment of Certificates

Legal Description

Exhibit "C"

The description attached hereto is a description of the combined existing and proposed territories, and corresponds to the first map of Exhibit "D." Noticing has been done to include the entire description for ease of noticing, consolidation of tariffs, and to save on the cost of separate surveys.

parkland\2001extension\exhibitc

SKETCH AND DESCRIPTION

DESCRIPTION:

THE NORTH HALF OF SECTION 2, TOWNSHIP 48 SOUTH, RANGE 41 EAST, LESS AND EXCEPT THEREFROM: THE EAST THREE QUARTERS OF THE EAST HALF OF THE EAST HALF; AND THAT PORTION OF THE WEST HALF OF THE WEST HALF OF THE EAST HALF OF THE EAST HALF OF THE SOUTH LINE OF THE NORTH 2,123.00 FEET; AND THE EAST 1320.00 FEET OF THE NORTH 1320.00 FEET (AS MEASURED ALONG THE NORTH AND EAST LINES) THEREOF;

TOGETHER WITH:

ALL OF SAID SECTION 35 TOWNSHIP 47 SOUTH, RANGE 41 EAST, LYING SOUTHERLY OF THE HILLSBORD CANAL (STATE ROAD 827):

THE ABOVE TWO SECTIONS, LYING AND BEING IN BROWARD COUNTY, FLORIDA.

TOGETHER WITH:

ALL OF SAID SECTION 26 TOWNSHIP 47 SOUTH, RANGE 41 EAST, LYING SOUTHERLY OF THE HILLSBORD CANAL (STATE ROAD 827); SAID PORTION OF SECTION 26, LYING AND BEING IN PALM BEACH COUNTY, FLORIDA.

NOTES:

- 1) THIS IS NOT A SKETCH OF SURVEY
- 2) This Sketch and Description consists of two sheets and is not complete without both sheets.
- 3) This Sketch and Description is not valid without the signature and original raised seal of a Florida Licensed Surveyor and Mapper.
- 4) The undersigned and David & Gerchar, Inc., make no representations or guarantees as to the information reflected hereon pertaining to easements, rights—of—way, setback lines, agreements and other matters, and further, this instrument is not intended to reflect or set forth all such matters. Such information should be obtained and confirmed by others through appropriate title verification, lands shown hereon were not abstracted for rights—of—way and/or easements of record.

SHEET 1 OF 2 REVISIONS FB/PG A PORTION OF CKD DATE BY SECTION 2-48-41. SECTION 35-47-41. IN BROWARD COUNTY AND SECTION 26-47-41 *IN PALM BEACH COUNTY* JOB NO: SCALE: AVID & 00-189 N/A CAD. FILE: FB/PG: ERCHAR. INC. C: \DWG\$\00-189 N/A DATE: DRAWN BY: SURVEYORS AND MAPPERS EDDORE J. DAVID FOR THE FIRM T.D. 12/14/00 4301 Oak Cirola, Seile 1 Boon Raton, Plorida 33431 PROFESSIONAL SURVEYOR AND MAPPER FLORIDA REGISTRATION NO. 3021 DAVID & GERCHAR, INC. LB/6935 PROJ. FILE: CKD. BY: (561) 417-6173 · Par: (561) 417-9619 D.M.G. 00-189

Parkland Utilities, Inc. Application for Amendment of Certificates

Map Showing Township, Range, and Sections with the Proposed Territory Plotted Thereon

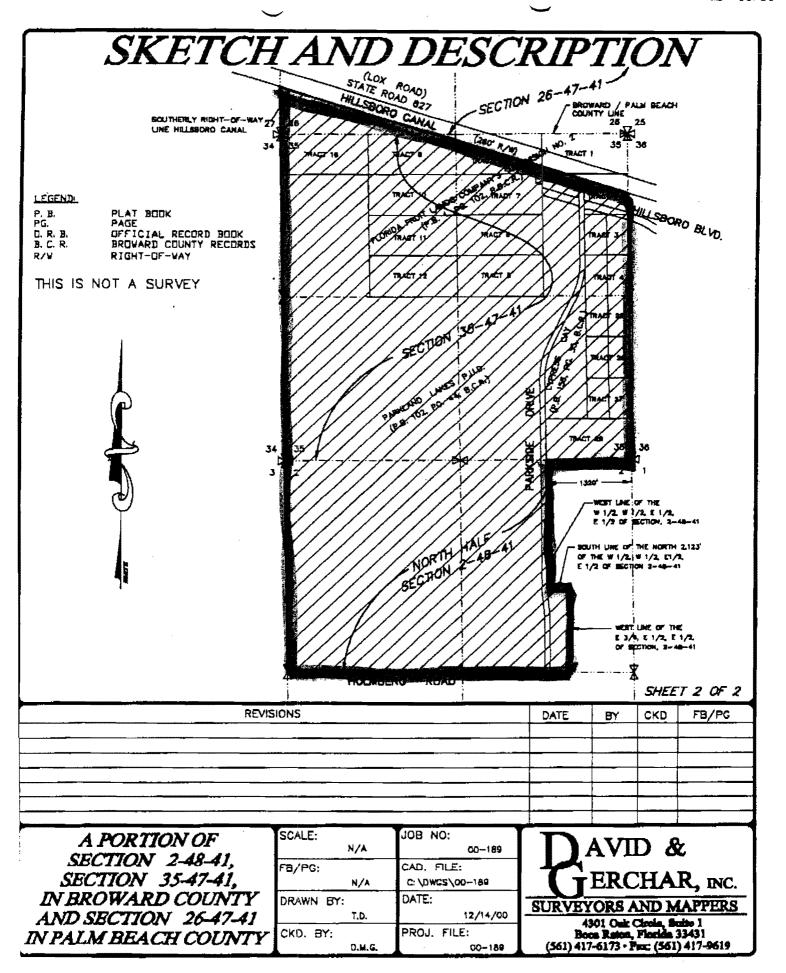
Exhibit "D"

Attached are two maps, the first is a map with the description of the entire territory of Parkland Utilities, Inc., including the amendment applied for herein. This first map depicts the entire territory of the Utility (existing and proposed areas) as described in Exhibit "C" hereof.

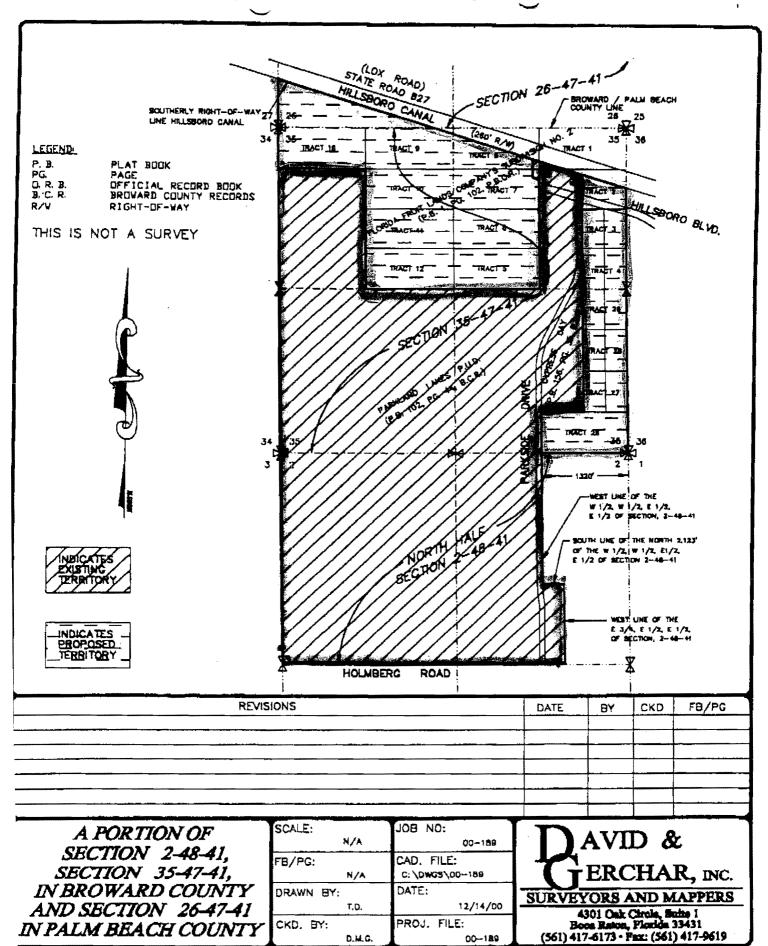
The second map depicts the existing territory highlighted in blue, and the proposed territory additions highlighted in pink.

As is evident from the maps, a small triangular portion of Section 26 South of the Hillsboro Canal, and contained in Township 47 South, Range 41 East, lies in Palm Beach County. The remainder of the areas proposed for extension are within Broward County.

parkland\2001extension\exhibitd



954-34/ 966



Parkland Utilities, Inc. Application for Amendment of Certificates

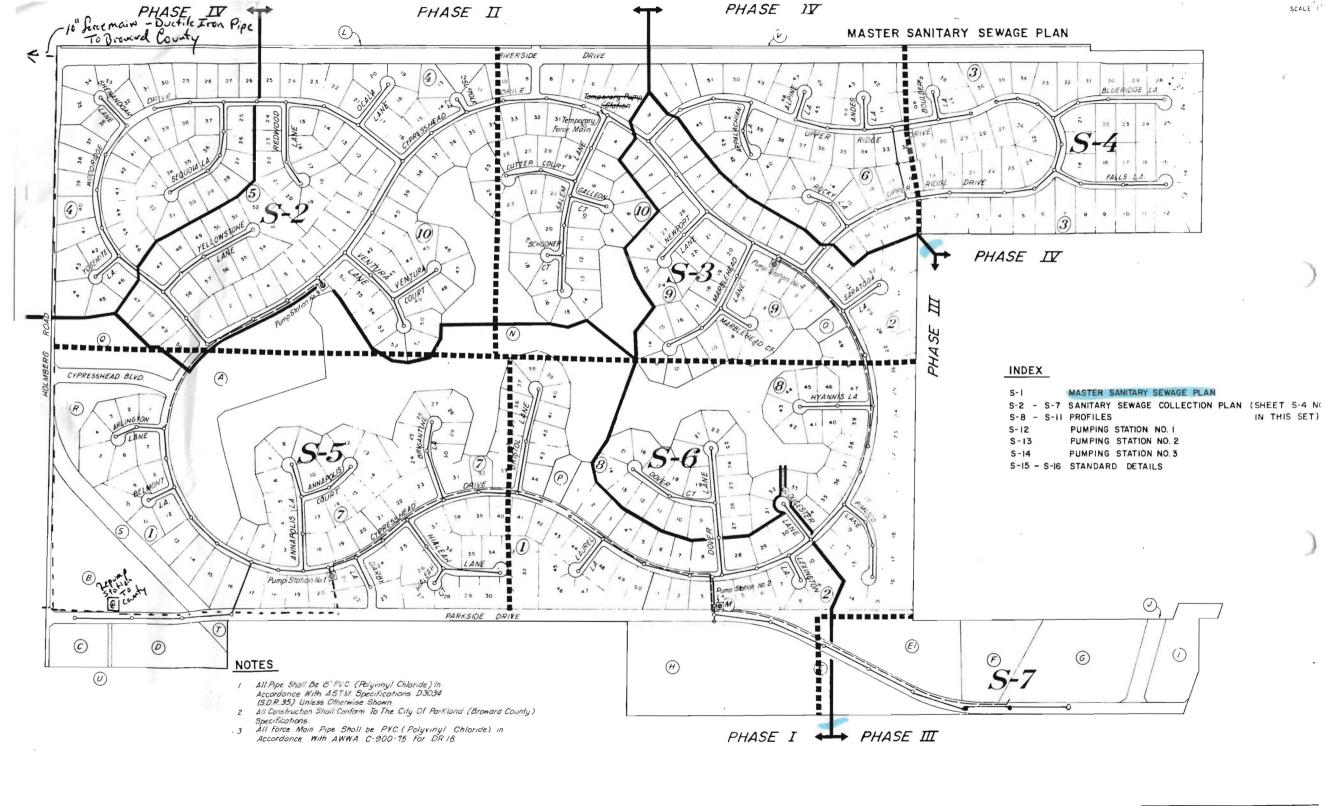
System Maps

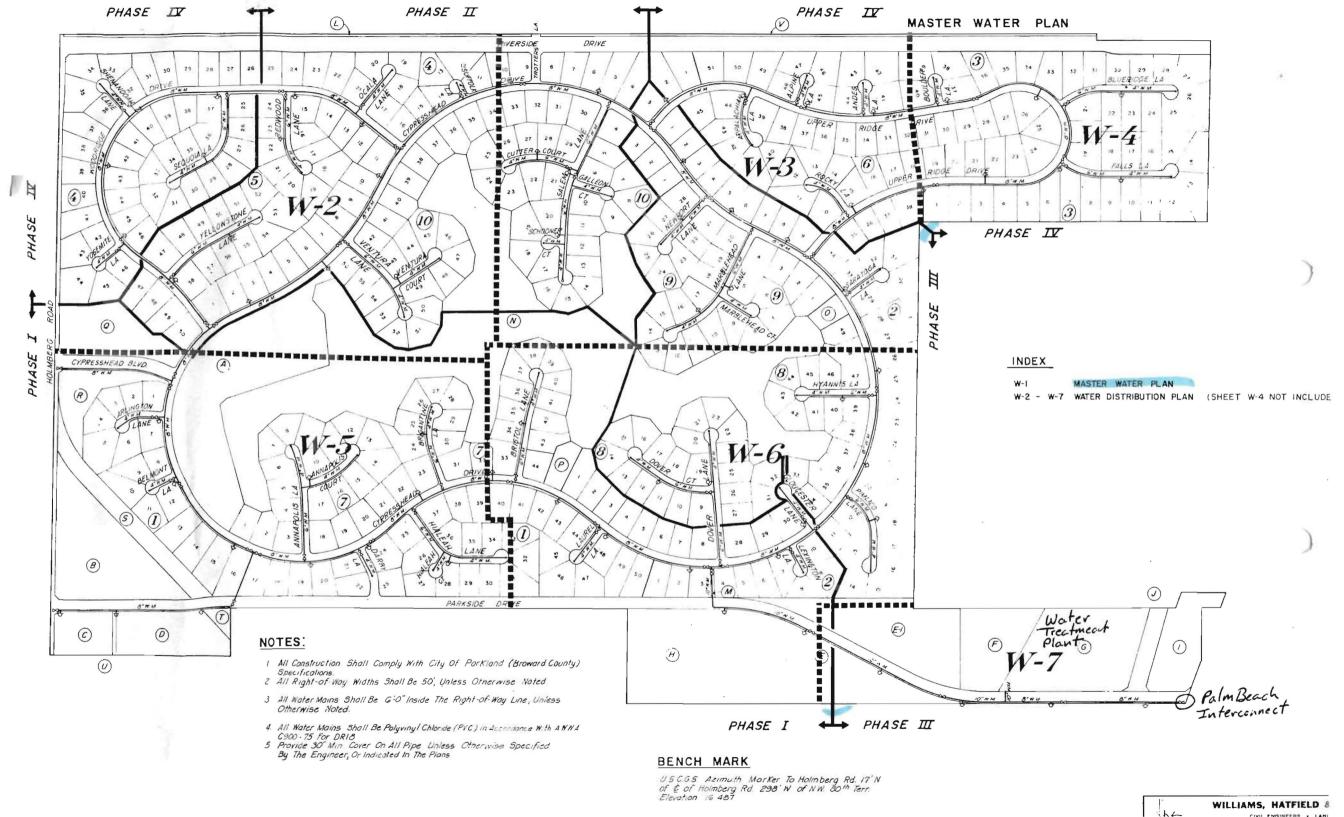
Exhibit "E"

Attached are two maps showing both the water and wastewater systems as they currently intersect with the proposed territory. In both cases, those facilities are either immediately adjacent to, or already extended into the new areas, and are immediately available to provide service as needed in these new areas.

These existing facilities, both water and wastewater, are adequately sized to provide service to these new areas at build out. Therefore, no additional facilities will be required to be constructed by the Utility to serve these new areas. The existing water lines depicted are 8" water mains which extends adjacent to or into the proposed territories, and there are existing 8" sewer mains, either adjacent to or already extended into the new areas as well. The lines as they intersect the proposed extension areas are highlighted on the attached system maps.

parkland\2001extension\exhibite





PARKLAND UTILITIES, INC.

Affidavit of Entity Noticing Copy of the Notice and Entities Noticed

AFFIDAVIT OF MAILING

Exhibit "F"

STATE OF FLORIDA

COUNTY OF LEON

Before me, the undersigned authority, authorized to administer oaths and take acknowledgments, personally appeared TONYA M. GRAHAM, who, after being duly sworn on oath, did depose on oath and say that she is the secretary of F. Marshall Deterding, attorney for Parkland Utilities, Inc. and that on this day of December, 2000, she did send by certified mail, return receipt requested, a copy of the notice attached hereto to each of the utilities, governmental bodies, agencies, or municipalities in accordance with the list provided by the Florida Public Service Commission, which is also attached hereto. In addition, all property owners within the territory affected by the proposed extension received notice in accordance with Rule 25-30.030, Florida Administrative Code.

FURTHER AFFIANT SAYETH NAUGHT.

Tonva M. Graham

Sworn to and subscribed before me this $2 \frac{2}{100}$ day of December, 2000, by Tonya M. Graham, who is personally known to me.

Print Name
NOTARY PUBLIC

My Commission Expan

NOTICE OF APPLICATION FOR AMENDMENT OF CERTIFICATE

Pursuant to the provisions of Section 367.045, Florida Statutes, and the provisions of Florida Public Service Commission Rule 25-30.030, Notice is hereby given this 27th day of December, 2000 by Parkland Utilities, Inc., 8001 Parkside Drive, Parkland, FL 33067-1299, of its Application to extend its service area to provide service to lands in Broward and Palm Beach Counties, Florida. The description below includes both the existing approved territory and the proposed territory combined:

The North half of Section 2, Township 48 South, Range 41 East, less and except therefrom: The East three quarters of the East half of the East half; and that portion of the West half of the West half of the East half of the East half, lying and being North of the South line of the North 2,123.00 feet; and the East 1,320.00 feet of the North 1,320.00 feet (as measured along the North and East lines) thereof;

Together with:

All of said Section 35, Township 47 South, Range 41 East, lying southerly of the Hillsboro Canal (State Road 827);

The above two sections, lying and being in Broward County, Florida.

Together with:

All of said Section 26, Township 47 South, Range 41 East, Lying southerly of the Hillsboro Canal (State Road 827); said portion of Section 26, lying and being in Palm Beach County, Florida.

Written objections of the above noted extension must be made in writing and filed with the Director of the Division of Records and Reporting, Florida Public Service Commission, 2540 Shumard Oak Boulevard, Tallahassee, Florida 32399-0870, and a copy provided to F. Marshall Deterding, Rose, Sundstrom & Bentley, 2548 Blairstone Pines Drive, Tallahassee, Florida 32301, no later than 30 days after the last date this notice was mailed or published whichever is later.

parkland\2001extension\customer.not

1

FPSC

From: Richard Redemann 12-22-00 1:23pm p. 1 of 6

LIST OF WATER AND WASTEWATER UTILITIES IN PALM BEACH COUNTY

(VALID FOR 60 DAYS) 12/22/2000-02/19/2001

UTILITY NAME MANAGER

PAIM BEACH COUNTY

CRYSTAL RIVER UTILITIES, INC. (WU787) * AQUASOURCE UTILITY, INC. 200 CORPORATE CENTER DRIVE, SUITE 300 CORAOPOLIS, PA 15108-3186

W.P. UTILITIES, INC. (WS679) 3500 WEST LANTANA ROAD LANTANA, FL 33462-1327 RICK S. HERSKOVITZ (412) 393-3000

ROGER E. MEDEMA (561) 433-8223

LIST OF WATER AND WASTEWATER UTILITIES IN PAIM BEACH COUNTY

(VALID FOR 60 DAYS) 12/22/2000-02/19/2001

UTILITY NAME

GOVERNMENTAL AGENCIES

, ,

CLERK, BOARD OF COUNTY COMMISSIONERS, PALM BEACH COUNTY P. O. BOX 4036
WEST PALM BEACH, FL 33402-4036

DEP SOUTHEAST DISTRICT 400 NORTH CONGRESS AVENUE WEST PALM BEACH, FL 33401

MAYOR, CITY OF ATLANTIS
260 ORANGE TREE DRIVE
ATLANTIS, FL 33462-1130

MAYOR, CITY OF BELLE GLADE
BELLE GLADE MUNICIPAL COMPLEX
110 S.W. AVENUE E
BELLE GLADE, FL 33430

MAYOR, CITY OF BOCA RATON
201 WEST PALMETTO PARK ROAD
BOCA RATON, FL 33432-3730

MAYOR, CITY OF BOYNTON BEACH P. O. BOX 310 BOYNTON BEACH, FL 33425-0310

MAYOR, CITY OF BRINY BREEZES 5000 NORTH OCEAN BLVD. BOYNTON BEACH, FL 33435-7386

MAYOR, CITY OF DELRAY BEACH 100 N. W. 1ST AVENUE DELRAY BEACH, FL 33444-2612 LIST OF WATER AND WASTEWATER UTILITIES IN PALM BEACH COUNTY

(VALID FOR 60 DAYS) 12/22/2000-02/19/2001

UTILITY NAME

MAYOR, CITY OF GREENACRES CITY 5985 - 10TH AVENUE NORTH GREENACRES, CITY, FL 33463

 $f_{i_1}(\mathbf{x})$

MAYOR, CITY OF JUPITER INLET COLONY P. O. BOX 728 JUPITER, FL 33468-0728

MAYOR, CITY OF LAKE WORTH 7 NORTH DIXIE HIGHWAY LAKE WORTH, FL 33460-3725

MAYOR, CITY OF PAHOKEE
171 NORTH LAKE AVENUE
PAHOKEE, FL 33476-1896

MAYOR, CITY OF PALM BEACH GARDENS 10500 N. MILITARY TRAIL PALM BEACH GARDENS, FL 33410-4634

MAYOR, CITY OF RIVIERA BEACH P. O. DRAWER 10682 RIVIERA BEACH, FL 33419-0682

MAYOR, CITY OF SOUTH BAY 335 S.W. 2ND AVENUE SOUTH BAY, FL 33493-2299

MAYOR, CITY OF WEST PALM BEACH P. O. BOX 3366 W. PALM BEACH, FL 33402-3366

MAYOR, TOWN OF CLOUD LAKE 1 LANG ROAD WEST PALM BEACH, FL 33406-3222

MANAGER

To: Mr. Deterding

', ·

LIST OF WATER AND WASTEWATER UTILITIES IN PAIM BRACH COUNTY

(VALID FOR 60 DAYS) 12/22/2000-02/19/2001

UTILITY NAME

MAYOR, TOWN OF GLEN RIDGE 1660-C SOUTHERN ROAD GLEN RIDGE, FL 33406

MAYOR, TOWN OF GULF STREAM 246 SEA ROAD GULFSTREAM, FL 33483-7453

MAYOR, TOWN OF HAVERHILL 4585 CHARLOTTE STREET WEST PALM BEACH, FL 33417-5911

MAYOR, TOWN OF HIGHLAND BEACH 3614 SOUTH OCEAN BLVD. HIGHLAND BEACH, FL 33487-3325

MAYOR, TOWN OF HYPOLUXO 7580 SOUTH FEDERAL HIGHWAY HYPOLUXO, FL 33462-6034

MAYOR, TOWN OF JUNO BEACH 340 OCEAN DRIVE JUNO BEACH, FL 33408-2099

MAYOR, TOWN OF JUPITER 210 MILITARY TRAIL JUPITER, FL 33458-5784

MAYOR, TOWN OF LAKE CLARK SHORES 1701 BARBADOS ROAD WEST PALM BEACH, FL 33406-6728

MAYOR, TOWN OF LANTANA 500 GREYNOLDS CIRCLE LANTANA, FL 33462-4594 1, 4

LIST OF WATER AND WASTEWATER UTILITIES IN PALM BEACH COUNTY

(VALID FOR 60 DAYS) 12/22/2000-02/19/2001

UTILITY NAME

MANAGER

MAYOR, TOWN OF MANALAPAN 600 SOUTH OCEAN BLVD. MANALAPAN, FL 33462-3398

MAYOR, TOWN OF MANGONIA PARK 1755 EAST TIFFANY DRIVE WEST PALM BEACH, FL 33407-3224

MAYOR, TOWN OF OCEAN RIDGE 6450 NORTH OCEAN BLVD. OCEAN RIDGE, FL 33435-5216

MAYOR, TOWN OF PALM BEACH SHORES 247 EDWARDS LANE PALM BEACH SHORES, FL 33404-5792

MAYOR, TOWN OF SOUTH FALM BEACH 3577 SOUTH OCEAN BLVD. SOUTH PALM BEACH, FL 33480-5706

MAYOR, VILLAGE OF GOLF 21 COUNTY ROAD GOLF, FL 33436-5606

MAYOR, VILLAGE OF NORTH PALM BEACH 501 U.S. HIGHWAY 1 NORTH PALM BEACH, FL 33408-4906

MAYOR, VILLAGE OF PALM SPRINGS 226 CYPRESS LANE PALM SPRINGS, FL 33461-1604

MAYOR, VILLAGE OF WELLINGTON 14000 GREENBRIAR BLVD. WELLINGTON, FL 33414-7699 <u>`</u>, ,

LIST OF WATER AND WASTEWATER UTILITIES IN PAIM BEACH COUNTY

(VALID FOR 60 DAYS) 12/22/2000-02/19/2001

UTILITY NAME MANAGER

SO. FLORIDA WATER MANAGEMENT DISTRICT P.O. BOX 24680 WEST PALM BEACH, FL 33416-4680

TREASURE COAST REGIONAL PLAN. COUNCIL 301 EAST OCEAN BLVD, SUITE 300 STUART, FL 34994

TOWN MANAGER, TOWN OF LAKE PARK 535 PARK AVENUE LAKE PARK, FL 33403-2603

TOWN MANAGER, TOWN OF PAIM BEACH P. O. BOX 2029
PALM BEACH, FL 33480-2029

VILLAGE MANAGER, VILLAGE OF ROYAL PALM BEACH 1050 ROYAL PALM BEACH BLVD. ROYAL PALM BEACH, FL 33411-1605

VILLAGE MANAGER, VILLAGE OF TEQUESTA P. O. BOX 3273 TEQUESTA, FL 33469-0273

STATE OFFICIALS

STATE OF FLORIDA PUBLIC COUNSEL C/O THE HOUSE OF REPRESENTATIVES THE CAPITOL TALLAHASSEE, FL 32399-1300

DIVISION OF RECORDS AND REPORTING FLORIDA PUBLIC SERVICE COMMISSION 2540 SHUMARD OAK BOULEVARD TALLAHASSEE, FL 32399-0850

CORAL SPRINGS, FL 33065-1747

12-22-00 11:22am p. 1 of 5

LIST OF WATER AND WASTEWATER UTILITIES IN EROWARD COUNTY

From: Richard Redemann

(VALID FOR 60 DAYS) 12/22/2000-02/19/2001

UTILITY NAME MANAGER

EROWARD COUNTY

MIKE SCHWAB BROADVIEW PARK WATER COMPANY (WUO21) 1955 SOUTHWEST 50TH AVENUE (954) 583-4223 FT. LAUDERDALE, FL 33317-6122 FERNCREST UTILITIES, INC. (WS072) R. V. SALERNO 3015 SOUTHWEST 54TH AVENUE (954) 587-8833 FT. LAUDERDALE, FL 33314-1950 MHC-DEANZA FINANCING LIMITED PARTNERSHIP, D/B/A COLONIES W (WS731) FLOYD SPENCER % MANUFACTURED HOME COMMUNITIES, INC. (954) 972-8530 28050 U.S. 19 N., SUITE 406 CLEARWATER, FL 33761-2629 PARKLAND UTILITIES, INC. (WS189) RONALD NUNES 8001 PARKSIDE DRIVE (954) 753-7902 PARKLAND, FL 33067-1675 ROYAL UTILITY COMPANY (WS570) JOCK MCCARTNEY 8900 N.W. 44TH COURT (954) 344-9106

LIST OF WATER AND WASTEWATER UTILITIES IN BROWARD COUNTY

(VALID FOR 60 DAYS) 12/22/2000-02/19/2001

UTILITY NAME

MANAGER

GOVERNMENTAL AGENCIES

BROWARD COUNTY RECORDING DIVISION, BROWARD COUNTY GOVERNMENTAL CENTER 115 SOUTH ANDREWS AVENUE, ROOM 114 FT. LAUDERDALE, FL 33301-1873

CITY CLERK, CITY OF HOLLYWOOD P. O. BOX 229045 HOLLYWOOD, FL 33022-9045

CITY CLERK/DIRECTOR OF ADMINISTRATIVE SERVICES, CITY OF CO P. O. BOX 290910 COOPER CITY, FL 33329-0910

CITY MANAGER, CITY OF OAKLAND PARK 3650 N. E. 12TH AVENUE OAKLAND PARK, FL 33334-4525

DEP SOUTHEAST DISTRICT 400 N. CONGRESS AVENUE WEST PALM BEACH, FL 33401

MAYOR, CITY OF COCONUT CREEK 4800 WEST COPANS ROAD COCONUT CREEK, FL 33063-9221

MAYOR, CITY OF CORAL SPRINGS, 9551 WEST SAMPLE ROAD CORAL SPRINGS, FL 33065-4103

MAYOR, CITY OF DANIA BEACH 100 WEST DANIA BEACH BLVD. DANIA, FL 33004-3699

LIST OF WATER AND WASTEWATER UTILITIES IN BROWARD COUNTY

(VALID FOR 60 DAYS) 12/22/2000-02/19/2001

UTILITY NAME

MANAGER

MAYOR, CITY OF DEERFIELD BEACH 150 N.E. 2ND AVENUE DEERFIELD BEACH, FL 33441-3598

MAYOR, CITY OF FT. LAUDERDALE ATTN: CITY CLERK P. O. DRAWER 14250 FORT LAUDERDALE, FL 33302-4250

MAYOR, CITY OF HALLANDALE 400 SOUTH FEDERAL HIGHWAY HALLANDALE, FL 33009-6433

MAYOR, CITY OF LAUDERDALE LAKES 4300 N. W. 36TH STREET LAUDERDALE LAKES, FL 33319-5506

MAYOR, CITY OF LAUDERHILL 2000 CITY HALL DRIVE LAUDERHILL, FL 33313-3299

MAYOR, CITY OF LIGHTHOUSE POINT P. O. BOX 5100 LIGHTHOUSE POINT, FL 33074-5100

MAYOR, CITY OF MARGATE 5790 MARGATE BLVD. MARGATE, FL 33063-3614

MAYOR, CITY OF MIRAMAR 6700 MIRAMAR PARKWAY MIRAMAR, FL 33023-4899

MAYOR, CITY OF NORTH LAUDERDALE 701 S. W. 71ST AVENUE NORTH LAUDERDALE, FL 33068-2309 FPSC

LIST OF WATER AND WASTEWATER UTILITIES IN EROWARD COUNTY

From: Richard Redemann

(VALID FOR 60 DAYS) 12/22/2000-02/19/2001

UTILITY NAME

MANAGER

MAYOR, CITY OF PARKLAND 6500 PARKSIDE ROAD PARKLAND, FL 33067-1638

MAYOR, CITY OF PEMBROKE PARK 3150 S. W. 52ND AVENUE PEMBROKE PARK, FL 33023-5413

MAYOR, CITY OF PEMBROKE PINES 10100 PINES BLVD. PEMBROKE PINES, FL 33026-3900

MAYOR, CITY OF PLANTATION 400 N. W. 73RD AVENUE PLANTATION, FL 33317-1609

MAYOR, CITY OF POMPANO BEACH P. O. DRAWER 1300 POMPANO BEACH, FL 33061-1300

MAYOR, CITY OF SUNRISE 10770 WEST OAKLAND PARK BLVD. SUNRISE, FL 33351-6816

MAYOR, CITY OF TAMARAC 7525 N. W. 88TH AVENUE TAMARAC, FL 33321

MAYOR, CITY OF WILTON MANORS 524 N. E. 21ST COURT WILTON MANORS, FL 33305-2112

MAYOR, TOWN OF DAVIE 6591 ORANGE DRIVE DAVIE, FL 33314-3399

LIST OF WATER AND WASTEWATER UTILITIES IN EROWARD COUNTY

(VALID FOR 60 DAYS) 12/22/2000-02/19/2001

UTILITY NAME

MAYOR, TOWN OF HILLSBORO BEACH 1210 HILLSBORO MILE HILLSBORO BEACH, FL 33062-1413

.

MAYOR, TOWN OF LAUDERDALE-BY-THE-SEA 4501 OCEAN DRIVE LAUDERDALE-BY-THE-SEA, FL 33308-3610

MAYOR, VILLAGE OF LAZY LAKE 2250 LAZY LANE FT. LAUDERDALE, FL 33305-1034

MAYOR, VILLAGE OF SEA RANCH LAKES 1 GATEHOUSE ROAD FT. LAUDERDALE, FL 33308-2906

SO. FLORIDA REGIONAL PLANNING COUNCIL 3440 HOLLYWOOD BLVD.,SUITE 140 HOLLYWOOD, FL 33021

SO. FLORIDA WATER MANAGEMENT DISTRICT P.O. BOX 24680 WEST PALM BEACH, FL 33416-4680

STATE OFFICIALS

STATE OF FLORIDA PUBLIC COUNSEL C/O THE HOUSE OF REPRESENTATIVES THE CAPITOL TALLAHASSEE, FL 32399-1300

DIVISION OF RECORDS AND REPORTING FLORIDA PUBLIC SERVICE COMMISSION 2540 SHUMARD OAK BOULEVARD TALLAHASSEE, FL 32399-0850

Affidavit of Entity Noticing Copy of the Notice and Entities Noticed

AFFIDAVIT OF MAILING

Exhibit "F"

STATE OF FLORIDA

COUNTY OF LEON

Before me, the undersigned authority, authorized to administer oaths and take acknowledgments, personally appeared TONYA M. GRAHAM, who, after being duly sworn on oath, did depose on oath and say that she is the secretary of F. Marshall Deterding, attorney for Parkland Utilities, Inc. and that on this day of December, 2000, she did send by certified mail, return receipt requested, a copy of the notice attached hereto to each of the utilities, governmental bodies, agencies, or municipalities in accordance with the list provided by the Florida Public Service Commission, which is also attached hereto. In addition, all property owners within the territory affected by the proposed extension received notice in accordance with Rule 25-30.030, Florida Administrative Code.

FURTHER AFFIANT SAYETH NAUGHT.

Tonya M. Graham

Sworn to and subscribed before me this 2π day of December, 2000, by Tonya M. Graham, who is personally known to me.

Print Name

NOTARY PUBLI

My Commission Expar

NOTICE OF APPLICATION FOR AMENDMENT OF CERTIFICATE

Pursuant to the provisions of Section 367.045, Florida Statutes, and the provisions of Florida Public Service Commission Rule 25-30.030, Notice is hereby given this 27^{H} day of December, 2000 by Parkland Utilities, Inc., 8001 Parkside Drive, Parkland, FL 33067-1299, of its Application to extend its service area to provide service to lands in Broward and Palm Beach Counties, Florida. The description below includes both the existing approved territory and the proposed territory combined:

The North half of Section 2, Township 48 South, Range 41 East, less and except therefrom: The East three quarters of the East half of the East half; and that portion of the West half of the West half of the East half of the East half, lying and being North of the South line of the North 2,123.00 feet; and the East 1,320.00 feet of the North 1,320.00 feet (as measured along the North and East lines) thereof;

Together with:

All of said Section 35, Township 47 South, Range 41 East, lying southerly of the Hillsboro Canal (State Road 827);

The above two sections, lying and being in Broward County, Florida.

Together with:

All of said Section 26, Township 47 South, Range 41 East, Lying southerly of the Hillsboro Canal (State Road 827); said portion of Section 26, lying and being in Palm Beach County, Florida.

Written objections of the above noted extension must be made in writing and filed with the Director of the Division of Records and Reporting, Florida Public Service Commission, 2540 Shumard Oak Boulevard, Tallahassee, Florida 32399-0870, and a copy provided to F. Marshall Deterding, Rose, Sundstrom & Bentley, 2548 Blairstone Pines Drive, Tallahassee, Florida 32301, no later than 30 days after the last date this notice was mailed or published whichever is later.

parkland\2001extension\customer.not

FPSC To: Mr. Deterding From: Richard Redemann

LIST OF WATER AND WASTEWATER UTILITIES IN PALM BEACH COUNTY

(VALID FOR 60 DAYS) 12/22/2000-02/19/2001

UTILITY NAME

MANAGER

PAIM BEACH COUNTY

CRYSTAL RIVER UTILITIES, INC. (WU787) % AQUASOURCE UTILITY, INC. 200 CORPORATE CENTER DRIVE, SUITE 300 CORAOPOLIS, PA 15108-3186

W.P. UTILITIES, INC. (WS679) 3500 WEST LANTANA ROAD LANTANA, FL 33462-1327

RICK S. HERSKOVITZ (412) 393-3000

ROGER E. MEDEMA (561) 433-8223

LIST OF WATER AND WASTEWATER UTILITIES IN PALM BEACH COUNTY

(VALID FOR 60 DAYS) 12/22/2000-02/19/2001

UTILITY NAME

GOVERNMENTAL AGENCIES

CLERK, BOARD OF COUNTY COMMISSIONERS, PALM BEACH COUNTY P. O. BOX 4036 WEST PALM BEACH, FL 33402-4036

DEP SOUTHEAST DISTRICT 400 NORTH CONGRESS AVENUE WEST PALM BEACH, FL 33401

MAYOR, CITY OF ATLANTIS 260 ORANGE TREE DRIVE ATLANTIS, FL 33462-1130

MAYOR, CITY OF BELLE GLADE
BELLE GLADE MUNICIPAL COMPLEX
110 S.W. AVENUE E
BELLE GLADE, FL 33430

MAYOR, CITY OF BOCA RATON
201 WEST PALMETTO PARK ROAD
BOCA RATON, FL 33432-3730

MAYOR, CITY OF BOYNTON BEACH P. O. BOX 310 BOYNTON BEACH, FL 33425-0310

MAYOR, CITY OF BRINY BREEZES 5000 NORTH OCEAN BLVD. BOYNTON BEACH, FL 33435-7386

MAYOR, CITY OF DELRAY BEACH 100 N. W. 1ST AVENUE DELRAY BEACH, FL 33444-2612

FPSC To: Mr. Deterding

LIST OF WATER AND WASTEWATER UTILITIES IN PALM BEACH COUNTY

(VALID FOR 60 DAYS) 12/22/2000-02/19/2001

MANAGER UTILITY NAME

MAYOR, CITY OF GREENACRES CITY 5985 - 10TH AVENUE NORTH GREENACRES, CITY, FL 33463

MAYOR, CITY OF JUPITER INLET COLONY P. O. BOX 728 JUPITER, FL 33468-0728

MAYOR, CITY OF LAKE WORTH 7 NORTH DIXIE HIGHWAY LAKE WORTH, FL 33460-3725

MAYOR, CITY OF PAHOKEE 171 NORTH LAKE AVENUE PAHOKEE, FL 33476-1896

MAYOR, CITY OF PALM BEACH GARDENS 10500 N. MILITARY TRAIL PALM BEACH GARDENS, FL 33410-4634

MAYOR, CITY OF RIVIERA BEACH P. O. DRAWER 10682 RIVIERA BEACH, FL 33419-0682

MAYOR, CITY OF SOUTH BAY 335 S.W. 2ND AVENUE SOUTH BAY, FL 33493-2299

MAYOR, CITY OF WEST PALM BEACH P. O. BOX 3366 W. PALM BEACH, FL 33402-3366

MAYOR, TOWN OF CLOUD LAKE 1 LANG ROAD WEST PALM BEACH, FL 33406-3222

From: Richard Redemann

LIST OF WATER AND WASTEWATER UTILITIES IN PAIM BRACH COUNTY

(VALID FOR 60 DAYS) 12/22/2000-02/19/2001

UTILITY NAME

MANAGER

MAYOR, TOWN OF GLEN RIDGE 1660-C SOUTHERN ROAD GLEN RIDGE, FL 33406

MAYOR, TOWN OF GULF STREAM 246 SEA ROAD GULFSTREAM, FL 33483-7453

MAYOR, TOWN OF HAVERHILL 4585 CHARLOTTE STREET WEST PALM BEACH, FL 33417-5911

MAYOR, TOWN OF HIGHLAND BEACH 3614 SOUTH OCEAN BLVD. HIGHLAND BEACH, FL 33487-3325

MAYOR, TOWN OF HYPOLUXO 7580 SOUTH FEDERAL HIGHWAY HYPOLUXO, FL 33462-6034

MAYOR, TOWN OF JUNO BEACH 340 OCEAN DRIVE JUNO BEACH, FL 33408-2099

MAYOR, TOWN OF JUPITER 210 MILITARY TRAIL JUPITER, FL 33458-5784

MAYOR, TOWN OF LAKE CLARK SHORES 1701 BARBADOS ROAD WEST PALM BEACH, FL 33406-6728

MAYOR, TOWN OF LANTANA 500 GREYNOLDS CIRCLE LANTANA, FL 33462-4594

LIST OF WATER AND WASTEWATER UTILITIES IN PAIM BEACH COUNTY

(VALID FOR 60 DAYS) 12/22/2000-02/19/2001

UTILITY NAME

MANAGER

MAYOR, TOWN OF MANALAPAN 600 SOUTH OCEAN BLVD. MANALAPAN, FL 33462-3398

MAYOR, TOWN OF MANGONIA PARK 1755 EAST TIFFANY DRIVE WEST PALM BEACH, FL 33407-3224

MAYOR, TOWN OF OCEAN RIDGE 6450 NORTH OCEAN BLVD. OCEAN RIDGE, FL 33435-5216

MAYOR, TOWN OF PALM BEACH SHORES 247 EDWARDS LANE PALM BEACH SHORES, FL 33404-5792

MAYOR, TOWN OF SOUTH PALM BEACH 3577 SOUTH OCEAN BLVD. SOUTH PALM BEACH, FL 33480-5706

MAYOR, VILLAGE OF GOLF 21 COUNTY ROAD GOLF, FL 33436-5606

MAYOR, VILLAGE OF NORTH PALM BEACH 501 U.S. HIGHWAY 1 NORTH PALM BEACH, FL 33408-4906

MAYOR, VILLAGE OF PALM SPRINGS 226 CYPRESS LANE PALM SPRINGS, FL 33461-1604

MAYOR, VILLAGE OF WELLINGTON 14000 GREENBRIAR BLVD. WELLINGTON, FL 33414-7699 FPSC

LIST OF WATER AND WASTEWATER UTILITIES IN PAIM BEACH COUNTY

(VALID FOR 60 DAYS) 12/22/2000-02/19/2001

UTILITY NAME

MANAGER

SO. FLORIDA WATER MANAGEMENT DISTRICT P.O. BOX 24680 WEST PALM BEACH, FL 33416-4680

TREASURE COAST REGIONAL PLAN. COUNCIL 301 EAST OCEAN BLVD, SUITE 300 STUART, FL 34994

TOWN MANAGER, TOWN OF LAKE PARK 535 PARK AVENUE LAKE PARK, FL 33403-2603

TOWN MANAGER, TOWN OF PALM BEACH P. O. BOX 2029 PALM BEACH, FL 33480-2029

VILLAGE MANAGER, VILLAGE OF ROYAL PALM BEACH 1050 ROYAL PALM BEACH BLVD. ROYAL PALM BEACH, FL 33411-1605

VILLAGE MANAGER, VILLAGE OF TEQUESTA P. O. BOX 3273 TEQUESTA, FL 33469-0273

STATE OFFICIALS

STATE OF FLORIDA PUBLIC COUNSEL C/O THE HOUSE OF REPRESENTATIVES THE CAPITOL TALLAHASSEE, FL 32399-1300

DIVISION OF RECORDS AND REPORTING FLORIDA PUBLIC SERVICE COMMISSION 2540 SHUMARD OAK BOULEVARD TALLAHASSEE, FL 32399-0850

CORAL SPRINGS, FL 33065-1747

12-22-00 11:22am p. 1 of 5

To: Marty Deterding

FPSC

LIST OF WATER AND WASTEWATER UTILITIES IN BROWARD COUNTY

From: Richard Redemann

(VALID FOR 60 DAYS) 12/22/2000-02/19/2001

UTILITY NAME MANAGER

BROWARD COUNTY

BROADVIEW PARK WATER COMPANY (WUO21) MIKE SCHWAB (954) 583-4223 1955 SOUTHWEST 50TH AVENUE FT. LAUDERDALE, FL 33317-6122 FERNCREST UTILITIES, INC. (WS072) R. V. SALERNO 3015 SOUTHWEST 54TH AVENUE (954) 587-8833 FT. LAUDERDALE, FL 33314-1950 MHC-DEANZA FINANCING LIMITED PARTNERSHIP, D/B/A COLONIES W (WS731) FLOYD SPENCER % MANUFACTURED HOME COMMUNITIES, INC. (954) 972-8530 28050 U.S. 19 N., SUITE 406 CLEARWATER, FL 33761-2629 PARKLAND UTILITIES, INC. (WS189) RONALD NUNES 8001 PARKSIDE DRIVE (954) 753-7902 PARKLAND, FL 33067-1675 ROYAL UTILITY COMPANY (WS570) JOCK MCCARTNEY 8900 N.W. 44TH COURT (954) 344-9106

LIST OF WATER AND WASTEWATER UTILITIES IN BROWARD COUNTY

(VALID FOR 60 DAYS) 12/22/2000-02/19/2001

UTILITY NAME MANAGER

GOVERNMENTAL AGENCIES

BROWARD COUNTY RECORDING DIVISION, BROWARD COUNTY GOVERNMENTAL CENTER
115 SOUTH ANDREWS AVENUE, ROOM 114
FT. LAUDERDALE, FL 33301-1873

CITY CLERK, CITY OF HOLLYWOOD P. O. BOX 229045 HOLLYWOOD, FL 33022-9045

CITY CLERK/DIRECTOR OF ADMINISTRATIVE SERVICES, CITY OF CO P. O. BOX 290910 COOPER CITY, FL 33329-0910

CITY MANAGER, CITY OF OAKLAND PARK 3650 N. E. 12TH AVENUE OAKLAND PARK, FL 33334-4525

DEP SOUTHEAST DISTRICT 400 N. CONGRESS AVENUE WEST PALM BEACH, FL 33401

MAYOR, CITY OF COCONUT CREEK 4800 WEST COPANS ROAD COCONUT CREEK, FL 33063-9221

MAYOR, CITY OF CORAL SPRINGS, 9551 WEST SAMPLE ROAD CORAL SPRINGS, FL 33065-4103

MAYOR, CITY OF DANIA BEACH 100 WEST DANIA BEACH BLVD. DANIA, FL 33004-3699

LIST OF WATER AND WASTEWATER UTILITIES IN EROWARD COUNTY

(VALID FOR 60 DAYS) 12/22/2000-02/19/2001

UTILITY NAME

MANAGER

MAYOR, CITY OF DEERFIELD BEACH 150 N.E. 2ND AVENUE DEERFIELD BEACH, FL 33441-3598

MAYOR, CITY OF FT. LAUDERDALE ATTN: CITY CLERK P. O. DRAWER 14250 FORT LAUDERDALE, FL 33302-4250

MAYOR, CITY OF HALLANDALE 400 SOUTH FEDERAL HIGHWAY HALLANDALE, FL 33009-6433

MAYOR, CITY OF LAUDERDALE LAKES 4300 N. W. 36TH STREET LAUDERDALE LAKES, FL 33319-5506

MAYOR, CITY OF LAUDERHILL 2000 CITY HALL DRIVE LAUDERHILL, FL 33313-3299

MAYOR, CITY OF LIGHTHOUSE POINT P. O. BOX 5100 LIGHTHOUSE POINT, FL 33074-5100

MAYOR, CITY OF MARGATE 5790 MARGATE BLVD. MARGATE, FL 33063-3614

MAYOR, CITY OF MIRAMAR 6700 MIRAMAR PARKWAY MIRAMAR, FL 33023-4899

MAYOR, CITY OF NORTH LAUDERDALE 701 S. W. 71ST AVENUE NORTH LAUDERDALE, FL 33068-2309

LIST OF WATER AND WASTEWATER UTILITIES IN BROWARD COUNTY

(VALID FOR 60 DAYS) 12/22/2000-02/19/2001

UTILITY NAME

MAYOR, CITY OF PARKLAND 6500 PARKSIDE ROAD PARKLAND, FL 33067-1638

MAYOR, CITY OF PEMBROKE PARK 3150 S. W. 52ND AVENUE PEMBROKE PARK, FL 33023-5413

MAYOR, CITY OF PEMBROKE PINES 10100 PINES BLVD. PEMBROKE PINES, FL 33026-3900

MAYOR, CITY OF PLANTATION 400 N. W. 73RD AVENUE PLANTATION, FL 33317-1609

MAYOR, CITY OF POMPANO BEACH P. O. DRAWER 1300 POMPANO BEACH, FL 33061-1300

MAYOR, CITY OF SUNRISE 10770 WEST OAKLAND PARK BLVD. SUNRISE, FL 33351-6816

MAYOR, CITY OF TAMARAC 7525 N. W. 88TH AVENUE TAMARAC, FL 33321

MAYOR, CITY OF WILTON MANORS 524 N. E. 21ST COURT WILTON MANORS, FL 33305-2112

MAYOR, TOWN OF DAVIE 6591 ORANGE DRIVE DAVIE, FL 33314-3399

LIST OF WATER AND WASTEWATER UTILITIES IN EROWARD COUNTY

(VALID FOR 60 DAYS) 12/22/2000-02/19/2001

UTILITY NAME

MANAGER

MAYOR, TOWN OF HILLSBORO BEACH 1210 HILLSBORO MILE HILLSBORO BEACH, FL 33062-1413

MAYOR, TOWN OF LAUDERDALE-BY-THE-SEA 4501 OCEAN DRIVE LAUDERDALE-BY-THE-SEA, FL 33308-3610

MAYOR, VILLAGE OF LAZY LAKE 2250 LAZY LANE FT. LAUDERDALE, FL 33305-1034

MAYOR, VILLAGE OF SEA RANCH LAKES 1 GATEHOUSE ROAD FT. LAUDERDALE, FL 33308-2906

SO. FLORIDA REGIONAL PLANNING COUNCIL 3440 HOLLYWOOD BLVD.,SUITE 140 HOLLYWOOD, FL 33021

SO. FLORIDA WATER MANAGEMENT DISTRICT P.O. BOX 24680 WEST PALM BEACH, FL 33416-4680

STATE OFFICIALS

STATE OF FLORIDA PUBLIC COUNSEL C/O THE HOUSE OF REPRESENTATIVES THE CAPITOL TALLAHASSEE, FL 32399-1300

DIVISION OF RECORDS AND REPORTING FLORIDA PUBLIC SERVICE COMMISSION 2540 SHUMARD OAK BOULEVARD TALLAHASSEE, FL 32399-0850

Affidavit of Customer Mailing

Affidavit of Publication

Affidavit of Tariffs on File

AFFIDAVIT

STATE OF	Florida
COUNTY OF	Broward

BEFORE ME, the undersigned authority, authorized to administer oaths and take acknowledgments, personally appeared Ronald M Nunes,

Vice President of Parkland Utilities, Inc., who after being duly sworn, did depose on oath and say that Parkland Utilities, Inc. does currently have tariffs and annual reports on file with the Florida Public Service Commission.

FURTHER AFFIANT SAYETH NOT.

STATE OF Florida)
COUNTY OF Broward)

The foregoing instrument was acknowledged before me this $\frac{27}{4}$ day of December, 2000, by **Ronald M. Nunes**, who is personally known to me or who has produced <u>FLDL U520-733-57-24-0</u> as identification.

ADRIENNE MONAS
MY COMMISSION & CC 849573
EXPIRES: June 27, 2003
Bonded Thru Western Surety Company

drume Mores

Original and Two Copies of Revised Tariff Sheets

NAME OF COMPANY PARKLAND UTILTIES, INC.

WASTEWATER TARIFF

TERRITORY SERVED

CERTIFICATE NUMBER -

185S

COUNTY -

Broward

COMMISSION ORDER(s) APPROVING TERRITORY SERVED -

Order Number	Date Issued	Docket Number	Filing Type	
7092	01/22/76	750641-S	Transfer	
	,		Extension	

Ronald M. Nunes

ISSUING OFFICER

Vice President

TITLE

NAME	OF	COMPANY	PARKLAND	UTILITIES,	INC.	
						*
WAST	EWA:	TER TARIF	F			•

DESCRIPTION OF TERRITORY SERVED

The North half of Section 2, Township 48 South, Range 41 East, less and except therefrom: The East three quarters of the East half of the East half; and that portion of the West half of the West half of the East half of the East half, lying and being North of the South line of the North 2,123.00 feet; and the East 1,320.00 feet of the North 1,320.00 feet (as measured along the North and East lines) thereof;

Together with:

All of said Section 35, Township 47 South, Range 41 East, lying southerly of the Hillsboro Canal (State Road 827);

The above two sections, lying and being in Broward County, Florida.

Together with:

All of said Section 26, Township 47 South, Range 41 East, Lying southerly of the Hillsboro Canal (State Road 827); said portion of Section 26, lying and being in Palm Beach County, Florida.

Ronald M. Nunes
ISSUING OFFICER

Vice President
TITLE

Second Revised Sheet No. 3.0 Cancels Firs vised Sheet No. 3.0

NAME OF COMPANY PARKLAND UTILITIES, INC. WATER TARIFF

TERRITORY SERVED

CERTIFICATE NUMBER -242W

COUNTY -Broward

COMMISSION ORDER(s) APPROVING TERRITORY SERVED -

Date Issued Order Number Docket Number Filing Type 7092 01/22/76 . 750640-W Transfer Extension

Ronald M. Nunes

ISSUING OFFICER

Vice President

TITLE

NAME OF COMPANY PARKLAND UTILITIES, INC.
WATER TARIFF
DESCRIPTION OF TERRITORY SERVED
The North half of Section 2, Township 48 South, Range 41 East, less and except therefrom: The East three quarters of the East half of the East half; and that portion of the West half of the West half of the East half of the East half, lying and being North of the South line of the North 2,123.00 feet; and the East 1,320.00 feet of the North 1,320.00 feet (as measured along the North and East lines thereof;
Together with:
All of said Section 35, Township 47 South, Range 41 East, lying southerly of the Hillsboro Cana (State Road 827);
The above two sections, lying and being in Broward County, Florida.
Together with:
All of said Section 26, Township 47 South, Range 41 East, Lying southerly of the Hillsboro Cana (State Road 827); said portion of Section 26, lying and being in Palm Beach County, Florida.
Ronald M. Nunes
ISSUING OFFICER
Vice President TITLE