## ORIGINAL

# PUBLIC SERVICE COMMISSION APPLICATION FOR AMENDMENT OF WATER CERTIFICATE NO. 491-W

020912-00

PREPARED FOR

LIGHTHOUSE UTILITIES COMPANY, INC. P.O. BOX 428 PORT ST. JOE, FLORIDA 32457

**AUGUST 2002** 

**PROJECT NUMBER 11.015** 

PREPARED BY

PREBLE-RISH, INC. CONSULTING ENGINEERS
470 Harrison Avenue
Panama City, Florida 32401



301 East 1<sup>st</sup> Street, 3<sup>rd</sup> Floor Port St. Joe, FL 32456 850/227-7200 Fax 850/227-7215 1835 Fiddler Court Tallahassee, FL 32308 850/219-8050 Fax 850/2-8051 5365 Seenie Hwy. 30A, Suite 104 Santa Rosa Beach, FL 32459 850/267-8410 Fax 850/267-8413 0.8927 AUG 23 8

### TABLE OF CONTENTS

Application for Amendment of Certificate – Parts I - IX

### **ATTACHMENTS**

Attachment 1 – Copies of Warranty Deeds

Attachment 2 – Territory Maps

Attachment 3 – System Map

Attachment 4 – Affidavit of Legal Notice and Copy of Legal Notice w/List of Agencies Notified

Attachment 5 – Affidavit That The Utility Has Tariffs and Annual Reports on File w/Commission

Attachment 6 – Original and Two Copies of Proposed Revisions To The Utilities Tariffs

## APPLICATION FOR AMENDMENT OF CERTIFICATE (EXTENSION OR DELETION)

(Pursuant to Section 367.045, Florida Statutes)

To: Director, Division of the Commission Clerk & Administrative Services Florida Public Service Commission Tallahassee, Florida 32399-0850

and/or W	The undersigned hereby makes application for amendment of Water Certificate No. <u>491-Wad/or Wastewater Certificate No.</u> to <u>ADD</u> (add or delete) territory located in <u>Gulf</u> County, Florida, and submits the following information:			
PART I	APPLICANT INFORMATION			
	A) The full name (as it app the applicant:	pears on the certificate), add	iress and telephone number of	
	Lighthouse Utilities Company, Inc.  Name of utility			
	(850) 227-7427		(850) 227-2115	
	Phone No.		Fax No.	
	P.O. BOX 428			
	Office street address			
	PORT ST. JOE	FLORIDA	32457	
	City	State	Zip Code	
	Mailing address if different from street address			
	Internet address if applicable			
	B) The name, address and telephone number of the person to contact concerning this application:			
	JARED WHITAKER, E.I.		(850) 522-0644	
	Name		Phone No.	
	470 HARRISON AVENUE	3		
	Street address			
	PANAMA CITY	FLORIDA	32401	
	City	State	Zip Code	

PSC/ECR 008-W (Rev. 2/91)

### PART II - NEED FOR SERVICE

### Exhibit II-A

Lighthouse Utilities Company, Inc. hereinafter referred to as "LUCI", is requesting an extension of its territory to include Section 24 and part of Section 13 of Township 8 South, Range 11 West, Gulf County, Florida. These areas will be more clearly defined later in this application. The reason for this extension is to enable LUCI to be prepared for the anticipated growth in said area. Presently, any water service in these areas would be a private well. The City of Port St. Joe is the only utility within a 4-mile radius.

Exhibit II-B

N/A

### Exhibit II-C

LUCI is in full compliance with the Gulf County Comprehensive Plan pertaining to the permitting, installation, and maintenance of its current distribution system as well as any proposed lines or projects.

S:\011.015 PSC Extension\DOCUMENTATION\PSC Application\PARTII.WPD

### PART III - SYSTEM INFORMATION

### Exhibit III-A.1

The proposed distribution system would consist of 6" or greater mains for delivering potable water to the proposed new service area.

### Exhibit III-A.2

LUCI presently has some 30 miles of 12", 10", 8", and 6" mains throughout its system. Its plants can presently pump and treat some 500,000 gallons per day. The average daily usage is around 250,000 gallons. As stated in Exhibit III-A.1, the proposed new distribution system would consist of lines that were at least 6" in diameter.

### Exhibit III-A.3

Presently LUCI has not applied for a general construction permit through the Florida Department of Environmental Protection.

### Exhibit III-A.4

The majority of the anticipated customers should consist of single family residences. Also, there may be a limited amount of duplexes and commercial establishments that would also be served.

### Exhibit III-A.5

N/A

### Exhibit III-A.6

See Attachment 1 - Copies of warranty deeds indicating ownership of LUCI's well sites.

S:\011.015 PSC Extension\DOCUMENTATION\PSC Application\PARTIII.WPD

### PART IV - FINANCIAL AND TECHNICAL INFORMATION

### Exhibit IV-A

Preble-Rish, Inc. has been the consulting engineer's for LUCI since 1994, our studies have shown that the facility can provide adequate service to the proposed extended service area. LUCI has an excellent track record of providing good service to its customers and is in excellent standing with FDEP. LUCI has both the technical and financial ability to furnish adequate and efficient service. Evidence of this will be found in the annual reports on file with the Florida Public Service Commission.

### Exhibit IV-B

The construction shall be paid in cash, stockholder loans, and/or the issuance of stock. There should be no adverse impact on LUCI capital structure.

### Exhibit IV-C

Order # 17914

### Exhibit IV-D

No impact anticipated.

S:\011.015 PSC Extension\DOCUMENTATION\PSC Application\PARTIV.WPD

### PART V - TERRITORY DESCRIPTION AND MAPS

Exhibit V-A, Territory Descriptions

Township 8 South, Range 11 West, Gulf County, Florida

Section 13

All fractional areas West of S.R. 30 (U.S. 98) from North Boundary Line of Section 24 to South Boundary line of Section 12. Excluding St. Joseph Bay.

Section 24

Entire Section

Exhibit V-B, Territory Maps

See Attachment 2 – Territory Maps

Exhibit V-C, System Maps

See Attachment 3 – System Map. The territory proposed to be added is primarily undeveloped. LUCI has some 6" water mains that would be extended as required for development in these proposed service areas.

S:\011.015 PSC Extension\DOCUMENTATION\PSC Application\PARTV.WPD

### PART VI - NOTICE OF ACTUAL APPLICATION

### Exhibit VI-A

See Attatchment 4 – Affidavit of legal notice and copies of legal notice

### Exhibit VI-B

This will be a late filed exhibit.

### Exhibit VI-C

This will be a late filed exhibit.

S:\011.015 PSC Extension\DOCUMENTATION\PSC Application\PARTVI.WPD

### **PART VII - FILING FEE**

Enclosed is a check for the filing fee in the amount of \$1000.00 for extension of water service.

S:\011.015 PSC Extension\DOCUMENTATION\PSC Application\PARTVII.WPD

### PART VIII - TARRIFF AND ANNUAL REPORTS

### Exhibit VIII-A

See Attachment 5 – Affidavit that the utility has tariffs and annual reports on file with the Commission.

### Exhibit VIII-B

See Attachment 6 – Original and two copies of proposed revisions to the utilities tariffs.

S:\011.015 PSC Extension\DOCUMENTATION\PSC Application\PARTVIII.WPD

### PART IX AFFIDAVIT

I William J. Rish, Jr. (applicant) do solemnly swear or affirm
that the facts stated in the forgoing application and all exhibits attached thereto are true and
correct and that said statements of fact thereto constitutes a complete statement of the matter to which it relates.
BY: Applicant's Signature
Applicant 3 Signature
William J. Rish, Jr.
Applicant's Name (Typed)
President
Applicant's Title *
Subscribed and sworn to before me this 21 day in the month of august
in the year of 2002 by William J. Rish Jr. who is personally known to me
in the year of <u>2002</u> by <u>Milliam 3. Hish 31.</u> who is personally known to the
or produced identification
Type of Identification Produced
Francon V. Kentro
Notary Public's Signature
SHANNON O. RENFRO MY COMMISSION # DD 062340 Shannon O. Renfro
EXPIRES: February 3, 2006 Bonded Thru Notary Public Underwritters  Print, Type or Stamp Commissioned
Name of Notary Public

<sup>\*</sup> If applicant is a corporation, the affidavit must be made by the president or other officer authorized by the by-laws of the corporation to act for it. If applicant is a partnership or association, a member of the organization authorized to make such affidavit shall execute same.

# ATTACHMENT 1 WARRANTY DEEDS

This Warranty Deed Made the

day of

May /6 A. D. 1985

Jerry Lewis and James Earl Faircloth, Trustees and L. Charles Hilton
hereinaster called the grantor to

LIGHTHOUSE UTILITIES, INC.

whose postoffice address is 1640 Powers Ferry Road, Bld. 21, Marietta, Ga. hereinaster called the grantee: 30067

(Wherever used herein the terms "grantor" and "grantee" include all the parties to this instrument and the heirs, legal representatives and assigns of individuals, and the successors and assigns of corporations)

wilnesself. That the grantor, for and in consideration of the sum of \$10.00--- and other valuable considerations, receipt whereof is hereby acknowledged, hereby grants, bargains, sells, aliens, remises, releases, conveys and confirms unto the grantee, all that certain land situate in GULF County, Florida, viz:

SEE EXHIBIT "A" attached hereto and made a part hereof by reference


Received \$ 33 75
For Excise Taxes due,
pursuant to Chapter 201, Laws of Florida,
Acts of 1961. /s/ Jerry Gates, Clerk Circuit Court
Guif County Florida

By Bully Klanel

Together with all the tenements, hereditaments and appurtenances thereto belonging or in anywise appertaining.

To Have and to Hold, the same in fee simple forever.

And the grantor hereby covenants with said grantee that the grantor is lawfully seized of said land in fee simple; that the grantor has good right and lawful authority to sell and convey said land; that the grantor hereby fully warrants the title to said land and will defend the same against the lawful claims of all persons whomsoever; and that said land is free of all encumbrances, except taxes accruing subsequent to December 31, 1984.



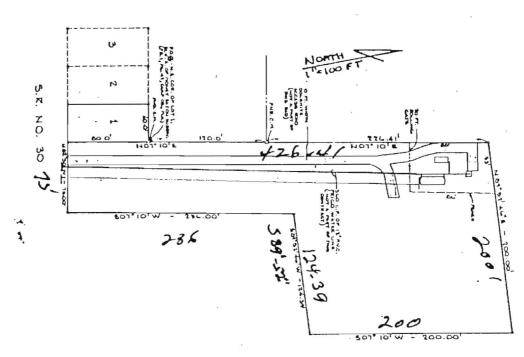


3837-A Killearn Court Tallahassee, FL 32303

## Brown & Associates Civil Engineers and Land Surveyors Inc.

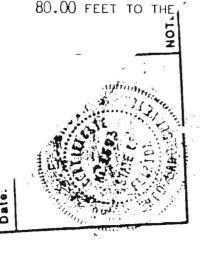
Telephone: (904) 893-1430

LEGAL DESCRIPTION OF A 1.32 ACRE TRACT OF LAND TO BE USED FOR THE CAPE SAN BLAS WATER WELL NO. 2 ICO LIGHTHOUSE UTILITIES INC.



### EXHIBIT "A"

BEGIN AT THE NORTHEAST CORNER OF LOT 1, BLOCK A OF MONEY BAYOU, A SUBDIVISION AS PER MAP OR PLAT THEREOF AS RECORDED IN P LAT BOOK 1, PAGE 49 OF THE PUBLIC RECORDS OF GULF COUNTY, FLORIDA, AND RUN THENCE NORTH 07 DEGREES 10 MINUTES EAST 120.00 FEET TO A CONCRETE MONUMENT THENCE CONTINUE NORTH 07 DEGREES 10 MINUTES EAST 226.41 FEET TO A POINT THENCE NORTH 89 DEGREES 52 MINUTES 46 SECONDS EAST 200.00 FEET TO A POINT THENCE SOUTH 07 DEGREES 10 MINUTES WEST 200.00 FEET TO A POINT THENCE SOUTH 89 DEGREES 52 MINUTES 46 SECONDS WEST 124.39 FEET TO A POINT THENCE SOUTH 07 DEGREES 10 MINUTES WEST 236.00 FEET TO A POINT ON THE NORTHERLY RIGHT OF WAY LINE OF SR# 30 THENCE CONTINUE ALONG SAID SR# 30 RIGHT OF WAY LINE ALONG A BEARING OF NORTH 82 DEGREES 50 MINUTES WEST FOR A DISTANCE OF 75.00 FEET THENCE LEAVING SAID SR# 30 RIGHT OF WAY LINE RUN ALONG THE EASTERLY PROPERTY LINE OF THE AFOREMENTIONED LOT NO. 1. BLOCK A OF THE MONEY PAYOR.



MANUF BY GENERAL OFFICE EQUIPMENT CO. TALLAHABBEE, FLA

This Warranty Deed Made the 24th day of August A. D. 1984 by Cape San Blas Water System Inc., a Florida Corporation,

hereinafter called the grantor, to

Lighthouse Utilities Company, a Florida corporation,

whose postoffice address is P.O. Box 87, Port St. Joe, Florida 32456, hereinafter called the grantee:

(Wherever used herein the terms "grantor" and "granter" include all the parties to this instrument and the heirs, legal representatives and assigns of individuals, and the successors and assigns of corporations)

Wilnesseth: That the grantor, for and in consideration of the sum of \$ 10.00 valuable considerations, receipt whereof is hereby acknowledged, hereby grants, bargains, sells, aliens, remises, releases, conveys and confirms unto the grantee, all that certain land situate in Gulf County, Florida, viz:

Beginning at the Point of Intersection of the North line of Government Lot 1, Fractional Section 23, Township 9 South Range 11 West,Gulf County, Florida, with the Easterly Rightof-Way line of County Road 30, said Point being West (assumed) 1141.29 feet from NE Corner of Said Government Lot 1; Thence East along said line for 193.90 feet; Thence S. O degrees 09 minutes 00 seconds W. 200.00 feet; Thence N 88 degrees 09 minutes 30 seconds W. 249.58 Feet to said Easterly Rightof-Way line; Thence N. 16 degrees 17 minutes 00 seconds E. along said Right-of-Way line 200 feet to the Point of Received 5337. For Excise Taxes due, Beginning.

Containing 1.00 acre, more or less.

pursuant to Chapter 201, Laws of Florida,

Acts of 1981. Is Jerry Gates, Clerk Circuit Court Guit County Figuida

meren Da

Together with all the tenements, hereditaments and appurtenances thereto belonging or in anywise apperlaining.

To Have and to Hold, the same in fee simple forever.

And the grantor hereby covenants with said grantee that the grantor is lawfully seized of said land in see simple; that the grantor has good right and lawful authority to sell and convey said land; that the grantor hereby fully warrants the title to said land and will defend the same against the lawful claims of all persons whomsoever; and that said land is free of all encumbrances, except taxes accruing subsequent 10 December 31, 1983.

# ATTACHMENT 2 TERRITORY MAPS

### **Docket 020912-WU**

Application for amendment of Certificate No. 491-W to add territory in Gulf County by Lighthouse Utilties Company, Inc.

### DN 08297-02

Lighthouse Utilities Company, Inc. (Whitaker) - Application for amendment of Cert No. 491-W to add territory in Gulf County. [CCA note: Maps forwarded to ECR.]

Note: Part of DN 08297-02, Attachments 2 [Territory Maps] and 3 [System Map] placed in SRC Box C00000031114.

### ATTACHMENT 3

### SYSTEM MAP

Maps Forwarded to ECR

### **Docket 020912-WU**

Application for amendment of Certificate No. 491-W to add territory in Gulf County by Lighthouse Utilties Company, Inc.

### DN 08297-02

Lighthouse Utilities Company, Inc. (Whitaker) - Application for amendment of Cert No. 491-W to add territory in Gulf County. [CCA note: Maps forwarded to ECR.]

Note: Part of DN 08297-02, Attachments 2 [Territory Maps] and 3 [System Map] placed in SRC Box C00000031114.

### ATTACHMENT 4

# AFFIDAVIT OF LEGAL NOTICE AND LEGAL NOTICE W/LIST OF AGENCIES NOTIFIED

## NOTICE OF APPLICATION FOR AMENDMENT OF CERTIFICATE FOR EXTENSION OF SERVICE AREA

(Section 367.045, Florida Statutes)

#### LEGAL NOTICE

Notice is hereby given on <u>August 16, 2002</u>, pursuant to Section 367.045, Florida Statutes, of the application of <u>Lighthouse Utilities Company</u>, <u>Inc.</u>, to amend its Water Certificate No. <u>491-W</u> to <u>add</u> territory in <u>Gulf County</u>, Florida as Follows:

Township 8 South, Range 11 West, Gulf County, Florida

### Section 13

All fractional areas West of S.R. 30 (U.S. 98) from North Boundary Line of Section 24 to South Boundary line of Section 12. Excluding St. Joseph Bay.

Section 24
Entire Section

Any objection to the said application must be made in writing and filed with the Director, Division of Records and Reporting, Florida Public Service Commission, 2540 Shumard Oak Boulevard, Tallahassee, Florida 32399-0850, within thirty (30) days from the date of this notice. At the same time, a copy of said objection should be mailed to the applicant whose address is set forth below. The objection must state the grounds for the objection with particularity.

Lighthouse Utilities Company, Inc. P.O. Box 428 Port St. Joe, FL 32457

### LIST OF WATER AND WASTEWATER UTILITIES IN GULF COUNTY

### (VALID FOR 60 DAYS) 06/25/2002-08/23/2002

### UTILITY NAME

**MANAGER** 

### GOVERNMENTAL AGENCIES

APALACHEE REGIONAL PLANNING COUNCIL 314 E. CENTRAL AVE., ROOM 119 BLOUNTSTOWN. FL 32424

CHAIRMAN, BOARD OF COUNTY COMMISSIONERS, GULF COUNTY 1000 FIFTH STREET PORT ST. JOE, FL 32456-1648

DEP NORTHWEST DISTRICT 160 GOVERNMENT CENTER PENSACOLA, FL 32501-5794

MAYOR, CITY OF PORT ST. JOE P. O. DRAWER A PORT ST. JOE, FL 32456

MAYOR, CITY OF WEWAHITCHKA P. O. BOX 966 WEWAHITCHKA, FL 32465-0966

N.W. FLORIDA WATER MANAGEMENT DISTRICT RT. 1 BOX 3100 HAVANA, FL 32333

### LIST OF WATER AND WASTEWATER UTILITIES IN GULF COUNTY

### (VALID FOR 60 DAYS) 06/25/2002-08/23/2002

UTILITY NAME MANAGER

### STATE OFFICIALS

STATE OF FLORIDA PUBLIC COUNSEL C/O THE HOUSE OF REPRESENTATIVES THE CAPITOL TALLAHASSEE. FL 32399-1300

DIVISION OF THE COMMISSION CLERK AND ADMINISTRATIVE SERVICES FLORIDA PUBLIC SERVICE COMMISSION 2540 SHUMARD OAK BOULEVARD TALLAHASSEE, FL 32399-0850

### LIST OF WATER AND WASTEWATER UTILITIES IN GULF COUNTY

### (VALID FOR 60 DAYS) 06/25/2002-08/23/2002

### UTILITY NAME

MANAGER

### GULF COUNTY

GULF AIRE PROPERTIES D/B/A GULF AIRE WASTEWATER TREATMENT (SU517)
P. 0. BOX 503
PORT ST. JOE. FL 32457-0503

IKE DUREN (850) 227-9875

LIGHTHOUSE UTILITIES COMPANY, INC. (WU533)
P. O. BOX 428
PORT ST. JOE, FL 32457-0428

WILLIAM J. RISH, JR. (850) 227-7427

### ATTACHMENT 5

# AFFIDAVIT THAT THE UTILITY HAS TARIFFS AND ANNUAL REPORTS ON FILE W/COMMISSION

### STATE OF FLORIDA

### COUNTY OF GULF

### **AFFIDAVIT**

On this day before me, the undersigned authority, personally appeared William J. Rish, Jr., who, first being duly cautioned and sworn deposes and says:

- 1. Affiant is the duly appointed and acting president of Lighthouse Utilities Company, Inc.;
- 2. All tarriffs and annual reports required by the Florida Public Service Commission for Lighthouse Utilities Company, Inc., are on file pursuant to applicable law.

FURTHER AFFIANT SAYETH NOT.

William J. Rish, Jr.

I hereby certify that on this day, before me, an officer duly authorized to administer oaths and take acknowledgments, personally appeared William J. Rish, Jr., known to me to be the person(s) described in and who executed the foregoing instrument, who acknowledged before me that he executed the same, that I relied upon the following form(s) of identification of the above-named person(s): He is personally known to me.

Witness my hand and official seal in the County and State last aforesaid this 15th day of August, 2002.



Notary Public

My Commission Expires:

### ATTACHMENT 6

# ORIGINAL AND TWO COPIES OF PROPOSED REVISIONS TO THE UTILIITES TARIFFS

### DESCRIPTION OF TERRITORY SERVED

### ORDER NO. PSC-93-1612-FOF-WU (CORRECTED).

### ORDER NO. PSC-97-0515-FOF-WU

### Township 8 South, Range 10 West

Sections 19, 30 & 31 Entire Sections

### Township 8 South, Range 11 West

Section 25 Entire Section

Sections 35 & 36 Entire Sections

### Township 9 South, Range 10 West

Section 14 Entire Section

Section 15 Entire Section less Indian Lagoon

Section 16 Entire Section

Section 17 Entire Section

Section 20 Entire Section less Indian Lagoon and the Gulf of Mexico

Section 21 Entire Section less Indian Lagoon and the Gulf of Mexico

Section 22 Entire Section less Indian Lagoon and the Gulf of Mexico

### Township 9 South, Range 11 West

Section 1 Entire Section

Section 2 Entire Section less St. Joseph Bay

### NAME OF COMPANY - LIGHT HOUSE UTILITIES COMPANY, INC.

#### WATER TARIFF

(Continued from Sheet No. 3.1)

### DESCRIPTION OF TERRITORY SERVED

### Township 8 South, Range 10 West

Sections 19, 30 & 31 Entire Sections

### Township 8 South, Range 11 West

Section 13

All fractional Sections West of S.R. 30A (U.S. 98) from North boundary line of section 24 to south boundary line of section 12. Excluding St. Joseph Bay.

Section 24 Entire Section

Sections 25, 35, & 36 Entire Sections

### Township 9 South, Range 10 West

Sections 14, 16, & 17 Entire Sections

Section 15

Entire Section less Indian Lagoon

Sections 20, 21 & 22

Entire Sections less Indian Lagoon and the Gulf of Mexico

### Township 9 South, Range 11 West

Section 1 Entire Section

Section 2

Entire Section Less St. Joseph Bay

William J. Rish, Jr. President

### NAME OF COMPANY - LIGHT HOUSE UTILITIES COMPANY, INC.

WATER TARIFF

(Continued from Sheet No. 3.1)

### **DESCRIPTION OF TERRITORY SERVED**

### Township 8 South, Range 10 West

Sections 19, 30 & 31 Entire Sections

### Township 8 South, Range 11 West

Section 13

All fractional Sections West of S.R. 30A (U.S. 98) from North boundary line of section 24 to south boundary line of section 12. Excluding St. Joseph Bay.

Section 24 Entire Section

Sections 25, 35, & 36 Entire Sections

### Township 9 South, Range 10 West

Sections 14, 16, & 17 Entire Sections

Section 15

Entire Section less Indian Lagoon

Sections 20, 21 & 22

Entire Sections less Indian Lagoon and the Gulf of Mexico

### Township 9 South, Range 11 West

Section 1 Entire Section

Section 2

Entire Section Less St. Joseph Bay

William J. Rish, Jr. President