LAW OFFICES

ROSE, SUNDSTROM & BENTLEY, LLP

2548 Blairstone Pines Drive Tallahassee, Florida 32301 ORIGINAL

(850) 877-6555 Fax (850) 656-4029 www.rsbattorneys.com

CENTRAL FLORIDA OFFICE
600 S. NORTH LAKE BLVD., SUITE 160
ALTAMONTE SPRINGS, FLORDA 32701
(407) 830-6331
FAX (407) 830-8522

CHRIS H. BENTLEY, P.A.
ROBERT C. BRANNAN
DAVID F. CHESTER
F. MARSHALL DETERDING
MARTIN S. FRIEDMAN, P.A.
JOHN R. JENKINS, P.A.
STEVEN T. MINDLIN, P.A.
DAREN L. SHIPPY
WILLIAM E. SUNDSTROM, P.A.
DIANE D. TREMOR, P.A.
JOHN L. WHARTON

ROBERT M. C. ROSE, OF COUNSEL WAYNE L. SCHIEFELBEIN, OF COUNSEL VALERIE L. LORD, OF COUNSEL (LICENSED IN TEXAS ONLY) March 14, 2003 VIA HAND DELIVERY

<u>RY</u>

Ms. Blanca Bayo Florida Public Service Commission 2540 Shumard Oak Boulevard Tallahassee, FL 32399-0850

Re:

Farmton Water Resources, LLC; Docket No. 021256-WU

Application for Original Certificate

Our File No. 36029.01

Dear Ms. Bayo:

Outlined below in accordance with the Commission staff's February 13, 2003 letter, are our responses to the issues raised therein. I have also attached various documents in order to comply with those requests. For ease of interpretation, I have restated the issues or questions raised by the staff before each response.

1. Notice to governments and utilities. Exhibit I to the application contained the affidavit of notice to governments and utilities in Volusia, Seminole, and Brevard Counties pursuant to Rule 25-30.030(5), Florida Administrative Code. However, the affidavit was not accompanied by a copy of the notice given. Subsequent to the filing of the application, an affidavit of an amended notice to governments and utilities was filed on January 24, 2003. While that affidavit was accompanied by a copy of the amended notice, it was not accompanied by a list of entities in Volusia, Seminole, and Brevard Counties. Instead, it was accompanied by a list of entities in Orange County which the affidavit indicated was not going to be noticed.

Please file a revised affidavit for Exhibit I which is accompanied by <u>both</u> a copy of the amended notice and a list of <u>all</u> entities receiving the amended notice.

RECEIVED & FILED

Response - Attached hereto is revised Exhibit "I" which includes an affidavit, a copy of the notice, and a list of those persons noticed under the provisions of Rule 25-30.030(5), Florida Administrative Code.

25 | 5 MAR 14 8

FPSC-BUREAU OF RECORDS

FPSC-COMMISSION CLERK

CAF CMP COM 3 CTR CTR ECR BRAPY GCL HOULEY OPC MMS SEC J

RWARDED

2. Notice to Customers. Exhibit K to the application contained the affidavit of the notice to customers and property owners pursuant to Rule 25-30.030(6), Florida Administrative Code. Subsequent to the filing of the application, an affidavit of an <u>amended</u> notice to customers and property owners was filed on January 24, 2003. Neither affidavit was accompanied by a copy of the notice nor a list of the customers and property owners receiving the notice.

Please file a revised affidavit for Exhibit K which is accompanied by <u>both</u> a copy of the amended notice and a list of entities receiving the notice.

<u>Response</u> - Attached is a copy of a revised Exhibit K, including an affidavit of noticing, a list of the property owners noticed and a copy of the notice sent to those property owners as per your request.

3. Newspaper Publication. Exhibit J to the application was to be a late-filed affidavit of the newspaper publication of the notice pursuant to Rule 25-30.030(7), Florida Administrative Code. While it is staff's understanding the notice was placed in separate newspapers for the respective counties, the Commission has not received the late-filed affidavits of the newspaper publications.

Please file the late-filed Exhibit J which includes affidavits from the newspapers in which the notice was published.

<u>Response</u> - Attached hereto as Late-Filed Exhibit "J" are the affidavits from the newspapers for the three counties noticed (Brevard, Volusia and Seminole), including a copy of the notice.

In addition, the legal description and representation of the territory proposed to be served by Farmton in Exhibits A, F, G, and H of the application are inconsistent. These inconsistencies will need to be resolved in order for staff to complete its evaluation of the utility's application. Specifically, the legal description of the proposed territory and the territory map must match exactly with respect to any excluded areas and to any portions of sections not included.

Response - Exhibit "A" included a legal description as Attachment "A" thereto. While that legal description is intended to describe the outer boundaries of the proposed territory, it includes references to plats and other recorded documents and as such, does not comply with the rule. This is the reason why Exhibit "H" was supplied in order to be an accurate description of the proposed territory in accordance with the rule. Exhibit "H" should be utilized for all purposes in order to comply

Ms. Blanca Bayo March 14, 2003 Page 3

with the rule and statute, and has been utilized for noticing.

However, by this letter we are hereby requesting a restrictive amendment to the territory outlined in our original application (Exhibit "H" and "G"). Specifically, Exhibit "H" did not describe any of the out parcels within the proposed territory that are not proposed for service. We have prepared a revised Exhibit "H" which we have attached seven copies of to this letter, which should replace that previously filed with the Commission. This description includes the same outer boundary description as the original Exhibit "H," but also excludes the out parcels which are shown on the new map included as revised Exhibit "G." I am also attaching seven copies of revised Exhibit "G," the map of the territory, which correctly corresponds in all respects with the description outlined in revised Exhibit "H."

X

I am also attaching two copies of the revised Exhibit "F" (tariffs) to reflect this restrictive amendment and the lesser territory as described in Exhibit "H."

We have attempted to correct the errors in the indices of the tariff as well, and exclude or note the inapplicable provisions of the tariff for Farmton.

We are currently working on the proposed service availability charges and policy for inclusion in the revised tariff and will submit those in the near future.

If you have any further questions in this regard or if you need any further information, please do not hesitate to contact me.

Sincerely,

ROSE, SUNDSTROM & BENTLEY

F. Marshall Deterding

For The Firm

FMD/tms

cc: Division of Economic Regulation (Brady, Rieger, Kaproth)

Office of the General Counsel (Holley, Rodan)

Patti Daniel

Ms. Barbara Goering

Mr. Earl Underhill

Mr. Glenn Storch

Mr. Chuck Drake

Mr. George Flint

miami\2bayo.Itr

AFFIDAVIT OF MAILING

STATE OF FLORIDA

COUNTY OF LEON

Before me, the undersigned authority, authorized to administer oaths and take acknowledgments, personally appeared TONYA M. SIMPSON who, after being duly sworn on oath, did depose on oath and say that she is the secretary of F. Marshall Deterding, attorney for Farmton Water Resources, LLC and that on January 24, 2003 she did send by regular mail, a copy of the amended notice attached hereto to each of the utilities, governmental bodies, agencies, or municipalities, in accordance with the list provided by the Florida Public Service Commission, which is also attached hereto. The territory is not within one mile of Orange County and as such the persons within the Orange County portion of that list have not been noticed.

FURTHER AFFIANT SAYETH NAUGHT.


Tonva M Simpson

Sworn to and subscribed before me this 24^{th} day of January, 2003, by Tonya M. Simpson who is personally known to me.

Print Name

NOTARY PUBLIC

My Commission Expires:







ENDED NOTICE OF APPLICATION FOF INITIAL CEK FICATE OF AUTHORIZATION FOR WATER CERTIFICATE January 24, 2003

Farmton Water Resources, LLC, 1625 Maytown Road Osteen, Florida 32764, pursuant to Section 367.045, Florida Statutes, hereby notices its intent to apply to the Florida Public Service Commission for a certificate to provide water service to all or part of the following described property in Volusia and Brevard Counties, Florida:

Township 18 South, Range 33 East, Volusia County, Florida

All of Sections 10, 11, 12, 13, and 14

The East ½ of Sections 15 and 22

All of Sections 23, 24, 25, 26, 27, 28, 31, 32, 33, 34, 35 and 36

Township 19 South, Range 33 East, Volusia County, Florida

All of Sections 1, 2, 3, 4, 5, 6, 7, 8, 9, 10, 11, 12, 13, 14, 15, 16, 17, 18, 19, 20, 21, 22, 23, 24, 25, 26, 27, 28, 29

Section 30 and the North 1/2 of Section 31, lying East of the St. Johns River

Sections 32, 33, 34 and 35 lying northerly of the railroad right-of-way

All of Section 36

Township 20 South, Range 33 East, Volusia County, Florida

All of Sections 1, 12, 13 and 24

Township 19 South, Range 34 East, Volusia County, Florida

All of sections 5, 6, 7, 8, 17, 18, 19, 20, 21, 28, 29, 30, 31, 32, and 33

Township 20 South, Range 34 East, Brevard County, Florida

All of Sections 4, 5, 6, 7, 8, 17, 18, 19 and 20

Together With:

Township 20 South, Range 34 East and Township 21 South, Range 34 East and Township 21 South, Range 33 East, Brevard County, Florida

All of Sections 6, 7, 8, 10, 11, 12, 13, 24, 25, 26, 27 and a portion of Section 37 of the plat of Indian River Park subdivision of the Bernardo Sequi Grant recorded in Plat Book 2, Page 33 of the Public Records of Brevard County, Florida being more particularly described as follows:

Beginning at the southeast corner of Section 20, Township 20 South, Range 34 East thence N78°15'40"E, a distance of 2,203.90 feet; thence \$18°04'14"E, a distance of 5,203.03 feet; thence \$78°28'51"W, a distance of 650.12 feet; thence \$18°04'14"E, a distance of 650.06 feet; thence \$78°28'51"W, a distance of 1,300.24 feet; thence \$18°04'14"E, a distance of 650.06 feet; thence \$78°28'51"W, a distance of 1,300.24 feet; thence \$18°04'14"E, a distance of 5,850.53 feet; thence \$78°28'51"W, a distance of 1,300.24 feet; thence \$18°04'14"E, a distance of 650.06 feet; thence \$78°28'51"W, a distance of 1,300.24 feet; thence \$18°04'14"E, a distance of 1,300.12 feet; thence \$78°28'51"W, a distance of 1,300.24 feet; thence \$18°04'14"E, a distance of 650.06 feet; thence \$78°28'51"E, a distance of 2,600.48 feet; thence \$18°04'14"E, a distance of 650.06 feet; thence \$78°28'51"W, a distance of 21,437.63 feet; thence \$18°04'14"E, a distance of 3,351.19 feet; thence \$89°42'37"E, a distance of 4,129.52 feet; thence \$18°04'14"E, a distance of 5,354.01 feet; thence \$18°04'14"E, a distance of 5,354.01 feet; thence \$18°04'14"E, a distance of 5,355.95 feet; thence \$18°04'14"E, a distance of 2,576.62 feet; thence \$18°04'14"E, a distance of 5,354.01 feet; thence \$18°04'14"E, a distance of 5,355.95 feet; thence \$18°04'14"E, a distance of 2,576.62 feet; thence \$18°04'14"E, a distance of 5,355.95 feet; thence \$18°04'14"E, a distance of 2,576.62 feet; thence \$18°04'14"E, a distance of 5,355.95 feet; thence \$18°04'14"E, a distance of 2,576.62 feet; thence \$18°04'1

Any objection to the said application must be made in writing and filed with the Director, Division of the Commission Clerk and Administrative Services, Florida Public Service Commission, 2540 Shumard Oak Boulevard, Tallahassee, Florida 32399-0850, within thirty (30) days from the date of the mailed notice or published notice, whichever is later. At the same time, a copy of said objection should be mailed to the applicant whose address is set forth below. The objection must state the grounds for the objection with particularity.

F. Marshall Deterding, Esquire Rose, Sundstrom & Bentley 2548 Blairstone Pines Drive Tallahassee, Florida 32301

(VALID FOR 60 DAYS) 12/16/2002-02/13/2003

UTILITY NAME

MANAGER

VOLUSIA COUNTY

FLORIDA WATER SERVICES CORPORATION (WS548)
P. O. BOX 609520

ORLANDO, FL 32860-9520

NORTH PENINSULA UTILITIES CORPORATION (SU615)
P. O. BOX 2803
ORMOND BEACH, FL 32175-2803

PLANTATION BAY UTILITY CO. (WS479) 100 PLANTATION BAY DRIVE ORMOND BEACH, FL 32174

TERRA MAR VILLAGE UTILITIES, INC. (WS748) 4383 SOUTH U.S. 1 EDGEWATER, FL 32141-7346

TYMBER CREEK UTILITIES (WS246) 1951 WEST GRANADA BLVD. ORMOND BEACH, FL 32174-6740 CARLYN KOWALSKY (407) 598-4297

(407) 598-4297

ROBERT HILLMAN (904) 441-7528 OR -6286

(301) (11 1020 dit 0100

DOUG ROSS (386) 437-9185

FRANK J. UDDO (386) 345-3662

STEVE P. SHIRAH (386) 677-5702

(VALID FOR 60 DAYS) 12/16/2002-02/13/2003

<u>UTILITY_NAME</u> <u>MANAGER</u>

GOVERNMENTAL AGENCIES

COUNTY MANAGER/CLERK, VOLUSIA COUNTY 123 WEST INDIANA AVENUE DELAND, FL 32720-4612

DEP CENTRAL DISTRICT 3319 MAGUIRE BLVD., SUITE 232 ORLANDO. FL 32803-3767

EAST CENTRAL FLORIDA PLANNING COUNCIL 1011 WYMORE ROAD, SUITE 105 WINTER PARK, FL 32789

MAYOR, CITY OF DAYTONA BEACH P. O. BOX 2451 DAYTONA BEACH, FL 32115-2451

MAYOR, CITY OF DAYTONA BEACH SHORES 3050 SOUTH ATLANTIC AVENUE DAYTONA BEACH SHORES, FL 32118-6159

MAYOR, CITY OF DELAND P. O. BOX 449 DELAND, FL 32721-0449

MAYOR, CITY OF DELTONA
DELTONA MUNICIPAL COMPLEX
2345 PROVIDENCE BLVD.
DELTONA, FL 32725-1806

MAYOR, CITY OF EDGEWATER P. O. BOX 100 EDGEWATER. FL 32132-0100

(VALID FOR 60 DAYS) 12/16/2002-02/13/2003

UTILITY NAME

MANAGER

MAYOR. CITY OF HOLLY HILL 1065 RIDGEWOOD AVENUE HOLLY HILL, FL 32117-2898

MAYOR. CITY OF LAKE HELEN P. O. BOX 39 LAKE HELEN, FL 32744-0039

MAYOR, CITY OF NEW SMYRNA BEACH 210 SAMS AVENUE NEW SMYRNA BEACH, FL 32168-7040

MAYOR. CITY OF OAK HILL 234 SOUTH U.S. HIGHWAY 1 OAK HILL. FL 32759-9647

MAYOR, CITY OF ORMOND BEACH P. O. BOX 277 ORMOND BEACH, FL 32175-0277

MAYOR, CITY OF PORT ORANGE 1000 CITY CENTER CIRCLE PORT ORANGE, FL 32119-9619

MAYOR, CITY OF SOUTH DAYTONA P. O. BOX 214960 SOUTH DAYTONA, FL 32121

MAYOR, TOWN OF ORANGE CITY 205 EAST GRAVES AVENUE ORANGE CITY. FL 32763-5213

MAYOR, TOWN OF PIERSON P. O. BOX 527 PIERSON, FL 32180-0527

(VALID FOR 60 DAYS) 12/16/2002-02/13/2003

UTILITY NAME

MANAGER

MAYOR, TOWN OF PONCE INLET 4680 SOUTH PENINSULA DRIVE PONCE INLET, FL 32019

ST.JOHNS RIVER WTR MANAGEMENT DISTRICT P.O. BOX 1429
PALATKA, FL 32178-1429

STATE OFFICIALS

STATE OF FLORIDA PUBLIC COUNSEL C/O THE HOUSE OF REPRESENTATIVES THE CAPITOL TALLAHASSEE. FL 32399-1300

DIVISION OF THE COMMISSION CLERK AND ADMINISTRATIVE SERVICES FLORIDA PUBLIC SERVICE COMMISSION 2540 SHUMARD OAK BOULEVARD TALLAHASSEE, FL 32399-0850

(VALID FOR 60 DAYS) 12/16/2002-02/13/2003

UTILITY NAME MANAGER

SEMINOLE COUNTY

ALAFAYA UTILITIES, INC. (SU445) DONALD RASMUSSEN % UTILITIES, INC. OF FLORIDA (407) 869-1919 200 WEATHERSFIELD AVENUE ALTAMONTE SPRINGS, FL 32714-4099 CWS COMMUNITIES LP D/B/A PALM VALLEY (WS832) SANDRA SEYFFART 3700 PALM VALLEY CIRCLE (407) 365-6651 OVIEDO, FL 32765-4904 FLORIDA WATER SERVICES CORPORATION (WS230) CARLYN KOWALSKY P. O. BOX 609520 (407) 598-4297 ORLANDO, FL 32860-9520 SANLANDO UTILITIES CORPORATION (WS397) CARL WENZ % UTILITIES, INC. (847) 498-6440 2335 SANDERS ROAD NORTHBROOK, IL 60062-6196 UTILITIES, INC. OF FLORIDA (WS251) DONALD RASMUSSEN 200 WEATHERSFIELD AVENUE (407) 869-1919 ALTAMONTE SPRINGS, FL 32714-4099 UTILITIES, INC OF LONGWOOD (SU761) CARL J. WENZ 200 WEATHERSFIELD AVENUE (847) 498-6440

ALTAMONTE SPRINGS, FL 32714-4099

(VALID FOR 60 DAYS) 12/16/2002-02/13/2003

UTILITY NAME MANAGER

GOVERNMENTAL AGENCIES

CITY MANAGER, CITY OF CASSELBERRY 95 TRIPLET LAKE DRIVE CASSELBERRY, FL 32707-3399

CLERK, BOARD OF COUNTY COMMISSIONERS, SEMINOLE COUNTY P. O. DRAWER C SANFORD, FL 32772-0659

DEP CENTRAL DISTRICT 3319 MAGUIRE BLVD., SUITE 232 ORLANDO, FL 32803-3767

EAST CENTRAL FLORIDA PLANNING COUNCIL 1011 WYMORE ROAD, SUITE 105 WINTER PARK, FL 32789

MAYOR, CITY OF ALTAMONTE SPRINGS 225 NEWBURYPORT AVENUE ALTAMONTE SPRINGS. FL 32701-3642

MAYOR, CITY OF LAKE MARY P. O. BOX 950700 LAKE MARY, FL 32746-0700

MAYOR, CITY OF LONGWOOD 175 WEST WARREN AVENUE LONGWOOD, FL 32750-4107

MAYOR, CITY OF OVIEDO 400 ALEXANDRIA BLVD. OVIEDO, FL 32765-6770

MAYOR, CITY OF SANFORD P. O BOX 1788 SANFORD, FL 32772-1788

(VALID FOR 60 DAYS) 12/16/2002-02/13/2003

UTILITY NAME

MANAGER

MAYOR, CITY OF WINTER SPRINGS 1126 EAST S. R. 434 WINTER SPRINGS, FL 32708-2715

ST.JOHNS RIVER WTR MANAGEMENT DISTRICT P.O. BOX 1429 PALATKA, FL 32178-1429

STATE OFFICIALS

STATE OF FLORIDA PUBLIC COUNSEL C/O THE HOUSE OF REPRESENTATIVES THE CAPITOL TALLAHASSEE, FL 32399-1300

DIVISION OF THE COMMISSION CLERK AND ADMINISTRATIVE SERVICES FLORIDA PUBLIC SERVICE COMMISSION 2540 SHUMARD OAK BOULEVARD TALLAHASSEE, FL 32399-0850

(VALID FOR 60 DAYS) 12/16/2002-02/13/2003

UTILITY NAME MANAGER

BREVARD COUNTY

BURKIM ENTERPRISES. INC. (WS842) 2340 N.E. DIXIE HIGHWAY JENSEN BEACH, FL 34957-5952	KEITH A. BURGE (772) 334-4557
COLONY PARK UTILITIES, INC. (SU288) 1447 NEWFOUND HARBOR DRIVE MERRITT ISLAND, FL 32952-2854	LENORE WARREN (407) 453-1400
EAST CENTRAL FLORIDA SERVICES, INC. (WU643) 4550 DEER PARK ROAD ST. CLOUD. FL 34773	JAMES B. PAYNE (407) 957-6744
FLORIDA WATER SERVICES CORPORATION (WU561) P. O. BOX 609520 ORLANDO, FL 32860-9520	CARLYN KOWALSKY (407) 598-4297
NORTHGATE PROPERTIES, INC. (WS172) 3277 FIRST AVENUE MIMS, FL 32754-3134	LESTER GROOMS (386) 428-0094
PINE LAKE MOBILE HOME ESTATES, INC (SU698) 2505 EBER BLVD. MELBOURNE, FL 32904-8848	MARY DARRELL (407) 723-2754 OR -2125
SAN SEBASTIAN WATER, LLC (WU388) 7900 FOX CREEK TRAIL FRANKTOWN, CO 80116-9670	WILLIAM F. MCCAIN (561) 770-1093
SERVICE MANAGEMENT SYSTEMS, INC. (WS571) 235 HAMMOCK SHORE DRIVE	JAMES BATES (321) 723-2522

MELBOURNE BEACH. FL 32951-3941

(VALID FOR 60 DAYS) 12/16/2002-02/13/2003

UTILITY NAME

MANAGER

GOVERNMENTAL AGENCIES

CLERK, BOARD OF COUNTY COMMISSIONERS, BREVARD COUNTY P. O. BOX 999
TITUSVILLE, FL 32781-0999

DEP CENTRAL DISTRICT 3319 MAGUIRE BLVD., SUITE 232 ORLANDO, FL 32803-3767

EAST CENTRAL FLORIDA PLANNING COUNCIL 1011 WYMORE ROAD, SUITE 105 WINTER PARK, FL 32789

MAYOR, CITY OF CAPE CANAVERAL P. O. BOX 326 CAPE CANAVERAL, FL 32920-0326

MAYOR, CITY OF COCOA P. O. BOX 1750 COCOA, FL 32923-1750

MAYOR, CITY OF COCOA BEACH UTILITIES DIRECTOR P. O BOX 322430 COCOA BEACH, FL 32932-2430

MAYOR, CITY OF INDIAN HARBOUR BEACH 2055 SOUTH PATRICK DRIVE INDIAN HARBOUR BEACH, FL 32937-4447

MAYOR, CITY OF MELBOURNE 900 EAST STRAWBRIDGE AVENUE MELBOURNE, FL 32901-4739

(VALID FOR 60 DAYS) 12/16/2002-02/13/2003

UTILITY NAME

MANAGER

MAYOR, CITY OF PALM BAY 120 MALABAR ROAD, S.E. PALM BAY, FL 32907-3009

MAYOR, CITY OF ROCKLEDGE P. O. BOX 488 ROCKLEDGE, FL 32955

MAYOR, CITY OF SATELLITE BEACH 565 CASSIA BLVD SATELLITE BEACH, FL 32937-3197

MAYOR, CITY OF TITUSVILLE P. O. BOX 2806 TITUSVILLE, FL 32781-2806

MAYOR, CITY OF WEST MELBOURNE 2285 MINTON ROAD WEST MELBOURNE, FL 32904-4916

MAYOR, TOWN OF INDIALANTIC 216 FIFTH AVENUE INDIALANTIC, FL 32903-3199

MAYOR. TOWN OF MALABAR 2725 MALABAR ROAD MALABAR, FL 32950-1427

MAYOR, TOWN OF MELBOURNE BEACH 507 OCEAN AVENUE MELBOURNE BEACH, FL 32951-2523

MAYOR, TOWN OF MELBOURNE VILLAGE 555 HAMMOCK ROAD MELBOURNE VILLAGE, FL 32904-2513

(VALID FOR 60 DAYS) 12/16/2002-02/13/2003

UTILITY NAME

MANAGER

MAYOR, TOWN OF PALM SHORES 151 PALM CIRCLE PALM SHORES, FL 32940-7209

ST.JOHNS RIVER WTR.MANAGEMENT DISTRICT P.O. BOX 1429
PALATKA, FL 32178-1429

STATE OFFICIALS

STATE OF FLORIDA PUBLIC COUNSEL C/O THE HOUSE OF REPRESENTATIVES THE CAPITOL TALLAHASSEE. FL 32399-1300

DIVISION OF THE COMMISSION CLERK AND ADMINISTRATIVE SERVICES FLORIDA PUBLIC SERVICE COMMISSION 2540 SHUMARD OAK BOULEVARD . TALLAHASSEE, FL 32399-0850

Original Certificate Notice

AFFIDAVIT

I, Tonya Simpson, assistant to F. Marshall Deterding, attorney for Farmton Water Resources, LLC, do hereby certify and swear that I have mailed the <u>Amended</u> Notice to all the customers of the Utility and property owners within the territory affected by the proposed extension on this 24th day of January, 2003, in accordance with the requirements of PSC Rule 25-30.030, Florida Administrative Code.

Tonya Simpson

STATE OF FLORIDA
COUNTY OF Lenn

The foregoing instrument was acknowledged before me this $24^{\rm th}$ day of January, 2003 by Tonya Simpson, who is personally known to me.

Print Name

Notary Public

State of Florida at Large

My Commission Expires:



Marie Elena Bramblett MY COMMISSION # CC809784 EXPIRES March 30, 2003 BONDED THRU TROY FAIN INSURANCE, INC

MARCHAIN



INITIAL CE: FICATE OF AUTHORIZATION FOR WATL. CERTIFICATE January 24, 2003

Farmton Water Resources, LLC, 1625 Maytown Road Osteen, Florida 32764, pursuant to Section 367.045, Florida Statutes, hereby notices its intent to apply to the Florida Public Service Commission for a certificate to provide water service to all or part of the following described property in Volusia and Brevard Counties, Florida:

Township 18 South, Range 33 East, Volusia County, Florida

All of Sections 10, 11, 12, 13, and 14

The East 1/2 of Sections 15 and 22

All of Sections 23, 24, 25, 26, 27, 28, 31, 32, 33, 34, 35 and 36

Township 19 South, Range 33 East, Volusia County, Florida

All of Sections 1, 2, 3, 4, 5, 6, 7, 8, 9, 10, 11, 12, 13, 14, 15, 16, 17, 18, 19, 20, 21, 22, 23, 24, 25, 26, 27, 28, 29

Section 30 and the North 1/2 of Section 31, lying East of the St. Johns River

Sections 32, 33, 34 and 35 lying northerly of the railroad right-of-way

All of Section 36

Township 20 South, Range 33 East, Volusia County, Florida

All of Sections 1, 12, 13 and 24

Township 19 South, Range 34 East, Volusia County, Florida

All of sections 5, 6, 7, 8, 17, 18, 19, 20, 21, 28, 29, 30, 31, 32, and 33

Township 20 South, Range 34 East, Brevard County, Florida

All of Sections 4, 5, 6, 7, 8, 17, 18, 19 and 20

Together With:

Township 20 South, Range 34 East and Township 21 South, Range 34 East and Township 21 South, Range 33 East, Brevard County, Florida

All of Sections 6, 7, 8, 10, 11, 12, 13, 24, 25, 26, 27 and a portion of Section 37 of the plat of Indian River Park subdivision of the Bernardo Sequi Grant recorded in Plat Book 2, Page 33 of the Public Records of Brevard County, Florida being more particularly described as follows:

Beginning at the southeast corner of Section 20, Township 20 South, Range 34 East thence N78°15'40"E, a distance of 2,203.90 feet; thence \$18°04'14"E, a distance of 5,203.03 feet; thence \$78°28'51"W, a distance of 650.12 feet; thence \$18°04'14"E, a distance of 650.06 feet; thence \$78°28'51"E, a distance of 650.12 feet; thence \$18°04'14"E, a distance of 650.06 feet; thence \$78°28'51"W, a distance of 1,300.24 feet; thence \$18°04'14"E, a distance of 5,850.53 feet; thence \$78°28'51"W, a distance of 1,300.24 feet; thence \$18°04'14"E, a distance of 650.06 feet; thence \$78°28'51"W, a distance of 1,300.24 feet; thence \$18°04'14"E, a distance of 1,300.12 feet; thence \$78°28'51"W, a distance of 1,300.24 feet; thence \$18°04'14"E, a distance of 650.06 feet; thence \$78°28'51"E, a distance of 2,600.48 feet; thence \$18°04'14"E, a distance of 650.06 feet; thence \$78°28'51"W, a distance of 2,437.63 feet; thence \$18°04'14"E, a distance of 3,351.19 feet; thence \$89°42'37"E, a distance of 4,129.52 feet; thence \$00°57'50"W, a distance of 5,354.01 feet; thence \$01°00'59"W, a distance of 5,235.95 feet; thence \$01°22'29"W a distance of 2,576.62 feet; thence \$15'40"E, a distance of 10,900.37 feet to the point of beginning.

Any objection to the said application must be made in writing and filed with the Director, Division of the Commission Clerk and Administrative Services, Florida Public Service Commission, 2540 Shumard Oak Boulevard, Tallahassee, Florida 32399-0850, within thirty (30) days from the date of the mailed notice or published notice, whichever is later. At the same time, a copy of said objection should be mailed to the applicant whose address is set forth below. The objection must state the grounds for the objection with particularity.

Customers Noticed

Mr. Earl Underhill Miami Corporation 1625 Maytown Road Osteen, Florida 32764

FEC RR CO 1 Malaga Street St. Augustine, FL 32084

Urlando Sentine

Published Daily

State of Florida COUNTY OF ORANGE

Before the undersigned author	rity personally appeared_	DEBORAH TONEY
that he/she is the Legal Adverti	de Deservation (1)	, who on oath says
that he/she is the Legal Adverti	sing Representative of (Offando Sentinel, a daily
newspaper published at		County Florida:
that the attached copy of advertis	ement being a AMEA	IDED MOTTEE OF
that the attached copy of advertis in the matter of WATER C	ERTIFICATE	10-3-110-114-C-VI
in the BREVARD		Court,
was published in said newspaper	in the issue; of 11/30	/03
	-	
Affiant further says that the sa	aid Orlando Sentinel is a	newspaper published at
COCOA		, in said
COCOA BREVARD and that the said newspaper h		County, Florida,
and that the said newspaper h	ias heretofore been co	ntinuously published in
said <u>BREVARD</u> each Week Day and has been (County, Florida,
office in <u>COCOA</u> BREVARD		in said
for a period of one year next	preceding the first publ	County, Florida,
copy of advertisement; and af	fiant further says that h	ne/she has neither naid
nor promised any person,	firm or corporation	any discount rebate
commission or refund for the	purpose of securing	this advertisement for
publication in the said newspa	ıper. 🧷	
	Llea	~ O~
The foregoing instrument was	acknowledged before	me this 20 day of
	-	
	L, by <u>DEBORAH T</u>	
who is personally known to me		
	Sinda N	redocurates
(CEAL)	OF HUSAN	00000
(SEAL)		BRIDGEWATER
	# 1 77(M)()	m Exp. 5/29/05
		N 14 029 633
	t Persons	illy Known [] Other I.D.

AMENDED NOTICE OF APPLICATION FOR AN INITIAL CERTIFICATE OF AUTHOR FOR TOR WATER CARTIFICATE WATER CARTIFICATE

Farmton Water Resources, L.C., 1625. Maytown Road Ostean, Florido 32764, pursuant to Section 367,045. Florida Statutes, hereby notices its intent to apply to the Florida Public Service. Commission for a certificate to provide water service to div or part of the following described property in Volusia and Brevard Counties, Florida:

Township 18 South, Range 33 East, Volusia County, Florida All of Sections 10, 11, 12, 13,

and 14 The East 1/2 of Sections 15 and 22 All of Sections 23, 24, 25, 26, 27, 28, 31, 32, 33, 34, 35 and

Any objection to the sald application must be made inwriting and filed with the Director, Division of the Commission Clerk and Administrative Services, Florida 1920 (Commission) 2540 Shumard Oak, Boulevard, Tallahasse, Florida 3239-0850, within thirty (30) days from the date of the mailed notice or published notice, whicheven is tater. At the same time, a copy of sald objection should be mailed to the applicant whose address is set forth below. The objection must state the grounds for the objection with particularity.

F. Marshall Deterding, Esquire Rose, Sundstrom & Bent-1ey 2548 Blairstone Pines Drive Tallahassee, Florida, 32301 BRE4868287 JAN.30,2003

Orlando

Published Daily

State of Florida S.S.

Before the undersigned authority personally appeared <u>DEBORAH M. TONEY</u>
that he/she is the Legal Advertising Representative of Orlando Sentinel, a daily newspaper published at
that the attached copy of advertisement, being a AMENDED NOTICE in the matter of WATER CERTIFICATE
in the <u>VOLUSTA</u> Court, was published in said newspaper in the issue; of <u>02/02/03</u>
Affiant further says that the said Orlando Sentinel is a newspaper published at DELAND, in said VOLUSTACounty, Florida,
and that the said newspaper has heretofore been continuously published in said YOLUSIA County, Florida, each Week Day and has been entered as second-class mail matter at the post
office inin saidin Said
for a period of one year next preceding the first publication of the attached copy of advertisement; and affiant further says that he/she has neither paid nor promised any person, firm or corporation any discount, rebate, commission or refund for the purpose of securing this advertisement for publication in the said newspaper.
The foregoing instrument was acknowledged before me this 27 day of FEB., 20 03, by DEBORAH TONEY
who is personally known to me and who did take an oath
(SEAL) BEVERLY C. SIMMONS My Comm Exp. 3/1 05

[] Personally Know

Other I D.

AMENDED NOTICE OF APPLICATION FOR AN INITIAL CERTIFICATE OF AUTHOR IZATION FOR WATER CERTIFICATE January 24, 2003

Farmton Water Resources, LLC, 1625 Maytown Road Osteen, Florida 32744, pursuant to Section 367,045, Florida Statutes, hereby notices its intent to apply to the Florida Public Service Commission for a certificate to provide Water service to all or part of the following described property in Volusia and Brevard Countles, Florida:

Township 18 South, Range 33 East, Volusia County, Florida All of Sections 30, 11, 12, 13,

28'51" W; a distance or 650,12 feet; thence S; 18"04'14" E; a distance of 650,06 feet; thence S; 18"04'14" E; a distance of 650,12 feet; thence S; 18"04'14" E; a distance of 650,06 creet; thence S; 18"04'14" E; a distance of 1,300,24 feet; thence S; 18"04'14" E; a distance of 1,300,24 feet; thence S; 18"04'14" E; a distance of 1,300,24 feet; thence S; 18"04'14" E; a distance of 1,300,24 feet; thence S; 18"04'14" E; a distance of 1,300,12 feet; thence S; 18"04'14" E; a distance of 1,300,12 feet; thence S; 18"04'14" E; a distance of 1,300,12 feet; thence S; 18"04'14" E; a distance of 1,300,12 feet; thence S; 18"04'14" E; a distance of 1,300,12 feet; thence S; 18"04'14" E; a distance of 650,06 feet; thence S; 18"04'14" E; a distance of 2,600,46 feet; thence S; 18"04'14" E; a distance of 650,06 feet; thence S; 18"04'14" E; a distance of 650,06 feet; thence S; 18"04'14" E; a distance of 650,06 feet; thence S; 18"04'14" E; a distance of 650,06 feet; thence of 1,300,45 feet; thence of 1,3

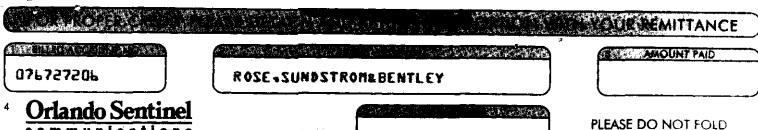
650,06 'teet; thence
S78°28'51" W, a distance of
21,437.63 feet; thence N
09°25'57" W, a distance of
3.351.19 feet; thence N
689°42'37" E, a distance of
4.129.52 feet; thence N
00°57'50" W, a distance of
5.354.01 feet; thence N
01°00'59" W, a distance of
5.235.95 feet; thence N
01°92'29" W a distance of
2.576.62 feet; thence N
78°15'40" E, a distance of
10,900.37 feet to the point of
beginning.

Any objection to the said application must be made in writing and filled with the Director, Division, of the Commission Cierk and Administrative Services, Fiorida Public Service Commission, 2540 Shumard Ook Boulevard, Tallahassee, Florida 32399-0830, within

thirty (30) days from the date of the mailed notice or published notice, whichever is later. At the same time, a copy of said objection should be mailed to the applicant whose address is set forthbelow. The objection must state the grounds for the objection with particularity.

F. Marshall Deterding. Rose, Syndstrom & Bent-ley 2548 Blairstone Pines Drive Tallahassee, Florida

VOL4868293 FEB, 2/2003



communications P.O. BOX 804865 CHICAGO, ILLINOIS 60680-4110 LEGAL ADVERTISING

ED\50\50 309173001 FEB - 5 2009

PLEASE DO NOT FOLD OR STAPLE THIS PORTION

9000000007672720630917300100000037190000000076727206389173001000003719

INVOICE

FOR BILLING QUESTIONS 435-1232

			146.0	AMOUNT DUE
10E17PEP7*0MED\50	JOVJ TJANG TO SOLVEN DEGREEN AS L CPS64640112	12.351275	2.76	35.19
	LEGAL AFFIDAVIT			2-00
	AMOUNT BUE			37-19

ROSE-SUNDSTROP	REENTLEY	
ZS48 BLAIRSTON	E PINES DR	323015925
035353505	02/02/03	PS

communications

publisher of ORLÁNDO SENTINEL 633 NORTH ORANGE AVENUE ORLANDO, FLORIDA 32801 LEGAL ADVERTISING

rlando

Published Daily

State of Florida COUNTY OF ORANGE

Refore the undersigned authority personally appeared

Boloro ino unabloignoù datrem,	, who on oath says
hat he/she is the Legal Advertisinewspaper published at	ng Representative of Orlando Sentinel, a daily
REMINOLE	County, Florida;
hat the attached copy of advertiser n the matter of WATER CE	MONTE SPRINGS in County, Florida; nent, being a RT1FICATE OF
n the SEMINOLE	Court,
was published in said newspaper in	the issue; of _01_/30/03
Affiant further says that the said	d Orlando Sentinel is a newspaper published at, in said
	0 1 51 1
and that the said newspaper ha	s heretofore been continuously published in
said SEMINOLE	County, Florida, tered as second-class mail matter at the post
each Week Day and has been er	itered as second-class mail matter at the post
office in <u>ALTAMONTE SPRI</u>	NGSin said
SEMINOLE	County, Florida, eceding the first publication of the attached
for a period of one year next pr	ant further says that he/she has neither paid
nor promised any person fi	rm or corporation any discount, rebate,
commission or refund for the	purpose of securing this advertisement for
publication in the said newspap	er.
	Lind
The foregoing instrument was a	cknowledged before me this 30 day of
JAN. 20_03	, by <u>DEBORAH TONEY</u> ,
who is personally known to me,	and/who did take An oath.
	Vindo Bridgewater
(SEAL)	LINDA L. BRIDGOVATER
(, ,	My Comm Exp. 3/29/05
	No DD 029633
	The Carlotte Control of the Control
	I Fersonally Known I Other I.D.

DEBORAH TONEY

AMENDED NOTICE OF APPLICATION FOR AN INITIAL CERTIFICATE OF AUTHOR ZATION FOR WATER CERTIFICATE January 24, 2003

January 24, 2003

Farmon Water Resources,
LLC, 1625 Maytown Road
Osteen, Florida 32744, pursuant to Section 367.045,
Florida Statutes, hereby notices its intent to apply to
the Florida Public Service,
Commission for a certificate
to provide water service to
all or part of the following
described property in Volusia and Brevard Courlies,
Florida;
Township 18 South, Range

Township 18 South, Range 33 East, Volusia County, Florida All of Sections 10, 11, 12, 13, and 14 The East 1/2 of Sections 15 and 2

and 14: 1.7. dt Sections 15
and 22
All of Sections 24: 24, 25, 26;
27, 28, 31, 32, 33, 34, 35 and
36
and 25
Township 19 South Range
33 East, Volusia County/
Florida
All of Sections 1, 2, 3, 4, 5, 6, 7, 8, 9, 10, 11, 12, 13,
14, 15, 16; 17, 18, 19, 20, 21;
22, 23, 24, 24, 25, 26, 27, 28, 29
Section 30 and the North, 1/2
of Section 31, lying East of
the St. Johns River
Sections 22, 33, 24 and 35. Iving northerly of the railroad
right-of-way
All of Section 36
Township 20, South, Range
31, East, Volusia County,
Florida
All of Sections 1, 12, 13 and
24
Township 19 South, Range
34 East, Volusia County,
Florida
All of sections 5, 6, 7, 8, 17,
Is, 19, 20, 21.

Florida
All of sections 5, 6, 7, 8, 17, 18, 19, 20, 21, 28, 29, 30, 31, 32, and 33
Township 20 South, Range 34 East, Brevard County, Florida
All of Sections 4, 5, 6, 7, 8, 17, 18, 19 and 20
Together With:

Besinhins of the southeast corner of Section 20, fewn-ship 20 South, Rande 34 East, thence 50, 1804-141E, a distance of 5.203, 08 feet; thence 5.1804-141E, a distance of 650, 12 feet; thence 5.1804-141E, a distance of 1.300, 24 feet; thence 5.1804-141E, a distance of 2.600, 48 feet; thence 5.1804-141E, a distance of 2.600, 48 feet; thence 5.1804-141E, a distance of 2.600, 48 feet; thence 5.1804-141E, a distance of 3.351, 19 feet; thence 5.1804-141E, a distance of 2.600, 48 feet; thence 5.1804-141E, a distance of 5.300, 5 feet; thence 5.378-28511E, a distance of 5.300, 6 feet; thence 5.378-28511E, a distance of 5.300, 6 feet; thence 5.378-28511E, a distance of 5.354, 61 feet; thence 6.378-28511E, a distance of 5.354, 61 feet; thence 6.354-28511E, a distance of 5.354, 61 feet; thence 6.354-28511E, a distance of 5.354, 61 feet; thence 6.354-2851E, a distance of 5.354, 61 feet; thence 6.354-2

Any objection to the safa application must be made in writing and filed with the Director. Division of the Commission Clerk and Administrative Services, Florida Public Service Commission, 2540 Shumard Oak Boulevard, Tallohassee, Florida .32399-0850, within thirty (30) days from the date of the malled hotice or published notice; whichever is later. At the same time, a copy of said objection should, be mailed to the applicant whose address is set forth below. The objection must state the grounds for the objection with particularity.

F. Marshall Deterding, Esquire Rose, Sundstrom & Bentley 2548 Blairstone Pines Drive Tallahassee, Florida 32301 CSE 4868280 JAN.30,2003

LEGAL DESCRIPTION:

TOWNSHIP 18 SOUTH, RANGE 33 EAST, VOLUSIA COUNTY. FLORIDA

ALL OF SECTIONS 10, 11, 12, 13 AND 14 THE EAST 1/2 OF SECTIONS 15 AND 22 ALL OF SECTIONS 23, 24, 25, 26, 27, 28, 31, 32, 33, 34, 35 AND 36.

TOWNSHIP 19 SOUTH, RANGE 33 EAST, VOLUSIA COUNTY, FLORIDA

ALL OF SECTIONS 1, 2, 3, 4, 5, 6, 7, 8, 9, 10, 11, 12, 13, 14, 15, 16, 17, 18, 19, 20, 21, 22, 23, 24, 25, 26, 27, 28, 29

LESS AND EXCEPT THE SOUTHWEST ¼ OF THE SOUTHWEST ¼ OF THE SOUTHWEST ¼ OF SECTION 5

LESS AND EXCEPT THE EAST ¼ OF THE SOUTHWEST ¼ OF THE NORTHWEST ¼; AND THE SOUTHWEST ¼ OF THE SOUTHWEST ¼ OF SECTION 6

LESS AND EXCEPT THE WEST ½ OF THE NORTHWEST ¼ OF THE SOUTHWEST ¼; AND THE WEST ½ OF THE EAST ½ OF THE SOUTHWEST ¼ OF THE SOUTHWEST ¼; AND THE EAST ¼ OF THE NORTHEAST ¼ OF THE SOUTHWEST ¼; AND THE WEST ¼ OF THE NORTHWEST ¼ OF THE SOUTHEAST ¼; AND THE WEST ¼ OF THE NORTHEAST ¼; AND THE SOUTHEAST ¼; AND THE SOUTHEAST ¼ OF THE NORTHEAST ¼; AND THE EAST ½ OF THE SOUTHWEST ¼ OF THE NORTHEAST ¼ OF SECTION 7

LESS AND EXCEPT THE EAST ½ OF THE SOUTHWEST ¼ OF THE SOUTHEAST ¼; AND THE EAST ½ OF THE WEST ½ OF THE SOUTHEAST ¼ OF THE SOUTHEAST ¼ OF SECTION 8

LESS AND EXCEPT THE NORTH ½ OF THE NORTHEAST ¼ OF SECTION 16

LESS AND EXCEPT THAT PART OF SECTION 18 DESCRIBED AS FOLLOWS: COMMENCE AT THE NORTHWEST CORNER OF SECTION 18, TOWNSHIP 19 SOUTH, RANGE 33 EAST, VOLUSIA COUNTY FLORIDA; THENCE RUN N.89°23'07"E., FOR A DISTANCE OF 1,486.51 FEET; THENCE RUN S.01°21'39"E., FOR A DISTANCE OF 515.09 FEET TO THE POINT OF BEGINNING; THENCE RUN S.89°33'37"E., FOR A DISTANCE OF 521.14 FEET; THENCE RUN S.00°32'06"W., FOR A DISTANCE OF 150.63 FEET; THENCE RUN S.89°20'51"W., FOR A DISTANCE OF 515.94 FEET; THENCE RUN N.01°21'39"W., FOR A DISTANCE OF 160.55 FEET TO THE POINT OF BEGINNING.

LESS AND EXCEPT THAT PART OF SECTION 18 DESCRIBED AS FOLLOWS: COMMENCE AT THE NORTHWEST CORNER OF SECTION 18, TOWNSHIP 19 SOUTH, RANGE 33 EAST, VOLUSIA COUNTY FLORIDA; THENCE RUN N.89°23'07"E., FOR A DISTANCE OF 1,487.87 FEET; THENCE RUN S.00°44'27"E., FOR A DISTANCE OF 253.23 FEET TO THE POINT OF BEGINNING; THENCE RUN N.89°51'24"E., FOR A DISTANCE OF 50.00 FEET; THENCE RUN S.00°44'47"E., FOR A DISTANCE OF 100.76 FEET; THENCE RUN S.88°59'51"W., FOR A DISTANCE OF 50.01 FEET; THENCE RUN N.00°44'27"W., FOR A DISTANCE OF 101.51 FEET TO THE POINT OF BEGINNING.

LESS AND EXCEPT THAT PART OF SECTION 18 DESCRIBED AS FOLLOWS: COMMENCE AT THE NORTHWEST CORNER OF SECTION 18, TOWNSHIP 19 SOUTH, RANGE 33-EAST, VOLUSIA COUNTY FLORIDA; THENCE RUN N.89°23'07"E., FOR A DISTANCE OF

N:\SURVEY\DWG\2001\01-036.00\revised 3-10-03 DESCRIPTION.rtf

1,643.36 FEET; THENCE RUN S.00°52'09"E., FOR A DISTANCE OF 1,185.77 FEET TO THE POINT OF BEGINNING; THENCE RUN N.89°16'13"E., FOR A DISTANCE OF 49.07 FEET; THENCE RUN S.00°40'06"E., FOR A DISTANCE OF 99.13 FEET; THENCE RUN S.89°33'32"W., FOR A DISTANCE OF 48.72 FEET; THENCE RUN N.00°52'09"W., FOR A DISTANCE OF 98.89 FEET TO THE POINT OF BEGINNING.

LESS AND EXCEPT THAT PART OF SECTION 18 DESCRIBED AS FOLLOWS: COMMENCE AT THE NORTHWEST CORNER OF SECTION 18, TOWNSHIP 19 SOUTH, RANGE 33 EAST, VOLUSIA COUNTY FLORIDA; THENCE RUN N.89°23'07"E., FOR A DISTANCE OF 1,704.56 FEET; THENCE RUN S.00°20'35"E., FOR A DISTANCE OF 1,482.69 FEET TO THE POINT OF BEGINNING; THENCE RUN N.89°18'56"E., FOR A DISTANCE OF 52.32 FEET; THENCE RUN S.01°22'15"E., FOR A DISTANCE OF 99.28 FEET; THENCE RUN S.89°28'14"W., FOR A DISTANCE OF 54.10 FEET; THENCE RUN N.00°20'35"W., FOR A DISTANCE OF 99.13 FEET TO THE POINT OF BEGINNING.

LESS AND EXCEPT THAT PART OF SECTION 18 DESCRIBED AS FOLLOWS: COMMENCE AT THE NORTHWEST CORNER OF SECTION 18, TOWNSHIP 19 SOUTH, RANGE 33 EAST, VOLUSIA COUNTY FLORIDA; THENCE RUN N.89°23'07"E., FOR A DISTANCE OF 1,916.36 FEET; THENCE RUN S.00°55'35"E., FOR A DISTANCE OF 883.67 FEET TO THE POINT OF BEGINNING; THENCE RUN N.89°29'23"E., FOR A DISTANCE OF 70.19 FEET; THENCE RUN S.00°50'18"E., FOR A DISTANCE OF 100.39 FEET; THENCE RUN S.89°23'11"W., FOR A DISTANCE OF 70.04 FEET; THENCE RUN N.00°55'35"W., FOR A DISTANCE OF 100.51 FEET TO THE POINT OF BEGINNING.

LESS AND EXCEPT THAT PART OF SECTION 18 DESCRIBED AS FOLLOWS: COMMENCE AT THE NORTHWEST CORNER OF SECTION 18, TOWNSHIP 19 SOUTH, RANGE 33 EAST, VOLUSIA COUNTY FLORIDA; THENCE RUN N.89°23'07"E., FOR A DISTANCE OF 2,099.62 FEET; THENCE RUN S.01°01'27"E., FOR A DISTANCE OF 763.77 FEET TO THE POINT OF BEGINNING; THENCE RUN N.89°29'50"E., FOR A DISTANCE OF 71.22 FEET; THENCE RUN S.01°01'23"E., FOR A DISTANCE OF 105.02 FEET; THENCE RUN S.89°35'52"W., FOR A DISTANCE OF 71.22 FEET; THENCE RUN N.01°01'27"W., FOR A DISTANCE OF 104.89 FEET TO THE POINT OF BEGINNING.

LESS AND EXCEPT THAT PART OF SECTION 18 DESCRIBED AS FOLLOWS: COMMENCE AT THE NORTHWEST CORNER OF SECTION 18, TOWNSHIP 19 SOUTH, RANGE 33 EAST, VOLUSIA COUNTY FLORIDA; THENCE RUN N.89°23'07"E., FOR A DISTANCE OF 2,343.64 FEET; THENCE RUN S.01°14'33"E., FOR A DISTANCE OF 1,359.09 FEET TO THE POINT OF BEGINNING; THENCE RUN N.89°11'54"E., FOR A DISTANCE OF 53.60 FEET; THENCE RUN S.00°38'10"E., FOR A DISTANCE OF 104.13 FEET; THENCE RUN S.89°35'27"W., FOR A DISTANCE OF 52.50 FEET; THENCE RUN N.01°14'33"W., FOR A DISTANCE OF 103.77 FEET TO THE POINT OF BEGINNING.

LESS AND EXCEPT THAT PART OF SECTION 18 DESCRIBED AS FOLLOWS: COMMENCE AT THE NORTHWEST CORNER OF SECTION 18, TOWNSHIP 19 SOUTH, RANGE 33 EAST, VOLUSIA COUNTY FLORIDA; THENCE RUN N.89°23'07"E., FOR A DISTANCE OF 3,011.48 FEET; THENCE RUN S.01°14'00"E., FOR A DISTANCE OF 1,059.93 FEET TO THE POINT OF BEGINNING; THENCE RUN N.89°11'46"E., FOR A DISTANCE OF 98.01 FEET; THENCE RUN S.00°53'04"E., FOR A DISTANCE OF 105.26 FEET; THENCE RUN S.89°37'56"W., FOR A DISTANCE OF 97.38 FEET; THENCE RUN N.01°14'00"W., FOR A DISTANCE OF 104.52 FEET TO THE POINT OF BEGINNING.

LESS AND EXCEPT THE WEST ½ OF THE SOUTHWEST ¼; AND THE SOUTHWEST ¼ OF THE NORTHWEST ¼ OF SECTION 19°

N:\SURVEY\DWG\2001\01-036.00\revised 3-10-03 DESCRIPTION.rtf

LESS AND EXCEPT THE EAST ½ OF THE NORTHEAST ¼ OF THE NORTHEAST ¼ OF SECTION 20

LESS AND EXCEPT A PORTION OF SECTION 21, MORE PARTICULARLY DESCRIBED AS FOLLOWS: COMMENCE AT THE NORTHEAST CORNER OF SECTION 21, TOWNSHIP 19 SOUTH, RANGE 33 EAST, VOLUSIA COUNTY, FLORIDA; THENCE RUN S.01°54'33"E., ALONG THE EAST LINE OF SAID SECTION 21 FOR A DISTANCE OF 996.18 FEET; THENCE RUN S.01°54'21"E., FOR A DISTANCE OF 364.58 FEET TO THE POINT OF BEGINNING; THENCE RUN S.01°54'36"E., FOR A DISTANCE OF 1,325.86 FEET; THENCE DEPARTING SAID EAST LINE, RUN S.89°30'18"W., FOR A DISTANCE OF 1,316.67 FEET; THENCE RUN N.02°18'23"W., FOR A DISTANCE OF 266.34 FEET; THENCE RUN S.89°42'43"W., FOR A DISTANCE OF 497.23 FEET; THENCE RUN N.01°57'48"W., FOR A DISTANCE OF 1,047.99 FEET; THENCE RUN N.89°11'44"E., FOR A DISTANCE OF 1,816.46 FEET TO A POINT IN THE AFOREMENTIONED EAST LINE AND THE POINT OF BEGINNING.

LESS AND EXCEPT THE WEST ½ OF THE SOUTHWEST ¼ OF THE SOUTHWEST ¼ OF THE NORTHEAST ¼ OF SECTION 22

LESS AND EXCEPT THE EAST 12 CHAINS OF THE SOUTH 10 CHAINS OF THE NORTHWEST ¼; AND THE SOUTHEAST ¼ OF THE NORTHWEST ¼; AND THE SOUTHWEST ¼ OF THE NORTHEAST ¼ OF SECTION 23

LESS AND EXCEPT THE WEST ½ OF THE NORTHWEST ¼ OF THE NORTHEAST ¼ OF SECTION 27

TOGETHER WITH THE EAST ½; THE EAST ½ OF THE NORTHWEST ¼; AND ALL THAT PART OF THE SOUTHWEST ¼ OF SECTION 30, LYING EAST OF THE ST. JOHNS RIVER

TOGETHER WITH ALL OF THAT PART OF THE NORTHEAST ¼ LYING NORTH OF THE ABANDONED FLORIDA EAST COAST RAILROAD; THE NORTHEAST ¼ OF THE NORTHWEST ¼; AND THE SOUTH 13.67 CHAINS OF THE SOUTHEAST ¼ OF THE NORTHWEST ¼ LYING NORTH AND EAST OF THE RIVER IN SECTION 31

TOGETHER WITH ALL OF SECTIONS 32, 33, 34 AND 35 LYING NORTH OF THE ABANDONED FLORIDA EAST COAST RAILROAD RIGHT-OF-WAY

LESS AND EXCEPT THE SOUTHWEST 1/4 OF THE NORTHEAST 1/4 OF SECTION 34 LYING NORTH OF THE ABANDONED FLORIDA EAST COAST RAILROAD RIGHT-OF-WAY

ALL OF SECTION 36.

TOWNSHIP 20 SOUTH, RANGE 33 EAST VOLUSIA COUNTY, FLORIDA

ALL OF SECTIONS 1, 12, 13 AND 24

TOWNSHIP 19 SOUTH, RANGE 34 EAST, VOLUSIA COUNTY, FLORIDA

ALL OF SECTIONS 5, 6, 7, 8, 17, 18, 19, 20, 21, 28, 29, 30, 31, 32, AND 33

LESS AND EXCEPT THE WEST ½ OF THE SOUTHEAST ¼ OF THE NORTHWEST ¼; AND THAT PART OF THE SOUTHEAST ¼ OF THE SOUTHEAST ¼ OF THE NORTHWEST ¼ LYING WITHIN THE RAILROAD RIGHT-OF-WAY; AND THAT PART OF THE SOUTHEAST ¼

N:\SURVEY\DWG\2001\01-036.00\revised 3-10-03 DESCRIPTION.rtf

OF THE SOUTHWEST ¼ LYING NORTH OF THE SOUTHERLY RAILROAD RIGHT-OF-WAY LINE; AND THE SOUTHWEST ¼ OF THE SOUTHEAST ¼ OF SECTION 30

TOWNSHIP 20 SOUTH, RANGE 34 EAST, BREVARD COUNTY, FLORIDA

ALL OF SECTION 4, 5, 6, 7, 8, 17, 18, 19 AND 20

TOWNSHIP 20 SOUTH, RANGE 34 EAST AND TOWNSHIP 21 SOUTH, RANGE 34 EAST, BREVARD COUNTY, FLORIDA; AND TOWNSHIP 21 SOUTH, RANGE 33 EAST, VOLUSIA COUNTY, FLORIDA

ALL OF SECTIONS 6, 7, 8, 10, 11, 12, 25, 26, 27; A PORTION OF SECTION 13 AND 24 VOLUSIA COUNTY AND A PORTION OF SECTION 37 OF THE PLAT OF INDIAN RIVER PARK SUBDIVISION OF THE BERNARDO SEQUI GRANT RECORDED IN PLAT BOOK 2, PAGE 33 OF THE PUBLIC RECORDS OF BREVARD COUNTY, FLORIDA BEING MORE PARTICULARLY DESCRIBED AS FOLLOWS.

BEGINNING AT THE SOUTHEAST CORNER OF SECTION 20, TOWNSHIP 20 SOUTH. RANGE 34 EAST THENCE N78°15'40"E. A DISTANCE OF 2,203.90 FEET: THENCE \$18°04'14"E, A DISTANCE OF 5,203.03 FEET; THENCE \$78°28'51"W, A DISTANCE OF 650.12 FEET: THENCE S18°04'14"E, A DISTANCE OF 650.06 FEET: THENCE N78°28'51"E. A DISTANCE OF 650.12 FEET; THENCE S18°04'14"E, A DISTANCE OF 650.06 FEET: THENCE S78°28'51"W, A DISTANCE OF 1,300.24 FEET; THENCE S18°04'14"E, A DISTANCE OF 5,850.53 FEET; THENCE N78°28'51"E, A DISTANCE OF 1,300.24 FEET; THENCE S18°04'14"E. A DISTANCE OF 650.06 FEET: THENCE S78°28'51"W. A DISTANCE OF 1,300.24 FEET; THENCE S18°04'14"E, A DISTANCE OF 1,300.12 FEET; THENCE S78°28'51"W, A DISTANCE OF 1,300.24 FEET; THENCE S18°04'14"E, A DISTANCE OF 650.06 FEET; THENCE N78°28'51"E, A DISTANCE OF 2,600.48 FEET; THENCE S18°04'14"E, A DISTANCE OF 650.06 FEET; THENCE S78°28'51"W, A DISTANCE OF 21,437.63 FEET TO THE SOUTHWEST CORNER OF SECTION 37, TOWNSHIP 21 SOUTH, RANGE 33 EAST: THENCE N09°25'57"W. A DISTANCE OF 3.351.19 FEET: THENCE S89°42'37"E, A DISTANCE OF 4,129.52 FEET; THENCE N00°57'50"W, A DISTANCE OF 5,354.01 FEET; THENCE N01°00'59"W, A DISTANCE OF 5,235,95 FEET; THENCE N01°22'29"W, A DISTANCE OF 2,576.62 FEET; THENCE N78°15'40"E, A DISTANCE OF 10,900.37 FEET TO THE POINT OF BEGINNING.

LESS AND EXCEPT THE SOUTHWEST ¼ OF THE SOUTHWEST ¼ OF THE NORTHWEST ¼ OF SECTION 24.

STATE OF FLORIDA



OFFICE OF COMMISSION CLERK
ANN COLE
COMMISSION CLERK

Hublic Service Commission

Docket No.: 021256-WU

Docket Title: Application for certificate to provide water service in Volusia and Brevard Counties by Farmton Water Resources LLC.

DN 02515-03: Service area map, farmton water resources llc, Volusia/ brevard county, florida

[CLK NOTE: MAP PORTION OF TESTIMONY EXHIBIT CAN BE FOUND IN MAPS MICROFILM.]

NAME OF COMPANY <u>FARMTON WATER RESOURCES, LLC</u> WATER TARIFF

(Continued from Sheet No. 3.0)

TOWNSHIP 18 SOUTH, RANGE 33 EAST, VOLUSIA COUNTY, FLORIDA

ALL OF SECTIONS 10, 11, 12, 13 AND 14
THE EAST 1/2 OF SECTIONS 15 AND 22
ALL OF SECTIONS 23, 24, 25, 26, 27, 28, 31, 32, 33, 34, 35 AND 36.

TOWNSHIP 19 SOUTH, RANGE 33 EAST, VOLUSIA COUNTY, FLORIDA

ALL OF SECTIONS 1, 2, 3, 4, 5, 6, 7, 8, 9, 10, 11, 12, 13, 14, 15, 16, 17, 18, 19, 20, 21, 22, 23, 24, 25, 26, 27, 28, 29

LESS AND EXCEPT THE EAST ¼ OF THE SOUTHWEST ¼ OF THE NORTHWEST ¼; AND THE SOUTHWEST ¼ OF THE SOUTHWEST ¼ OF SECTION 6

LESS AND EXCEPT THE WEST ½ OF THE NORTHWEST ½ OF THE SOUTHWEST ½; AND THE WEST ½ OF THE EAST ½ OF THE SOUTHWEST ½ OF THE SOUTHWEST ½; AND THE EAST ½ OF THE NORTHEAST ½ OF THE SOUTHWEST ½; AND THE WEST ½ OF THE NORTHWEST ¼ OF THE NORTHWEST ¼ OF THE SOUTHEAST ½; AND THE WEST ½ OF THE NORTHEAST ½; AND THE SOUTHEAST ½; AND THE SOUTHEAST ½ OF THE NORTHEAST ½; AND THE EAST ½ OF THE SOUTHWEST ½ OF THE NORTHEAST ½; AND THE EAST ½ OF THE SOUTHWEST ½ OF THE NORTHEAST ½ OF SECTION 7

LESS AND EXCEPT THE EAST ½ OF THE SOUTHWEST ½ OF THE SOUTHEAST ½; AND THE EAST ½ OF THE WEST ½ OF THE SOUTHEAST ½ OF THE SOUTHEAST ½ OF SECTION 8

LESS AND EXCEPT THE NORTH 1/2 OF THE NORTHEAST 1/2 OF SECTION 16

LESS AND EXCEPT THAT PART OF SECTION 18 DESCRIBED AS FOLLOWS: COMMENCE AT THE NORTHWEST CORNER OF SECTION 18, TOWNSHIP 19 SOUTH, RANGE 33 EAST, VOLUSIA COUNTY FLORIDA; THENCE RUN N.89°23'07"E., FOR A DISTANCE OF 1,486.51 FEET; THENCE RUN S.01°21'39"E., FOR A DISTANCE OF 515.09 FEET TO THE POINT OF BEGINNING; THENCE RUN S.89°33'37"E., FOR A DISTANCE OF 521.14 FEET; THENCE RUN S.00°32'06"W., FOR A DISTANCE OF 150.63 FEET; THENCE RUN S.89°20'51"W., FOR A DISTANCE OF 515.94 FEET; THENCE RUN N.01°21'39"W., FOR A DISTANCE OF 160.55 FEET TO THE POINT OF BEGINNING.

LESS AND EXCEPT THAT PART OF SECTION 18 DESCRIBED AS FOLLOWS; COMMENCE AT THE NORTHWEST CORNER OF SECTION 18, TOWNSHIP 19 SOUTH, RANGE 33 EAST, VOLUSIA COUNTY FLORIDA; THENCE RUN N.89°23'07"E., FOR A DISTANCE OF 1,487.87 FEET; THENCE RUN S.00°44'27"E., FOR A DISTANCE OF 253.23 FEET TO THE POINT OF BEGINNING; THENCE RUN N.89°51'24"E., FOR A DISTANCE OF 50.00 FEET; THENCE RUN S.00°44'47"E., FOR A DISTANCE OF 100.76 FEET; THENCE RUN S.88°59'51"W., FOR A DISTANCE OF 50.01 FEET; THENCE RUN N.00°44'27"W., FOR A DISTANCE OF 101.51 FEET TO THE POINT OF BEGINNING.

LESS AND EXCEPT THAT PART OF SECTION 18 DESCRIBED AS FOLLOWS: COMMENCE AT THE NORTHWEST CORNER OF SECTION 18, TOWNSHIP 19 SOUTH, RANGE 33 EAST, VOLUSIA COUNTY FLORIDA; THENCE RUN N.89°23'07"E., FOR A DISTANCE OF

EARL UNDERHILL ISSUING OFFICER

MANAGER TITLE

NAME OF COMPANY <u>FARMTON WATER RESOURCES, LLC</u> WATER TARIFF

(Continued from Sheet No. 3.1)

1,643.36 FEET; THENCE RUN S.00°52'09"E., FOR A DISTANCE OF 1,185.77 FEET TO THE POINT OF BEGINNING; THENCE RUN N.89°16'13"E., FOR A DISTANCE OF 49.07 FEET; THENCE RUN S.00°40'06"E., FOR A DISTANCE OF 99.13 FEET; THENCE RUN S.89°33'32"W., FOR A DISTANCE OF 48.72 FEET; THENCE RUN N.00°52'09"W., FOR A DISTANCE OF 98.89 FEET TO THE POINT OF BEGINNING.

LESS AND EXCEPT THAT PART OF SECTION 18 DESCRIBED AS FOLLOWS: COMMENCE AT THE NORTHWEST CORNER OF SECTION 18, TOWNSHIP 19 SOUTH, RANGE 33 EAST, VOLUSIA COUNTY FLORIDA; THENCE RUN N.89°23'07"E., FOR A DISTANCE OF 1,704.56 FEET; THENCE RUN S.00°20'35"E., FOR A DISTANCE OF 1,482.69 FEET TO THE POINT OF BEGINNING; THENCE RUN N.89°18'56"E., FOR A DISTANCE OF 52.32 FEET; THENCE RUN S.01°22'15"E., FOR A DISTANCE OF 99.28 FEET; THENCE RUN S.89°28'14"W., FOR A DISTANCE OF 54.10 FEET; THENCE RUN N.00°20'35"W., FOR A DISTANCE OF 99.13 FEET TO THE POINT OF BEGINNING.

LESS AND EXCEPT THAT PART OF SECTION 18 DESCRIBED AS FOLLOWS: COMMENCE AT THE NORTHWEST CORNER OF SECTION 18, TOWNSHIP 19 SOUTH, RANGE 33 EAST, VOLUSIA COUNTY FLORIDA; THENCE RUN N.89°23'07"E., FOR A DISTANCE OF 1,916.36 FEET; THENCE RUN S.00°55'35"E., FOR A DISTANCE OF 883.67 FEET TO THE POINT OF BEGINNING; THENCE RUN N.89°29'23"E., FOR A DISTANCE OF 70.19 FEET; THENCE RUN S.00°50'18"E., FOR A DISTANCE OF 100.39 FEET; THENCE RUN S.89°23'11"W., FOR A DISTANCE OF 70.04 FEET; THENCE RUN N.00°55'35"W., FOR A DISTANCE OF 100.51 FEET TO THE POINT OF BEGINNING.

LESS AND EXCEPT THAT PART OF SECTION 18 DESCRIBED AS FOLLOWS: COMMENCE AT THE NORTHWEST CORNER OF SECTION 18, TOWNSHIP 19 SOUTH, RANGE 33 EAST, VOLUSIA COUNTY FLORIDA; THENCE RUN N.89°23'07"E., FOR A DISTANCE OF 2,099.62 FEET; THENCE RUN S.01°01'27"E., FOR A DISTANCE OF 763.77 FEET TO THE POINT OF BEGINNING; THENCE RUN N.89°29'50"E., FOR A DISTANCE OF 71.22 FEET; THENCE RUN S.01°01'23"E., FOR A DISTANCE OF 105.02 FEET; THENCE RUN S.89°35'52"W., FOR A DISTANCE OF 71.22 FEET; THENCE RUN N.01°01'27"W., FOR A DISTANCE OF 104.89 FEET TO THE POINT OF BEGINNING.

LESS AND EXCEPT THAT PART OF SECTION 18 DESCRIBED AS FOLLOWS: COMMENCE AT THE NORTHWEST CORNER OF SECTION 18, TOWNSHIP 19 SOUTH, RANGE 33 EAST, VOLUSIA COUNTY FLORIDA; THENCE RUN N.89°23'07"E., FOR A DISTANCE OF 2,343.64 FEET; THENCE RUN S.01°14'33"E., FOR A DISTANCE OF 1,359.09 FEET TO THE POINT OF BEGINNING; THENCE RUN N.89°11'54"E., FOR A DISTANCE OF 53.60 FEET; THENCE RUN S.00°38'10"E., FOR A DISTANCE OF 104.13 FEET; THENCE RUN S.89°35'27"W., FOR A DISTANCE OF 52.50 FEET; THENCE RUN N.01°14'33"W., FOR A DISTANCE OF 103.77 FEET TO THE POINT OF BEGINNING.

LESS AND EXCEPT THAT PART OF SECTION 18 DESCRIBED AS FOLLOWS: COMMENCE AT THE NORTHWEST CORNER OF SECTION 18, TOWNSHIP 19 SOUTH, RANGE 33 EAST, VOLUSIA COUNTY FLORIDA; THENCE RUN N.89°23'07"E., FOR A DISTANCE OF 3,011.48 FEET; THENCE RUN S.01°14'00"E., FOR A DISTANCE OF 1,059.93 FEET TO THE POINT OF BEGINNING; THENCE RUN N.89°11'46"E., FOR A DISTANCE OF 98.01 FEET; THENCE RUN S.00°53'04"E., FOR A DISTANCE OF 105.26 FEET; THENCE RUN S.89°37'56"W., FOR A DISTANCE OF 97.38 FEET; THENCE RUN N.01°14'00"W., FOR A DISTANCE OF 104.52 FEET TO THE POINT OF BEGINNING.

LESS AND EXCEPT THE WEST % OF THE SOUTHWEST %; AND THE SOUTHWEST % OF THE NORTHWEST % OF SECTION 19

EARL UNDERHILL ISSUING OFFICER

MANAGER TITLE

NAME OF COMPANY FARMTON WATER RESOURCES, LLC WATER TARIFF

(Continued from Sheet No. 3.2)

LESS AND EXCEPT THE EAST ½ OF THE NORTHEAST ½ OF THE NORTHEAST ½ OF SECTION 20

LESS AND EXCEPT A PORTION OF SECTION 21, MORE PARTICULARLY DESCRIBED AS FOLLOWS: COMMENCE AT THE NORTHEAST CORNER OF SECTION 21, TOWNSHIP 19 SOUTH, RANGE 33 EAST, VOLUSIA COUNTY, FLORIDA; THENCE RUN S.01°54'33"E., ALONG THE EAST LINE OF SAID SECTION 21 FOR A DISTANCE OF 996.18 FEET; THENCE RUN S.01°54'21"E., FOR A DISTANCE OF 364.58 FEET TO THE POINT OF BEGINNING; THENCE RUN S.01°54'36"E., FOR A DISTANCE OF 1,325.86 FEET; THENCE DEPARTING SAID EAST LINE, RUN S.89°30'18"W., FOR A DISTANCE OF 1,316.67 FEET; THENCE RUN N.02°18'23"W., FOR A DISTANCE OF 266.34 FEET; THENCE RUN S.89°42'43"W., FOR A DISTANCE OF 497.23 FEET; THENCE RUN N.01°57'48"W., FOR A DISTANCE OF 1,047.99 FEET; THENCE RUN N.89°11'44"E., FOR A DISTANCE OF 1,816.46 FEET TO A POINT IN THE AFOREMENTIONED EAST LINE AND THE POINT OF BEGINNING.

LESS AND EXCEPT THE WEST ½ OF THE SOUTHWEST ¼ OF THE SOUTHWEST ¼ OF THE NORTHEAST ½ OF SECTION 22

LESS AND EXCEPT THE EAST 12 CHAINS OF THE SOUTH 10 CHAINS OF THE NORTHEAST % OF THE NORTHWEST %; AND THE SOUTHEAST % OF THE NORTHWEST %; AND THE SOUTHWEST % OF THE NORTHEAST % OF SECTION 23

LESS AND EXCEPT THE WEST ½ OF THE NORTHWEST ½ OF THE NORTHEAST ½ OF SECTION 27

TOGETHER WITH THE EAST ½; THE EAST ½ OF THE NORTHWEST ½; AND ALL THAT PART OF THE SOUTHWEST ½ OF SECTION 30, LYING EAST OF THE ST. JOHNS RIVER

TOGETHER WITH ALL OF THAT PART OF THE NORTHEAST ½ LYING NORTH OF THE ABANDONED FLORIDA EAST COAST RAILROAD; THE NORTHEAST ½ OF THE NORTHWEST ½; AND THE SOUTH 13.67 CHAINS OF THE SOUTHEAST ½ OF THE NORTHWEST ½ LYING NORTH AND EAST OF THE RIVER IN SECTION 31

TOGETHER WITH ALL OF SECTIONS 32, 33, 34 AND 35 LYING NORTH OF THE ABANDONED FLORIDA EAST COAST RAILROAD RIGHT-OF-WAY

LESS AND EXCEPT THE SOUTHWEST ½ OF THE NORTHEAST ½ OF SECTION 34 LYING NORTH OF THE ABANDONED FLORIDA EAST COAST RAILROAD RIGHT-OF-WAY

ALL OF SECTION 36.

TOWNSHIP 20 SOUTH, RANGE 33 EAST VOLUSIA COUNTY, FLORIDA

ALL OF SECTIONS 1, 12, 13 AND 24

TOWNSHIP 19 SOUTH, RANGE 34 EAST, VOLUSIA COUNTY, FLORIDA

ALL OF SECTIONS 6, 6, 7, 8, 17, 18, 19, 20, 21, 28, 29, 30, 31, 32, AND 33

LESS AND EXCEPT THE WEST ½ OF THE SOUTHEAST ½ OF THE NORTHWEST ½; AND THAT PART OF THE SOUTHEAST ½ OF THE SOUTHEAST ½ UTING WITHIN THE RAILROAD RIGHT-OF-WAY; AND THAT PART OF THE SOUTHEAST ½

EARL UNDERHILL ISSUING OFFICER

MANAGER

TITLE

NAME OF COMPANY FARMTON WATER RESOURCES, LLC WATER TARIFF (Continued from Sheet No. 3.3)

OF THE SOUTHWEST ½ LYING NORTH OF THE SOUTHERLY RAILROAD RIGHT-OF-WAY LINE: AND THE SOUTHWEST ½ OF THE SOUTHEAST ½ OF SECTION 30

TOWNSHIP 20 SOUTH, RANGE 34 EAST, BREVARD COUNTY, FLORIDA

ALL OF SECTION 4, 5, 6, 7, 8, 17, 18, 19 AND 20

TOWNSHIP 20 SOUTH, RANGE 34 EAST AND TOWNSHIP 21 SOUTH, RANGE 34 EAST, BREVARD COUNTY, FLORIDA; AND TOWNSHIP 21 SOUTH, RANGE 33 EAST, VOLUSIA COUNTY, FLORIDA

ALL OF SECTIONS 6, 7, 8, 10, 11, 12, 25, 26, 27; A PORTION OF SECTION 13 AND 24 VOLUSIA COUNTY AND A PORTION OF SECTION 37 OF THE PLAT OF INDIAN RIVER PARK SUBDIVISION OF THE BERNARDO SEQUI GRANT RECORDED IN PLAT BOOK 2, PAGE 33 OF THE PUBLIC RECORDS OF BREVARD COUNTY, FLORIDA BEING MORE PARTICULARLY DESCRIBED AS FOLLOWS.

BEGINNING AT THE SOUTHEAST CORNER OF SECTION 20, TOWNSHIP 20 SOUTH, RANGE 34 EAST THENCE N78°15'40"E, A DISTANCE OF 2,203.90 FEET: THENCE S18°04'14"E, A DISTANCE OF 5,203,03 FEET; THENCE S78°28'51"W, A DISTANCE OF 650.12 FEET; THENCE S18°04'14"E, A DISTANCE OF 650.06 FEET; THENCE N78°28'51"E, A DISTANCE OF 650.12 FEET; THENCE S18°04'14"E, A DISTANCE OF 650.06 FEET; THENCE S78°28'51"W, A DISTANCE OF 1,300.24 FEET; THENCE S18°04'14"E, A DISTANCE OF 5,850.53 FEET; THENCE N78°28'51"E, A DISTANCE OF 1,300.24 FEET; THENCE S18°04'14"E, A DISTANCE OF 650.06 FEET; THENCE S78°28'51"W, A DISTANCE OF 1,300.24 FEET; THENCE S18°04'14"E, A DISTANCE OF 1,300.12 FEET; THENCE S78°28'51"W, A DISTANCE OF 1,300.24 FEET; THENCE S18°04'14"E, A DISTANCE OF 650.06 FEET; THENCE N78°28'51"E, A DISTANCE OF 2,600.48 FEET; THENCE \$18°04'14"E, A DISTANCE OF 650.06 FEET; THENCE \$78°28'51"W, A DISTANCE OF 21,437.63 FEET TO THE SOUTHWEST CORNER OF SECTION 37, TOWNSHIP 21 SOUTH, RANGE 33 EAST; THENCE N09°25'57"W, A DISTANCE OF 3,351.19 FEET; THENCE S89°42'37"E, A DISTANCE OF 4,129.52 FEET; THENCE N00°57'50"W, A DISTANCE OF 5,354.01 FEET; THENCE N01°00'59'W, A DISTANCE OF 5,235.95 FEET; THENCE N01°22'29"W, A DISTANCE OF 2,576.62 FEET; THENCE N78°15'40"E, A DISTANCE OF 10,900.37 FEET TO THE POINT OF BEGINNING.

LESS AND EXCEPT THE SOUTHWEST ½ OF THE SOUTHWEST ½ OF THE NORTHWEST ½ OF SECTION 24.

EARL UNDERHILL ISSUING OFFICER

MANAGER

TITLE

NAME OF COMPANY FARMTON WATER RESOURCES, LLC WATER TARIFF

COPY OF CUSTOMER'S BILL

Farmton Water Resources, LLC 1625 Maytown Road Osteen, Florida 32764

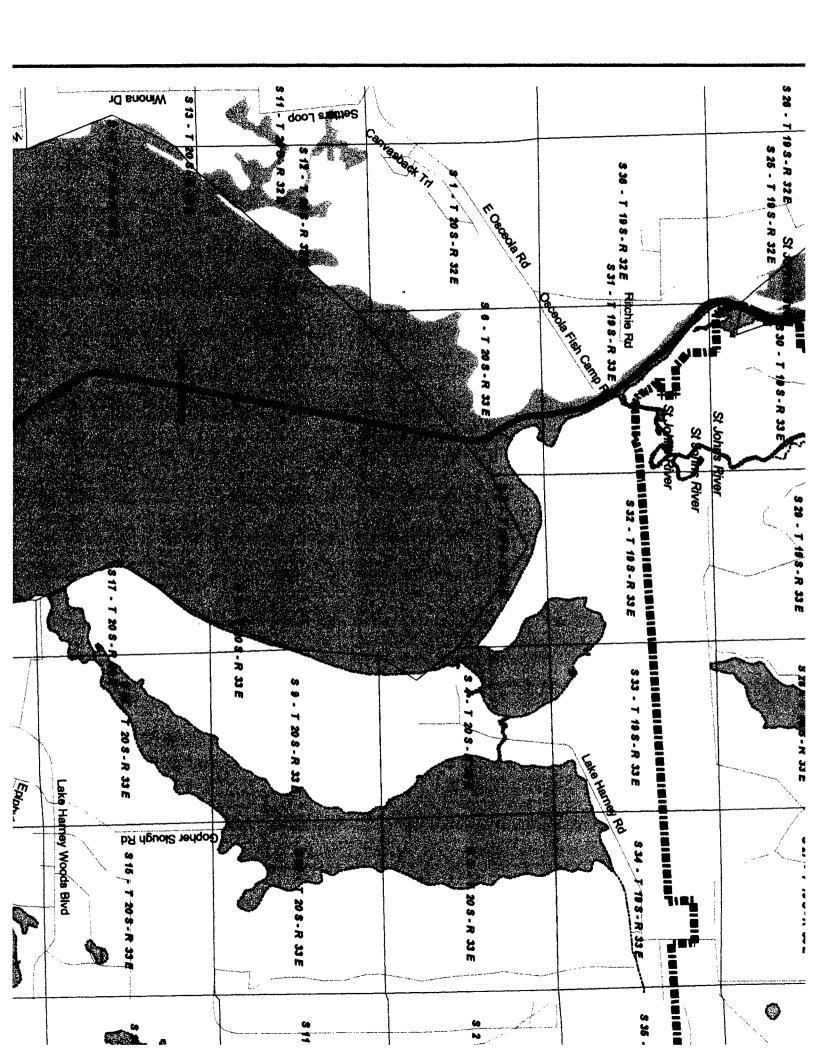
ERVICZ PRO							
ACCT							
CURRENT	PREVIOUS	CONSUMPTION	AHOUNT				
	,				•		
!		<u>.</u>		RETU	RN THIS STUB	R SUCY- ETIK	exittance to
		•		·			
	•			.	<u> </u>		
				ACCT	NO.	TOTAL D	UZ.
				į	1		•
BILLING DATE	_	PREVIOUS BALANCE	•	BILI	STAG DHIL	DATE D	uz
DY.LE DAS		TOTAL DUE					
	,				· · · · · · · · · · · · · · · · · · ·		
}							

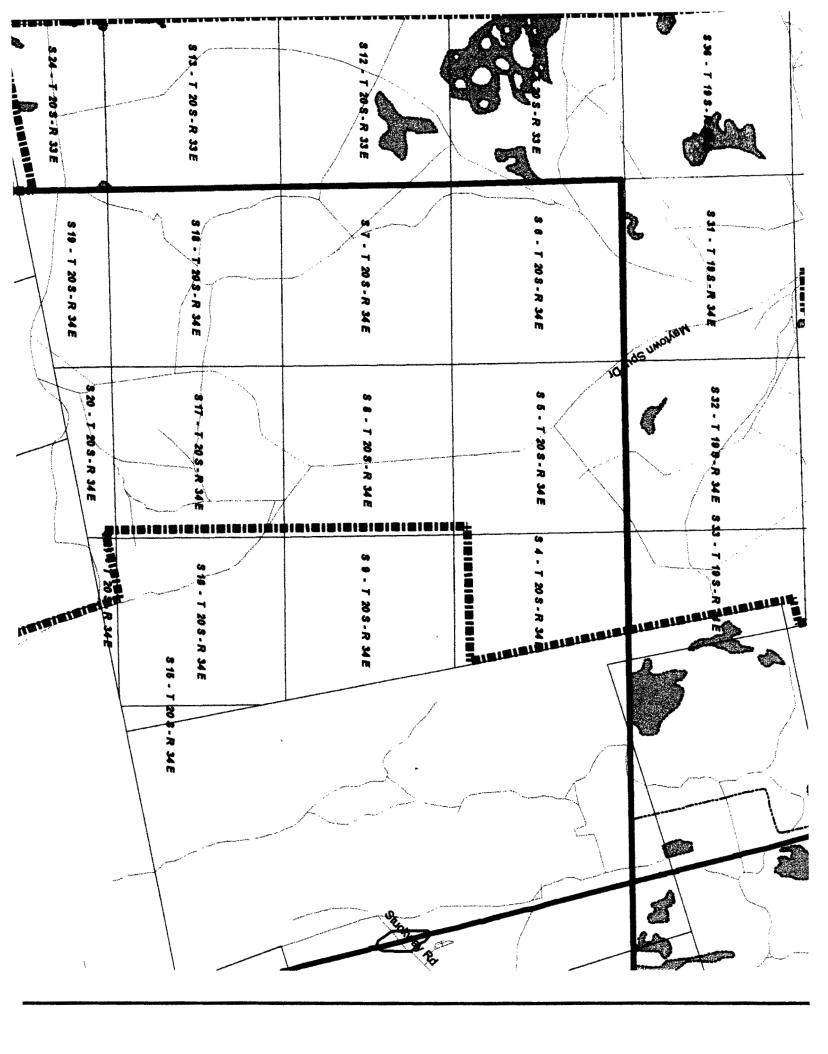
EARL UNDERHILL ISSUING OFFICER

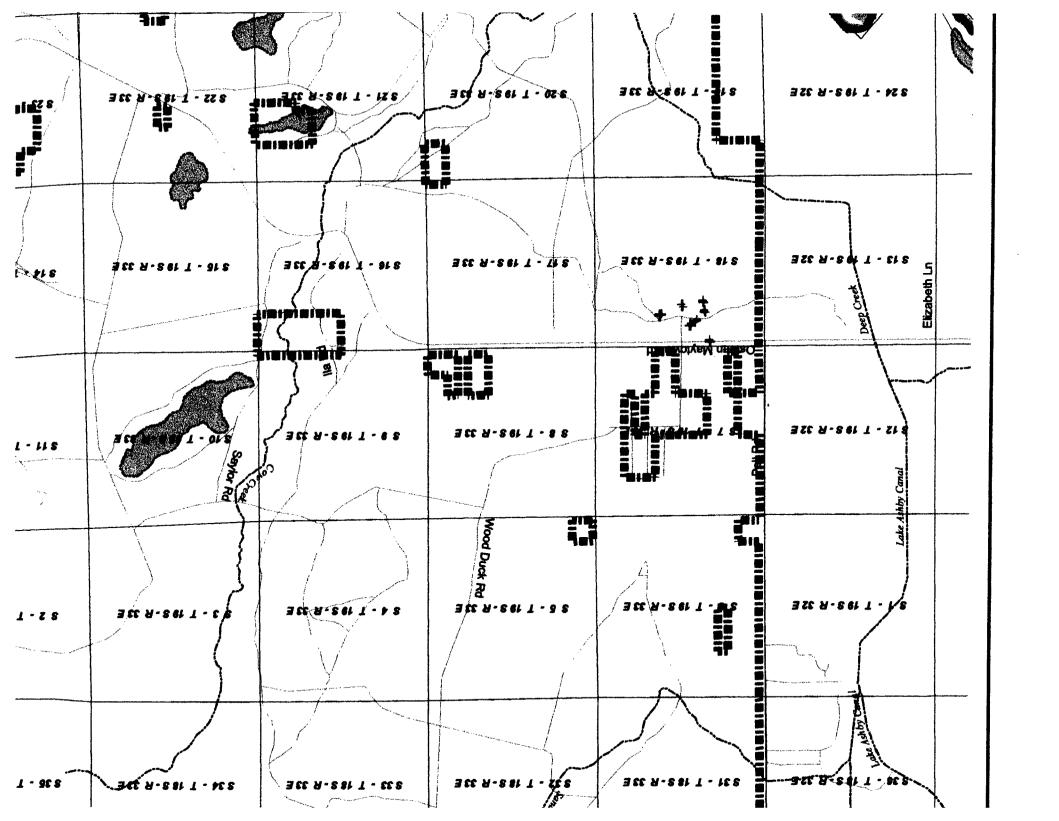
MANAGER TITLE

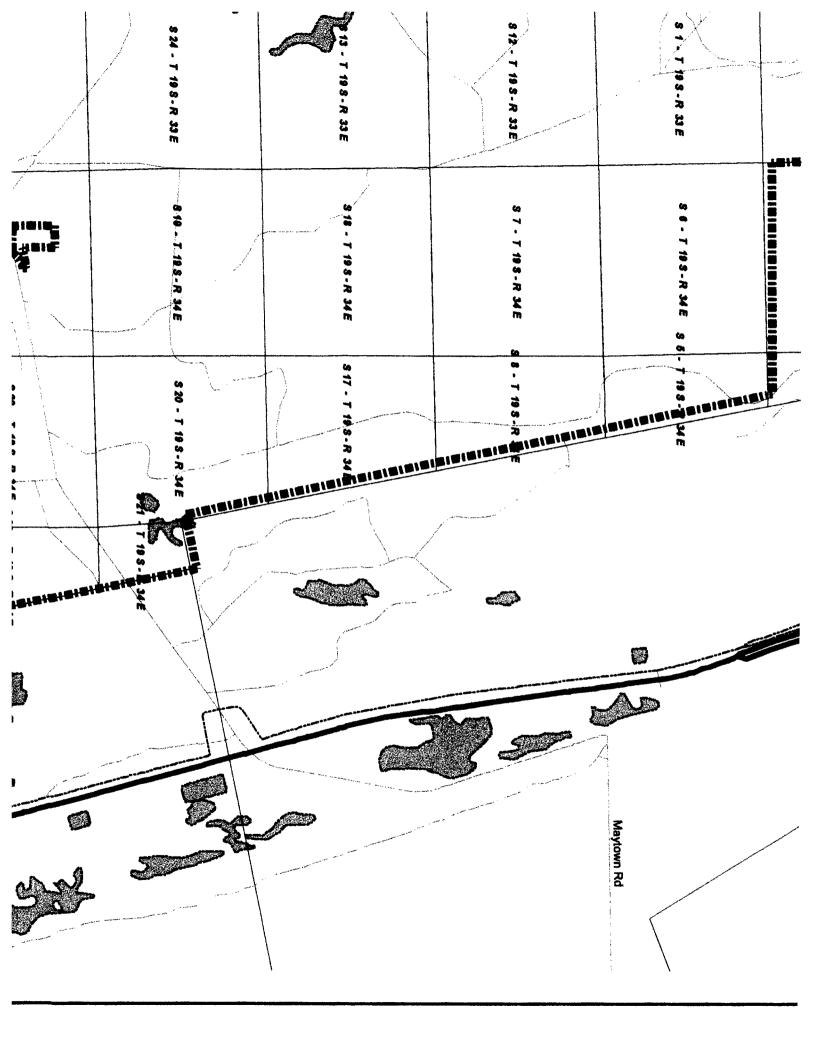
	non-maps-report-Exg.mmd			
A 264 7 62 2 4 4 6 64 7	Hibiscus Dr. Manago Tres		The Cultural Red	Tangalo Rd Citrus Dr. Storie Rd Husavy Grove Rd
7 108.R 34	Eels Grove Rd Z Z Z Z Z Z Z Z Z Z Z Z Z Z Z Z Z Z Z	COM CLEOK B. 1. 7. 7. 8. 7. 7. 7. 8. 8. 8. 7. 7. 7. 8. 8. 8. 7. 7. 8. 8. 8. 9. 7. 7. 8. 8. 8. 9. 9. 9. 9. 9. 9. 9. 9. 9. 9. 9. 9. 9.	8 20 - 7 18 S - R 34 E	Mercedes Dr
S 8 - T 188-R 34E S	87.778.83E	818 - T 185-R 34E	\$19.T.185.R.34E	330 - T 188-R 34E
3 1 - 7 18 S - R 33 E	K - 0	113 - T 188-R 33E	24 - 7 16 8 - R 33 E	

\$ 1 - T 10 8 - R 32 E	S 6 - T 18 S - R 33 E	86. T 188.R 33E	84-T 188-R 33E	8 3 - 7 16 S - R 33 E	E 82.T
812 - T 188-R 32E	87 - 7 18 S. R. 33 E.	38 - T 188-R 33 E	80. T 188.R 33E		S 11 - T
on south Carro Rd	8 18 - T 18 8-R 33 E	817 - T 188-R 33E	810-F 118-R 33E	8 16 · T 18 S · R 3	33E 814 - T
Ashby Way S 24 - T 18 S-R 32 E	819 - T 185-R 33E	\$ 20 - T 18 S-R 33 E	Samsula Cana	8 22 - 7 Minimin	33 E 8 23 - T
S. Prins. Rive		320 - T 185-R 33E	322 - T 118 - P 333 E	S 27 - T 18 S-R 3	33E S 26 - T









		S 74	<u></u>	
S. A. 11 S. R. 17 E	Ashby Way 8 24 - T 18 S-R 32 E	T 118-R 32E	\$12 - T 10 S - R 32 E	9 1 - T 10 8 - R 32 E
	819 - 1 189-R 33E Rudman Rd	8 18 - 7 18 S-R 33 E	S 7 - 7 18 S-R 33 R	00 - T 18 0 - R 33 M
520 - T 185-R 33E	820 - T 185-R 33E	817 - T 188-R 33E	50 00 - 7 18 00 - 70 15 EN	8 6 - 7 18 9 - R 33 E
\$20-11	PARTO DIPESMOS S. A. 33 E.	****	99-7 189-R 35R	8 4 - T 18 S - R 33 E
\$27 - T 185-R 33E	822 - T 11 8 - R 33 E	\$ 16 - 7 33 E	s 10 -	8 3 - 7 18 S - R 33 E
S 26 - T	823 - 7	814 - 7	*****	s 2 - T

