#### LAW OFFICES

## ROSE, SUNDSTROM & BENTLEY, LLP

2548 Blairstone Pines Drive TALLAHASSEE, FLORIDA 32301

FREDERICK L. ASCHAUER, JR. CIBOS H. BENTLEY, P.A. ROBERT C. BRANNAN F. MARSHALL DETERDING JOHN R. JENKINS, P.A. KYLE L. KEMPER STEVEN T. MINDLIN, P.A. CHASITY H. O'STEEN DAREN L. SHIPPY WILLIAM E. SUNDSTROM, P.A. DIANE D. TREMOR, P.A. JOHN L. WHARTON

ROBERT M. C. ROSE (1924-2006)

(850) 877-6555 FAX (850) 656-4029 www.rsbattorneys.com

REPLY TO CENTRAL FLORIDA OFFICE

CENTRAL FLORIDA OFFICE SANIANDO CENTER 2180 W. STATE ROAD 434, SUITE 2118 LONGWOOD, FLORIDA 32779 (407) 830-6331 FAX (407) 830-8522

MARTIN S. FRIEDMAN, P.A. BRIAN J. STREET

CHRISTIAN W. MARCELLI, OF COUNSEL (LICENSED IN NEW YORK ONLY)

## HAND DELIVERY

June 19, 2008

Ann Cole, Commission Clerk Office of Commission Clerk Florida Public Service Commission 2540 Shumard Oak Boulevard Tallahassee, FL 32399

Docket No.: 080342 \_\_\_\_; Miles Grant Water and Sewer Company's Re: Application for Amendment to Certificates to Extend its Water and Wastewater Service Area in Martin County, Florida

Our File No.: 30057.162

Dear Ms. Cole:

Enclosed for filing are the original and twelve (12) copies of the Application of Miles Grant Water and Sewer Company for an Amendment to its Water and Wastewater Certificates to Extend its Service Area in Martin County, Florida. Also, enclosed is this firm's check in the amount of \$200.00 representing the appropriate filing fee.

Should you have any questions regarding this filing, please do not hesitate to give me

a-call.

**Enclosures** 

MARTIN S. FRIEDMAN

For the Firm

John Hoy, Chief Regulatory Officer (w/enclosures) cc: Rick Durham, Regional Vice President for Operations (w/o enclosures) Patrick C. Flynn, Regional Director (w/enclosures)

## BEFORE THE FLORIDA PUBLIC SERVICE COMMISSION

IN RE: Application of Miles Grant Water and Sewer Company for Amendment to Water and Wastewater Certificates in Martin County, Florida DOCKET NO.: 080342

# APPLICATION FOR AMENDMENT TO CERTIFICATES OF AUTHORIZATION

MILES GRANT WATER AND SEWER COMPANY (the "Applicant"), by and through its undersigned attorneys, and pursuant to Section 367.045(2), Florida Statutes, and Rule 25-30.036, Florida Administrative Code, files this Application for Amendment of Water Certificate No. 352-W and Wastewater Certificate No. 308-S to extend its water and wastewater service areas to include the land more fully described in Exhibit "A" ("Extension Area"), in Martin County, and in support thereof states:

## **GENERAL INFORMATION**

1. The exact name of the Applicant and the address of its principal business offices are:

Miles Grant Water and Sewer Company 200 Weathersfield Avenue Altamonte Springs, Florida 32714

and

c/o Utilities, Inc. 2335 Sanders Road Northbrook, IL 60062

2. The names and address of the persons authorized to receive notices and

05249 JUN 198

FPSC-COMMISSION OLERK

communications in respect to this application are:

Martin S. Friedman, Esquire Christian W. Marcelli, Esquire Rose, Sundstrom & Bentley, LLP 2180 W. State Road 434, Suite 2118 Longwood, FL 32779

PHONE: (407)830-6331 FAX: (407)830-8522

mfriedman@rsbattorneys.com cmarcelli@rsbattorneys.com

- 3. The Applicant is making this Application because the Applicant has been requested to provide, and is currently providing, water and wastewater service to the Extension Area, which serves approximately ninety (90) customers. The Extension Area is adjacent to the Applicant's existing certificated water and wastewater service areas.
- 4. The approval of this Application is in the public interest because there
  (a) is a need for water and wastewater service to the Extension Area; (b) the Applicant has been providing water and wastewater service to the Extension Area; (c) it is in the public interest for the Applicant, as the utility whose certificated water and wastewater service areas adjoin the Extension Area, to continue to provide such service; and (d) the approval of the Application to amend the Applicant's water and wastewater certificates to include the Extension Area within its certificated water and wastewater service areas will not interrupt, curtail or otherwise affect the provision of water and wastewater service to existing customers.

## INFORMATION REQUIRED BY RULE 25-30.036(3), FLORIDA ADMINISTRATIVE CODE

- (a) The Applicant's complete name and address is as shown above.
- (b) The Applicant is an established water and wastewater utility which has been providing service for many years. It has both the financial and technical ability to render reasonably sufficient, adequate and efficient service. A copy of the financial sections of the Applicant's most recent Annual Report filed with the Commission is attached hereto as Exhibit "B". With respect to the Applicant's technical ability, attached hereto as Exhibit "C" is a schedule listing the operators and their license numbers. There are no outstanding Consent Orders or Notices of Violation from DEP.
- (c) To the best of Applicant's knowledge, the provision by the Applicant of water and wastewater service to the Extension Area is consistent with the water and wastewater sections of the Martin County Comprehensive Plan at the time this Application is filed, as approved by the Department of Community Affairs.
- (d) Documentary evidence of the Applicant's ownership of the land on which its plants are constructed is attached hereto as Exhibit "D".
- (e) A description of the Extension Area is attached as Exhibit "A".
- (f) A copy of the detailed system map showing the proposed lines, treatment facilities, and the territory proposed to be served is attached hereto as Exhibit "E".

- (g) N/A
- (h) N/A
- (i) A copy of the official county tax assessment map or other map showing township, range and section, is attached hereto as Exhibit "E".
- (j) The existing lines and treatment facilities currently serving the Applicant's existing certificated water and wastewater service areas have sufficient capacity to serve the Extension Area. The Applicant's current water and wastewater systems serving the existing certificated water and wastewater service areas and the Extension Area have sufficient capacity to serve these customers.
- (k) N/A
- (l) N/A
- (m) The Applicant has been providing water and wastewater service to the customers on the list attached hereto as Exhibit "F".
- (n) The inclusion of the Extension Area within the Applicant's certificated water and wastewater service areas will not have any impact on the Applicant's rates or service availability charges.
- (o) The original and two copies of the tariff sheets reflecting the Extension

  Area are attached hereto as Exhibit "G".
- (p) The Applicant has not been able to locate the original certificate.
- (q) Rates for the Applicant are the subject of an Application to Increase Rates

that is currently before this Commission in Docket No. 070695-WS. The Company's last rate proceeding was in Docket No. 870981-WS, utilizing a test year ending June 30, 1987, which culminated in Order No. 20066, issued September 26, 1988. The Company also had a limited proceeding to increase wastewater rates under Docket No. 890978-SU culminating in Order No. 22079, issued October 23, 1989.

(r) Attached hereto as Exhibit "H" is an Affidavit regarding the current status of the Applicant's current Annual Report and Tariff on file with the PSC.

## REQUIRED NOTICES

- 1. Attached hereto as Exhibit "I" is an affidavit that the notice of actual application was given in accordance with Section 367.045(1)(a), Florida Statutes, and Rule 25-30.030, Florida Administrative Code, by regular mail to the following:
  - (a) the governing body of the municipality, county or counties in which the system or territory to be served is located;
  - (b) the privately owned water and wastewater utility that holds a certificate granted by the Public Service Commission and that is located within the county in which the utility or the territory proposed to be served is located;
  - (c) if any portion of the proposed territory is within one mile of a county boundary, the utility shall notice the privately owned utilities located in the bordering counties and holding a certificate granted by the Commission;

- (d) the regional planning council;
- (e) the Office of Public Counsel;
- (f) the Public Service Commission's Director, Division of the Commission Clerk and Administrative Services;
- (g) the appropriate regional office of the Department of Environmental Protection; and
- (h) the appropriate water management district;A copy of the Notice and a list of entities noticed shall accompany the affidavit.
- 2. Late Filed Exhibit "J" will be an affidavit that notice of actual application was given in accordance with Rule 25-30.030, Florida Administrative Code, by regular mail or personal delivery to each property owner in the Extension Area.
- 3. Late Filed Exhibit "K" will be an affidavit that the notice of application was published once a week in a newspaper of general circulation in the territory in accordance with Rule 25-30.030, Florida Administrative Code. A copy of the proof of publication will accompany the affidavit.

## FILING FEE

The number of water ERCs in the Extension Area is under 100 and the number of wastewater ERCs in the Extension Area is under 100 ERCs. Pursuant to Rule 25-30.020, Florida Administrative Code, the appropriate filing fee is

\$200.00 (\$100.00 for water and \$100.00 for wastewater). A check for the amount of the filing fee is included with this Application.

Respectfully submitted on this 19th day of June, 2008, by:

ROSE, SUNDSTROM & BENTLEY, LLP 2180 W. State Road 434, Suite 2118 Longwood, Florida 32779

and Ander

Telephone: (407) 830-6331 Facsimile: (407) 830-8522

MARTIN S. FRIEDMAN

For the Firm

## EXHIBIT "A"

## DESCRIPTION OF TERRITORY TO BE ADDED – MARTIN COUNTY

## **WATER**

Township 38 South, Range 42 East

## Section 49

- Commence from the Southeast corner of Section 49 and run 566.4 feet N64°34'57"W to the Point of Beginning, thence run S41°43'44"W a distance of 192.5 feet, thence run N47°59'27"W a distance of 551 feet, thence run N42°6'28"E a distance of 193 feet, thence run N47°53'32"W a distance of 80 feet, thence run N41°57'12"E a distance of 203 feet to a point located on the shoreline of the Intercoastal Waterway (Great Pocket), thence meander Southerly along the shoreline to a point located on said shoreline that is 412 feet N53°49'39"W from the point of commencement, thence run N47°30'31"W a distance of 139.8 feet, thence run S41°43'44"W a distance of 83.7 feet to the Point of Beginning.
- Commence from the Southeast corner of Section 49 and run S42°14'7"W a distance of 1,063 to the Point of Beginning, thence run S41°42'53"W a distance of 1,462.4 feet, thence run N47°59'55"W a distance of 259.4 feet, thence run N42°39'57"E a distance of 209.4 feet, thence run S48°5'11"E a distance of 77.8 feet, thence run N43°31'58"E a distance of 850 feet, thence run N47°51'0"W a distance of 215 feet, thence run N41°45'25"E a distance of 203 feet, thence run N47°54'17"W a distance of 166 feet, thence run N41°52'16"E a distance of 198 feet, thence run S48°8'55"E a distance of 532 feet to the Point of Beginning.

## Section 30

Commence from the Northeast corner of Section 30 and run S42°3'15"W a distance of 3,483.8 feet to the Point of Beginning, thence run S47°23'47"E a distance of 1,132 feet, thence run S42°38'33"W a distance of 1,267 feet, thence run N23°30'11"W a distance of 1,226 feet, thence run N41°52'38"E a distance of 770 feet to the Point of Beginning.

## **WASTEWATER**

Township 38 South, Range 42 East

## Section 30

Commence from the Northeast corner of Section 30 and run S42°3'15"W a distance of 3,483.8 feet to the Point of Beginning, thence run S47°23'47"E a distance of 1,132 feet, thence run S42°38'33"W a distance of 1,267 feet, thence run N23°30'11"W a distance of 1,226 feet, thence run N41°52'38"E a distance of 770 feet to the Point of Beginning.

## EXHIBIT "B"

(FINANCIAL INFORMATION)

# FINANCIAL SECTION

# COMPARATIVE BALANCE SHEET ASSETS AND OTHER DEBITS

ACCT.	ASSETS AND OTHER		<u> </u>					
		REF.	1	PREVIOUS		CURRENT		
NO.	in the state of th		)	YEAR	YEAR			
(a)	(b)	(c)		(d)	J	(e)		
1	UTILITY PLANT		T		1			
101-106	Utility Plant	F-7	\$	4,085,979	[\$	4,710,733		
108-110	Less: Accumulated Depreciation and Amortization	F-8	1 -	1,270,798	-	1,257,796		
	Net Plant		\$_	2,815,181	  \$_	3,452,937		
114-115	Utility Plant Acquisition adjustment (Net)	F-7	┢─		<del>-}</del> -			
116*	Other Utility Plant Adjustments	1-7	1 ~	<del></del>	1 -			
	Total Net Utility Plant		\$_	2,815,181	\$_	3,452,937		
	OTHER PROPERTY AND INVESTMENTS		┢		╅╌			
121	Nonutility Property	F-9	<b> </b> \$		s			
122	Less: Accumulated Depreciation and Amortization		*-		"-			
	Net Nonutility Property		<b> </b>		\$	·		
123	Investment In Associated Companies	F-10				<del> </del>		
124	Utility Investments	F-10	-		1 -			
125	Other Investments	F-10	_		-			
126-127	Special Funds	F-10	_		\			
	Total Other Property & Investments		\$_		\$_			
	CURRENT AND ACCRUED ASSETS				1			
131_	Cash		\$	-	\$	<del>-</del>		
132	Special Deposits	F-9	_		-			
133	Other Special Deposits	F-9			[ —	<del></del>		
134	Working Funds		_					
135	Temporary Cash Investments		_					
141-144	Accounts and Notes Receivable, Less Accumulated		-		1 —	· )		
_	Provision for Uncollectible Accounts	F-11		68,396		61,896		
145	Accounts Receivable from Associated Companies	F-12	-	33,570	<b>)</b> —	01,020		
146	Notes Receivable from Associated Companies	F-12	_		-	<del></del>		
151-153	Material and Supplies		_	<del></del>	1 -	<u> </u>		
161	Stores Expense		_		-			
162	Prepayments			750	<b> </b>	750		
171	Accrued Interest and Dividends Receivable			750				
172 *	Rents Receivable	<del></del> {			1 —	<u> </u>		
173 *	Accrued Utility Revenues	<del></del>			J —			
174	Misc. Current and Accrued Assets	F-12	_		1 —	<del></del> }		
	Total Current and Accrued Assets		<b>s</b>	69,146	\$	62,646		

<sup>\*</sup> Not Applicable for Class B Utilities

## COMPARATIVE BALANCE SHEET ASSETS AND OTHER DEBITS

ACCT.		REF.	PREVIOUS	CURRENT
NO.	ACCOUNT NAME	PAGE		YEAR
(a)	(b)	(c)	(d)	(e)
	DEFERRED DEBITS	1		
181	Unamortized Debt Discount & Expense	F-13	\$	\$
182	Extraordinary Property Losses	F-13		
183	Preliminary Survey & Investigation Charges			
184	Clearing Accounts			
185 *	Temporary Facilities			
186	Misc. Deferred Debits	F-14	50,913	81,082
187 *	Research & Development Expenditures			
190	Accumulated Deferred Income Taxes		18,156	18,821
	Total Deferred Debits	<u></u>	\$69,069_	\$ 99,903
	TOTAL ASSETS AND OTHER DEBITS		\$ 2,953,396	\$ 3,615,486

<sup>\*</sup> Not Applicable for Class B Utilities

## NOTES TO THE BALANCE SHEET

The space below is provided for important notes regarding the balance sheet.

COMPARATIVE BALANCE SHEET EQUITY CAPITAL AND LIABILITIES

ACCT.	EQUITY CAPITAL AND I				<b></b> _			
NO.	ACCOUNT NAME	REF				CURRENT		
(a)	(b)	PAGI	4	YEAR		YEAR		
\ <u>\\\\\\\\\\\\\\\\\\\\\\\\\\\\\\\\\\\\</u>	EQUITY CAPITAL	(c)	╀	(d)	┿.	(e)		
201	Common Stock Issued	1			1.			
204	Preferred Stock Issued	F-15	<b>∤</b> \$_	1,000	<b>S</b> _	1,000		
202,205 *	Capital Stock Subscribed	F-15	┨ -		_	· · · · · · · · · · · · · · · · · · ·		
203,206 *	Capital Stock Liability for Conversion	1	┨-		_			
207 *	Premium on Capital Stock	<del>                                     </del>	- 1		]_			
209 *	Reduction in Par or Stated Value of Capital Stock	<del> </del>	┨	<del></del>	-			
210 *	Gain on Resale or Cancellation of Reacquired	<del> </del>	┨ -		1 -			
	Capital Stock	1						
211	Other Paid - In Capital		-	1.650.554	<b>I</b> –			
212	Discount On Capital Stock	<u> </u>	-	1,679,531		1,955,203		
213	Capital Stock Expense	ļ <u></u>	<b> </b>		_	-		
214-215	Retained Earnings		l –		_			
216	Reacquired Capital Stock	F-16	١ ـ	333,812	1 _	211,862		
218	Proprietary Capital	<b>-</b>	_	•		<del> </del>		
210	(Proprietorship and Partnership Only)				1			
	(Froprietorship and Partnership Only)	L			1			
	Total Equity Capital	-	\$_	2,014,343	\$_	2,168,065		
221	LONG TERM DEBT				1			
222 *	Bonds	F-15	_	·	l			
	Reacquired Bonds		_		l _			
223 224	Advances from Associated Companies	F-17			I _			
224	Other Long Term Debt	F-17						
	Total Long Term Debt		<b>\$</b> _	_	<b>\$</b> _			
	CURRENT AND ACCRUED LIABILITIES			_ • •	1			
231	Accounts Payable			1,640		37,530		
232	Notes Payable	F-18	_	-,070	-	51,530		
233	Accounts Payable to Associated Companies	F-18	_	(6,716)	[ <del>-</del>	380,494		
234	Notes Payable to Associated Companies	F-18	_	(0,710)	ļ —	300,434		
235	Customer Deposits		_	18,115	[ <del>-</del>	18,800		
236		W/S-3	_	6,340		26,516		
237	Accrued Interest	F-19	_	(669)		(611)		
238	Accrued Dividends			(003)	—	(011)		
239	Matured Long Term Debt		_		I —	<del></del>		
240	Matured Interest		_	<del></del>	-			
241	Miscellaneous Current & Accrued Liabilities	F-20			-	<del></del>		
					-			
<u>.</u>	Total Current & Accrued Liabilities		\$	18,710	\$	462,729		

<sup>\*</sup> Not Applicable for Class B Utilities

# COMPARATIVE BALANCE SHEET EQUITY CAPITAL AND LIABILITIES

ACCT.	EQUIT CAPITAL AND LIS	REF.		CURRENT	
NO.				YEAR	
(a)	(b)	PAGE			
(4)	DEFERRED CREDITS	(c)	(d)	(e)	
251		]			
251	Unamortized Premium On Debt	F-13	\$	\$	
252	Advances For Construction	F-20	<del></del>		
253	Other Deferred Credits	F-21			
255	Accumulated Deferred Investment Tax Credits	<u></u>	23,297	22,591	
	Total Deferred Credits		\$ 23,297	\$ 22,591	
	OPERATING RESERVES	T			
261	Property Insurance Reserve	}	\$	\$	
262	Injuries & Damages Reserve				
263	Pensions and Benefits Reserve		<del></del>		
265	Miscellaneous Operating Reserves				
	Total Operating Reserves		\$	\$	
1	CONTRIBUTIONS IN ALD OF CONSTRUCTION				
271	Contributions in Aid of Construction	F-22	\$ <u>751,995</u>	\$ 901,995	
272	Accumulated Amortization of Contributions			- 4	
	in Aid of Construction	F-22	309,971	332,667	
	Total Net C.I.A.C.		\$ 442,024	\$ 569,328	
	ACCUMULATED DEFERRED INCOME TAXES				
281	Accumulated Deferred Income Taxes -				
1 1	Accelerated Depreciation		\$ 435,267	\$ 367,460	
282	Accumulated Deferred Income Taxes -				
1 1	Liberalized Depreciation				
283	Accumulated Deferred Income Taxes - Other		19,755	25,313	
	Total Accumulated Deferred Income Tax	<b>-</b>	\$ 455,022	\$ 392,773	
TOTAL E	QUITY CAPITAL AND LIABILITIES	· <b>**</b>	\$ 2,953,396	\$ 3,615,486	

## COMPARATIVE OPERATING STATEMENT

ACCT. NO. (a)	ACCOUNT NAME PAGE (b) (c) UTILITY OPERATING INCOME					CURRENT YEAR * (e)	
400	Operating Revenues	F-3(b)	\$	599,661	\$	£0£ 40a	
469, 530	Less: Guaranteed Revenue and AFPI	F-3(b)	┨"-	399,001	<b>1</b> °-	606,483	
	Net Operating Revenues	\$_	599,661	\$_	606,483		
401	Operating Expenses	F-3(b)	\$	551,412	\$	500,479	
403	Depreciation Expense: Less: Amortization of CIAC  Net Depreciation Expense	F-3(b) F-22	\$_ \$_	234,935 (24,066) 210,869	\$_ \$_	128,774 (22,696) 106,078	
406	Amortization of Utility Plant Acquisition Adjustment	E 201	<u> </u>		<b>-</b>		
407	Amortization Expense (Other than CIAC)	F-3(b)	-		<b>(</b> -	-	
408	Taxes Other Than Income	F-3(b) W/S-3	-	05 (24	1 –	3	
409	Current Income Taxes	W/S-3	-	85,624 (105,395)	-	86,940	
410.10	Deferred Federal Income Taxes	W/S-3	-	(18,460)	1 –	(67,705) 1,492	
410.11	Deferred State Income Taxes	W/S-3	-	(3,528)	l —	255	
411.10	Provision for Deferred Income Taxes - Credit	W/S-3		(749)	<b> </b>	(706)	
412.10	Investment Tax Credits Deferred to Future Periods	W/S-3	_	(149)	-	(700)	
412.11	Investment Tax Credits Restored to Operating Income	W/S-3	-	<del></del>	<u> </u>		
	Utility Operating Expenses		\$_	719,773	\$_	626,836	
	Net Utility Operating Income		\$_	(120,112)	\$	(20,353)	
469, 530	Add Back: Guaranteed Revenue and AFPI	F-3(b)			<del>                                     </del>		
413	Income From Utility Plant Leased to Others		_		l —		
414	Gains (losses) From Disposition of Utility Property		_		1 ~		
420	Allowance for Funds Used During Construction			1,339		5,591	
Total Utili	ty Operating Income [Enter here and on Page F-3(c)]		\$	(118,773)	<b>\$</b>	(14,762)	

<sup>\*</sup> For each account, Column e should agree with Cloumr f, g and h on F-3(b)

COMPARATIVE OPERATING STATEMENT (Cont'd)

SCHED	ATER ULE W-3 * (f)		STEWATER EDULE S-3 * (g)	OTHER THAN REPORTING SYSTEMS (h)
s	270,682	<b> </b> \$_	335,802	\$
\$	270,682	\$_	335,802	\$
\$ 2	241,072	\$_	259,407	\$
	29,026 (15,172)		99,748 (7,524)	-
\$	13,854	<b>\$</b> _	92,224	\$
	38,819 (22,370) 493 84 (233)		3 48,121 (45,335) 999 171 (473)	
s	271,719	\$	355,117	s
\$	(1,038)	\$	(19,316)	\$
	3,389		2,202	
\$	2,352	\$	(17,114)	\$

<sup>\*</sup> Total of Schedules W-3 / S-3 for all rate groups.

## COMPARATIVE OPERATING STATEMENT (Cont'd)

ACCT.		REF.	<del>, -</del>	DDESTATE	_	AT I STATE OF THE
NO.	ACCOUNT NAME	PAGE		PREVIOUS	1	CURRENT
(a)	(b)		ì	YEAR	1	YEAR
		(c)	╢	(d)	<del> </del>	(e)
Total Uti	lity Operating Income [from page F-3(a)]		\$_	(118,773)	\$_	(14,762)
	OTHER INCOME AND DEDUCTIONS	<u></u>	<b> </b>		┿	
415	Revenues-Merchandising, Jobbing, and	)	1		1	
	Contract Deductions		\$		<b> </b> \$	
416	Costs & Expenses of Merchandising	1	<b>-</b>		1*-	
	Jobbing, and Contract Work	<b>,</b>			1	
419	Interest and Dividend Income		-	(451)	] -	(809)
421	Nonutility Income		_		\ <b>-</b>	(00)
426	Miscellaneous Nonutility Expenses		-		l -	<del></del>
	Total Other Income and Deductions		<b>s</b> _	(451)	\$_	(809)
	TAXES APPLICABLE TO OTHER INCOME				<del>                                     </del>	
408.20	Taxes Other Than Income		\$		s	
409.20	Income Taxes		_			<del></del>
410.20	Provision for Deferred Income Taxes		_		-	
411.20	Provision for Deferred Income Taxes - Credit		_		] -	· · · · · · · · · · · · · · · · · · ·
412.20	Investment Tax Credits - Net		_	<del></del>		
412.30	Investment Tax Credits Restored to Operating Income				ļ —	
	Total Taxes Applicable To Other Income		\$_		\$_	
	INTEREST EXPENSE					
427	Interest Expense	F-19	\$	93,372	\$	106,379
428	Amortization of Debt Discount & Expense	F-13				
429	Amortization of Premium on Debt	F-13				
Total Interest Expense			\$	93,372	s_	106,379
	EXTRAORDINARY ITEMS	<del></del>	_		_	
433	Extraordinary Income	}	\$	1	\$	
434	Extraordinary Deductions		_		Ĭ	
409.30	Income Taxes, Extraordinary Items				_	
Total Extraordinary Items			\$	-	\$	
	NET INCOME		\$	(212,596)	\$	(121,950)

Explain Extraordinary Income: NONE	 		
	 <del></del>	<del></del>	 

## EXHIBIT "C"

## (OPERATORS)

James F. Eskew, Operator (Class "C" Water License No. 0004153, and Class "C" Wastewater License No. 0003640)

Ronald Cooler, Operator (Class "C" Wastewater License No. 0009224)

## EXHIBIT "D"

(DEEDS TO PLANT SITES)

THIS INDENTURE, Made the 28th day of <u>Decreber</u>, A.D. 1977, between WESTINGHOUSE ELECTRIC CORFORATION, a Delaware corporation, doing business in the City of Carel Springs, Broward County, Florido, and lawfully authorized to transact business in the State of Florido, party of the first part, and MILES GRANT WATER AND SEWER COMPANY, a Florida corporation, whose address is 5111 Southeast Miles Grant Road, of the City of Stuart, County of Martin, State of Florida, party of the second part,

WITNESSETH: That the sold party of the first part, for and in consideration of the sum of IEN DOLLAIS (\$10,00) and other good and valuable consideration to it in hand paid by the sold party of the second part, the receipt whereof is hereby acknowledged, has granted, bargained and sold to the sold party of the second part, its successors and assigns forever, those certain parcels of land situate, tying and being in Martin County, State of Florida, more particularly described an Schedula A attached hereto and made a part hereof;

SUBJECT TO: Covenants, restrictions, limitations, easements and reservations of record, applicable xaning laws, rules and regulations, real estate laws for the year 1977 and subsequent years;

And the solid party of the first part does hereby warrant the title to solid land and will defend the same against the lawful claims of all persons whomsoever claiming by, through and under the Grantor (party of the first part) herein.

IN WITNESS WHEREOF, the sold party of the first part has coused these presents to be executed in its name by its duly authorized afficers and/or attorney-in-fact and its corporate seal to be affixed, attested, the day and year first above written.

IN THE PRESENCE OF:	WESTINGHOUSE REGIRIC-COMPORATION BY:
Corporate Seed)	Attorney in-Tacy
STATE OF FLORIDA ) COUNTY OF BROHARD )	

1 HEREBY CERTIFY that on this 28thday of <u>December</u>, A.D. 19 77
personally appeared before me Ross P. Obley, Attorney-in-Fact and R.L. Hofmann,
Assistant Secretary, Westinghouse Electric Corporation.

to me known to be the person(s) who signed the foregoing instrument as such officer(s) and severally acknowledged the execution thereof to be their free act and deed as such officer(s) for the uses and purposes therein mentioned and that they affixed thereto the official seal of said corporation and that the said instrument is the act and deed of said corporation.

IN WITNESS WHEREOF, I have hereunto set my hand and afficial seel at Caral Springs said County and State, this 28th day of <u>December</u>, A.D. 1977

184 434 NE 2209 NOTAT

ROBERT E SHAPIRO, ESO.
SHAPOO O SLAFOUS
EATTONISTS AT LAY
BEATT EOR ON BROOKEL AVENUE
MAAR FLORICA INTE

My agrantisation deposition:
My agrantisation deposition at Lakes
are commission openits set, a mai
gonesia base commission an experiment

#### SCHEDULE A


## PARCELS OF REAL PROPERTY CONVEYED

## PARCEL I: SANITARY TREATMENT PLANT

A portion of Lot 16, HANSON GRANT, Commissioners Subdivision, as recorded in Plat Book "B", Page 59, of the Public Records of Dade County, Florida, described as follows:

COMMENCE at a point on the North boundary of said Lot 16, said point being the intersection of the North boundary of said Lot 16, and the westerly right-of-way line of Jackson Road as dedicated in HORSESHOE POINT, as recorded in Plat Book 3, Page 8, of the Public Records of Martin County, Florida; thence South 65° 55' 59" Mest, along the North boundary of said Lot 16, a distance of 149.73 feet; thence South 24° 04' 01" East, 45.66 feet to the POINT OF BEGINNING; thence South 28° 32' 33" East, 142.17 feet; thence North 61° 27' 27" East, 288.85 feet; thence South 28° 32' 33" East, 78.66 feet; thence South 77° 54' 19" Mest, 71.59 feet; thence South 63° 26' 26" Mest, 60.07 feet; thence South 16° 08' 40" East, 10.00 feet; thence South 47° 54' 56" Mest, 31.01 feet; thence South 33° 41' 36" West, 47.79 feet; thence South 00° 34' 24" East, 30.13 feet; thence southesterly along the arc of a tangent curve concave to the Northeast, having a radius of 100.00 feet, a delta of 59" 22' 52"; an arc distance of 183.64 feet; thence along a non-radially extended line South 13° 47' 08" East, 13.33 feet to a point on an arc of a non-tangent curve (a radial line thru said point bears North 25° 13' 59" East); thence northwesterly along the arc of said curve concave to the Mortheast, having a radius of.110.00 feet, a delta of 26° 18' 38", an arc distance of 50.51 feet; thence along a non-radially extended line South 43° 31' 35" West, 48.44 feet; thence North 60° 33' 55" West, 42.98 feet; thence along a non-radially extended line South 43° 31' 35" West, 48.44 feet; thence North 60° 33' 55" West, 42.98 feet; thence North 72° 00' 48" Mest, 58.22 feet; thence North 57° 16' 59" West, 53.69 feet; thence North 61° 27" 27" East, 49.37 feet; thence North 28° 32' 33" Mest, 143.74 feet; thence North 65° 55' S9" East, 20.07 feet to the Point of Beginning.

Said lands lying in Martin County, Florida.



Page 1 of 7 Pages

#### PARCEL II: LAKE AREA

(

A portion of Lot 16, HANSON GRANT, Commissioners Subdivision, as recorded in Plat Book "B", Page 59, of the Public Records of Dade County, Florida, described as follows:

COMMENCE at a point on the North boundary of said lot
16, said point being the intersection of the North
boundary of said lot 16 and the westerly right-of-way
line of Jackson Road, as dedicated in HORSESHOE POINT,
as recorded in Plat Book 3, Page 8, of the Public
Records of Martin County, Florida; thence North 65°
55' 59" East, along the North boundary of said lot
16 a distance of 50.28 feet; thence South 17° 57' 40"
East, 227.99 feet; thence South 16° 08' 40" East, 4.39
feet to the POINT OF BEGINNING; thence North 63° 26'
26" East, 60.07 feet; thence North 77° 54' 19" East,
71.59 feet; thence North 51° 00' 32" East, 169.13 feet;
thence North 68° 53' 11" East, 70.24 feet; thence
northeasterly along the arc of a tangent curve concave
to the Northwest, having a radius of 275.00 feet, a
delta of 15° 44' 42", an arc distance of 75.57 feet;
thence tangent to said curve North 53' 08". 30" East,
84.99 feet; thence southeasterly along the arc of a
tangent curve concave to the Southwest, having a radius
of 100.00 feet, a delta of 118° 55' 04", an arc distance
of 207.55 feet; thence South 82° 03' 33" West, 30.00
feet to a point on the arc of a radially tangent curve;
thence southerly along the arc of a said curve being
concave to the Mest, having a radius of 70.00 feet,
a delta of 35° 55' 48", an arc distance of 43.86 feet;
thence tangent to said curve South 27° 57' 21" Mest,
175.43 feet; thence South 36° 28' 58" East, 119.54 feet;
thence southwesterly along the arc of a tangent curve
concave to the Northwest, having a radius of 72.00 feet,
a delta of 97° 25' 06", an arc distance of 42.51 feet;
thence southerly along the arc of a tangent curve
concave to the Northwest, having a radius of 25.00 feet,
a delta of 97° 25' 06", an arc distance of 42.51 feet;
thence southerly along the arc of a tangent curve concave
to the East, having a radius of 125.00 feet, a delta of
40° 00" o" an arc distance of 87.27 feet; thence tangent
to said curve South 25° 38' East, 113.22 feet; thence
tangent of 94.25 feet; thence tangent curve con

thence westerly along the arc of a tangent curve, having a radius of 130.00 feet, a delta of 55° 29° 55", an arc distance of 125.92 feet; thence along a radially extended line South 29° 51' 29° Mest, 30.00 feet to a point on the arc of a radially tangent curve; thence northwesterly along the arc of said curve being concave to the Northeast and having a radius of 200.00 feet, a delta of 30° 20° 21", an arc distance of 105.90 feet; thence tangent to said curve North 29° 48' 10" Mest, 16.92 feet; thence northerly along the arc of a tangent curve concave to the East, having a radius of 75.00 feet, a delta of 59° 44' 44", an arc distance of 78.21 feet; thence tangent to said curve North 29° 56' 34" East, 488.11 feet; thence North 60° 29' 00" East, 135.35 feet; thence northeasterly along the arc of a tangent curve concave to the Northwest, having a radius of 200.00 feet, a delta of 38° 17' 17", an arc distance of

£ 434 m;2211

Page 2 of 7 Pages



#### (PARCEL II: LAKE ASEA - Continued)

133.65 feet; thence tangent to said curve North 22° 11' 44"
East, 95.57 feet; thence northerly and westerly along the
arc of a tangent curve concave to the Southwest, having
a radius of 35.00 feet, a delta of 164° 01' 43", an arc
distance of 100.20 feet; thence tangent to said curve
South 38° 10' 00" West, 110.83 feet; thence South 60°
29' 00" West, 196.77 feet; thence South 40° 57' 51" West,
240.45 feet; thence westerly along the arc of a tangent
curve concave to the Horth, having a radius of 40.00
feet, a delta of 74° 16' 08", an arc distance of 51.85
feet; thence tangent to said curve North 64° 46' 01" West,
18.05 feet; thence North 13° 47' 08" West, 13.33 feet to
a point on the arc of a non-tangent curve (radial line...
thru said point bears North 30° 02' 43" East); thence
northwesterly along the arc of said curve being concave
to the Northeast, having a radius of 100.00 feet, a delta
of 59° 22' 52", an arc distance of 103.64 feet; thence
to said curve North 00° 34' 24" West, 30.13 feet;
thence North 33° 41' 36" East, 47.79 feet; thence North
47° 54' 56" East, 31.01 feet; thence North 16° 08' 40"
West, 10.00 feet to the Point of Beginning.

Said lands lying in Martin County, Florida.

## PARCEL III: LIFT STATION (EAST)

A portion of Lot 16, HANSON GRAFT, Commissioners Subdivision, as recorded in Plat Book "B", Page 59, of the Public Records of Dade County, Florida, described as follows:

COMMENCE at the intersection of the centerline of Gave Road East and the East boundary of Section 19, Township 38 South, Range 42 East; thence North 66° 05' 44" East, along the centerline of said Cove Road East 259.01 feet; thence North 23° 30' 06" West 124.98 feet to the POINT OF BEGINNING; thence North 23° 36' 06" West, 20.00 feet; thence North 66° 29' 54" East, 31.69 feet; thence South 23° 30' 06" East, 20.00 feet; thence South 66° 29' 54" West, 31.69 feet to the Point of Beginning.

Said lands lying in Martin County, Florida.

% 434 to: 2212 Page 3 of 7 Pages



#### PARCEL IV: LIFT STATION (WEST)

A portion of Lot 16, HANSON GRANT, Commissioners Subdivision, as recorded in Plat Book "B", Page 59, of the Public Records of Dade County, Florida, described as follows:

A STATE OF THE PARTY OF THE PAR

CONGENCE at the intersection of the northerly right-ofway line of Cove Road East, and the East boundary of the WILLIAN LUKERT TRACT, as recorded in Deed Book 114, Page 228, of the Public Records of Palm Beach County, Florida; thence North 66° 22' 51" East, along the said north right-of-way line of Cove Road East, 78.52 feet; thence North 23° 37' 09" West, 86.88 feet to the POINT OF BEGINNING; thence North 68° 06' 24" West, 40.00 feet; thence North 21° 53' 36" East, 40.63 feet; thence South 68° 06' 24" East, 40.00 feet; thence South 21° 53' 36" West, 40.63 feet to the Point of Beginning.

Said lands lying in Martin County, Florida.

#### PARCEL V: WATER PLANT

A portion of Lot 16, HANSON GRANT, Commissioners Subdivision, as recorded in Plat Book "B", Page 59, of the Public Records of Dade County, Florida, described as follows:

COMMENCE at a point on the North boundary of said Lot 16, said point being the intersection of the North boundary of said Lot 16 and the westerly right-of-way line of Jackson Road as dedicated in HORSESHOE POINT, as recorded in Plat Book 3, Page 8, of the Public Records of Martin County, Florida; thence South 65° 55' 59" West, along the North boundary of said lot 16, a distance of 725.00 feet; thence South 65° 57' 55" West, 199.01 feet to the POINT OF BEGINNING; thence South 24° 02' 05" East, 143.50 feet; thence South 65° 57' 55" West, 123.04 feet; thence North 69° 02' 05" West, 202.94 feet; thence North 65° 57' 55" East, 266.54 feet to the Point of Beginning.

Said lands lying in Martin County, Florida.

Page 4 of 7 Pages

24 434 m:2213



#### PARCEL VI: WELL SITE NUMBER 1

A portion of Lot 16, HANSON GRANT, Commissioners Subdivision, as recorded in Plat Book "B", Page 59, of the Public Records of Dade County, Florida, described as follows:

DESCRIPTION STREET

CONCENCE at the intersection of the northerly right-ofmay line of Cove Road East and the East boundary of WILLIAM LUXERT TRACT, as recorded in Deed Book 114, Page 228, of the Public Records of Palm Beach County, Florida; thence North 66° 22' 51" East, along the said North right-of-way line of Cove Road East 317.13 feet; thence Horth 23° 37' 09" Mest, 45.00 feet to the POINT OF BEGINNING; thence North 23° 37' 09" Mest, 42.58 feet; thence North 66° 22' 51" East, 20.00 feet; thence South 23° 37' 09" East, 42.58 feet; thence South 66° 22' 51" Mest, 20.00 feet to the Point of Beginning.

Said lands lying in Martin County, Florida.

#### PARCEL VII: WELL SITE NUMBER 2

A portion of Lot 16, HANSON GRANT, Commissioners Subdivision, as recorded in Plat Book "B", Page 59, of the Public Records of Dade County, Florida, described as follows:

COMMENCE at the intersection of the northerly rightof-way line of Cove Road East and the East boundary of
the WILLIAN LUKERT TRACT, as recorded in Deed Book 114.
Page 228, of the Public Records of Palm Beach County,
Florida; thence North 66° 22' S1" East, along the
said North right-of-way of Cove Road East 538.BZ feet;
thence North 66° 05' 40" East, 290.76 feet; thence
North 23" 54' 20" West, 45.00 feet to the PBINT OF
BEGINNING; thence continue North 23" 54' 20" West,
62.87 feet; thence North 66° 05' 48" East, 70.00 feet;
thence South 23" 54' 20" East, 62.87 feet; thence
South 66° 05' 40" West, 70.00 feet to the Point of
Beginning.

Said lands lying in Martin County, Florida.

Page 5 of 7 Pages

35 434 nr 2214



## PARCEL VIII: WELL SITE NUMBER 3

A portion of Lot 16, HANSON GRAHT, Commissioners Subdivision, as recorded in Plat Book "B", Page 59, of the Public Records of Dade County, Florida, described as follows:

CONCENCE at the intersection of the northerly rightof-way line of Cove Road East and the East boundary
of WILLIAM LUXERT TRACT, as recorded in Deed Book 114,
Page 228, of the Public Records of Palm Beach County,
Florida; thence North 66° 22' 51" East, along the said
North right-of-way line of Cove Road East, 538.82 feet;
thence North 66° 05' 40" East, 609.59 feet; thence
North 65° 56' 37" East, 102.77 feet; thence Horth 24°
03' 23" West, 45.00 feet to the POINT OF BEGINNING:
thence continue North 24° 03' 23" West, 46.16 feet;
thence North 65° 56' 37" East, 20.00 feet; thence
South 24° 03' 23" East, 46.16 feet; thence South
65° 56' 37" West, 20.00 feet to the Point of Beginning.

Said lands lying in Martin County, Florida.

## PARCEL IX: WELL SITE NUMBER 4

A portion of Lot 16, HANSON GRANT, Commissioners Subdivision, as recorded in Plat Book "B", Page 59, of the Public Records of Dade County, Florida, described as follows:

COMMENCE at a point on the North boundary of said lot
16, said point being the intersection of the North boundary
of said lot 16, and the westerly right-of-way line of
Jackson Road as dedicated in HORSESHOE POINT, as recorded
in Plat Book 3, Page 8, of the Public Records of Martin
County, Florida; thence South 65° 55' 59" Mest, along
the Horth boundary of said lot 16, a distance of 725.00
feet; thence South 65° 57' 55" Mest, 1266.28 feet; thence
South 24° 02' 05" East, 993.95 feet to the POINT OF BEGINNING; thence continue South 24° 02' 05" East, 20.00
feet; thence South 65° 57' 55" Mest, 20.00 feet; thence
North 24° 02' 05" West, 20.00 feet; thence North 65° 57'
55" East, 20.00 feet to the Point of Beginning.

Said lands lying in Martin County, Florida.

## 434 mi 2215

Page 6 of 7 Pages

## PARCEL X: WELL SITE NUMBER 5

A portion of Lot 16, HANSON GRANT, Commissioners Subdivision, as recorded in Plat Book "B", Page 59, of the Public Records of Dade County, Florida, described as follows:

COMMENCE at a point on the North boundary of said Lot 16, said point being the intersection of the North boundary of said Lot 16, and the westerly right-of-way line of Jackson Road as dedicated in HORSESHOE POINT, as recorded in Plat Book 3, Page 8, of the Public Records of Martin County, Florida; thence South 65° 55° 59" West, along the North boundary of said Lot 16, a distance of 725.00 feet; thence South 65° 57' S5" West, 820.15 feet; thence South 24° 02' 05" East, 998.44 feet to the POINT OF BEGINNING; thence continue South 24° 02' 05" East, 20.00 feet; thence North 24° 02' 05" West, 20.00 feet; thence North 24° 02' 05" Mest, 20.00 feet to the Point of Beginning.

Said lands lying in Martin County, Florida.

## PARCEL XI: WELL SITE NUMBER 6

(

A portion of Lot 16, HANSON GRANT, Commissioners Subdivision, as recorded in Plat Book "B", Page 59, of the Public Records of Dade County, Florida, described as follows:

COMMENCE at a point on the North boundary of said lot 16, said point being the intersection of the North boundary of said Lot 16, and the westerly right-of-way line of Jackson Road as dedicated in HORSESHOE POINT, as recorded in Plat Book 3, Page 8, of the Public Records of Martin County, Florida; thence South 65° 55' 59" West, along the North boundary of said Lot 16, a distance of 725.00 feet; thence South 65° 57' 55" West, 470.04 feet; thence South 24° 02' 05" East, 802.54 feet to the POINT OF BEGINNING; thence continue South 24° 02' 05" East, 20.00 feet; thence South 65° 57' 55" West, 20.00 feet; thence Horth 24° 02' 05" West, 20.00 feet; thence Horth 55° 57' 55" East, 20.00 feet to the Point of Beginning.

4.34 年 7.77

Said lands lying in Martin County, Florida.

Page 7 of 7 Pages 8th 434 MII 2216

THIS INDENTURE, Made the // day of // A.D. 1985, between WESTINGHOUSE ELECTRIC CORPORATION, a Delaware corporation, doing business in the City of Coral Springs, Broward County, Florida, and lawfully authorized to transact business in the State of Florida, party of the first part, and MILES GRANT WATER AND SEMER COMPANY, a Florida corporation, where address is 5100 Southern the first part and the contract where address is 5100 Southern the first part and the corporation. whose address is 5300 Southeast Miles Grant Road, of the City of Stuart, County of Martin, State of Plorida, party of the second part.

MITNESSETH: That the said party of the first part, for and in consideration of the sum of TEN DOLLARS (10.00) and other good an valuable considerations to it in hand paid by the said party of the second part, the receipt whereof is hereby acknowledged, has granted, bargained and sold to the said party of the second part, its successors and assigns forever, that certain parcel of land situate, lying and being in Martin County, State of Florida, described as follows:

> A portion of Lot 16, RANSON GRANT, Commissioners Subdivision, as recorded in Plat Book \*B", Page 59, of the Public Records of Dade County, Plorida, described as follows:

> BEGINNING at the most westerly point of HILES GRANT CONDONINIUM II, according to the Declaration thereof as recorded in the Official Record Book 371, Page 192, of the Public Records of Martin County, Florida, thence South 24°02'05" East, along the westerly boundary of said MILES GRANT CONDONINIUM II, a distance of 81.34 feet; thence South 69°02'05" East, 125.00 feet; thence South 80°04'00" West, 452.08 feet; thence North 21°58'00" West, 60.00 feet; thence North 66°02'00" East, 350.00 feet to the POINT OF BECINATING BEGINNING.

> Said lands lying in Martin County, Plorida.

TO HAVE AND TO HOLD the same in fee simple forever.

SUBJECT TO: Covenants, restrictions, easements and reservations of record, applicable zoning laws, rules and regulations, real estate taxes for the year 1985 and aubsequent years;

And the said party of the first part does hereby varrant the title to said land and will defend the same against the lawful claims of all persons whomsoever claiming by, through and under the Grantor (party of the first part) herein.

IN WITNESS WHEREOF, the said party of the first part has caused these presents to be executed in its name by its duly authorized officers and/or attorney-in-fact and its corporate seal to be offixed, attested, the day and year first above written.

IN THE PRESENCE OF:

WESTINGHOUSE ELECTRIC CORPORATION

W. T. Gism,

Attorney-in-Pact

(Corporate Scall

BETURN IS "Florida National Properties, Inc. 1500 University Drive, 5th Floor Coral Springs, Francia 33065

1 of 2

35 657 will61

I HERROY CERTIFY that on this 1/4 day of Plocules, A.D. 1985, personally appeared before me W. T. Grimm, Attorney-in-fact, for Mestinghouse Slectric Corporation.

to me known to be the person who signed the foregoing instrument as such officer and he acknowledged the execution thereof to be his free act and deed as such officer for the uses and purposes therein mentioned and that he affixed thereto the official seal of said corporation and that the said instrument is the act and deed of said corporation.

IN WITNESS WHEREOP, I hereunto set my hand and official seal at Coral Springs, said County and State, this // day of / hereit , A.D. 1985.

STREET FARLES STREET OF FLORESCE EN COMPANIES ESP. MENT NATION STREET SANS ASSESSE TON, SON, J Hoyary Public

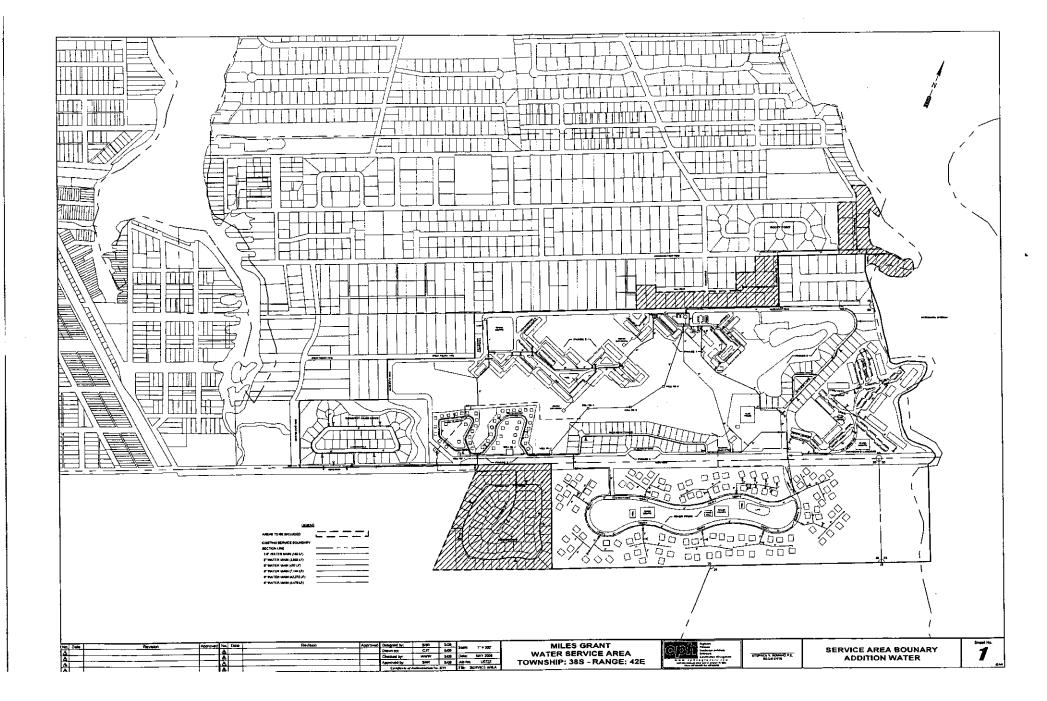
8 657 nui1162

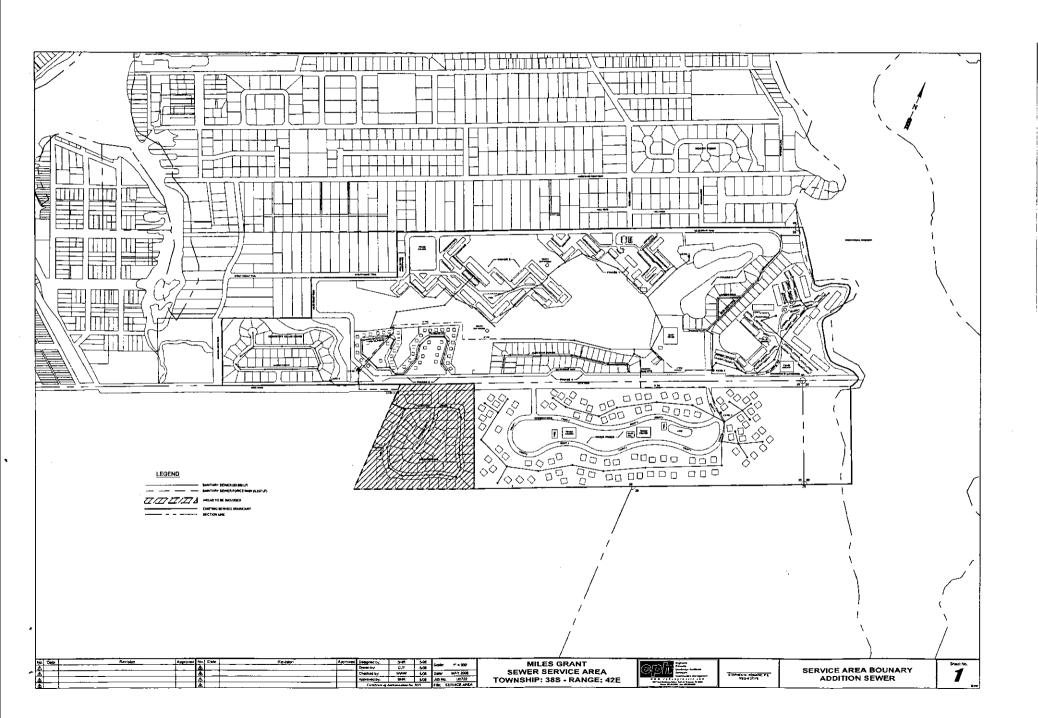
2 of 2

A STATE OF THE STA

## EXHIBIT "E"

## (DETAILED SYSTEM/EXTENSION TERRITORY MAPS)





## EXHIBIT "F"

(CUSTOMER INFORMATION)

## Rocky Point Water Only

Line# ACCT	NAME	DRESS Pre	SERVICE ADDRESS	MAILING	3 ST ZipCode	START DATE	*
1 6400107201		5734 SE	Horseshoe Point Rd	minanagirani	Stuart, FL 34997	6/20/1995	•
	Charles Wolfe	5754 SE	Horseshoe Point Rd		Stuart, FL 34997	2/25/1997	
3 6400108170		5974 SE	Horseshoe Point Rd	Same	Stuart, FL 34997	2/1/2005	
	Charles Smith	6002 SE	Horseshoe Point Rd	Same	Stuart, FL 34997	6/12/1995	
5 6400107172		6014 SE	Horseshoe Point Rd	Same	Stuart, FL 34997	11/7/1988	
	Peter Van Etten	6026 SE	Horseshoe Point Rd	Same	Stuart, FL 34997	12/16/1988	
7 6400107078		6038 SE	Horseshoe Point Rd	Same	Stuart, FL 34997	5/21/1997	
	John Houskamp	6050 SE	Horseshoe Point Rd	Same	Stuart, FL 34997	10/27/1988	
	Sandra Cramer	5542 SE	Hull Street	Same	Stuart, FL 34997	10/27/1998	
10 6400108150		5582 SE	Hull Street	Same	Stuart, FL 34997	8/31/1999	
11 6400206542	. •	5602 SE	Hull Street	Same	Stuart, FL 34997	4/8/1988	
12 6400108080		5622 SE	Hull Street	Same	Stuart, FL 34997	11/12/1996	
13 6400108101	•	5702 SE	Hull Street	Same	Stuart, FL 34997	2/9/1999	
14 6400108053		5722 SE	Hull Street	Same	Stuart, FL 34997		Private well was within 500' of reuse storage pond
	Gunnard Lempio	5731 SE	Hull Street	Same	Stuart, FL 34997		Private well was within 500' of reuse storage pond
16 6400108060	•	5751 SE	Hull Street	Same	Stuart, FL 34997		Private well was within 500' of reuse storage pond
and the second s	Gordon Brewer	5762 SE	Hull Street	Same	Stuart, FL 34997		Private well was within 500' of reuse storage pond
18 6400108031		5771 SE	Hull Street	Same	Stuart, FL 34997		Private well was within 500' of reuse storage pond
19 6400108001		5782 SE	Hull Street	Same	Stuart, FL 34997		Private well was within 500' of reuse storage pond
	Denise Shaughnessy	5791 SE	Hull Street	Same	Stuart, FL 34997		Private well was within 500' of reuse storage pond
21 6400108130	<u> </u>	4131 SE	Peterson Lane	Same	Stuart, FL 34997	8/24/1999	e de la companya de
22 6400108120		4140 SE	Peterson Lane	Same	Stuart, FL 34997	8/24/1999	
23 6400108110		4151 SE	Peterson Lane	Same	Stuart, FL 34997	8/24/1999	
24 6400107150		4201 SE	Peterson Lane	Same	Stuart, FL 34997	11/7/1988	
	omers located within the ex			X19254 <b>88</b> 899483).32.11.1243			<u>.</u>
ACCT	The state of the s	DRESS Pre	STREET	The state of the s		START DATE	
	David Kremser	5845 SE	General Lee Ter		Stuart, FL 34997	8/31/1999	
2 6400107043	•	5885 SE	General Lee Ter		Stuart, FL 34997	7/20/1985	
	William Lubeno	5905 SE	General Lee Ter		Stuart, FL 34997	7/20/1985	
4 6400107033		5925 SE	General Lee Ter		Stuart, FL 34997	3/8/1991	
5 6400108070		5945 SE	General Lee Ter		Stuart, FL 34997	11/9/1995	
	Raymond Harris	5965 SE	General Lee Ter		Stuart, FL 34997	7/20/1985	
	Dorothy Chidester	5985 SE	General Lee Ter		Stuart, FL 34997	9/17/1991	
8 6400107220		5995 SE	General Lee Ter		Stuart, FL 34997	9/18/1996	
9 6400107131	Horseshoe Point Clut	6005 SE	General Lee Ter		Stuart, FL 34997	7/20/1985	
10 6400107052	RA Bicknell	4377 SE	Jackson Dr		Stuart, FL 34997	7/20/1985	
11 6400107143	Ronald Brinkerhoff	4397 SE	Jackson Dr		Stuart, FL 34997	11/30/1990	
12 6400107210	Vernon Benton	5854 SE	Horseshoe Point Rd		Stuart, FL 34997	7/8/1996	
	Muriel Singleton	5874 SE	Horseshoe Point Rd		Stuart, FL 34997	7/20/1985	
14 6400108160	Barry Douglass	5894 SE	Horseshoe Point Rd		Stuart, FL 34997	1/24/2003	
15 6400107092	George Gazerwitz	5914 SE	Horseshoe Point Rd		Stuart, FL 34997	7/20/1985	
16 6400107101	Catherine Berard	5934 SE	Horseshoe Point Rd		Stuart, FL 34997	7/20/1985	
47 0400407445	17	FOE 4 OF	The second section is the Control of		Oh EL 04007	441014004	

Stuart, FL 34997

11/8/1991

17 6400107115 Vacant

5954 SE

Horseshoe Point Rd

## WOODRIDGE

LINE# ACCT TYPE	NAME	SERVICE ADDRESS	MAILING ADDRESS	ST ZipCode	START DATE
4 6400401343 RES	LAIRD, LOUIS	5310 SE RUNNING OAK CIR	Same	Stuart, FL 34997	1/28/1991
7 6400401351 RES	MCALLISTER, JOSEPH	5326 SE RUNNING OAK CIR	Same	Stuart, FL 34997	1/28/1991
9 6400401361 RES	LARSEN, HAROLD E	5342 SE RUNNING OAK CIR	Same	Stuart, FL 34997	1/28/1991
65 6400401620 RES	WESTLAKE, MD, ROBERT E	5056 SE BENTWOOD DR	Same	Stuart, FL 34997	5/2/1991
66 6400401611 RES	NORTON, ARTHUR L	5057 SE BENTWOOD DR	Same	Stuart, FL 34997	5/22/1 <del>9</del> 91
21 6400401222 RES	HUGHES, DIANE	5405 SE RUNNING OAK CIR	Same	Stuart, FL 34997	7/24/1991
8 6400401284 RES	DUVAL, PAUL J	5333 SE RUNNING OAK CIR	Same	Stuart, FL 34997	8/29/1991
22 6400401424 RES	VIRGA, SUSAN	5406 SE RUNNING OAK CIR	Same	Stuart, FL 34997	10/11/1991
67 6400401630 IRRG	WOODRIDGE HOA IRRG	BENTWOOD DR ISLAND	5381 SE RUNNING OAK CIR	Stuart, FL 34997	11/18/1991
17 6400401670 COML	WOODRIDGE HOA POOL	5381 SE RUNNING OAK CIR	Same	Stuart, FL 34997	1/14/1992
6 6400401295 RES	PLUMBER, GREGORY F	5325 SE RUNNING OAK CIR	Same	Stuart, FL 34997	2/27/1992
61 6400401641 RES	MILO, CHRIS	5040 SE BENTWOOD DR	Same	Stuart, FL 34997	4/7/1992
31 6400401161 RES	VEITCH, ROBERT	5453 SE RUNNING OAK CIR	Same	Stuart, FL 34997	6/12/1992
42 6400401092 RES	HAAKE, SUSAN E	5509 SE RUNNING OAK CIR	Same	Stuart, FL 34997	7/30/1992
29 6400401172 RES	SEILER, EDWARD	5445 SE RUNNING OAK CIR	Same	Stuart, FL 34997	8/20/1992
33 6400401151 RES	SEIGEL, WILLIAM	5461 SE RUNNING OAK CIR	Same	Stuart, FL 34997	10/19/1992
38 6400401124 RES	BARBRIE, NICHOLAS J	5485 SE RUNNING OAK CIR	Same	Stuart, FL 34997	10/19/1992
55 6400401551 RES	MILLIMAN, HAROLD J	5574 SE RUNNING OAK CIR	Same	Stuart, FL 34997	1/22/1993
53 6400401545 RES	SAWYER, MARY R	5566 SE RUNNING OAK CIR	Same	Stuart, FL 34997	3/15/1993
35 6400401141 RES	MURPHY, PATRICK	5469 SE RUNNING OAK CIR	Same	Stuart, FL 34997	4/26/1993
23 6400401212 RES	GIUSTINO, GAIL	5413 SE RUNNING OAK CIR	Same	Stuart, FL 34997	6/8/1993
27 6400401181 RES	TOLSON, ANNAMAE	5437 SE RUNNING OAK CIR	Same	Stuart, FL 34997	9/27/1993
44 6400401512 RES	GALANTE, CHRISTOPHE M	5518 SE RUNNING OAK CIR	Same	Stuart, FL 34997	9/27/1993
50 6400401041 RES	WYSONG, SAMUEL W	5549 SE RUNNING OAK CIR	Same	Stuart, FL 34997	12/21/1993
51 6400401030 RES	RHODES, HOWARD	5557 SE RUNNING OAK CIR	Same	Stuart, FL 34997	12/21/1993
20 6400401231 RES	IRELAND, JOSEPH	5397 SE RUNNING OAK CIR	Same	Stuart, FL 34997	2/7/1994
15 6400401241 RES	MCCARTHY, JOHN D	5365 SE RUNNING OAK CIR	Same	Stuart, FL 34997	3/15/1994
24 6400401202 RES	HICKMAN, CINDY L	5421 SE RUNNING OAK CIR	Same	Stuart, FL 34997	3/15/1994
48 6400401533 RES	POTTER, RICHARD E	5534 SE RUNNING OAK CIR	Same	Stuart, FL 34997	5/6/1994
11 6400401265 RES	MUMFORD, CINDY	5349 SE RUNNING OAK CIR	Same	Stuart, FL 34997	7/15/1994
37 6400401132 RES	WALTON, WILLIAM T	5477 SE RUNNING OAK CIR	Same	Stuart, FL 34997	7/15/1994
14 6400401381 RES	DALTNER, JOSEPH R	5358 SE RUNNING OAK CIR	Same	Stuart, FL 34997	11/8/1994
25 6400401191 RES	PEACE, JOHN T	5429 SE RUNNING OAK CIR	Same	Stuart, FL 34997	11/8/1994
36 6400401483 RES	O'MARA, IMELDA A	5470 SE RUNNING OAK CIR	Same	Stuart, FL 34997	4/6/1995
19 6400401411 RES	SWADER, RAYMOND D	5390 SE RUNNING OAK CIR	Same	Stuart, FL 34997	7/26/1995
62 6400401590 RES	HOPEK, STAN	5041 SE BENTWOOD DR	Same	Stuart, FL 34997	12/24/1995
40 6400401100 RES	CAMUCCIO, MARIO J	5501 SE RUNNING OAK CIR	Same	Stuart, FL 34997	11/12/1996
18 6400401404 RES	COUTTS, CURTIS A	5382 SE RUNNING OAK CIR	Same	Stuart, FL 34997	2/25/1997
39 6400401112 RES	GRELL, MARY JO	5493 SE RUNNING OAK CIR	Same	Stuart, FL 34997	2/25/1997

#### WOODRIDGE

60 6400401582 RES	WRIGHT , NANCY	5033 SE BENTWOOD DR	Same	Stuart, FL 34997	2/25/1997
46 6400401680 RES	MERCER, JAMES	5526 SE RUNNING OAK CIR	Same	Stuart, FL 34997	5/14/1997
30 6400401693 RES	ZACKEY, G C	5446 SE RUNNING OAK CIR	Same	Stuart, FL 34997	6/3/1997
64 6400401702 RES	YEZZO, ANGELIA	5049 SE BENTWOOD DR	Same	Stuart, FL 34997	6/3/1997
34 6400401711 RES	LUTZ, LESLIE	5462 SE RUNNING OAK CIR	Same	Stuart, FL 34997	9/16/1997
41 6400401491 RES	KISIEL, HENRY	5502 SE RUNNING OAK CIR	Same	Stuart, FL 34997	2/23/1998
16 6400401391 RES	GUNNING, MELAINEY	5374 SE RUNNING OAK CIR	Same	Stuart, FL 34997	3/13/1998
59 6400401650 RES	BURTON, KENNETH C	5032 SE BENTWOOD DR	Same	Stuart, FL 34997	5/14/1998
43 6400401081 RES	HANSEN, THEODORE	5517 SE RUNNING OAK CIR	Same	Stuart, FL 34997	10/27/1998
1 6400401322 RES	HYDE, BRETT	5301 SE RUNNING OAK CIR	Same	Stuart, FL 34997	3/11/1999
28 6400401440 RES	PINEAU, JOHN	5438 SE RUNNING OAK CIR	Same	Stuart, FL 34997	3/16/1999
57 6400401561 RES	SLOSSBERG, PHYLLIS	5017 SE BENTWOOD DR	Same	Stuart, FL 34997	6/23/1999
58 6400401572 RES	LARSEN, THOR E	5027 SE BENTWOOD DR	Same	Stuart, FL 34997	8/24/1999
32 6400401460 RES	PHIPPS, JEANNINE A	5454 SE RUNNING OAK CIR	Same	Stuart, FL 34997	8/31/1999
26 6400401431 RES	SCHUMER, JOHN	5430 SE RUNNING OAK CIR	Same	Stuart, FL 34997	2/29/2000
12 6400401370 RES	CLYNES, RICHARD	5350 SE RUNNING OAK CIR	Same	Stuart, FL 34997	6/12/2000
47 6400401060 RES	MADSEN, MICHAEŁ	5533 SE RUNNING OAK CIR	Same	Stuart, FL 34997	9/14/2000
2 6400401332 RES	DONN, DAVID A	5302 SE RUNNING OAK CIR	Same	Stuart, FL 34997	2/9/2001
54 6400401011 RES	MOZZONI, DAVID T	5573 SE RUNNING OAK CIR	Same	Stuart, FL 34997	11/6/2001
56 6400401661 RES	PETRIC, CHRISTIAN	5016 SE BENTWOOD DR	Same	Stuart, FL 34997	4/11/2002
13 6400401251 RES	ABULONE, CAMILLE	5357 SE RUNNING OAK CIR	Same	Stuart, FL 34997	7/15/2002
49 6400401050 RES	BINGHAM, ERIC	5541 SE RUNNING OAK CIR	Same	Stuart, FL 34997	10/2/2002
45 6400401070 RES	STUDER, LARRY	5525 SE RUNNING OAK CIR	Same	Stuart, FL 34997	1/14/2003
52 6400401020 RES	KLOP, PHYLLIS	5565 SE RUNNING OAK CIR	Same	Stuart, FL 34997	5/12/2003
63 6400411630 RES	HINSPERGER, LYNN	5048 SE BENTWOOD DR	Same	Stuart, FL 34997	1/5/2005
5 6400401301 RES	RUSSICA, GERALD J	5317 SE RUNNING OAK CIR	Same	Stuart, FL 34997	2/1/2005
3 6400401311 RES	RUTLAND JR, LEONARD	5309 SE RUNNING OAK CIR	Same	Stuart, FL 34997	1/27/2006
10 6400401270 RES	RUTLEDGE, MARCELLA	5341 SE RUNNING OAK CIR	Same	Stuart, FL 34997	2/27/2006

EXHIBIT "G"

(TARIFFS)

# MILES GRANT WATER AND SEWER COMPANY WATER TARIFF

ORIGINAL SHEET NO. 3.2

(continued from Sheet No. 3.1)

TERRITORY SERVED

Township 38 South, Range 42 East

#### Section 49

Commence from the Southeast corner of Section 49 and run 566.4 feet N64°34′57″W to the Point of Beginning, thence run S41°43′44″W a distance of 192.5 feet, thence run N47°59′27″W a distance of 551 feet, thence run N42°6′28″E a distance of 193 feet, thence run N47°53′32″W a distance of 80 feet, thence run N41°57′12″E a distance of 203 feet to a point located on the shoreline of the Intercoastal Waterway (Great Pocket), thence meander Southerly along the shoreline to a point located on said shoreline that is 412 feet N53°49′39″W from the point of commencement, thence run N47°30′31″W a distance of 139.8 feet, thence run S41°43′44″W a distance of 83.7 feet to the Point of Beginning.

Commence from the Southeast corner of Section 49 and run S42°14'7"W a distance of 1,063 to the Point of Beginning, thence run S41°42'53"W a distance of 1,462.4 feet, thence run N47°59'55"W a distance of 259.4 feet, thence run N42°39'57"E a distance of 209.4 feet, thence run S48°5'11"E a distance of 77.8 feet, thence run N43°31'58"E a distance of 850 feet, thence run N47°51'0"W a distance of 215 feet, thence run N41°45'25"E a distance of 203 feet, thence run N47°54'17"W a distance of 166 feet, thence run N41°52'16"E a distance of 198 feet, thence run S48°8'55"E a distance of 532 feet to the Point of Beginning.

#### Section 30

Commence from the Northeast corner of Section 30 and run S42°3'15"W a distance of 3,483.8 feet to the Point of Beginning, thence run S47°23'47"E a distance of 1,132 feet, thence run S42°38'33"W a distance of 1,267 feet, thence run N23°30'11"W a distance of 1,226 feet, thence run N41°52'38"E a distance of 770 feet to the Point of Beginning.

John Hoy ISSUING OFFICER

Chief Regulatory Officer TITLE

# MILES GRANT WATER AND SEWER COMPANY WASTEWATER TARIFF

ORIGINAL SHEET NO. 3.2

(continued from Sheet No. 3.1)

#### **TERRITORY SERVED**

Township 38 South, Range 42 East

#### Section 30

Commence from the Northeast corner of Section 30 and run S42°3'15"W a distance of 3,483.8 feet to the Point of Beginning, thence run S47°23'47"E a distance of 1,132 feet, thence run S42°38'33"W a distance of 1,267 feet, thence run N23°30'11"W a distance of 1,226 feet, thence run N41°52'38"E a distance of 770 feet to the Point of Beginning.

John Hoy ISSUING OFFICER

Chief Regulatory Officer
TITLE

# EXHIBIT "H"

(AFFIDAVIT OF TARIFF AND ANNUAL REPORT)

#### **AFFIDAVIT**

#### STATE OF FLORIDA

#### COUNTY OF SEMINOLE

Before me, the undersigned authority, authorized to administer oaths and take acknowledgments, personally appeared MARTIN S. FRIEDMAN, ESQUIRE, who, after being duly sworn on oath, did depose on oath and say that he is the attorney for Miles Grant Water and Sewer Company; that Miles Grant Water and Sewer Company has water and wastewater Tariffs on file with the Public Service Commission; and that on June 12, 2008, he did verify on the Public Service Commission's website that Miles Grant Water and Sewer Company's 2007 Annual Report is on file with the Public Service Commission.

FURTHER AFFIANT SAYETH NAUGHT.

Sworn to and subscribed before me this the \day of June, 2008, by MARTIN S. FRIEDMAN, who is personally known to me.

TRINA L. COLLINS Expires March 4, 2012

Printed Name: Trina My Commission Expires:

# EXHIBIT "I"

(AFFIDAVIT OF NOTICE TO GOVERNMENTAL ENTITIES)

#### AFFIDAVIT OF MAILING

#### STATE OF FLORIDA

#### COUNTY OF SEMINOLE

Before me, the undersigned authority, authorized to administer oaths and take acknowledgments, personally appeared TRINA L. COLLINS, who, after being duly sworn on oath, did depose on oath and say that she is the secretary to Martin S. Friedman, Esquire, attorney for Miles Grant Water and Sewer Company, and that on the day of June, 2008, she did send by regular U.S. mail, a copy of the notice attached hereto to each of the utilities, governmental bodies, agencies, or municipalities, in accordance with the list provided by the Florida Public Service Commission, which is also attached hereto.

FURTHER AFFIANT SAYETH NAUGHT.

TRINA L. COLLINS

Sworn to and subscribed before me this  $\frac{16}{2}$  day of June, 2008, by Trina L. Collins, who is personally known to me.

Martin S. Friedman
Commission # DD242220 T
Expires August 18, 2008 nded Trey Fain : Insurance, Inc. 898-385-7619
House frey Fain : Insurance, Inc. 868-385-7619

NOTARY PUBLIC - STATE OF FLORIDA

Print Name

My Commission Expires:

lunger andu

### LIST OF WATER AND WASTEWATER UTILITIES IN MARTIN COUNTY (VALID FOR 60 DAYS) 06/10/2008 - 08/08/2008

**UTILITY NAME** 

**MANAGER** 

### **MARTIN COUNTY**

INDIANTOWN COMPANY, INC. (WS120) P.O. BOX 397 INDIANTOWN, FL 34956-0397

ROBERT M. POST, JR.

(772) 597-3113

LANIGER ENTERPRISES OF AMERICA, INC. (WS617)

2340 N.E. DIXIE HIGHWAY JENSEN BEACH, FL 34957-5952 REGINALD J. BURGE

(772) 334-3433

MILES GRANT WATER AND SEWER COMPANY (WS433)

200 WEATHERSFIELD AVENUE ALTAMONTE SPRINGS, FL 32714-4027 PATRICK C. FLYNN

(407) 869-1919

UTILITIES, INC. OF HUTCHINSON ISLAND (WS872)

200 WEATHERSFIELD AVENUE ALTAMONTE SPRINGS, FL 32714-4027 PATRICK C. FLYNN

(407) 869-1919

# LIST OF WATER AND WASTEWATER UTILITIES IN MARTIN COUNTY (VALID FOR 60 DAYS) 06/10/2008 - 08/08/2008

#### **UTILITY NAME**

**MANAGER** 

#### **GOVERNMENTAL AGENCIES**

CHAIRMAN, BOARD OF COUNTY COMMISSIONERS, MARTIN COUNTY 2401 S.E. MONTEREY ROAD STUART, FL 34996-3397

CITY OF STUART 121 S.W. FLAGLER AVE. STUART, FL 34994-2139

DEP SOUTHEAST DISTRICT 400 NORTH CONGRESS AVENUE WEST PALM BEACH, FL 33401

MAYOR, TOWN OF JUPITER ISLAND P. O. BOX 7 HOBE SOUND, FL 33475-0007

MAYOR, TOWN OF OCEAN BREEZE PARK P. O. BOX 1025 JENSEN BEACH, FL 34958-1025

MAYOR, TOWN OF SEWALL'S POINT 1 SOUTH SEWALL'S POINT ROAD STUART, FL 34996-6730

SO. FLORIDA WATER MANAGEMENT DISTRICT P.O. BOX 24680 WEST PALM BEACH, FL 33416-4680

TREASURE COAST REGIONAL PLAN. COUNCIL 301 EAST OCEAN BLVD, SUITE 300 STUART, FL 34994

# LIST OF WATER AND WASTEWATER UTILITIES IN MARTIN COUNTY (VALID FOR 60 DAYS) 06/10/2008 - 08/08/2008

**UTILITY NAME** 

**MANAGER** 

#### STATE OFFICIALS

STATE OF FLORIDA PUBLIC COUNSEL C/O THE HOUSE OF REPRESENTATIVES THE CAPITOL TALLAHASSEE, FL 32399-1300

OFFICE OF COMMISSION CLERK FLORIDA PUBLIC SERVICE COMMISSION 2540 SHUMARD OAK BOULEVARD TALLAHASSEE, FL 32399-0850

# EXHIBIT "J"

# (AFFIDAVIT OF NOTICE TO PROPERTY OWNERS)

TO BE LATE-FILED

# EXHIBIT "K"

# (AFFIDAVIT OF PUBLICATION)

# TO BE LATE-FILED