LAW OFFICES

Rose, Sundstrom & Bentley, LLP

2548 BLAIRSTONE PINES DRIVE TALLAHASSEE, FLORIDA 32301

FREDERICK L. ASCHAUER, JR. CHRIS H BENTLEY, P.A. ROBERT C. BRANNAN F. MARSHALL DETERDING JOHN R. JENKINS, P.A. KYLE L. KEMPER STEVEN T. MINDLIN, P.A. CHASITY H. O'STEEN WILLIAM E. SUNDSTROM, P.A. DIANE D. TREMOR, P.A. JOHN L. WHARTON

ROBERT M. C. ROSE (1924-2006)

(850) 877-6555 Fax (850) 656-4029 www.rsbattorneys.com CENTRAL FLORIDA OFFICE SANLANDO CENTER 2180 W. STATE ROAD 434, SUITE 2118 LONGWOOD, FLORIDA 32779 (407) 830-6331 Fax (407) 830-8522

REPLY TO CENTRAL FLORIDA OFFICE

MARTIN S. FRIEDMAN, P.A. BRIAN J. STREET

January 20, 2009

CHRISTIAN W. MARCELLI, OF COUNSEL (LICENSED IN NEW YORK ONLY)

HAND DELIVERY

Ann Cole, Commission Clerk Office of Commission Clerk Floridc a Public Service Commission 2540 Shumard Oak Boulevard Tallahassee, FL 32399

090034-WS

RE:

; Lake Utility Services, Inc.'s Application For Quick Take Docket No.: Amendment To Water Certificate No. 496-W and Wastewater Certificate No. 465-S To Extend Its Service Area In Lake County, Florida

Our File No.: 30057.167

Dear Ms. Cole:

Enclosed for filing is the original and twelve (12) copies of the Lake Utility Services, Inc.'s Application for Quick-Take Amendment to Water Certificate No. 496-W and Wastewater Certificate No. 465-S to Extend its Service Area in Lake County, Florida. Also, enclosed is this firm's check in the amount of \$200.00 representing the appropriate filing fee.

Should you have any questions concerning this matter, please do not hesitate to call me.

Very truly yours,

COM

2 maps forwarded to ECR

CHRISTIAN W. MARCELLI

Of Counsel

OPCRCP

CWM/tlc SSC Enclosures

SGA

CLK MONING

John P. Hoy, Chief Regulatory Officer (w/enclosures)

Richard J. Durham, Regional Vice President for Operations (w/o enclosures)

Patrick C. Flynn, Regional Director (w/enclosures)

Mr. Frank Seidman (w/enclosures)

Ms. Deborah Swain (w/enclosures)

FPSC-COMMISSION CLERK

BEFORE THE FLORIDA PUBLIC SERVICE COMMISSION

IN RE: Application Of Lake Utility Services, Inc. For Quick-Take Amendment To Water Certificate No. 496-W and Wastewater Certificate No. 465-S In Lake County, Florida

DOCKET NO. 0900 34- WS

APPLICATION FOR AMENDMENT TO CERTIFICATES OF AUTHORIZATION

Lake Utility Services, Inc. (the "Applicant"), by and through its undersigned attorneys, and pursuant to Section 367.045(2), Florida Statutes, and Rule 25-30.036(2), Florida Administrative Code, files this Application for Quick-Take Amendment of Water Certificate No. 496-W and Wastewater Certificate No. 465-S to extend its water and wastewater service areas to include the land more fully described in Exhibit "A" ("Extension Area"), in Lake County, and in support thereof states:

GENERAL INFORMATION

1. The exact name of the Applicant and the address of its principal business offices are:

Lake Utility Services, Inc. 200 Weathersfield Avenue Altamonte Springs, Florida 32714

and

c/o Utilities, Inc. 2335 Sanders Road Northbrook, IL 60062

1

DOCUMENT NUMBER-DATE

00480 JAN 208

FPSC-COMMISSION CLERK

2. The names and address of the persons authorized to receive notices and communications in respect to this application are:

Martin S. Friedman, Esquire Christian W. Marcelli, Esquire Rose, Sundstrom & Bentley, LLP 2180 W. State Road 434, Suite 2118 Longwood, FL 32779 Telephone: (407)830-6331 Facsimile: (407)830-8522 mfriedman@rsbattorneys.com

cmarcelli@rsbattornevs.com

- 3. The Applicant is making this Application because the Applicant has been requested to provide water and wastewater service to the Extension Area, which will serve the St. Faustina Parish. The Extension Area is adjacent to the Applicant's existing certificated water and wastewater service areas.
- 4. The approval of this Application is in the public interest because (a) there is a need for water and wastewater service to the Extension Area; (b) it is in the public interest for the Applicant, as the utility whose certificated water and wastewater service areas adjoin the Extension Area, to provide such service; and (c) the approval of the Application to amend the Applicant's water and wastewater certificates to include the Extension Area within its certificated water and wastewater service areas will not interrupt, curtail or otherwise affect the provision of water and wastewater service to existing customers. Attached hereto as Exhibit "B" is a letter from Lake County to the effect that it does not have water or wastewater service available to the Extension Area and that it does not object to service being provided by the Applicant.

Attached hereto as Exhibit "C" is the statement required by Rule 25-5. 30.036(2), Florida Administrative Code.

	INFORMATION REQUIRED BY RULE 25-30.036(3), FLORIDA ADMINISTRATIVE CODE
(a)	The Applicant's complete name and address is as shown above.
(b)	N/A
(c)	N/A
(d)	Documentary evidence of the Applicant's ownership of the land on which
	its plants are constructed is attached hereto as Exhibit "D".
(e)	A description of the Extension Area is attached as Exhibit "A".
(f)	N/A
(g)	N/A
(h)	N/A
(i)	A copy of the official county tax assessment map or other map showing
	township, range and section, is attached hereto as Exhibit "E".
(j)	N/A
(k)	N/A
(l)	N/A
(m)	The Applicant will water and wastewater service available to the St.
	Faustina Parish of Lake County, Florida. This will consist of providing
	water and wastewater services to an approximately 4,737 sq. ft. building
	containing 300 seats and two approximately 1,427 sq. ft. buildings

containing office space.

- (n) N/A
- (o) The original and two copies of the tariff sheets reflecting the Extension

 Area are attached hereto as Exhibit "F".
- (p) The Applicant has not been able to locate the original certificate.
- (q) Rates for the Applicant are the subject of an Application to Increase Rates that is currently before this Commission in Docket No. 070693-WS. The Company's last rate proceeding was an Overearnings Investigation in Docket No. 020567, utilizing a Commission-mandated test year ending December 31, 2002, which culminated in Order No. PSC-04-0404-FOF-WS, issued April 19, 2004.
- (r) Attached hereto as Exhibit "G" is an Affidavit regarding the current status of the Applicant's current Annual Report and Tariff on file with the PSC.

REQUIRED NOTICES

- 6. Late-filed Exhibit "H" will be an affidavit that the notice of actual application was given in accordance with Section 367.045(1)(a), Florida Statutes, and Rule 25-30.030, Florida Administrative Code, by regular mail to the following:
 - (a) the governing body of the municipality, county or counties in which the system or territory to be served is located;

- (b) the privately owned water and wastewater utility that holds a certificate granted by the Public Service Commission and that is located within the county in which the utility or the territory proposed to be served is located;
- (c) if any portion of the proposed territory is within one mile of a county boundary, the utility shall notice the privately owned utilities located in the bordering counties and holding a certificate granted by the Commission;
- (d) the regional planning council;
- (e) the Office of Public Counsel;
- (f) the Public Service Commission's Director, Division of the Commission Clerk and Administrative Services;
- (g) the appropriate regional office of the Department of Environmental

 Protection; and
- (h) the appropriate water management district;A copy of the Notice and a list of entities noticed shall accompany the affidavit.
- 7. Late-filed Exhibit "I" will be an affidavit that notice of actual application was given in accordance with Rule 25-30.030, Florida Administrative Code, by regular mail or personal delivery to each property owner in the Extension Area.
- 8. Late Filed Exhibit "J" will be an affidavit that the notice of application was published once a week in a newspaper of general circulation in

the territory in accordance with Rule 25-30.030, Florida Administrative Code. A copy of the proof of publication will accompany the affidavit.

FILING FEE

The number of water ERCs in the Extension Area is under 100 and the number of wastewater ERCs in the Extension Area is under 100 ERCs. Pursuant to Rule 25-30.020, Florida Administrative Code, the appropriate filing fee is \$200.00 (\$100.00 for water and \$100.00 for wastewater). A check for the amount of the filing fee is included with this Application.

Respectfully submitted on this 20th day of January, 2009, by:

ROSE, SUNDSTROM & BENTLEY, LLP Sanlando Center 2180 W. State Road 434, Suite 2118 Longwood, Florida 32779

Telephone: (407) 830-6331 Facsimile: (407) 830-8522

MADTIN C EDICI

For the Firm

6

EXHIBIT "A"

DESCRIPTION OF TERRITORY TO BE ADDED - LAKE COUNTY

WATER AND WASTEWATER

A portion of the North one-half (North 1/2) of Section 15, Township 24 South, Range 26 East, lying West of State Road 25 (US Highway number 27), Lake County, Florida being more particularly described as follows:

Begin at the intersection of the South line of the North one-half (North 1/2) of said section 15 with the westerly right-of-way line of State Road 25 according to the state of Florida, State Road department right-of-way map, Section 11200-2509; thence South 88°02'17" West along said South line of the North one-half (North 1/2) of said Section 15, a distance of 656.93 feet to a point on the arc of a non-tangent curve (radial line through said point bears North 24°08'40" East); thence northerly along the arc of said non-tangent curve, being concave to the East, having a radius of 92.00 feet, a central angle of 65°18'13", and arc distance of 104.86 feet; thence North 00°33'07" West, 74.00 feet; thence northwesterly along the arc of a tangent curve being concave to the Southwest, having a radius of 98.00 feet, a central angle of 94°12'12", an arc distance of 161.13 feet; thence South 85°14'41" West, 426.87 feet; thence South 83°55'27" West, 469.39 feet; thence South 85°29'04" West, 534.79 feet; thence westerly along the arc of a tangent curve being concave to the South, having a radius of 2015.00 feet, a central angle of 13°49'06" an arc distance of 485.97 feet (the last seven(7) courses described being coincident with the northerly limits of the clay road (Boggy Marsh Road) as currently maintained); thence North 52°08'05" West, 7.41 feet; thence North 66°23'04" West, 26.33 feet: thence North 79°42'45" West, 15.09 feet; thence North 48°36'21" West, 28.01 feet; thence North 06°10'28" West, 31.60 feet; thence North 20°27'55" West, 28.33 feet; thence North 34°48'36" West, 29.15 feet; thence North 04°58'16" East, 49.75 feet; thence North 56°20'25" East, 35.28 feet; thence North 49°12'19" East, 38.63 feet; thence North 20°14'26" East, 23.67 feet; thence North 29°46'29" East, 34.00 feet; thence North 35°55'40" West, 18.32 feet; thence North 36°24'31" West, 9.02 feet; thence North 12°43'21" East, 15.71 feet; thence North 37°15'11" East, 9.23 feet; thence North 51°31'55" East, 26.43 feet; thence North 82°43'14" East, 28.35 feet; thence North 33°57'05" East, 15.47 feet; thence North 09°07'31" East, 29.24 feet; thence North 32°46'12" East, 33.20 feet; thence North 29°56'09" East, 56.27 feet; thence North 31°02'35" East, 30.08 feet; thence North 12°22'58" East, 31.26 feet; thence North 17°46'26" East, 19.22 feet; thence North 40°49'35" East, 39.40 feet; thence North 01°08'40" East, 26.89 feet; thence North 06°15'55" East, 28.98 feet; thence North 01°22'54" East, 32.47 feet; thence North 02°35'39" East, 27.51 feet; thence North 09°01'59" East, 32.00 feet; thence North 06°12'43" East, 17.83 feet, thence North 22°20'29" East, 25.64 feet; thence North 32°33'34" East, 21.65 feet; thence North 87°42'23" East, 2188.30 feet; thence South 22°18'00" East along the westerly right-of-way line of said State Road 25, a distance of 923.55 feet to the point of beginning.

Said lands lying in Lake County, Florida containing 40.00 acres, more or less.

A portion of the North one-half (North 1/2) of Section 15, Township 24 South, Range 26 East, lying West of State Road 25 (US Highway number 27), Lake County, Florida being more particularly described as follows:

Commence at the intersection of the South line of the North one-half (North 1/2) of said section 15 with the westerly right-of-way line of State Road 25 according to the state of Florida, State Road Department right-of-way map, Section 11200-2509; thence South 88°02'17" West along the South line of the North one-half (North 1/2) of said section 15, a distance of 656.93 feet to the point of beginning, said point being a point on the arc of a nontangent curve (radial line through said point bears North 24°08'40" East); thence northerly along the arc of said non-tangent curve, being concave to the East, having a radius of 92.00 feet, a central angle of 65°18'13", an arc distance of 104.86 feet; thence North 00°33'07" West, 74.00 feet; thence northwesterly along the arc of a tangent curve being concave to the Southwest, having a radius of 98.00 feet, a central angle of 94°12'12", an arc distance of 161.13 feet; thence South 85°14'41" West, 426.87 feet; thence South 83°55'27" West, 469.39 feet; thence South 85°29'04" West, 534.79 feet; thence westerly along the arc of a tangent curve being concave to the South, having a radius of 2015.00 feet, a central angle of 13°49'06", an arc distance of 485.97 feet (the last seven (7) courses describes being coincident with the northerly limits of the clay road (Boggy Marsh Road) as currently maintained); thence North 52°08'05" West, 7.41 feet; thence South 74°07'08" West, 27.80 feet; thence South 71°42'54" West, 36.05 feet; thence South 64°25'59" West, 42.91 feet; thence South 75°03'46" West, 45.16 feet; thence South 73°36'21" West, 44.62 feet; thence South 71°03'29" West, 52.35 feet; thence North 73°58'20" West, 24.18 feet; thence South 45°19'12" West, 27.72 feet; thence South 73°03'05" West, 31.36 feet; thence South 81°47'29" West, 46.10 feet; thence South 86°22'45" West, 65.11 feet; thence South 84°57'36" West, 53.58 feet; thence South 87°17'59" West, 48.05 feet; thence South 88°09'57" West, 39.00 feet; thence South 87°56'37" West, 45.73 feet; thence South 89°51'17" West, 54.99 feet; thence North 89°53'40" West, 59.03 feet; thence South 88°18'51" West, 49.27 feet; thence South 88°29'00" West, 59.15 feet; thence South 87°34'30" West, 55.95 feet; thence South 02°26'42" East, 9.63 feet; thence North 88°02'17" East along the South line of the North one-half (North 1/2) of said section 15, a distance of 2952.39 feet to the point of beginning.

Said lands lying in Lake County, Florida containing 9.982 acres, more or less.

EXHIBIT "B"

(NO OBJECTION LETTER FROM LAKE COUNTY)



October 3, 2008

Mr. Scott R. Gosnell
Project Manager
Utilities Incorporated of Florida and Affiliates
200 Weathersfield Avenue
Altamonte Springs, Florida 32714

RE: Saint Faustina Catholic Church

Dear Mr. Gosnell.

Lake County does not provide services in this area. Saint Faustina Catholic Church located on Boggy Marsh Road is required to hook up to local utilities per their CFD.

If additional information is required, please feel free to contact me at 352 483-9005.

Sincerely.

Jim Stivender, Jr., P.E., P.L.S.

Public Works Director

RECEIVED

001 1 - 7168

EXHIBIT "C"

(OFFICER'S STATEMENT PURSUANT TO RULE 25-30.036(2))

STATEMENT REQUIRED UNDER RULE 25-30.036 FLORIDA ADMINISTRATIVE CODE

STATE OF FLORIDA

COUNTY OF SEMINOLE

BEFORE ME, the undersigned authority, authorized to administer oaths and take acknowledgments, personally appeared <u>PATRICK CFCYNN</u>, who, after being duly sworn on oath did depose on oath and say that he is the <u>RECIONAL DIRECTOR</u> for Lake Utility Services, Inc. (the "Utility"), and that he is authorized to make the following statements on behalf of the Utility:

- 1. The proposed new territory includes a maximum of 25 equivalent residential connections;
- 2. Upon investigation, and to the best of his knowledge, there is no other utility in the area of the proposed new territory that is willing and capable of providing reasonably adequate service to the proposed new territory and the persons or businesses requesting water and/or wastewater service have demonstrated to the Utility that service have demonstrated to the Utility that service is necessary because service is otherwise not available.

FURTHER AFFIANT SAYETH NAUGHT.

PATRICIC C. FLYAN REGIONAL

(Print Name and Title)

DIRECTOR

Sworn to and subscribed before me this 12 day of January, 2009, by Patrick C Flyon, who is personally known to me.

ANN M. RAPONI
NOTARY PUBLIC - STATE OF FLORIDA
COMMISSION # DD450231
EXPIRES 7/12/2009
BONDED THRU 1-888-NOTARY 1

Print Name: Ann M. Paponi

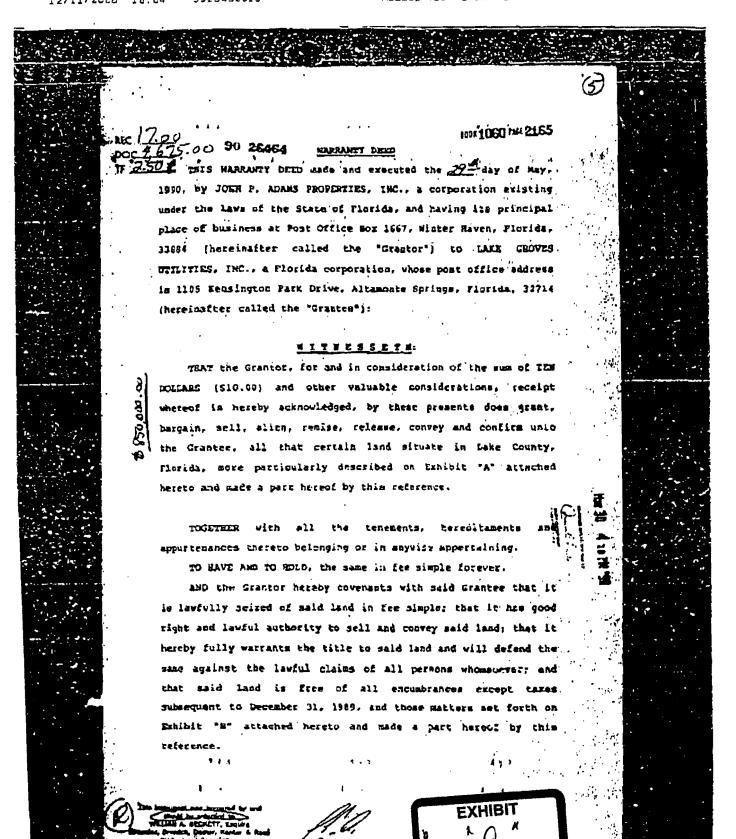
NOTARY PUBLIC

My Commission Expires: 7/2/209

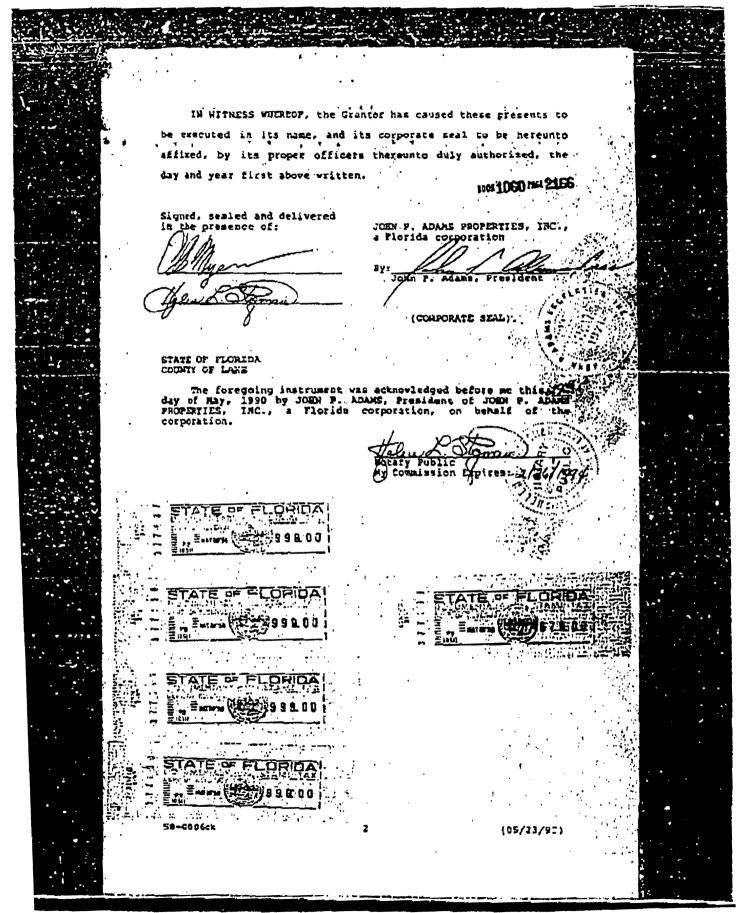
EXHIBIT "D"

(EVIDENCE OF LAND OWNERSHIP)

PAGE 85/88



PAGE 06/88



100x 1060 ract 2167

DESCRIPTIONS: (PARCEL NO. 1) 1001 1060 PM 2
BEGINNING, AT A POINT THAT IS 12.51 FEET SOUTH AND 298.75 FEET
EAST OF THE SOUTHEAST CORNES OF THE NORTHEAST 1/4 OF SECTION 22.
TOWNSHIP 24 SOUTH, RANGE 28 EAST, OF THE TALLAMASSEE MERBIAN, ON
THE WEST RIGHT-OF-WAY LINE OF STATE ROAD 25 (U.S. MICHWAY 27);
RUM THENCE N.2178'45', W ALONG SAID RIGHT-OF-WAY LINE 655.45
FEET, SAID LINE BEING PARALLEL TO AND 80 FEET SOUTHWESTERLY FROM
THE CENTERINE OF PAYEMENT: THENCE SOUTE'20'.W, 3363.71 FEET
TO THE WEST LINE OF THE EAST, 1/4 OF THE NORTHWEST 1/4 OF SAID
SECTION: THENCE S. DOTT'35'.W ALONG SAID LINE 814.27 FEET;
THENCE N.69'08'20'.E 3602.31 FEET TO POINT OF BEGINNING.

AND (PARCEL NO. 2)

COMMENCE AT A POINT 852.17 FEET SOUTH AND \$48.33 FEET EAST OF THE MORTHEAST CORNER OF THE SOUTHEAST 1/4 OF SECTION 2". TOWNSHIP 24-SOUTH, RANCE 28 EAST ON THE WEST RIGHT-OF-WAY OF STATE ROAD NO. 25 (U.S. NICHWAY 27), RUN THENCE N.21.3"45", W. ALONG SAID RIGHT-OF-WAY, 868.70 FEET, SAID UNE BEING PARALLEL WITH AND 80 FEET SOUTHWESTERLY FROM THE CENTERLINE OF PAVEMENT; THENCE S.BSTOB'20", 550.30 FEET TO THE FOINT OF BECKNING: THENCE CONTINUE S.BSTOB'20", JOS1.92 FEET TO THE WEST LINE OF THE NORTHEAST 1/4 OF THE SOUTHWEST 1/4 OF SAID SECTION 22: THENCE S.OCTOT'35", W. ALONG SAID LINE, 631.12 FEET TO THE SOUTHWEST CORNER OF THE NORTHEAST 1/4 OF THE NORTHEAS LESS AND EXCEPT: ANY PORTION THEREOF LYING WITHIN THE SOUTH 1/2 OF THE HORTH 1/2 OF THE SE 1/4 OF SAID SECTION 22.

THE ABOVE DESCRIBED PROPERTY IS ALSO DESCRIBED AS FOLLOWS:

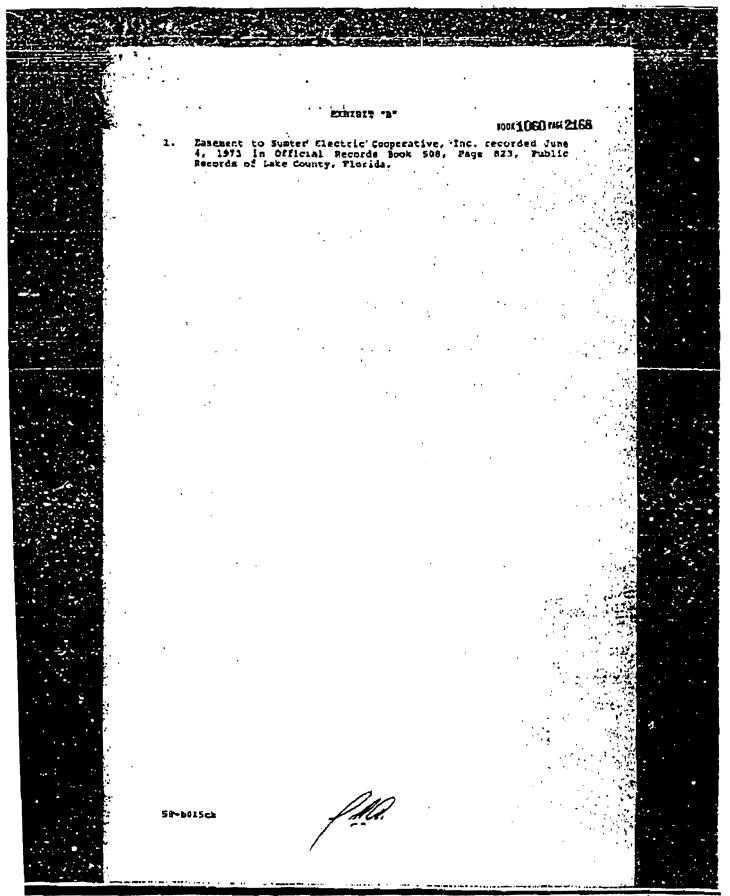
WETES & BOUNDS

DESCRIPTION THAT PART OF SECTIONS 22 & 23, TOWNSHIP 24 SOUTH, RANGE 28 SAST, LANC COUNTY, FLOREDA DESCRIBED AS FOLLOWS:

beginning at a population feet south and 297.74 feet east of the SCRIPTEAST COMES OF THE MS 1/4 OF SECTION 22. TOWNSHIP 24 SOUTH, REMOVE 26 EAST, LANE COUNTY, FLORIDA ON THE WEST RIGHT-OF-WAY LIFE RANGE 26 CAST, LAKE CRAPTY, FLORIDA ON THE WEST RONT-OF-WAY LIFE OF U.S. MICHEAY NO. 27 (STATE ROAD NO.28); THENCE RESIDENCE THE SAID WEST HIGHT-OF-WAY LINE 855.48
FEET; THORICE SAID THE SAID WEST HIGHT-OF-WAY LINE 855.48
FEET; THORICE SAID SECTION. 3360.01 FEET TO THE WEST LINE 0F
THE EAST 1/4 OF THE NW 1/4 OF SAID SECTION 22. THENCE
SCOTHOSET. ALONG SAID WEST LINE 810.90 FEET TO THE
MONTHWEST COPPER OF THE ME 1/4 OF NE 1/4 OF SW 1/4. SAID SECTION
22. THORICE SCOTSOZOFE, ALONG THE WEST LINE OF SAID NE 1/4 OF SW 1/4. A DISTANCE OF 882.38 FEET TO THE SOUTHWEST
COMPER OF SAID NE 1/4 OF NE 1/4 OF SW 1/4 OF SW 1/5. A
DISTANCE OF 884.77 FEET TO THE SCUTHWEST CORNER OF THE MORTH 1/4
OF THE SE 1/4 OF SAID SECTION 22; THENCE N.BETSI'SI'E ALONG
THE SOUTH LINE OF SAID MORTH 1/4 OF SE 1/4, A DISTANCE OF 2387.37
FEET; PREDICE N.OFTOTSES, 846.32 FEET; THENCE N.BETSI'SI'E
557.13 FEET TO THE POINT OF BEGINNING. 557.13 FEET TO THE POINT OF BEGINNING

> Labor # 1 Disput an Impared on

PAGE 09/08



4 A M C O F D R M 3 3

This Warranty Deed Made and executed the 2nd N 12 1082 Px February

THREE SEASONS DEVELOPMENT CORP. a corporation existing under the laws of the State of Florida . and having its principal place of business of P. O. Box 15797, Orlando, Florida 32808 heremalter called the granter, to


UTILITIES, INC. OF FLORIDA Turbose postoffice address is 2335

Sandus Road Horhbrook.

heremafter called the grantee:

Witnesseth: That the granter, for and in consideration of the sum of \$ 10.00 enhable considerations, receipt whereof is hereby acknowledged, by these presents does grant, bargain, sell, alien, remise, release, convey and confirm unto the grantee, all that certain land situate in County, Florida, nix:

The South 50 feet of the East 50 feet of Lot 15 in THE FOUR WINDS SUBDIVISION in Lake County, Florida, according to the Plat thereof as recorded in Plat Book 23, Page 45, Public Records of Lake County, Florida.



3

ŧ

5

Toacther with all the tenements, hereditaments and appurtenances thereto belonging or in wise appertaining.

To Have and to Hold, the same in fee simple forever.

And the grantor hereby covenants with said grantee that it is lawfully seized of sold land in fee simple, that it has good right and lawful outhority to sell and convey said land; that it hereby fully warrants the title to said land and will defend the same against the lowful claims of all persons whomsaever; and that said land is free of all encumbrances

In Wilness Whereof the granter has caused these presents to he executed in its name, and its corporate seal to be hereunto offixed, by its proper officers thereunto duly outhorized, the day and year first above written.

KETESP.

THREE SEASONS DEVELOPMENT CORP.

Signed, xealed and delivered in the presence of:

STATE OF

FLORIDA

GOUNTY OF ORANGE

I HEREBY CFRIIFY that on this day, before me, an officer duly authorized in the State and County storesaid to take arbnouledgmount, H. DUANE JULIAN

President work

in the foregoing deed, and that they weightly acknowledged executing the same so the prevence of two subscribing witnesses freely and unfuntably under authority duly verted in them by said enepocition and that the soal alliend thereto is the true corporate seal of said enepocition.

WITNESS my hand and otherial real in the County and State last eleverand thin 3rd day of February . A D 19 83. ... s menty and

This Instrument prepared by:

1. J. hen

NOTARY PUBLIC, State of Florida at Largely Commission expires:

HOTTRY PUPILS STATE OF FIGHTON AT TARGE

THE INSURANCE CONTRACT. THIS INSTHUMENT WAS PHEPANED BY CLASS SUCH COURT A INCOENT TO TITLE INS

WARRANTY DEED

This Warranty Deed Mode and executed the 12 day of October A.D. 1984 by CARR WATER SERVICE, INC.

a corporation existing under the lows of Florida , and having its principal place of business at 2519 S. Lakeshore Drive, Clermont, FL 32711 hereinafter called the grantor, to

UTILITIES, INC. OF FLORIDA, a Florida corporation whose postoffice address is 200 Weathersfield Avenue, Altamonte Springs, FL 32714 hereinofter called the grantee:

(Wherever used herein the terms "granter" and "eranter" lackeds all the parties to the instrument and the heirs, legal expresentatives and surgest of individuals, and the successors and satisfies of corporations)

Witnesselh: That the granter, for and in consideration of the sum of \$ 10.00 and other valuable considerations, receipt whereof is hereby acknowledged, by these presents does grant, bargain, sell, olien, remise, release, convey and confirm unto the grantee, all that certain land situate in County, Florida, viz:

The East 100 feet of Lots 1, 2, 4 3, Block I, Minnehaha Beach Subdivision, as recorded in Plat Book 8, Page 48, Public Records of Lake County, Florida.

THE CONSIDERATION FOR THIS DEED IS NOMINAL.

THIS INSTRUMENT PREPARED BY:

ROBERT W. WILSON

AKERMAN, SENTERFITT & EIDSON

17TH FLOOR CNA BUILDING - P. O. BOX 231

ORLANDO, FLORIDA 32802

Together with all the tenoments, hereditaments and appurtenances thereto belonging or in anywise appertaining.

To Have and to Hold, the same in fer simple forever.

And the granter hereby covenants with sold grantee that it is lowfully seised of said land in fee simple; that it has good right and lawful authority to sell and convey said land; that it hereby fully warrants the title to said land and will defend the same against the lawful claims of all persons whomsoever; and that said land is free of all encumbrances except taxes accruing subsequent to December 31, 1983.

(CORPORATE SEAL)

Address

In Wilness Whereof the grantor has caused these presents to be executed in its name, and its carporate seal to be hereunto affixed, by its proper officers thereinto duly authorized, the day and year first above written.

My commission expires: NOTARY PUBLIC THORPOA AT TAKE MAX COMMISSION, CHOOSIAA H. 1984 HESSION HANDERS OF THE COMMISSION

	• • •
ATTEST: N. A.	CARR WATER SERVICE, INC.
Stanged, sealed and delivered in the presence of:	By Margary Horas
Many Rouse	By Margaret Corr
STATE OF FLORIDA COUNTY OF LAKE	}
1 HEREBY CERTIFY that m this day, before me, an afficer personally appeared PIPA GAMBY CAMP	dolt authorised in the State and County algresold to take acknowledgments,
wril known to me to be the President and In the foregoing dead, and that they were ally acknowledged executing under authority duly vested in them by sold corporation and that the WITNESS my hand and ufficial seal in the County and State	
(NOTARIAL SEAL) This Instrument prepared by:	Man Russe

to then I mais

This instrument was prepared by

Be 40671 Deed (STATUTORY FORM-SECTION 689 02 FS.)

BORNSTEIN & PETREE 125 South Court Avenue ORLANDO, FLORIDA 22501

r.

÷ et.

892 RAGE 1981

This Indenture, Mode this 30th

day of July

1986 , Between

JOANNE SNIDER

of the County of

, State of

, grantor*, and

UTILITIES, INC., of FLORIDA, a Florida corporation,

whose post office address is 2335 Sanders Road, Northbrook, Illinois 60062

of the County of

. State of

理iftreperth, that said granter, for and in consideration of the sum of TEN AND NO/100ths (\$10.00)

ond other good and valuable considerations to said grantor in hand pold by said grantee, the receipt whereof is hereby acknowledged, has granted, bargained and sold to the said grantee, and grantee's heirs and assigns larever, the following described land, situate, lying and being in Lake

County, Florida, ta-wit:



The South 35 feet of the West 50 feet of SE 1/4 of SE 1/4 of Section 31, Township 22 South, Range 26 East, Lake County, Florida.

Subject to easement for ingress and egress over and across South 10 feet thereof. $\overline{\mathbb{Z}}$

Subject to mortgages of record.

Subject to taxes for the year 1986.

(2) 18



and said grantor does hereby fully warrant the title to said land, and will defend the same against the lawful claims of all persons whomspever.

* "Grantor" and "grantee" are used for singular or plural, as context requires.

n Bitness Cherent, Grantor has he greed, sealed and delivered in our presences	reunto set grantor's hand and seal the day and year first obo	>ve •
Janua Bouston	Janua Gride	
/ Mary Les	JOANNE SNIDER	

STATE OF CRANGE

I MERERY CERTIFY that on this day before me, an officer duly qualified to take acknowledgments, personally oppeared

JOANNE SNIDER

to me known to be the person - described in and who executed the foregoing instrument and acknowledged before me that 8 he executed the same.

WITNESS my hand and afficial seal in the County and State last aforesaid this 30th day of

My commission expires-

MOTARY PURITE STATE OF PLOSTER! #7 CAMMISSION ELF. MR 13,1986 BONDED THRY SCREEKL IME. WIR. J

87 18232

WARRANTY DEED

THIS INDENTURE, Made this 2/4 day of Capacit 1

, 1987,

PEC 7.00 DOC 5.00 CC 3.00.

between FRANKLIN D. LONGENBACH, by and through his Attorneyin-Fact, ROBERT SWENSON, of the County of Monroe, State of
Pennsylvania, grantor, and UTILITIES, INC. OF FLORIDA, whose
post office address is 200 Weathersfield Avenue, Altamonte
Springs, Florida 32701, grantee,

WITNESSETH, That said grantor, for and in consideration of the sum of TEN AND NO/100 (\$10.00) DOLLARS, and other good and valuable considerations to said grantor in hand paid by said grantee, the receipt whereof is hereby acknowledged, has granted, bargained and sold to the said grantee, and grantee's heirs and assigns forever, the following described land, situate, lying and being in the County of Lake, State of Florida, to-wit:

ALL THAT REAL PROPERTY DESCRIBED IN EXHIBIT "A" ATTACHED HERETO AND MADE A PART HEREOF.

THE AFOREDESCRIBED PROPERTY IS NOT THE HOMESTEAD OF ANY PERSON WHOMSOEVER.

and said grantor does hereby fully warrant the title to said land and will defend the same against the lawful claims of all persons whomsoever.

IN WITNESS WHEREOF, grantor has hereunto set grantor's hand and seal the day and year first above written.

Signed, Sealed and Delivered

in the Presence of:

- That

ANKLIN D. LONGENBACH, by and

through Mig Attooney-in-Pac

XNTX VIII

STATE OF FLORIDA COUNTY OF LAKE

I HEREBY CERTIFY that on this day before me, an officer duly qualified to take acknowledgments, personally appeared ROBERT SWENSON, as Attorney-in-Fact for FRANKLIN D. LONGENBACH, to me known to be the person described in and who executed the foregoing instrument and acknowledged before me that he executed the same.

WITNESS my hand and official seal in the County and State last aforesaid this // day of // day of // 1987.

Notary Public Theling

My Commission Expires: $\frac{\partial \Omega}{\partial y}$ in

thing to fig. tiple of Rorida 25:

Character and are resperted by Allorney Allorney Granules (t. 22736)

EXHIBIT "A"

A PARCEL OF LAND LYING IN GOVERNMENT LOT 2, SECTION 7, TOWNSHIP 23 SOUTH, RANGE 26 EAST, LAKE COUNTY, FLORIDA.
BEING MORE PARTICULARLY DESCRIBED AS FOLLOWS:

COMMENCING AT THE NORTHEAST CORNER OF GOVERNMENT LOT 2, SECTION 7, TOWNSHIP 23 SOUTH, RANGE 26 EAST, LAKE COUNTY, FLORIDA, SAID CORNER ALSO KNOWN AS THE NORTHEAST CORNER OF THE NORTHWEST 1/4 OF THE NORTHEAST 1/4 OF SAID SECTION 7, RUN SOUTH 0°25'07"EAST ALONG THE EAST LINE OF SAID GOVERNMENT LOT 2, A DISTANCE OF 650.15 FEET; THENCE SOUTH 89°34'53" WEST A DISTANCE OF 78.25 FEET FOR A POINT OF BEGINNING: THENCE SOUTH 31°49'34" WEST, A DISTANCE OF 125.00 FEET; THENCE NORTH 58 10'26" WEST, A DISTANCE OF 75.00 FEET; THENCE NORTH 31°49'34" EAST, A DISTANCE OF 125.00 FEET; THENCE SOUTH 58°10'26" EAST, A DISTANCE OF 75.00 FEET TO THE POINT OF BEGINNING. CONTAINING 0.215 ACRES, MORE OR LESS. TOGETHER WITH AN EASEMENT FOR INGRESS AND EGRESS PURPOSES TO THE ABOVE DESCRIBED PARCEL BEING 20 FEET IN WIDTH, LYING 10 FEET EACH SIDE OFTHE FOLLOWING DESCRIBED CENTERLINE: COMMENCING AT THE NORTHEAST CORNER OF GOVERNMENT LOT 2, SECTION 7, TOWNSHIP 23 SOUTH, RANGE 26 EAST, LAKE COUNTY, FLORIDA, SAID CORNER ALSO KNOWN AS THE NORTHEAST CORNER OF THE NORTHWEST 1/4 OF THE NORTHEAST 1/4 OF SAID SECTION 7, RUN SOUTH 0°25'07" EAST ALONG THE LINE OF SAID GOVERNMENT LOT 2, A DISTANCE OF 650.15 FEET; THENCE SOUTH 89"34'53" WEST, A DISTANCE OF 33.00 FEET FOR A POINT OF BEGINNING OF SAID EASEMENT; THENCE CONTINUE SOUTH 89°34'53" WEST A DISTANCE OF 45.25 FEET TO THE POINT OF TERMINUS OF SAID EASEMENT. ELEK 91 GPAGE 1490

TATE OF FLORIDA, COUNTY F LAKE EREBY CERTIFY, that the acove and agoing is a true copy of the original d in this office.

MES C. WATKINS, Clark of the Circuit and County Court

A Reputy Clerk

Prepared by/Return-Tor Cummins, Rueller & Judeon, F.A. 295 E. By. 50, Buite 2, Clermont, FL 34711 Parcel LD, F:

RECEIVED FOR EXCISE TAXES JAMES C VIETNIST Wit . >>

THIS WARRANTY DEED, Made the 250 day of February 1994 by FRANKLIN D. LONGENBACH, FRANKLE A. LONGENBACH and SALVATORE CHECHO, hereinafter called the Grantor, to UTILITIES SERVICES, INC., hereinafter called the Grantee, whose address is 2335 Sanders Rd., North Brook, Illinois 60062.

(Wherever used herein the terms "Grantor" and "Grantee include all the parties to this instrument and the heirs, legal representatives and assigns of individuals, and the successors and assigns of corporations wherever the context so admits or requires.)

WITNESSETH: That the Grantor, for and in consideration of the sum of \$10.00 and other valuable considerations, receipt whereof is hereby acknowledged, hereby grants, bargains, sells, aliens, remises, releases, conveys and confirms unto the Grantee all that certain land situate in Lake County, State of Florida, viz:

Tract B, VISTAS SUBDIVISION, according to the plat thereof, as recorded in Plat Book 29, Pages 76 and 77, Public Records of Lake County, Florida.

TOGETHER, with all the tenements, hereditaments appurtenances thereto belonging or in anywise appertaining.

TO HAVE AND TO HOLD, the same in fee simple forever.

AND the Grantor hereby covenants with said Grantee that the Grantor is lawfully seized of aid land in fee simple; that the Grantor has good right and lawful authority to sell and convey said land, and hereby warrants the title to said land and will defend the same against the lawful claims of all persons whomsoever; and that said land is free of all encumbrances, except taxes accruing subsequent to December 31, 1993.

IN WITNESS WHEREOF, the said Grantor has hereunto set their hand and seal the day and year first above written.

the presence of: Ronda of Generale Witness Signature FRANKLIN D. KONGENBACH P. O. Box 307 Korda L Broadheadsville, PA 18322 Printed Name FRANKIE A. CEONGENBACH P. O. Box 307 Broadheadsville Signature Phules MANUE Printed Name RE CHECHO 0. BOX 307 Broadheadsville, PA 18322

STATE OF PENNSYLVANIA.

Signed, sealed and delivered in

I hereby certify that on this day, before me, an officer duly authorized to administer oaths and take acknowledgments, personally appeared FRANKLIN D. LONGENBACH, FRANKIE A. LONGENBACH and SALVATORE CHECHO, known to me to be the persons described in and who executed the foregoing instrument, who acknowledged before me that they executed the same, and who are versonally known to me or __ produced did. who __ did. as identification and did not take an oath.

NOTARY PUBLIC

My Commission Expires:

ATTINE TO SEE Co. My Corrar

Mile

Fel a com

96 17085

VISTAS

SO EXCISE TAXES JAMES U WATHING, CLERK LAKE CO FL

c.

~ . A . .

Prepared By/Return To: Cummins, Hueller & Judson, P.A. 295 R. Hwy. 50, Clermont, Ff. 14711 Grantees 1.8.F1 Parcel I.B. 8:

THIS WARRANTY DEED, Made the Oday of December) 1995, by FRANKLIN D. LONGENBACH, PRANKIS A. LONGENBACH and SALVATORE CHECHO, hereinafter called the Grantor, to UTILITIES SERVICES, INC., whose address is 2335 Sanders Rd., North Brook, Illinois 60062, hereinafter called the Grantee. .88. 1423 PACE 893

(Wherever used herein the terms "Grantor" and "Grantee include a)) the partise to this instrument and the heirs, isgal representatives and assigns of individuals, and the successors and assigns of requires.)

WITNESSETH: That the Grantor, for and in consideration of the sum of \$10.00 and other valuable considerations, receipt whereof is hereby acknowledged, hereby grants, bargains, sells, aliens, remises, releases, conveys and confirms unto the Grantee all that certain land situate in Lake County, State of Florida,

Lots 63, 64 and 65, FIRST ADDITION TO THE VISTAS, a subdivision in Lake County, Florida, according to the plat thereof as recorded in Plat Book 30, Pages 52 through 54, Public Records of Lake County, Florida, and all real property lying between Lots 64 and 65, including the water plant site.

THE PROPERTY BEING CONVEYED HEREIN IS NOT THE HOMESTEAD PROPERTY OF THE GRANTORS. THE PROPERTY BEING CONVEYED HEREIN ARE VACANT LOTS AND ARE ALSO UNBUILDABLE.

TOGETHER, with all the tenements, hereditaments and appurtenances thereto belonging Or in anywise appertaining.

TO HAVE AND TO HOLD, the same in fee simple forever.

AND the Grantor hereby covenants with said Grantee that the Grantor is lawfully seized of aid land in fee simple; that the Grantor has good right and lawfully selzed of ald land in tee simple; that the Grantor has good right and lawful authority to sell and convey said land, and hereby warrants the title to said land and will defend the same against the lawful claims of all persons whomeoever; and that said land is free of all encumbrances, except taxes accruing subsequent to December 31, 1995.

IN WITNESS WHEREOF, the said Grantor has hereunto set their hand and seal the day and year first above written.

Signed, sealed and delivered in the presence of:

Witness Signature

annel Paules / Jones & Smith

Longenbach O. Box 307

Broadheadsville, PA . 18322

Box 30

18322

P. Box 307 hadheadsville, PA 18322

STATE OF PENNSYLVANIA COUNTY OF 17 12131 Co

I hereby certify that on this day of December, 1995, before me, an officer duly authorized to administer oaths and take acknowledgments, personally appeared FRANKIE A. LONGENBACH and SALVATORE CHECHO, known to me to be the person(s) described in and who executed the foregoing instrument, who scknowledged before me that they executed the same, and who is personally proved to me or produced. and who is Z personally as identification and who known to me or __ produced __ did, X did not take an oath. F ...

Killie NOTARY PUBLIC

My Commission Expires:

NOTARIAL SEAL RONDA L. MEITZLER, Notary Public Chestruthill Twisp., Monroe County My Commission Expires May 18, 1965

٠;,

STATE OF FLORIDA COUNTY OF LAKE

I hereby certify that on this day of December, 1995, before me, an officer duly authorized to administer oaths and take acknowledgments, personally appeared FRANKLIN D. LONGENBACH, known to me to be the person(s) described in and who executed the foregoing instrument, who acknowledged before me that they executed the same, and who is personally known to me or produced as identification and who did, did not take an oath.

NOTARY PUBLIC
Hy Commission Expires:

VICTOR & C. BURNS HAY COMMISSION & CC 387430 E.CHES. May 25, 1997 RECO

Later Color of the

This instrument was prepared by: Amette Kirk, Nome DENNIS L. HORTON, P.A.

Address 900 W. Hwy. 50

Warranty Beed (STATUTORY FORM—SECTION 689.02 F.S.)

Clermont, Florida

BOOK 1004 PACE 0411

This Indenture, Made this

17 day of March

19 89 . Brtween

FRANKLIN D. LONGENBACH, a married man, PRANKIE A. LONGENBACH, a married man, and SALVATORE CHECO, a married man , State of

of the County of

MONROE

PENNSYLVANIA

, granter*, and

UTILITIES, INC., of FLORIDA

v. r'.A.

whose post office oddress is 2335 Sanders Road, Northbrook

of the County of

. State of

ILLINOIS 60062

. , prontes .

BITTEBETH, That said granter, for and in consideration of the sum of

Ten and No/100--------(\$10.00) Dollars, and other good and valuable considerations to soid grantor in hand paid by said grantee, the receipt whereof is hereby acknowledged, has granted, bargained and sold to the soid grantee, and grantee's heirs and assigns forever, the following described land, situate, lying and being in

AS DESCRIBED ON EXHIBIT "A" ATTACHED HERETO AND BY REFERENCE MADE A PART HEREOF.



莹

and said granter does hereby fully worrant the title to said land, and will defend the same against the lowful claims of all persons whomsoever.

* "Grantar" and "grantee" are used for singular or plural, as context requires.

In Witness Mherent. Grantor has hereunta set grantor's hand and seal the day and year first above written. Signed, sepled and delivered in our presence

(Seal)

(Seal)

STATE OF ATA ~ COUNTY OF MUNICH

I MERREY CERTIFY that on this day before me, on officer duly qualified to take acknowledgments, personally appeared Franklin D. Longenbach, a married man, Frankle A. Longenbach, a married man, and Salvatore Checo, a married man to me known to be the person's described in and who executed the foregoing instrument and acknowledged before me that

the yexeculed the same

WITNESS my hand and official seal in the County and State last aforeyord 1989.

My commission expires-

NOTAPIAL SEAL CLEUN WERTTH HIDLARY PUBLIC STRUDGOURG UCHO, MONTHE COUNTY MY COMMISSION FYFIELS MAR, 11, 1989 doy of March .- ..

Notary Public .

BOOK 1004 PAGE 0412

EXHIBIT "A"

TO BE ATTACHED TO AND MADE A PART OF THAT CERTAIN WARRANTY DEED FROM Franklin D. Longenbach, a married man, Frankie A. Longenbach, a married man, and Salvatore Checo, a married man, to UTILITIES INC., of FLORIDA.

From the most Southwesterly corner of Lot 21, VISTAS SUBDIVISION, as recorded in Plat Book 29, Pages 76 and 77, Public Records of Lake County, Florida, and run thence North 03° 25' 15" East along the most Westerly lines of Lots 20 and 21 of said VISTAS SUBDIVISION a distance of 147.32 feet for a point of beginning; continue thence along the West line of Lots 19 and 20, said VISTAS SUBDIVISION 75.88 feet; thence South 88° 19' 30" West 144.04 feet to a point on the East line of VISTA DEL SOL CIRCLE; thence South 01° 40' 30" East along said East line of VISTA DEL SOL CIRCLE 63.97 feet to the point of curvature of a curve, said curve concave to the West and a radius of 233.00 feet; thence Southwesterly along the arc of said curve thru a central angle of 02° 51' 26" a distance of 11.62 feet; thence North 88° 19' 30" East 137.59 feet to the Point of Beginning and Point of Terminus.

Subject to conditions, restrictions, easements, limitations and zoning ordinances of record, if any, and taxes for the year 1989 and all subsequent years.

THIS IS NOT HOMESTEAD PROPERTY OF GRANTOR

364

...

90 239	12 000.0		BOOK 1058 PACE 1	710 T
Name TOM K. DOUGHI Address 501 Almond St Clermont, FL	RTY, P.A.IF	OD Property A	opraiser's lification No	
This instrument was prepared b Name Tom K. Doughe Address 501 Almond St Clermont, FL	y: rty, P.A.	: ST	ATE OF FLORIDA UMENIARY IT IT TO THE TOTAL TO THE TOTAL TOTA	t
Grantee S.S. No. Nome Name			1	. 1
WARRAI	ISpace above this NTY DEED	line for recording data.) (STATUTORY FOR	:M — SECTION 689.02, F.5.)	• •
This Indenture, made t	his / 🚅	day of Ma	19 90, Betwe e	en
of the County of Lake Whose post office address is 2 of the County of Seminol Witnesseth that said gran	ake Utility Service OO Weathersfield tur, for and in consideration and no/100	State of Floring Control of Avenue, Alt State of Floring on of the sum of	.da , grantor*, a amonte Springs , granto da , granto	ee ^e , ars,
	gained and sold to the said		id grantee, the receipt whereof is here is heirs and assigns forever, the follow County, Florida, to-	ing
Tract "A" of FOU as recorded in I County, Florida.	Plat Book 21, F	IOH, accordin ages 85-87, F	g to the plat thereof. ublic Records of Lake	
transfers to Grand all utility pumps, wells, as abs.e-described interest in that county Corcust	entee, all of it easements, the dappurtenance subdivision at Agreement dat Court Case Ho.	s right, tit e water syst ; to the water nd all of ed June 7. 19 al 403-04-01 ion, Plat Boo	eleases, assigns, and le and interest in any ems, pipes, hydrante, a supply system in the its right, title and 95, and filed in Lale, for providing water of 27, Page 31, Public	
(Agreement refe Page 1954, Publ	red to above r ic Records of La	ecorded 9/25/ ake County, F	85 in O. R. Bool 852. lorida.)	
persons whomsnever.	illy warrant the title to sai " and "grantee" are used		the same against the lawful claims p as context requires.	1 5 5 5 5 5 5 5 5 5 5 5 5 5 5 5 5 5 5 5
In Wilness Whereof Signed sealed and delivered in	our presence:	FOUR LAKES UT	Pranklin, President	trn Rx 90
		**************************************	(S	ieal) ieal)
GEE GEE FRANKLIN, Florida corporati to me known to be the person(s' 5, he executed the same. WITNESS my hand and official	President of F on, on behalf o described in and who exe	our Lake Util f the corpora cuted the largeding ins	trument and acknowledged before me	

CHICHIVIPPEND 3 A 1101

26th

This Warranty Deed Mode the

day of April

A. D. 19 91 by

Charlie Squibb and Gladys H. Squibb, his wife, hereinniter called the grantor, to

800x 1105 race 1947

Lake Utility Services, Inc.

a corporation existing under the laws of the State of Florida address of 200 Weathersfield Ave., Altamonte Springs, FL 32714

with its permanent partoffice

ner 5.00 57. 55 Lain

hereinalter called the prantee:

The herever used hereve the same "granter" and "granter" include all the parties to this instrument and the here, legal represensaives and surger of sudgestions;

TF#/03

Witnesselh: That the grantor, for and in consideration of the sum of \$ 10.00 valuable considerations, receipt whereof is hereby acknowledged, hereby grants, bergains, sells, aliens, remises, releases, conveys and confirms unto the prantee, oll that certain land situate in LAKE County. Florida, viz:

Tract A in Lake Saunders Acres, a subdivision in Lake County, Florida, according to the plat thereof as recorded in Plat Book 27, page 47, Public Records of Lake County, Florida.

Subject to easements and restrictions of record.



Together with all the tenements, hereditaments and appurtenances thereto belonging or in anywise appertaining.

To Have and to Hold, the same in fee simple forever.

And the granter hereby covenants with said grantee that the granter is lawfully setted of said land in fee simple; that the grantor has good right and lawful authority to sell and convey said land; that the pranter hereby fully marrants the title to said land and will defend the same against the lawful claims of nll persons subsensorver; and that said land is free of all encumbrances, except taxes accruing subsequent to December 31, 19 90.

In Wilness Whereof, the said granter has hereunte set their hand and seal the day and year liest above suritten

STATE OF FLORIDA, COUNTY OF LAKE

I HEREBY CERTIFY that on this day, before me, an

officer duly authorized in the State aforeraid and in the County aforeraid to take acknowledgments, personally appeared Charlie Squibb and Cladys H. Squibb, his wife,

to me known to be the person & described in and who executed the foregoing instrument and they acknowledged before me that they executed the same.

WITNESS my hand and official seal in the

. A D. 19 91 .

(NOTARY SEAL)

The humanical prepared by Ruger RICE. ATTORNEY AT LAW 14229 US HWY 441 Address

TAVARES, FLORIDA 32778

11-

goods and chattels:

Know All Men by These Presents, That Charlie Squibb and Gladys H.

of the City Tavares , in the County of Florida and State of . Darties of the first part, for and in consideration of the sum of Ten and No/100 -----of 200 Weathersfield Ave., Altamonte Springs, FL 32714 party of the second part, the receipt whereof is hereby acknowledged, ha ve granted, bargained, sold, transferred and delivered, and by these presents do grant, bargain, sell, transfer and deliver unto the said part y of the second part. ita executors, administrators and assigns, the following

All water assets, equipment, fixtures, two on-line wells, one 10,000 gallon pneumatic storage tank, complete water distribution system and all other water facilities located in Lake Saunders Acres, Lake County, Florida.

To Have and to Hold the same unto the said part y of the second part, executors, administrators and assigns forever.

, for ourselves do and heirs, executors end administrators, covenant to and with the said part y of the second part, its executors, administrators and assigns, that we are the lawful owner a of the said goods and chattels; that they are free from all encumbrances: that V. he ve good right to sell the same aforesaid, and that will warrant and defend the sale of the said property, goods and Ve chattels hereby made, unto the said part y of the second part its executors. administrators and assigns against the lawful claims and demands of all persons whomsoever.

In Wilness Whereof. Иe ha ve hereunto set our seel s this 26th day of April , one thousand nine hundred and minety one.

Quant Houthon Blate of Florida.

County of LAKE

3 Hereby Wertify that on this day personally appeared before me, an officer duly authorized to administer paths and take admowledgements, Charlie Squibb and Gladys R. Squibb,

to me well known to be the person. a described in and who executed the foregoing Bill of Sale, and they acknowledged before me that they executed the same freely and voluntarily for the purpose therein expressed.

lary Public State of

理ilness my hand and official seal at -County of Lake end State of A.D. 19 91.

. 4-1-1994 My commission expires:

filts 300ps:1259



THIS INSTRUMENT PREPARED BY:

/ RICHARD H. LANGLEY, ESQ.
P.O. Box 188
Cleymont, Florida 32711

87 4541

WARRANTY DEED THIS INDENTURE, Made this 3rd day of November, 1986, BETWEEN BENJAMIN P. BLACKBURN and CATHERINE L. BLACKBURN, his wife of the County of LAKE, State of FLORIDA, GRANTORS, and

UTILITIES, INC., OF FLORIDA

whose post office address is: 200 Weathersfield Ave.

Altamonte Springs, Florida 32701

of the County of Seminole, State of Florida,

GRANTEE,

WITNESSETH: That said grantor, for and in consideration of the sum of TEN AND NO/100 (\$10.00) DOLLARS, and other good and valuable consideration to said grantor in hand paid by said grantee, the receipt whereof is hereby acknowledged has granted, bargained and sold to the said grantee, and the grantee's heirs and essigns forever, the following described land, situate, lying and being in LAKE County, Florids, to-wit:

TRACT C. HIGHLAND POINT, according to the Plat thereof as recorded in Plat Book 28, page 30, Public Records of Lake County, Florida.

and said grantor doer hereby fully warrant the title to said land, and will defend the same against the lawful claims of all persona whomsoever.

GRANTOR AND GRANTEE are used for singular or plural, as context requires.
IN WITNESS WHEREOF, GRANTOR has hereunto set grantor's hand and seal the day and year first above written.
SIGNED, SEALED AND DELIVERED IN OUR PRESENCE:

Azne S. Piper

Marua H. Hodan

HENTIN P. BLACKBURN

CALLOUNE & BLACKBÜRN


STATE OF FLORIDA COUNTY OF LAKE

I HEREBY CERTIFY that on this day, before me an officer duly authorized in the State aforesaid and in the County aforesaid to take acknowledgements, personally appeared BENJAMIN P. BLACKBURN and CATHERINE L. BLACKBURN, to me known to be the person described in and who executed the foregoing instrument and they acknowledged before me that they executed the same.

acknowledged before me that they executed the same.

WITNESS my hand and official seal in the County
and State last aforesaid this 3rd day of November, 1986.

NOTARY PUBLIC CHAIRES: 4-1) 54
(SEAL)



JAN 29 10 57 NH

This Warranty Beed Made and executed the

A D 19 88 by day of September

LAKE UTILITY SERVICES, INC., a Florida Corporation

a corporation existing under the laws of Florida , and having its principal place of business of P. O. Box 786, Clermont, Florida 32711 hereinalter called the grantor, to

UTILITIES, INC. OF FLORIDA, a Florida Corporation

whose postoffice address is 200 Weathersfiled Ave., Altamonte Springs, FL 32714

hereinafter called the granter.

(Wherever and herein the serms "granner" and "cranice" rectude all the parties in this instrument and the heirs, legal representatives and assigns of radiciduals, and the successors and assigns of corporations)

Witnesseth: That the granter, for and in consideration of the sum of \$ 10.00 valuable considerations, receipt whereof is hereby acknowledged, by these presents does grant, bargain, sell, alien, remise, release, convey and confirm unto the grantee, all that certain land situate in Lake County, Florida, viz

> Tract "C", CRESCENT BAY, a Subdivision in Lake County, Florida, as recorded in Plat Book 28, pages 98, 99 and 100, Public Records of Lake County, Florida.

> Included in this conveyance are all structures and equipment presently located on the property.

Together with all the tenements, hereditaments and appurtenances thereto belonging or in anywise apperlaining.

To Have and to Hold, the same in fee simple forever.

And the granter hereby covenants with said grantee that it is lowfully seized of said land in fer simple; that it has good right and lawful authority to sell and convey said land; that it hereby fully warcents the Itile to said land and will defend the same against the lawful claims of all persons whomsoever: and that said land is free of all encumbrances

CORPORATE SEALS

In Witness Whereof the grantor has caused these presents to be executed in its name, and its corporate seal to be hereunta affixed, by its proper officers thereinta duly authorized, the day and year first above written.

STATE OF

Florida

COUNTY OF Lake

I HERERY CERTIFY that on the day before of R. E. Oswalt and Cloria L. Oswalt

well known to me to be the President and Secretary in the foregoing died, and that they severally acknowledged executing the same in the presence of two subscribing witnesses ferely and voluntarily

under authority duly vested in them by and emporation and that the seal affixed thereto is the true corporate seal of said exponsition. WIFNESS my liand and official wal in the County and State last aloresaid this

day of September , A D. 1988

This Instrument prepared by:

Address

GEORGE E. HOVES

Attorney at Law Post Office Drawer Clermont, FL 32711

My Commission Expires 22, 1990

EXHIBIT "E"

(MAP)

Maps forwarded to ECR. Ryl.
Y20109

EXHBIT "F"

(PROPOSED TARIFF SHEETS)

TERRITORY SERVED

CERTIFICATE NUMBER - 496-W

COUNTY - Lake

COMMISSION ORDER(s) APPROVING TERRITORY SERVED -

Order Number	Date Issued	Docket Number	Filing Type
11459	12/17/82	820821-W	Original Certificate
18469	11/24/87	870998-WU	Extension of Certificate
18469	11/24/87	870999-WU	Extension of Certificate
18508	12/08/87	870057-WU	Amendment
18605	12/24/87	871080-WU	Original Certificate
19100	04/05/88	870057-WU	Consummating Order
21304	06/01/89	890334-WU	Transfer of Majority
			Stock Ownership
19482	06/10/89	880549-WU	Extension of Certificate
21555	07/17/89	890335-WU	Extension of Certificate
21909	09/19/89	891019-WU	Corrective Order
23839	12/07/90	900645-WU	Amendment
24957	08/21/91	900989-WU	Amendment
25286	11/01/91	910760-WU	Amendment
PSC-92-1369-FOF-WU	11/24/92	920714-WU	Amendment
PSC-02-1658-FOF-WU	11/26/02	020695-WS	Name Change/Merger
PSC-04-0966-FOF-WS	10/05/04	040371-WS	Territory Extension
PSC-05-0523-FOF-WS	05/13/05	020907-WS	Territory Extension
PSC-09FOF-WS	//09	WS	Territory Extension

John Hoy ISSUING OFFICER

DESCRIPTION OF TERRITORY SERVED (Continued)

(Continued from Sheet No. 3.0-O)

A portion of the North one-half (North 1/2) of Section 15, Township 24 South, Range 26 East, lying West of State Road 25 (US Highway number 27), Lake County, Florida being more particularly described as follows:

Begin at the intersection of the South line of the North one-half (North 1/2) of said section 15 with the westerly right-of-way line of State Road 25 according to the state of Florida, State Road department right-of-way map, Section 11200-2509; thence South 88°02'17" West along said South line of the North one-half (North 1/2) of said Section 15, a distance of 656.93 feet to a point on the arc of a non-tangent curve (radial line through said point bears North 24°08'40" East); thence northerly along the arc of said non-tangent curve, being concave to the East, having a radius of 92.00 feet, a central angle of 65°18'13", and arc distance of 104.86 feet; thence North 00°33'07" West, 74.00 feet; thence northwesterly along the arc of a tangent curve being concave to the Southwest, having a radius of 98.00 feet, a central angle of 94°12'12", an arc distance of 161.13 feet; thence South 85°14'41" West, 426.87 feet; thence South 83°55'27" West, 469.39 feet; thence South 85°29'04" West, 534.79 feet; thence westerly along the arc of a tangent curve being concave to the South, having a radius of 2015.00 feet, a central angle of 13°49'06" an arc distance of 485.97 feet (the last seven(7) courses described being coincident with the northerly limits of the clay road (Boggy Marsh Road) as currently maintained); thence North 52°08'05" West, 7.41 feet; thence North 66°23'04" West, 26.33 feet; thence North 79°42'45" West, 15.09 feet; thence North 48°36'21" West, 28.01 feet; thence North 06°10'28" West, 31.60 feet; thence North 20°27'55" West, 28.33 feet; thence North 34°48'36" West, 29.15 feet; thence North 04°58'16" East, 49.75 feet; thence North 56°20'25" East, 35.28 feet; thence North 49°12'19" East, 38.63 feet; thence North 20°14'26" East, 23.67 feet; thence North 29°46'29" East, 34.00 feet; thence North 35°55'40" West, 18.32 feet; thence North 36°24'31" West, 9.02 feet; thence North 12°43'21" East, 15.71 feet; thence North 37°15'11" East, 9.23 feet; thence North 51°31'55" East, 26.43 feet; thence North 82°43'14" East, 28.35 feet; thence North 33°57'05" East, 15.47 feet; thence North 09°07'31" East, 29.24 feet; thence North 32°46'12" East, 33.20 feet; thence North 29°56'09" East, 56.27 feet; thence North 31°02'35" East, 30.08 feet; thence North 12°22'58" East, 31.26 feet; thence North 17°46'26" East, 19.22 feet; thence North 40°49'35" East, 39.40 feet; thence North 01°08'40" East, 26.89 feet; thence North 06°15'55" East, 28.98 feet; thence North 01°22'54" East, 32.47 feet; thence North 02°35'39" East, 27.51 feet: thence North 09°01'59" East, 32.00 feet; thence North 06°12'43" East, 17.83 feet, thence North 22°20'29" East, 25.64 feet; thence North 32°33'34" East, 21.65 feet; thence North 87°42'23" East, 2188.30 feet; thence South 22°18'00" East along the westerly right-of-way line of said State Road 25, a distance of 923.55 feet to the point of beginning.

Said lands lying in Lake County, Florida containing 40.00 acres, more or less.

(Continued to Sheet No. 3.0-Q)

John Hoy ISSUING OFFICER

Chief Regulatory Officer
TITLE

DESCRIPTION OF TERRITORY SERVED (Continued)

(Continued from Sheet No. 3.0-O)

A portion of the North one-half (North 1/2) of Section 15, Township 24 South, Range 26 East, lying West of State Road 25 (US Highway number 27), Lake County, Florida being more particularly described as follows:

Commence at the intersection of the South line of the North one-half (North 1/2) of said section 15 with the westerly right-of-way line of State Road 25 according to the state of Florida, State Road Department right-of-way map, Section 11200-2509; thence South 88°02'17" West along the South line of the North one-half (North 1/2) of said section 15, a distance of 656.93 feet to the point of beginning, said point being a point on the arc of a non-tangent curve (radial line through said point bears North 24°08'40" East); thence northerly along the arc of said non-tangent curve, being concave to the East, having a radius of 92.00 feet, a central angle of 65°18'13", an arc distance of 104.86 feet; thence North 00°33'07" West, 74.00 feet; thence northwesterly along the arc of a tangent curve being concave to the Southwest, having a radius of 98.00 feet, a central angle of 94°12'12", an arc distance of 161.13 feet; thence South 85°14'41" West, 426.87 feet; thence South 83°55'27" West, 469.39 feet; thence South 85°29'04" West, 534.79 feet; thence westerly along the arc of a tangent curve being concave to the South, having a radius of 2015.00 feet, a central angle of 13°49'06", an arc distance of 485.97 feet (the last seven (7) courses describes being coincident with the northerly limits of the clay road (Boggy Marsh Road) as currently maintained); thence North 52°08'05" West, 7.41 feet; thence South 74°07'08" West, 27.80 feet; thence South 71°42'54" West, 36.05 feet; thence South 64°25'59" West, 42.91 feet; thence South 75°03'46" West, 45.16 feet; thence South 73°36'21" West, 44.62 feet; thence South 71°03'29" West, 52.35 feet; thence North 73°58'20" West, 24.18 feet; thence South 45°19'12" West, 27.72 feet; thence South 73°03'05" West, 31.36 feet; thence South 81°47'29" West, 46.10 feet; thence South 86°22'45" West, 65.11 feet; thence South 84°57'36" West, 53.58 feet; thence South 87°17'59" West, 48.05 feet; thence South 88°09'57" West, 39.00 feet; thence South 87°56'37" West, 45.73 feet; thence South 89°51'17" West, 54.99 feet; thence North 89°53'40" West, 59.03 feet; thence South 88°18'51" West, 49.27 feet; thence South 88°29'00" West, 59.15 feet; thence South 87°34'30" West, 55.95 feet; thence South 02°26'42" East, 9.63 feet; thence North 88°02'17" East along the South line of the North one-half (North 1/2) of said section 15, a distance of 2952.39 feet to the point of beginning.

Said lands lying in Lake County, Florida containing 9.982 acres, more or less.

John Hoy ISSUING OFFICER

TERRITORY SERVED

CERTIFICATE NUMBER - 465-S

COUNTY - Lake

COMMISSION ORDER(s) APPROVING TERRITORY SERVED -

Order Number	Date Issued	Docket Number	Filing Type
24283	3/25/91	900957-WS	Original Certificate
PSC-92-1328-FOF-WS	11/16/92	920900-WS	Amendment
PSC-94-0116-FOF-WS	01/31/94	931000-WS	Amendment
PSC-99-0164-FOF-WS	01/26/99	980958-WS	Transfer
PSC-99-0844-FOF-WS	05/3/99	990195-WS	Amendment
PSC-00-1657-PAA-WS	09/18/00	000430-WS	Amendment
PSC-01-0066-FOF-WS	01/09/01	001652-WS	Correction
PSC-02-1658-FOF-WS	11/26/02	020695-WS	Name Change/Merger
PSC-04-0966-FOF-WS	10/05/04	040371-WS	Territory Extension
PSC-05-0523-FOF-WS	05/13/05	020907-WS	Territory Extension
PSC-06-1065-FOF-WS	12/05/06	020907-WS	Territory Clarification
PSC-09FOF-WS	//09	ws	Territory Extension

(Continued to Sheet No. 3.1)

John Hoy
ISSUING OFFICER
Chief Requlatory Officer
TITLE

DESCRIPTION OF TERRITORY SERVED (Continued)

(Continued from Sheet No. 3.14)

A portion of the North one-half (North 1/2) of Section 15, Township 24 South, Range 26 East, lying West of State Road 25 (US Highway number 27), Lake County, Florida being more particularly described as follows:

Begin at the intersection of the South line of the North one-half (North 1/2) of said section 15 with the westerly right-of-way line of State Road 25 according to the state of Florida, State Road department right-of-way map, Section 11200-2509; thence South 88°02'17" West along said South line of the North one-half (North 1/2) of said Section 15, a distance of 656.93 feet to a point on the arc of a non-tangent curve (radial line through said point bears North 24°08'40" East); thence northerly along the arc of said non-tangent curve, being concave to the East, having a radius of 92.00 feet, a central angle of 65°18'13", and arc distance of 104.86 feet; thence North 00°33'07" West, 74.00 feet; thence northwesterly along the arc of a tangent curve being concave to the Southwest, having a radius of 98.00 feet, a central angle of 94°12'12", an arc distance of 161.13 feet; thence South 85°14'41" West, 426.87 feet; thence South 83°55'27" West, 469.39 feet; thence South 85°29'04" West, 534.79 feet; thence westerly along the arc of a tangent curve being concave to the South, having a radius of 2015.00 feet, a central angle of 13°49'06" an arc distance of 485.97 feet (the last seven(7) courses described being coincident with the northerly limits of the clay road (Boggy Marsh Road) as currently maintained); thence North 52°08'05" West, 7.41 feet; thence North 66°23'04" West, 26.33 feet; thence North 79°42'45" West, 15.09 feet; thence North 48°36'21" West, 28.01 feet; thence North 06°10'28" West, 31.60 feet; thence North 20°27'55" West, 28.33 feet; thence North 34°48'36" West, 29.15 feet; thence North 04°58'16" East, 49.75 feet; thence North 56°20'25" East, 35.28 feet; thence North 49°12'19" East, 38.63 feet; thence North 20°14'26" East, 23.67 feet; thence North 29°46'29" East, 34.00 feet; thence North 35°55'40" West, 18.32 feet; thence North 36°24'31" West, 9.02 feet; thence North 12°43'21" East, 15.71 feet; thence North 37°15'11" East, 9.23 feet; thence North 51°31'55" East, 26.43 feet; thence North 82°43'14" East, 28.35 feet; thence North 33°57'05" East, 15.47 feet; thence North 09°07'31" East, 29.24 feet; thence North 32°46'12" East, 33.20 feet; thence North 29°56'09" East, 56.27 feet; thence North 31°02'35" East, 30.08 feet; thence North 12°22'58" East, 31.26 feet; thence North 17°46'26" East, 19.22 feet; thence North 40°49'35" East, 39.40 feet; thence North 01°08'40" East, 26.89 feet; thence North 06°15'55" East, 28.98 feet; thence North 01°22'54" East, 32.47 feet; thence North 02°35'39" East, 27.51 feet; thence North 09°01'59" East, 32.00 feet; thence North 06°12'43" East, 17.83 feet, thence North 22°20'29" East, 25.64 feet; thence North 32°33'34" East, 21.65 feet; thence North 87°42'23" East, 2188.30 feet; thence South 22°18'00" East along the westerly right-of-way line of said State Road 25, a distance of 923.55 feet to the point of beginning.

Said lands lying in Lake County, Florida containing 40.00 acres, more or less.

(Continued to Sheet No. 3.16)

John Hoy
ISSUING OFFICER
Chief Regulatory Officer
TITLE

DESCRIPTION OF TERRITORY SERVED (Continued)

(Continued from Sheet No. 3.15)

A portion of the North one-half (North 1/2) of Section 15, Township 24 South, Range 26 East, lying West of State Road 25 (US Highway number 27), Lake County, Florida being more particularly described as follows:

Commence at the intersection of the South line of the North one-half (North 1/2) of said section 15 with the westerly right-of-way line of State Road 25 according to the state of Florida, State Road Department right-of-way map, Section 11200-2509; thence South 88°02'17" West along the South line of the North one-half (North 1/2) of said section 15, a distance of 656.93 feet to the point of beginning, said point being a point on the arc of a non-tangent curve (radial line through said point bears North 24°08'40" East); thence northerly along the arc of said non-tangent curve, being concave to the East, having a radius of 92.00 feet, a central angle of 65°18'13", an arc distance of 104.86 feet; thence North 00°33'07" West, 74.00 feet; thence northwesterly along the arc of a tangent curve being concave to the Southwest, having a radius of 98.00 feet, a central angle of 94°12'12", an arc distance of 161.13 feet; thence South 85°14'41" West, 426.87 feet; thence South 83°55'27" West, 469.39 feet; thence South 85°29'04" West, 534.79 feet; thence westerly along the arc of a tangent curve being concave to the South, having a radius of 2015.00 feet, a central angle of 13°49'06", an arc distance of 485.97 feet (the last seven (7) courses describes being coincident with the northerly limits of the clay road (Boggy Marsh Road) as currently maintained); thence North 52°08'05" West, 7.41 feet; thence South 74°07'08" West, 27.80 feet; thence South 71°42'54" West, 36.05 feet; thence South 64°25'59" West, 42.91 feet; thence South 75°03'46" West, 45.16 feet; thence South 73°36'21" West, 44.62 feet; thence South 71°03'29" West, 52.35 feet; thence North 73°58'20" West, 24.18 feet; thence South 45°19'12" West, 27.72 feet; thence South 73°03'05" West, 31.36 feet; thence South 81°47'29" West, 46.10 feet; thence South 86°22'45" West, 65.11 feet; thence South 84°57'36" West, 53.58 feet; thence South 87°17'59" West, 48.05 feet; thence South 88°09'57" West, 39.00 feet; thence South 87°56'37" West, 45.73 feet; thence South 89°51'17" West, 54.99 feet; thence North 89°53'40" West, 59.03 feet; thence South 88°18'51" West, 49.27 feet; thence South 88°29'00" West, 59.15 feet; thence South 87°34'30" West, 55.95 feet; thence South 02°26'42" East, 9.63 feet; thence North 88°02'17" East along the South line of the North onehalf (North 1/2) of said section 15, a distance of 2952.39 feet to the point of beginning.

Said lands lying in Lake County, Florida containing 9.982 acres, more or less.

EXHIBIT "G"

(AFFIDAVIT REGARDING TARIFF AND ANNUAL REPORT ON FILE)

AFFIDAVIT

STATE OF FLORIDA

COUNTY OF SEMINOLE

Before me, the undersigned authority, authorized to administer oaths and take acknowledgments, personally appeared MARTIN S. FRIEDMAN, ESQUIRE, who, after being duly sworn on oath, did depose on oath and say that he is the attorney for Lake Utility Services, Inc.; that Lake Utility Services, Inc. has water and wastewater tariffs on file with the Public Service Commission; and that on January 15, 2009, he did verify on the Public Service Commission's website that Lake Utility Services, Inc.'s 2007 Annual Report is on file with the Public Service Commission.

FURTHER AFFIANT SAYETH NAUGHT.

MARTIN S. FRIEDMAN

Sworn to and subscribed before me this the <u>Moreover</u> day of January, 2009, by MARTIN S. FRIEDMAN, who is personally known to me.

TRINA L. COLLINS
Commission DD 764784
Expires March 4, 2012
Bonded Thru Troy Fein Insurance 800-386-7019

NOTARY PUBLIC - STATE OF FLORIDA

Printed Name: Tring Coulins
My Commission Expires: 3-4-12

EXHIBIT "H"

(AFFIDAVIT OF NOTICE TO GOVERNMENTAL ENTITIES)

TO BE LATE-FILED

EXHIBIT "I"

(AFFIDAVIT OF NOTICE TO PROPERTY OWNERS)

TO BE LATE-FILED

EXHIBIT "J"

(AFFIDAVIT OF PUBLICATION)

TO BE LATE-FILED