LAW OFFICES

# **ROSE, SUNDSTROM & BENTLEY, LLP**

www.rsbattorneys.com

Please Respond to the Tallahassee Office

CHRISTIAN W. MARCELLI STEVEN T. MINDLIN, P.A. THOMAS F. MULLIN CHASITY H. O'STEEN WILLIAM E. SUNDSTROM, P.A. DIANE D. TREMOR, P.A. JOHN L. WHARTON

ROBERT M. C. ROSE, (1924-2006)

December 27, 2011

Ann Cole, Commission Clerk Florida Public Service Commission 2540 Shumard Oak Boulevard Tallahassee, FL 32399-0850

RECEIVED-FPSC DEC 27 PH 4:

FPSC-COMMISSION CLERK

Farmton Water Resources LLC; Application for Wastewater Certificate Re: PSC Docket No. 110298-SU Our File No. 36029.04

Dear Ms. Cole:

In accordance with my letter of December 8, 2011 outlining the restrictive amendment to the above-reference application, I am attaching hereto the following revisions to that application in order to incorporate all of the changes necessary for that restrictive amendment:

- Figure 1 to Exhibit "B" (Engineering Report) 1.
- Figure 2 of Exhibit "B" (Engineering Report) 2.
- Proposed wastewater territory sketches. First and second pages of Appendix 3. B to Exhibit "B" (Engineering Report)
- Legal description of proposed wastewater territory sketch. Last page of 4. Appendix B to Exhibit "B" (Engineering Report) ECR <u>acc</u>: tariffà
  - Revised Tariff Sheet Nos. 3.1 3.4

		ł	Ħ
COM APA ECR	I am enclosing the original and five copies of each of these revised exhibits that sho <b>4</b> replace those filed with the original application on October 27, 2011.	ule <sup>4</sup>	.C 27 :
GCL		<u>.</u>	B
RAD		- - -	ဗီ
SRC ADM		1.	6
OPC		*: : :	$\Box$
CLK	2548 Blairstone Pines Drive, Tallahassee, Florida 32301 (850) 877-6555 Fax (850) 656-4029		

766 North Sun Drive, Suite 4030 Lake Mary, Florida 32746 (407) 830-6331 Fax (407) 830-8522

950 PENINSULA CORPORATE CIRCLE, SUITE 2020 BOCA RATON, FL 33487 (561) 982-7114 Fax (561) 982-7116

FREDERICK L. ASCHAUER, JR. CHRIS H. BENTLEY, P.A. ROBERT C. BRANNAN F. MARSHALL DETERDING MARTIN S. FRIEDMAN, P.A. JOHN J. FUMERO, P.A. BRIDGET M. GRIMSLEY JOHN R. JENKINS, P.A. KYLE L. KEMPER

December 27, 2011 Page 2

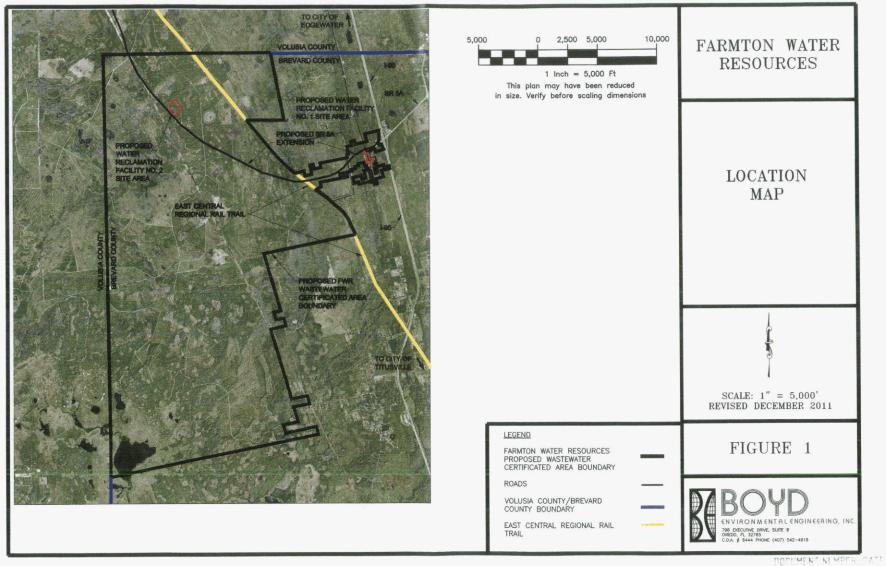
We believe that the attached changes are the only ones necessary to the original application in order to incorporate the restrictive amendment as outlined in my letter of December 8, 2011. If you or members of the staff have any questions in this regard or need any further information, please do not hesitate to contact me.

Sincerely, ROSE, SUNDSTRØM & BENTL F. Marshall Deterding

For The Firm

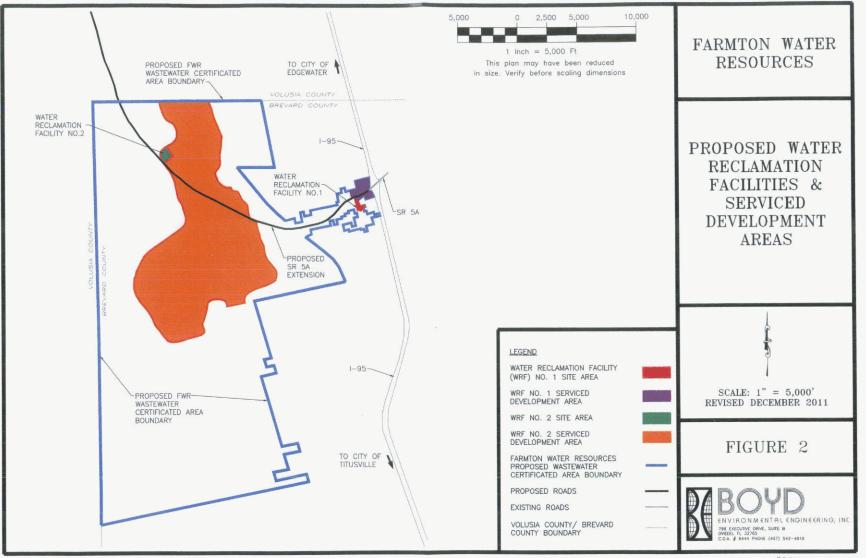
FMD/tms

cc: Kathleen Kaproth Melissa Jones-Alexis George Slemkewicz Caroline Klancke, Esq. Barbra Goering, Esq. Glenn Storch, Esq. Jim Boyd, P.E. Robert C. Nixon, CPA Jamie Seaman, Esq., Deputy County Attorney - Volusia



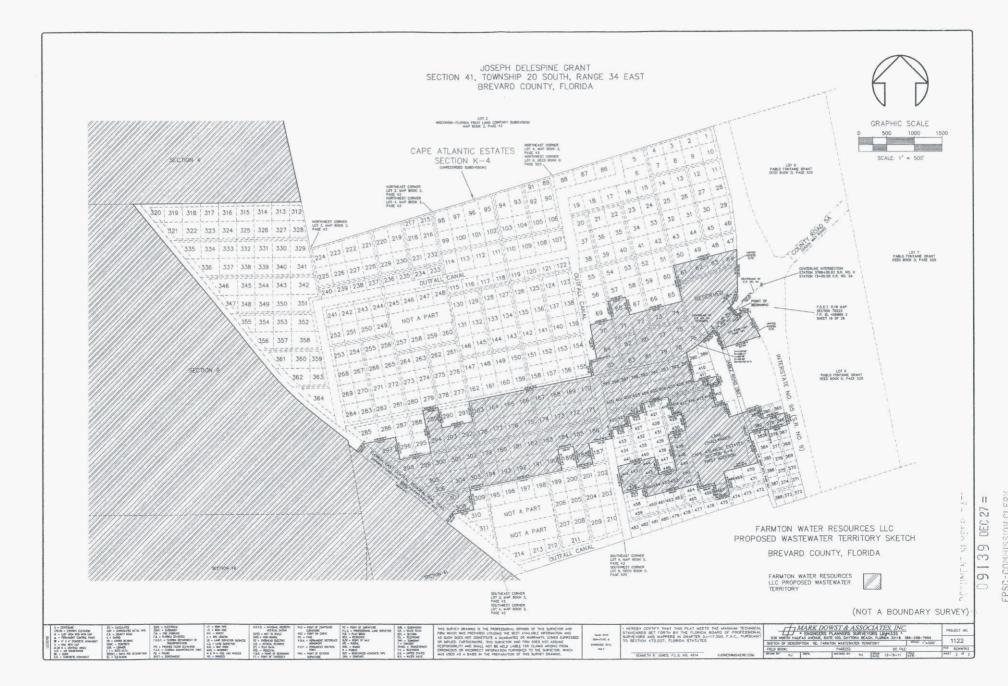
09139 DEC 27 =

FPSC-COMMISSION CLERK



DOCUMENT NUMBER-CATE

09139 DEC 27 = FPSC-COMMISSION CLERK



#### LEGAL DESCRIPTION

T OF SECTIONS 4.5, 6, 7, 8, 9, 15, 16, 17, 18, 18, 20 MM 71, TDANGMP 70 SOUTH, RANGE 34 LAST, Y LIDEOL, AND A FART OF THE GOSTIN GLEVING CRANT, SECTION 41, MOX A TART OF THE BERMAR SECTION 42, BOTH IN TOMPSON 20 SOUTH, RANGE 34 EAST, BREVARD COUNTY, FLORIDA AND SECTION 10 21 SOUTH ANNEE 34 EAST, BREVARD COUNTY, FLORIDA DESCRIPTION 37 AUXILIANSE

Attends of 70% the TTT TO THE SOUTH LOC OF 34.00 BERNARD BLODD DE MELLENDE SOUTH TO THE SOUTH LOC OF 34.00 BERNARD BLODD DE MELLENDE SOUTH TO THE SOUTH LOC OF 34.00 BERNARD BLODD DE MELLENDE SOUTH TO THE SOUTH TO THE MELLENDE SOUTH TO 1.232.84 FET; THENCE N.3975574 W, A DISTANCE O THENCE N.8572472C. ALONG THE SOUTH UNE OF SAM ALONG THE EAST UNE OF SAMD SECTION 4, A DISTA UNE OF SAMD SECTION 4, A DISTANCE OF 3.233.88 FET 6, A DISTANCE OF 5.207.05 FET; THENE S.887015 5,623.75 FET TO THE POINT OF BECOMMEND.

PART OF CAPE AT ANTIC ESTATES, SECTION K-4 AND CAPE AT LARTE ESTATES. SECTION K-4 FIRST ADDITION NECONDOR SIMUNISTICS IN COST & MORA OF THE MEDISCHM-LINEAR ATTALIAND COMMANT SUBMISSION CONDERS IN AN IPOLIC JUNCTION IN CONTON OF THE ADDITION OF THE ADDITION OF THE ADDITION OF A DITION OF THE ADDITION OF ADDITION OF ADDITION OF THE ADDITION OF THE ADDITION OF THE ADDITION OF THE ADDITION OF ADDITION OF ADDITION OF ADDITION OF THE ADDITION OF THE ADDITION OF THE ADDITION OF ADDITION ADDITION OF ADDITION ADDITION OF ADDITIONO OF ADDITIONO OF ADDITIONO OF ADDITIONO OF ADDITIONO OF ADDITIONO OF ADDITI

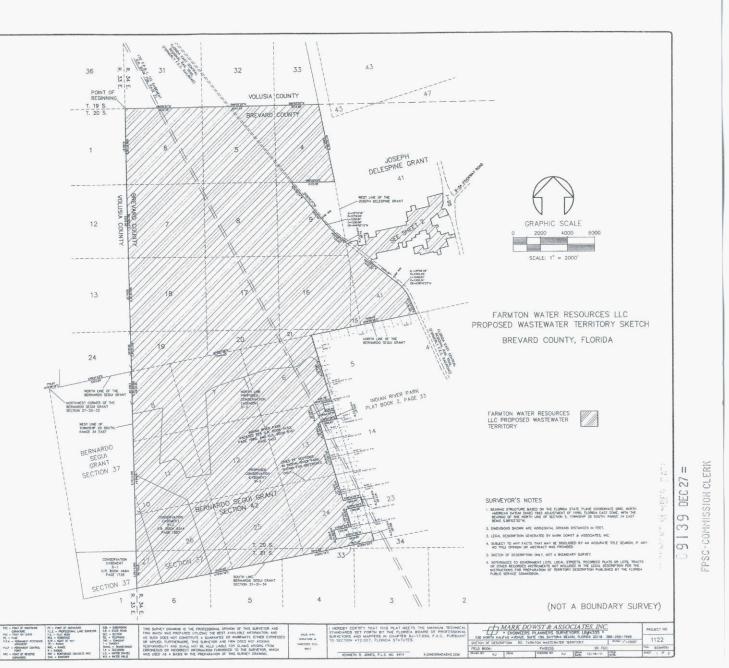
<text> ION OF THE CENTERLINE OF STATE ROAD NO. 9 (INTERSTATE NO. 95), WITH THE CENTU A (STUCKWAY ROAD) AS NOW CSTABLISHED, RUN S.44-45/30"M. ALONG THE CENTERLINE A. A DISTANCE OF 700.00 FILET TO THE FORLY OF BEDININGEN, DEVICE RINA ALONG THE VIEWE OF SAUD STATE ROAD NO. 9 THE FOLLOWING COURSES AND DISTANCES, S.4373 Viewerstein, A. Drusker, O. 2018, R. EL, Hoege, T. V. WILL, P. HORBER, D. M. WARD, T. A. BORBER, D. S. D. WARD, T. A. BORBER, D. S. D. M. S. D.

LF = 80H PFE LE = 80H PFE LE = 80H 80D HY = HH(31) L = ARC LBHCH LB = LHQ SARV(7) HLB = LHQ SARV(7) HLB = HARD SARV(7) HLB = HARD HLB = HARD

LLC - DECREA (DA) - EXSUENT FA - INC INSTANT FA - INC INSTANTS FA - TOREA STATUS FA - TOREA BARMONT OF RAMPORTATION TT - INCOME DEVELOPMENT FAC - RADIA ADMISTRATING CODE FAC - RADIA ADMISTRATING CODE

(C) + CALCULATED CHP + CONNECTINE PPC CAL + COUNTY ROAD C + DIREE CB - DIREE CB - DIREE CB - COUNTE COL = COUNTE (C) + SCID DATA (C) + SCID DATA (C) + SCID DATA

H L V3. + N+30N4, G2017 VERDL, DA3M (HT) + N01-350A (HT) + N01-350A (HT) + N01-350A (C = 040HA6 L1018C 0.1 = 070AL BL3A PD, = PL010 (L1000C) P = PL01 (C 1000C) P = PL01 (C 1000C)



BREVARD\_ONLY\_WASTEWATER.txt A PART OF SECTIONS 4, 5, 6, 7, 8, 9, 15, 16, 17, 18, 19, 20 AND 21, TOWNSHIP 20 SOUTH, RANGE 34 EAST, BREVARD COUNTY, FLORIDA, AND A PART OF THE JOSEPH DELESPINE GRANT, SECTION 41, AND A PART OF THE BERNARDO SEGUI GRANT, SECTION 42, BOTH IN TOWNSHIP 20 SOUTH, RANGE 34 EAST, BREVARD COUNTY, FLORIDA AND SECTION 37, TOWNSHIP 21 SOUTH, RANGE 34 EAST, BREVARD COUNTY, FLORIDA, DESCRIBED AS FOLLOWS:

FROM THE NORTHWEST CORNER OF SAID SECTION 6, AS THE POINT OF BEGINNING, RUN S.00047'08"E., ALONG THE WEST LINE OF SAID SECTION 6, A DISTANCE OF 5,460.91 FEET; THENCE S.01003'19"E., ALONG THE WEST LINE OF SAID SECTION 7, A DISTANCE OF 5,293.89 S.00047'08"E., ALONG THE WEST LINE OF SAID SECTION 6, A DISTANCE OF 5,400.91 FEET; THENCE S.01003'19"E., ALONG THE WEST LINE OF SAID SECTION 7, A DISTANCE OF 5,293.89 FEET; THENCE S.01016'36"E., ALONG THE WEST LINE OF SAID SECTION 18, A DISTANCE OF 5,294.30 FEET; THENCE S.01013'54"E., ALONG THE WEST LINE OF SAID SECTION 19, A DISTANCE OF 2,646.95 FEET; THENCE S.00053'46"E., ALONG THE WEST LINE OF SAID SECTION 19, AND ALONG THE WEST LINE OF SAID TOWNSHIP 20 SOUTH, RANGE 34 EAST, A DISTANCE OF 2,646.82 FEET; THENCE S.010110540E. ALONG THE WEST LINE OF SAID TOWNSHIP 20 SOUTH, RANGE 34 EAST, A DISTANCE OF 10596.94 FEET TO THE SOUTHWEST CORNER OF SAID TOWNSHIP 20 SOUTH, RANGE 34 EAST; THENCE S.000440050E. ALONG THE WEST LINE OF SAID TOWNSHIP 21 SOUTH, RANGE 34 EAST, A DISTANCE OF 2705.30 FEET TO THE SOUTH LINE OF SAID BERNARDO SEGUI GRANT, SECTION 37, TOWNSHIP 21 SOUTH, RANGE 34 EAST; THENCE RUN ALONG THE SOUTH LINE OF SAID BERNARDO SEGUI GRANT THE FOLLOWING COURSES AND DISTANCES: THE SOUTH LINE OF SAID BERNARDO SEGUI GRANT THE FOLLOWING COURSES AND DISTANCES: N.780540180E. A DISTANCE OF 12476.05 FEET; THENCE N.780510190E. A DISTANCE OF 2644.03 FEET; THENCE N.780540230E. A DISTANCE OF 2621.21 FEET; THENCE N.780510190E. A DISTANCE OF 2644.03 FEET; THENCE N.780540230E. A DISTANCE OF 2621.21 FEET; THENCE DEPARTING SAID SOUTH LINE, RUN N.160530420W. A DISTANCE OF 660.00 FEET; THENCE S.780470520W. A DISTANCE OF 2619.60 FEET; THENCE N.160530420W. A DISTANCE OF 675.21 FEET; THENCE N.780540230E. A DISTANCE OF 1319.00 FEET; THENCE N.160500340W. A DISTANCE OF 1319.84 FEET; THENCE N.780540290E. A DISTANCE OF 1299.88 FEET; THENCE N.160540120W. A DISTANCE OF 647.20 FEET; THENCE S.780540290W. A DISTANCE OF 1299.90 FEET; THENCE N.160540120W. A DISTANCE OF 2638.46 N.160540120W. A DISTANCE OF 1978.43 FEET; THENCE N.170010130W. A DISTANCE OF 2638.46 FEET; THENCE N.160490270W, A DISTANCE OF 1336.66 FEET; THENCE N.780540290E. A DISTANCE OF 1299.87 FEET; THENCE N.160490230W. A DISTANCE OF 645.97 FEET; THENCE S.780540290W. A DISTANCE OF 639.90 FEET; THENCE N.160490230W. A DISTANCE OF 681.15 FEET; THENCE N.780540290E. A DISTANCE OF 639.78 FEET; THENCE N.170070370W. A DISTANCE OF 4060.27 FEET TO THE NORTH LINE OF THE DEFINITION OF 5500 FEET; THENCE DISTANCE OF 4960.27 FEET TO THE NORTH LINE OF THE BERNARDO SEGUI GRANT; THENCE N.78050'28"E., ALONG THE NORTH LINE OF SAID BERNARDO SEGUI GRANT, A DISTANCE OF 7,858.19 FEET TO THE WEST RIGHT OF WAY LINE OF THE FLORIDA EAST CENTRAL REGIONAL RAIL TRAIL (FORMERLY THE FLORIDA EAST COAST RAILROAD); THENCE RUN ALONG THE WEST RIGHT OF WAY LINE OF SAID FLORIDA EAST CENTRAL REGIONAL RAIL TRAIL THE FOLLOWING COURSES AND DISTANCES; N.24012'03"W., A DISTANCE OF 1,275.08 FEET TO A POINT OF CURVE TO THE LEFT HAVING A RADIUS OF 2,764.93 FEET AND A CENTRAL ANGLE OF 27056'49", A CHORD DISTANCE OF 1,335.31 FEET, AND A CHORD BEARING OF N.38010'27"W.; THENCE NORTHWESTERLY ALONG THE ARC OF SAID CURVE A DISTANCE OF 1,348.64 FEET; THENCE N.52008'52"W., A DISTANCE OF 4,791.26 FEET TO THE WEST LINE OF SAID JOSEPH DELESPINE GRANT; THENCE N.10015'13"W., ALONG THE WEST LINE OF SAID JOSEPH DELESPINE GRANT A GRANI; THENCE N.10015 13 W., ALONG THE WEST LINE OF SAID JOSEFH DELEGTINE GRANT A DISTANCE OF 74.88 FEET; THENCE DEPARTING SAID LINE, CONTINUE ALONG THE WEST LINE OF SAID FLORIDA EAST CENTRAL REGIONAL RAIL TRAIL THE FOLLOWING COURSES AND DISTANCES; N.52008'52"W., A DISTANCE OF 753.03 FEET TO A POINT OF CURVE TO THE RIGHT HAVING A RADIUS OF 5,779.65 FEET AND A CENTRAL ANGLE OF 12013'18", A CHORD DISTANCE OF 1,230.50 FEET, AND A CHORD BEARING OF N.4602'13"W.; THENCE NORTHWESTERLY ALONG THE ARC OF SAID CURVE A DISTANCE OF 1,232.84 FEET; THENCE N.39055'34"W., A DISTANCE OF ALC OF SALD CORVE A DISTANCE OF 1,232.04 FEET; THENCE N.39035 34 W., A DISTANCE OF 3,846.52 FEET TO THE SOUTH LINE OF SAID SECTION 4; THENCE N.89032'42"E., ALONG THE SOUTH LINE OF SAID SECTION 4, A DISTANCE OF 3,172.78 FEET; THENCE N.11054'09"W., ALONG THE EAST LINE OF SAID SECTION 4, A DISTANCE OF 5,680.75 FEET; THENCE 5.89003'20"W., ALONG THE NORTH LINE OF SAID SECTION 4, A DISTANCE OF 3,213.88 FEET; THENCE S.8903D200W. ALONG THE NORTH LINE OF SAID SECTION 5, A DISTANCE OF 5,297.93 FEET; THENCE S.8901'51"W., ALONG THE NORTH LINE OF SAID SECTION 6, A DISTANCE OF 5,623.75 FEET TO THE POINT OF BEGINNING 5,623.75 FEET TO THE POINT OF BEGINNING.

TOGETHER WITH,

A PART OF CAPE ATLANTIC ESTATES, SECTION K-4 AND CAPE ATLANTIC ESTATES, SECTION K-4 FIRST ADDITION, UNRECORDED SUBDIVISIONS IN LOTS 3 AND 4 OF THE WISCONSIN-FLORIDA FRUIT LAND COMPANY SUBDIVISION, RECORDED IN MAP BOOK 2. PAGE 43, OF THE PUBLIC RECORDS OF BREVARD COUNTY, FLORIDA, AND A PART OF LOT 6, PABLO FONTAINE GRANT, RECORDED IN DEED BOOK DDD, PAGE 525, OF THE PUBLIC RECORDS OF BREVARD COUNTY,

Page 1

DODIMENT NUMEER (DATE

09139 DEC 27 =

FPSC-COMMISSION CLERK

#### BREVARD\_ONLY\_WASTEWATER.txt

FLORIDA, ALL BEING IN THE JOSEPH DELESPINE GRANT, SECTION 41, TOWNSHIP 20 SOUTH, RANGE 34 EAST, BREVARD COUNTY, FLORIDA, DESCRIBED AS FOLLOWS:

FROM THE INTERSECTION OF THE CENTERLINE OF STATE ROAD NO. 9 (INTERSTATE NO. 95). WITH THE CENTERLINE OF COUNTY ROAD NO. 5A (STUCKWAY ROAD) AS NOW ESTABLISHED, RUN S.460460300W. ALONG THE CENTERLINE OF SAID COUNTY ROAD NO. 5A, A DISTANCE OF 700.00 FEET TO THE POINT OF BEGINNING; THENCE RUN ALONG THE LIMITED ACCESS RIGHT OF WAY LINE OF SAID STATE ROAD NO. 9 THE FOLLOWING COURSES AND DISTANCES; S.43013'30"E., A DISTANCE OF 100.00 FEET; THENCE N.46046'30"E., A DISTANCE OF 100.00 FEET; THENCE S.80009'25"E., A DISTANCE OF 124.82 FEET; THENCE S.27054'28"E., A DISTANCE OF 470.67 FEET; THENCE DEPARTING SAID LIMITED ACCESS RIGHT OF WAY LINE, RUN S.72012'58"W., A PEET; THENCE DEPARTING SAID LIMITED ACCESS RIGHT OF WAY LINE, RON 5.72012 30 W., A DISTANCE OF 727.92 FEET TO THE WEST RIGHT OF WAY LINE OF JABEZ ROAD, AN 80 FOOT RIGHT OF WAY; THENCE N.17046'00"W. ALONG SAID WEST RIGHT OF WAY LINE, A DISTANCE OF 266.94 FEET; THENCE N.43013'30"W. ALONG SAID WEST RIGHT OF WAY LINE, A DISTANCE OF 100.00 FEET; THENCE S.46046'30"W. ALONG THE WESTERLY EXTENSION OF THE CENTERLINE OF SAID COUNTY ROAD NO. 5A, A DISTANCE OF 229.28 FEET TO A POINT OF CURVE TO THE RIGHT HAVING A RADIUS OF 1,599.41 FEET AND A CENTRAL ANGLE OF 14032'09", A CHORD DISTANCE OF 404.68 FEET AND A CHOOD BEADING OF S 54002'34"W • THENCE PUN SOUTHWESTERLY ALONG OF 404.68 FEET, AND A CHORD BEARING OF S.54002'34"W.; THENCE RUN SOUTHWESTERLY ALONG THE ARC OF SAID CURVE AND SAID WESTERLY CENTERLINE EXTENSION A DISTANCE OF 405.76 THE ARC OF SAID CORVE AND SAID WESTERLY CENTERLINE EXTENSION A DISTANCE OF 405.76 FEET; THENCE DEPARTING SAID CENTERLINE EXTENSION, RUN S.13057'30"E., A DISTANCE OF 547.24 FEET; THENCE N.7602'30"E., A DISTANCE OF 421.73 FEET; THENCE S.17046'00"E., A DISTANCE OF 140.31 FEET; THENCE S.7602'30"W., A DISTANCE OF 151.05 FEET; THENCE S.13057'30"E., A DISTANCE OF 350.00 FEET; THENCE N.7602'30"E., A DISTANCE OF 174.35 FEET; THENCE S.17046'00"E., A DISTANCE OF 278.77 FEET; THENCE N.72014'00"E., A DISTANCE OF 563.38 FEET; THENCE S.13057'30"E., A DISTANCE OF 206.60 FEET; THENCE N.7602'20"E. A DISTANCE OF 430.00 FEET TO THE WESTERLY INTITED ACCESS BICHT OF WAY N.76002'30"E., A DISTANCE OF 430.00 FEET TO THE WESTERLY LIMITED ACCESS RIGHT OF WAY LINE OF SAID STATE ROAD NO. 9; THENCE S.13057'30"E. ALONG SAID WESTERLY LIMITED ACCESS RIGHT OF WAY LINE, A DISTANCE OF 220.00 FEET; THENCE DEPARTING SAID WESTERLY LIMITED ACCESS RIGHT OF WAY LINE, RUN S.7602'30"W., A DISTANCE OF 400.00 FEET; THENCE N.13057'30"W., A DISTANCE OF 20.00 FEET; THENCE S.7602'30"W., A DISTANCE OF 20.00 FEET; THENCE S.7602'30"W., A DISTANCE OF 317.01 FEET TO THE WESTERLY RIGHT OF WAY LINE OF SAID JABEZ ROAD; THENCE S.17046'00"E. ALONG SAID WESTERLY RIGHT OF WAY LINE, A DISTANCE OF 553.89 FEET; THENCE DEPARTING SAID WESTERLY RIGHT OF WAY LINE, RUN S.76002'30"W., A DISTANCE OF 644.78 FEET; THENCE S.13057'30"E., A DISTANCE OF 430.00 FEET; THENCE S.7602'30"W., A DISTANCE OF 250.00 FEET; THENCE N.13057'30"W., A DISTANCE OF 230.00 FEET; THENCE S.7602'30"W., A DISTANCE OF 250.00 FEET; THENCE N.13057'30"W., A DISTANCE OF 100.00 FEET; THENCE S.7602'30"W., A DISTANCE OF 990.00 FEET; THENCE N.13057'30"W., A DISTANCE OF 165.00 FEET; THENCE S.7602'30"W., A DISTANCE OF 390.57 FEET; THENCE N.11014'36"W., A DISTANCE OF 495.56 FEET; THENCE N.7602'30"E., A DISTANCE OF 697.09 FEET; THENCE S.13057'30"E., A DISTANCE OF 330.00 FEET; THENCE N.7602'30"E., A DISTANCE OF 330.00 FEET; THENCE N.13057'30"W., A DISTANCE OF 660.00 FEET; THENCE N.7602'30"E., A DISTANCE OF 330.00 FEET; THENCE N.13057'30"W., A DISTANCE OF 330.00 FEET; THENCE S.76002'30"W., A DISTANCE OF 165.00 FEET; THENCE N.13057'30"W., A DISTANCE OF 330.00 FEET; THENCE N.13057'30"W., A DISTANCE OF 330.00 FEET; THENCE S.76002'30"W., A DISTANCE OF 165.00 FEET; THENCE N.13057'30"W., A DISTANCE OF 330.00 FEET; THENCE S.76002'30"W., A DISTANCE OF 495.00 FEET; THENCE S.13057'30"E., A DISTANCE OF 165.00 FEET; THENCE N.13057'30"W., A DISTANCE OF 330.00 FEET; THENCE S.76002'30"W., A DISTANCE OF 495.00 FEET; THENCE S.13057'30"E., A DISTANCE OF 165.00 FEET; THENCE S.76002'30"W., A DISTANCE OF 330.00 FEET; THENCE S.76002'30"W., A DISTANCE OF 495.00 FEET; THENCE S.13057'30"E., A DISTANCE OF 165.00 FEET; THENCE S.76002'30"W., A DISTANCE OF 330.00 FEET; THENCE S.76002'30"W., A DISTANCE OF 495.00 FEET; THENCE S.13057'30"E., A DISTANCE OF 165.00 FEET; THENCE S.76002'30"W., A DISTANCE OF 335.79 FEET; THENCE S.11014'36"E., A DISTANCE OF 147.16 FEET; THENCE S.17046'00"E. ALONG SAID WESTERLY RIGHT OF WAY LINE, A DISTANCE OF 553.89 FEET: DISTANCE OF 335.79 FEET; THENCE S.11014'36"E., A DISTANCE OF 147.16 FEET; THENCE S.78046'46"W., A DISTANCE OF 439.39 FEET; THENCE S.11014'07"E., A DISTANCE OF 385.00 FEET; THENCE S.78046'46"W., A DISTANCE OF 289.12 FEET; THENCE N.11013'56"W., A DISTANCE OF 385.00 FEET; THENCE S.78046'46"W., A DISTANCE OF 289.09 FEET; THENCE S.11013'46"E., A DISTANCE OF 385.00 FEET; THENCE S.78046'46"W., A DISTANCE OF 3445'21 FEET., A DISTANCE OF 385.00 FEET; THENCE S.78046'46"W., A DISTANCE OF 1445.21 FEET; THENCE S.780480070W. A DISTANCE OF 289.01 FEET; THENCE S.11013'11"E., A DISTANCE OF 385.00 FEET; THENCE S.78048'07"W., A DISTANCE OF 371.07 FEET TO THE EASTERLY RIGHT OF WAY LINE OF THE FLORIDA EAST CENTRAL REGIONAL RAIL TRAIL (FORMERLY FLORIDA EAST COAST RAILROAD RIGHT OF WAY); THENCE S.37050'30"W. ACROSS SAID RIGHT OF WAY, A DISTANCE OF 200.00 FEET; THENCE N.52009'30"W. ALONG THE WESTERLY RIGHT OF WAY LINE OF SAID FLORIDA EAST COAST REGIONAL RAIL TRAIL, A DISTANCE OF 2,074.25 FEET; THENCE N.37050'30"E. ACROSS SAID FLORIDA EAST COAST REGIONAL RAIL TRAIL, A DISTANCE OF 2,074.25 FEET; OF 200.00 FEET; THENCE DEPARTING THE EASTERLY RIGHT OF WAY LINE OF SAID FLORIDA EAST COAST REGIONAL RAIL TRAIL, RUN N.78048'07"E., A DISTANCE OF 574.28 FEET; THENCE S.11012'47"E., A DISTANCE OF 411.40 FEET; THENCE N.78048'07"E., A DISTANCE OF 578.01 FEET; THENCE N.11013'00"W., A DISTANCE OF 785.00 FEET; THENCE N.78048'07"E., A DISTANCE OF 288.98 FEET; THENCE S.11013'06"E., A DISTANCE OF 373.60 FEET; THENCE Page 2

BREVARD\_ONLY\_WASTEWATER.txt N.78048'07"E., A DISTANCE OF 577.97 FEET; THENCE N.11013'14"W., A DISTANCE OF 373.60 FEET; THENCE N.78046'46"E., A DISTANCE OF 2,312.27 FEET; THENCE N.11014'36"W., A DISTANCE OF 238.49 FEET; THENCE N.76002'30"E., A DISTANCE OF 150.17 FEET; THENCE DISTANCE OF 238.49 FEET; THENCE N.76002'30"E., A DISTANCE OF 150.17 FEET; THENCE N.11014'36"W., A DISTANCE OF 660.74 FEET; THENCE N.76002'30"E., A DISTANCE OF 419.41 FEET; THENCE N.13057'30"W., A DISTANCE OF 330.00 FEET; THENCE N.76002'30"E., A DISTANCE OF 330.00 FEET; THENCE S.13057'30"E., A DISTANCE OF 330.00 FEET; THENCE N.76002'30"E., A DISTANCE OF 990.00 FEET; THENCE N.13057'30"W., A DISTANCE OF 660.00 FEET; THENCE N.76002'30"E., A DISTANCE OF 990.00 FEET; THENCE N.13057'30"W., A DISTANCE OF 660.00 FEET; THENCE N.76002'30"E., A DISTANCE OF 1,195.40 FEET TO THE WESTERLY LIMITED ACCESS RIGHT OF WAY LINE OF SAID STATE ROAD NO. 9 ; THENCE RUN ALONG SAID LIMITED ACCESS RIGHT OF WAY LINE THE FOLLOWING COURSES AND DISTANCES; S.00056'30"E., A DISTANCE OF 764.19 FEET; THENCE S.20012'40"W., A DISTANCE OF 223.61 FEET; THENCE S.46046'30"W., A DISTANCE OF 100.00 FEET; THENCE S.43013'30"E., A DISTANCE OF 100.00 FEET TO THE POINT OF REGINNING. FEET TO THE POINT OF BEGINNING.

NAME OF COMPANY FARMTON WATER RESOURCES LLC

## WASTEWATER TARIFF

(Continued from Sheet No. 3.0)

### DESCRIPTION OF TERRITORY SERVED

A PART OF SECTIONS 4, 5, 6, 7, 8, 9, 15, 16, 17, 18, 19, 20 AND 21, TOWNSHIP 20 SOUTH, RANGE 34 EAST, BREVARD COUNTY, FLORIDA, AND A PART OF THE JOSEPH DELESPINE GRANT, SECTION 41, AND A PART OF THE BERNARDO SEGUI GRANT, SECTION 42, BOTH IN TOWNSHIP 20 SOUTH, RANGE 34 EAST, BREVARD COUNTY, FLORIDA AND SECTION 37, TOWNSHIP 21 SOUTH, RANGE 34 EAST, BREVARD COUNTY, FLORIDA, DESCRIBED AS FOLLOWS:

FROM THE NORTHWEST CORNER OF SAID SECTION 6, AS THE POINT OF BEGINNING, RUN S.00047'08"E., ALONG THE WEST LINE OF SAID SECTION 6, A DISTANCE OF 5,460.91 FEET; THENCE S.01003'19"E., ALONG THE WEST LINE OF SAID SECTION 7, A DISTANCE OF 5,293.89 FEET; THENCE S.01016'36"E., ALONG THE WEST LINE OF SAID SECTION 18, A DISTANCE OF 5,294.30 FEET; THENCE S.01013'54"E., ALONG THE WEST LINE OF SAID SECTION 19, A DISTANCE OF 2,666.95 FEET; THENCE S.00053'46"E., ALONG THE WEST LINE OF SAID SECTION 19, A DISTANCE OF 2,666.95 FEET; THENCE S.00053'46"E., ALONG THE WEST LINE OF SAID SECTION 19, AND ALONG THE WEST LINE OF SAID TOWNSHIP 20 SOUTH, RANGE 34 EAST, A DISTANCE OF 2,666.82 FEET; THENCE S.01011D540E. ALONG THE WEST LINE OF SAID TOWNSHIP 20 SOUTH, RANGE 34 EAST, A DISTANCE OF 10596.94 FEET TO THE SOUTHWEST CORNER OF SAID TOWNSHIP 20 SOUTH, RANGE 34 EAST; THENCE S.00D440050E. ALONG THE WEST LINE OF SAID TOWNSHIP 21 SOUTH, RANGE 34 EAST, A DISTANCE OF 2705.30 FEET TO THE SOUTH LINE OF SAID BERNARDO SEGUI GRANT, SECTION 37, TOWNSHIP 21 SOUTH, RANGE 34 EAST; THENCE RUN ALONG THE SOUTH LINE OF SAID BERNARDO SEGUI GRANT THE FOLLOWING COURSES AND DISTANCES: N.780540180E. A DISTANCE OF 12476.05 FEET; THENCE N.780510190E. A DISTANCE OF 2644.03 FEET; THENCE N.780540230E. A DISTANCE OF 2621.21 FEET; THENCE DEPARTING SAID SOUTH LINE, RUN N.160530420W. A DISTANCE OF 2621.21 FEET; THENCE DEPARTING SAID SOUTH LINE, RUN N.160530420W. A DISTANCE OF 675.21 FEET; THENCE N.780540230E. A DISTANCE OF 1319.00 FEET; THENCE N.160500340W. A DISTANCE OF 1319.84 FEET; THENCE N.780540290E. A DISTANCE OF 1299.90 FEET; THENCE N.160540120W. A DISTANCE OF 1978.43 FEET; THENCE N.160500340W. A DISTANCE OF 2638.46 FEET; THENCE N.160490270W, A DISTANCE OF 1336.66 FEET; THENCE N.160540120W. A DISTANCE OF 647.20 FEET; THENCE N.160490230W. A DISTANCE OF 645.97 FEET; THENCE N.160540120W. A DISTANCE OF 1978.43 FEET; THENCE N.160490230W. A DISTANCE OF 645.97 FEET; THENCE N.160540120W. A DISTANCE OF 1978.43 FEET; THENCE N.160490230W. A DISTANCE OF 645.97 FEET; THEN FROM THE NORTHWEST CORNER OF SAID SECTION 6, AS THE POINT OF BEGINNING, S.78D54D29DW. A DISTANCE OF 639.90 FEET; THENCE N.16D49D23DW. A DISTANCE OF 681.15 FEET; THENCE N.78D54D29DE. A DISTANCE OF 639.78 FEET; THENCE N.17D07D37DW. A DISTANCE OF 4960.27 FEET TO THE NORTH LINE OF THE BERNARDO SEGUI GRANT; THENCE N.78D50'28"E., ALONG THE NORTH LINE OF SAID BERNARDO SEGUI GRANT, A DISTANCE OF 7,858.19 FEET TO THE WEST RIGHT OF WAY LINE OF THE FLORIDA EAST CENTRAL REGIONAL RAIL TRAIL (FORMERLY THE FLORIDA EAST CONST RAILROAD); THENCE RUN ALONG THE WEST RIGHT OF WAY LINE OF SAID FLORIDA EAST CENTRAL REGIONAL RAIL TRAIL THE FOLLOWING COURSES AND DISTANCES; N.24D12'03"W., A DISTANCE OF 1,275.08 FEET TO A POINT OF CURVE TO THE LEFT HAVING A RADIUS OF 2,764.93 FEET AND A CENTRAL ANGLE OF 27D56'49", A CHORD DISTANCE OF 1,335.31 FEET, AND A CHORD BEARING OF N.38D10'27"W.; THENCE NORTHWESTERLY ALONG THE ARC OF SAID CURVE A DISTANCE OF 1,348.64 FEET; THENCE N.52D08'52"W., A DISTANCE OF 4,791.26 FEET TO THE WEST LINE OF SAID JOSEPH DELESPINE GRANT; THENCE N.10015'13"W., ALONG THE WEST LINE OF SAID JOSEPH DELESPINE GRANT A DISTANCE OF 74.88 FEET; THENCE DEPARTING SAID LINE, CONTINUE ALONG THE WEST LINE OF SAID FLORIDA EAST CENTRAL REGIONAL RAIL TRAIL THE FOLLOWING COURSES AND DISTANCES; N.52D08'52"W., A DISTANCE OF 753.03 FEET TO A POINT OF CURVE TO THE RIGHT HAVING A RADIUS OF 5,779.65 FEET AND A CENTRAL ANGLE OF 12013'18", A CHORD DISTANCE OF 1,230.50 FEET, AND A CHORD BEARING OF N.46002'13'W.; THENCE NORTHWESTERLY ALONG THE SOUTH LINE OF SAID SECTION 4, A DISTANCE OF 3,805'34"W., A DISTANCE OF 3,846.52 FEET TO THE SOUTH LINE OF SAID SECTION 4; THENCE N.89D32'42"E., ALONG THE SOUTH LINE OF SAID SECTION 4, A DISTANCE OF 3,213.88 FEET; THENCE S.89003'20"W., ALONG THE NORTH LINE OF SAID SECTION 5, A DISTANCE OF 5,27.93 FEET; THENCE S.89003'20WW., ALONG THE NORTH LINE OF SAID SECTION 5, A DISTANCE OF 5,27.93 FEET; THENCE S.89003'20WW., ALONG THE NORTH LINE OF SAID SECTION 5, A DISTANCE OF 5,27.93 FEET; THENCE S.89003'20WW., ALONG THE NORTH LINE OF SAID SECTION 5, A DISTANCE OF 5,27.93 FEET; THENCE S.

TOGETHER WITH.

.

MIKE BROWN ISSUING OFFICER

MANAGER TITLE

NAME OF COMPANY <u>FARMTON WATER RESOURCES LLC</u> WASTEWATER TARIFF

- 2

## (Continued from Sheet No. 3.1)

# DESCRIPTION OF TERRITORY SERVED (Continued)

A PART OF CAPE ATLANTIC ESTATES, SECTION K-4 AND CAPE ATLANTIC ESTATES, SECTION K-4 FIRST ADDITION, UNRECORDED SUBDIVISIONS IN LOTS 3 AND 4 OF THE WISCONSIN-FLORIDA FRUIT LAND COMPANY SUBDIVISION, RECORDED IN MAP BOOK 2. PAGE 43, OF THE PUBLIC RECORDS OF BREVARD COUNTY, FLORIDA, AND A PART OF LOT 6, PABLO FONTAINE GRANT, RECORDED IN DEED BOOK DDD, PAGE 525, OF THE PUBLIC RECORDS OF BREVARD COUNTY, FLORIDA, ALL BEING IN THE JOSEPH DELESPINE GRANT, SECTION 41, TOWNSHIP 20 SOUTH, RANGE 34 EAST, BREVARD COUNTY, FLORIDA, DESCRIBED AS FOLLOWS:

FROM THE INTERSECTION OF THE CENTERLINE OF STATE ROAD NO. 9 (INTERSTATE NO. 95), WITH THE CENTERLINE OF COUNTY ROAD NO. 5A (STUCKWAY ROAD) AS NOW ESTABLISHED, RUN S.460460300W. ALONG THE CENTERLINE OF SAID COUNTY ROAD NO. 5A, A DISTANCE OF 700.00 FEET TO THE POINT OF BEGINNING; THENCE RUN ALONG THE LIMITED ACCESS RIGHT OF WAY LINE OF SAID STATE ROAD NO. 9 THE FOLLOWING COURSES AND DISTANCES; S.43013'30"E., A DISTANCE OF 100.00 FEET; THENCE N.46046'30"E., A DISTANCE OF 100.00 FEET; THENCE S.80009'25"E., A DISTANCE OF 124.82 FEET; THENCE S.27054'28"E., A DISTANCE OF 470.67 FEET; THENCE DEPARTING SAID LIMITED ACCESS RIGHT OF WAY LINE, RUN S.72012'58"W., A DISTANCE OF 727.92 FEET TO THE WEST RIGHT OF WAY LINE OF JABEZ ROAD, AN 80 FOOT RIGHT OF WAY; THENCE N.17046'00"W. ALONG SAID WEST RIGHT OF WAY LINE, A DISTANCE OF 100.00 FEET; THENCE S.46046'30"W. ALONG SAID WEST RIGHT OF WAY LINE, A DISTANCE OF SAID COUNTY ROAD NO. 5A, A DISTANCE OF 229.28 FEET TO A POINT OF CURVE TO THE RIGHT HAVING A RADIUS OF 1,599.41 FEET AND A CENTRAL ANGLE OF 14032'09", A CHORD DISTANCE OF 404.68 FEET, AND A CHORD BEARING OF S.54002'34"W.; THENCE RUN SOUTHWESTERLY ALONG THE ARC OF SAID CURVE AND SAID WESTERLY CENTERLINE EXTENSION A DISTANCE OF 405.76 SALD COUNTY KOAD NO. 36, A DISTANCE OF 229.20 FEET TO A POLNT OF CORVE TO THE RIGHT HAVING A RADIUS OF 1,599.41 FEET AND A CENTRAL ANGLE OF 14032'09", A CHORD DISTANCE OF 404.68 FEET, AND A CHORD DESTERLY CENTERLINE EXTENSION, A DISTANCE OF 65.76 FEET; THENCE DEPARTING SAID CENTERLINE EXTENSION, RUN S.13057'30"E., A DISTANCE OF 403.74 FEET; THENCE DEPARTING SAID CENTERLINE EXTENSION, RUN S.13057'30"E., A DISTANCE OF 647.24 FEET; THENCE N.76002'30"E., A DISTANCE OF 421.73 FEET; THENCE S.17046'00"E., A DISTANCE OF 421.73 FEET; THENCE N.76002'30"E., A DISTANCE OF 174.35 FEET; THENCE S.17046'00"E., A DISTANCE OF 278.77 FEET; THENCE N.7204'00"E., A DISTANCE OF 653.38 FEET; THENCE S.13057'30"E., A DISTANCE OF 206.60 FEET; THENCE N.76002'30"E., A DISTANCE OF 430.00 FEET TO THE WESTERLY LIMITED ACCESS RIGHT OF WAY LINE, A DISTANCE OF 200.60 FEET; THENCE N.76002'30"E., A DISTANCE OF 400.00 FEET; THENCE N.13057'30"E., A DISTANCE OF 400.00 FEET; THENCE N.13057'30"W., A DISTANCE OF 200.00 FEET; THENCE S.13057'30"E., A DISTANCE OF 400.00 FEET; THENCE N.13057'30"W., A DISTANCE OF 200.00 FEET; THENCE N.13057'30"W., A DISTANCE OF 200.00 FEET; THENCE N.13057'30"W., A DISTANCE OF 200.00 FEET; THENCE N.13057'30"W., A DISTANCE OF 400.00 FEET; THENCE N.13057'30"W., A DISTANCE OF 400.00 FEET; THENCE N.13057'30"W., A DISTANCE OF 553.89 FEET; THENCE N.13057'30"W., A DISTANCE OF 200.00 FEET; THENCE N.13057'30"W., A DISTANCE OF 100.00 FEET; THENCE N.13057'30"W., A DISTANCE OF 100.00 FEET; THENCE N.13057'30"W., A DISTANCE OF 600.00 FEET; THENCE N.13057'30"W., A DISTANCE OF 67.00 PIET; THENCE N.13057'30"W., A DISTA

.

MIKE BROWN ISSUING OFFICER

MANAGER

# NAME OF COMPANY FARMTON WATER RESOURCES LLC

1.1

### WASTEWATER TARIFF

## (Continued from Sheet No. 3.2)

# DESCRIPTION OF TERRITORY SERVED (Continued)

1445.21 FEET; THENCE S.780480070W. A DISTANCE OF 289.01 FEET; THENCE S.11013'11"E., A DISTANCE OF 385.00 FEET; THENCE S.78048'07"W., A DISTANCE OF 371.07 FEET TO THE EASTERLY RIGHT OF WAY LINE OF THE FLORIDA EAST CENTRAL REGIONAL RAIL TRAIL (FORMERLY FLORIDA EAST COAST RAILROAD RIGHT OF WAY); THENCE S.37050'30"W. ACROSS SAID RIGHT OF WAY, A DISTANCE OF 200.00 FEET; THENCE N.52009'30"W. ALONG THE WESTERLY RIGHT OF WAY LINE OF SAID FLORIDA EAST COAST REGIONAL RAIL TRAIL, A DISTANCE OF 2,074.25 FEET; THENCE N.37050'30"E. ACROSS SAID FLORIDA EAST COAST REGIONAL RAIL TRAIL, A DISTANCE OF 200.00 FEET; THENCE DEPARTING THE EASTERLY RIGHT OF WAY LINE OF SAID FLORIDA EAST COAST REGIONAL RAIL TRAIL, RUN N.78048'07"E., A DISTANCE OF 574.28 FEET; THENCE S.11012'47"E., A DISTANCE OF 411.40 FEET; THENCE N.78048'07"E., A DISTANCE OF 578.01 FEET; THENCE N.11013'00"W., A DISTANCE OF 785.00 FEET; THENCE N.78048'07"E., A DISTANCE OF 373.60 FEET; THENCE N.78048'07"E., A DISTANCE OF 577.97 FEET; THENCE N.11013'14"W., A DISTANCE OF 373.60

DISTANCE OF 288.98 FEET; THENCE S.ILUIS OF E., A DISTANCE OF 373.00 FEET; THENCE N. 78048'07"E., A DISTANCE OF 577.97 FEET; THENCE N.11013'14"W., A DISTANCE OF 373.60 FEET; THENCE N.78046'46"E., A DISTANCE OF 2,312.27 FEET; THENCE N.11014'36"W., A DISTANCE OF 238.49 FEET; THENCE N.76002'30"E., A DISTANCE OF 150.17 FEET; THENCE N.11014'36"W., A DISTANCE OF 660.74 FEET; THENCE N.76002'30"E., A DISTANCE OF 419.41 FEET; THENCE N.13057'30"W., A DISTANCE OF 660.74 FEET; THENCE N.76002'30"E., A DISTANCE OF 419.41 DISTANCE OF 330.00 FEET; THENCE S.13057'30"E., A DISTANCE OF 330.00 FEET; THENCE N.76002'30"E., A DISTANCE OF 990.00 FEET; THENCE N.13057'30"W., A DISTANCE OF 660.00 FEET; THENCE N.76002'30"E., A DISTANCE OF 990.00 FEET; THENCE N.13057'30"W., A DISTANCE OF 660.00 FEET; THENCE N.76002'30"E., A DISTANCE OF 1,195.40 FEET TO THE WESTERLY LIMITED ACCESS RIGHT OF WAY LINE OF SAID STATE ROAD NO. 9 ; THENCE RUN ALONG SAID LIMITED ACCESS RIGHT OF WAY LINE THE FOLLOWING COURSES AND DISTANCES; S.00056'30"E., A DISTANCE OF 764.19 FEET; THENCE S.20012'40"W., A DISTANCE OF 223.61 FEET; THENCE S.46046'30"W., A DISTANCE OF 100.00 FEET; THENCE S.43013'30"E., A DISTANCE OF 100.00 FEET TO THE POINT OF BEGINNING.

## MIKE BROWN ISSUING OFFICER

MANAGER TITLE

# **ORIGINAL SHEET NO. 3.4**

NAME OF COMPANY <u>FARMTON WATER RESOURCES LLC</u> WASTEWATER TARIFF (Continued from Sheet No. 3.3)

DESCRIPTION OF TERRITORY SERVED (Continued)

HELD FOR FUTURE USE

MIKE BROWN ISSUING OFFICER

MANAGER TITLE