# SUNDSTROM, FRIEDMAN & FUMERO, LLP



766 NORTH SUN DRIVE **SUITE 4030** LAKE MARY, FLORIDA 32746

> PHONE (407) 830-6331 FAX (407) 830-8522

> > www.sfflaw.com

February 8, 2013

VIA FEDERAL EXPRESS

Ann Cole, Commission Clerk Office of Commission Clerk Florida Public Service Commission 2540 Shumard Oak Boulevard Tallahassee, FL 32399

Docket No. 130047-WS; Central Sumter Utility Company, LLC's Application for RE: Amendment of Water and Wastewater Certificates in Sumter County, Florida Our File No.: 38056.03

Dear Ms. Cole:

FEB

MSF/mp

CC:

Enclosures

John Wise, CFO (w/enclosure) (via email)

COM

AFD

APA

ECO

ENG

GCL

IDM TEL

CLK

Enclosed for filing are the original and six (6) copies of the Application of Central Sumter Utility Company, LLC, for Amendment of its Water and Wastewater Certificates in Sumter County, Florida. Also enclosed is our firm's check in the amount of \$2,000.00 representing the appropriate filing fee.

should you have any questions regarding this filing, please do not hesitate to give a me a call. DISTRIBUTION CEN

Very truly yours,

MARTIN S. FRIEDMAN For the Firm

Check received with filling and forwarded to Fiesal for deposit. Fiscal to forward deposit information to Records.

person who forwarded checks

DOCUMENT NUMBER-DATE

00785 FEB 11 2

TALLAHASSEE FPSC-COMMISSION CLERK LAKE MARY **BOCA RATON** .

## BEFORE THE FLORIDA PUBLIC SERVICE COMMISSION

Docket No.: 30047-ws\_

IN RE: Application of CENTRAL SUMTER UTILITY COMPANY, LLC for amendment of water and wastewater certificates in Sumter County, Florida

#### APPLICATION FOR AMENDMENT OF CERTIFICATES OF AUTHORIZATION

CENTRAL SUMTER UTILITY COMPANY, LLC ("Applicant"), by and through its

undersigned attorneys and pursuant to Section 367.045(2), Florida Statutes and Rule

25-30.036, Florida Administrative Code, files this Application for Amendment of Water

Certificate No. 631-W and Wastewater Certificate No. 540-S to extend its service area to

include certain additional land in Sumter County, Florida, as described in this Application

("New Service Area"), and in support thereof states:

1. The exact name of the Applicant and the address of its principal business offices are:

CENTRAL SUMTER UTILITY COMPANY, LLC 1020 Lake Sumter Landing The Villages, Florida 32159-2699

2. The name and address of the person authorized to receive notices and

communications wth respect to this application is:

Martin S. Friedman, Esquire Sundstrom, Friedman & Fumero, LLP 766 N. Sun Drive, Suite 4030 Lake Mary, FL 32746 (407) 830-6331 (407) 830-8522 fax mfriedman@sfflaw.com



ODCUMENT NUMBER-DATE

3. The purpose of this Application is to extend the Applicant's certificated water and wastewater service areas to include the New Service Area described below.

4. As required by Rule 25-30.036, the Applicant provides the following information:

(a) The Applicant's complete name and address are as set out above.

(b) The Applicant is an established utility and has both the financial and technical ability to render reasonably sufficient, adequate, and efficient service. The Applicant's 2011 Annual Report is on file with the Commission. A letter from Holding Company of the Villages, Inc., an affiliate of the Applicant, agreeing to provide financial support, is attached as hereto as Exhibit "A". With respect to the Applicant's technical ability, attached hereto as Exhibit "B" is a schedule listing the operators and their license numbers. There are no outstanding Consent Orders or Notices of Violation from DEP. Its regulatory accountants are Carlstedt, Jackson, Nixon & Wilson, CPAs, and its attorneys are the law firm of Sundstrom, Friedman & Fumero, LLP, both of the whom are the preeminent firms in their respective disciplines in the regulation of water and wastewater utilities in Florida.

(c) To the best of the Applicant's knowledge, the provision by the Applicant of water and wastewater service to the New Service Area is consistent with the water and wastewater sections of the Sumter County Comprehensive Plan at the time this Application is filed, as approved by the Department of Community Affairs. Attached as Exhibit "C" is a letter from John Wise affirming that the provision of water and wastewater service to the New Service Area is

2

consistent with the goals, objectives and policies of the Sumter County Comprehensive Plan.

(d) Documentary evidence of the Applicant's ownership of the real property on which its plants are constructed is attached as Exhibit "D".

(e) A description of the New Service Area that the Applicant proposes to serve, using township, range and section references, is attached as Exhibit "E".

(f) One copy of each of the detailed water and wastewater system maps showing the lines, treatment facilities and the territory proposed to be served is attached hereto as Exhibit "F".

(g) The wastewater treatment plant will not need to be expanded to serve the New Service Area. The method of effluent disposal will remain the same as for the current plant. Effluent is disposed of via a public access reuse system that will irrigate golf courses within The Villages of Sumter. Rapid infiltration basins (RIBS) will be utilized as a back-up disposal method for effluent. The RIBs will be used only on limited occasions when the effluent does not meet public access reuse standards.

(h) Not applicable. Please refer to (g) above.

(i) A map of the Applicant's certificated water and wastewater service area, and the New Service Area, showing township, range and section, is attached as Exhibit "G".

(j) The capacity of the existing lines and treatment facilities are as set

out in the letter from John Arnett, III, P.E. attached as Exhibit "H".

(k) The numbers and dates of permits issued by the Department of Environmental Protection are as shown on Exhibit "I". Complete copies of the Permits are available upon request.

(I) Attached as Exhibit "J" is a letter from John F. Wise providing a description of the proposed method of financing the construction. There will not be any impact on the Applicant's capital structure.

(m) Proposed expansion area "A" will be located in a golf course and will include no customers to be served. Proposed expansion area "B" will be located in a commercial shopping center and the type of customers will likely be retail and/or food service. Areas "C" and "D" will be located in a commercial town center development. The types of commercial customers will be typical of the existing town center developments within The Villages including, but not limited to, retail, offices, institutional, and medical. This Application is not intended to nor will it affect the type or quality of service already provided by the Applicant. The amendment of the Applicant's water and wastewater certificates for the purposes described in this Application will not interrupt, curtail or otherwise affect the provision of water and wastewater service to the Applicant's existing customers. The ERC total is based on 86 gallons per day for potable water and 86 gallons per day for wastewater. Using these values, the New Service Area will include 1,579 water ERCs and 1,421 wastewater ERCs.

4

(n) The amendment of the Applicant's certificated water and wastewater service areas for the purposes described in this Application will not have any impact on the Applicant's rates or service availability charges.

(o) Attached as Exhibit "K" to this Application are the original and two copies of the revised water and wastewater tariff sheets reflecting the addition of the New Service Area. Copies of the revised tariff sheets are attached to each copy of the Application.

(p) Attached as Exhibit "L" is evidence of the utility's water and wastewater certificates.

(q) Rates for the Applicant were established by the Commission in Docket No. 050192-WS pursuant to Order No. PSC-11-0113-PAA-WS, issued February 11, 2011.

(r) In response to Section 367.045(2)(c), Florida Statutes, attached hereto as Exhibit "M" is an Affidavit that the Applicant has on file with the Commission a tariff and current annual report.

8. The approval of this Application is in the public interest because there is a need to provide water and wastewater service to the New Service Area to meet anticipated demand. It is in the public interest for the Applicant's water and wastewater certificates to be amended for this purpose.

9. Attached to this Application as Exhibit "N" is an Affidavit that notice of the

5

Application was given in accordance with Section 367.045(1)(a), Florida Statutes, and

Rule 25-30.030, Florida Administrative Code, by regular mail to the following:

- (1) the governing body of the municipality, county or counties in which the system or territory proposed to be served is located;
- (2) the privately owned water utility that holds a certificate granted by the Public Service Commission and that is located within the county in which the utility or the territory proposed to be served is located;
- (3) if any portion of the proposed territory is within one mile of a county boundary, the utility shall notice the privately owned utilities located in the bordering counties and holding a certificate granted by the Commission;
- (4) the regional planning council;
- (5) the Office of Public Counsel;
- (6) the Public Service Commission's Director of Records and Reporting;
- (7) the appropriate regional office of the Department of Environmental Protection; and
- (8) the appropriate water management district;

Copies of the Notice and a list of entities noticed shall accompany the affidavit.

10. Attached as Late filed Exhibit "O" is an Affidavit that notice of the Application was given in accordance with Rule 25-30.030, Florida Administrative Code, by regular mail or personal delivery to each property owner in the New Service Areas.

11. Attached as Late Filed Exhibit "P" is an Affidavit that notice of the Application was published once a week in a newspaper of general circulation in the territory in accordance with Rule 25-30.030, Florida Administrative Code.

12. The New Service Area will serve an estimated 1,579 water ERCs and 1,421

wastewater ERCs. Therefore the appropriate filing fee is \$2,000 (\$1,000 for water and \$1,000 for wastewater).

Respectfully submitted on this \_\_\_\_\_ day of February, 2013, by:

SUNDSTROM, FRIEDMAN, & FUMERO, LLP 766 N. Sun Drive, Suite 4030 Lake Mary, FL 32746 PHONE: (407) 830-6331 FAX: (407) 830-8522 fax E-MAIL: <u>mfriedman@sfflaw.com</u>

Undu

MARTIN S. FRIEDMAN

# EXHIBIT "A"

# FINANCIAL SUPPORT



Accounting 1020 Lake Sumter Landing • The Villages, Florida 32162 352-753-6270 • FAX: 352-753-6253

February 5, 2012

Florida Public Service Commission 2540 Shumard Oak Boulevard Tallahassee, FL 32399-0850

Reference: Central Sumter Utility Company, LLC

Dear Sir,

Central Sumter Utility Company, LLC ("CSU") is filing its application for amendment to its water and wastewater utility certificates. CSU is an affiliate of Holding Company of The Villages, Inc. ("The Villages") through common ownership. The Villages is a real estate developer that will develop the property upon which CSU is proposing to provide water and sewer utilities.

The purpose of this letter is to confirm to you that The Villages will make the financial and operating commitment necessary for CSU to be successful in its endeavor to provide water and wastewater facilities to the residents of The Villages development within the CSU service territory, including the territory included in the Amendment. The Village has the ability to provide the financial support and operating support necessary for CSU to be successful.

The Villages has been associated with other utilities providing potable water and wastewater services at The Villages, namely Little Sumter Utility and North Sumter Utility Company. Both of these utilities operate within The Villages development. Operation and Management International ("OMI") is the contract provider of the services to operate all water and sewer utilities at The Villages. CSU has contracted with OMI for OMI to operate the CSU facilities.

Please contact me should you have any questions.

Very truly yours,

John F. Wise Vice President Finance

JFW/lct L0018



1020 Lake Sumter Landing, The Villages, Florida 32162-2699 www.TheVillages.com

## EXHIBIT "B"

,

#### LICENSED OPERATORS

#### Wise, John

From: Sent: To: Subject: Russ.Vaughn@CH2M.com Monday, February 04, 2013 10:07 AM Wise, John FW: Need Certification Class & Numbers

Hi John,

Below is our current operators on staff.

Russ

From: Simmons, Deanna/VIL Sent: Wednesday, January 30, 2013 13:09 To: Dunty III, John/VIL Subject: RE: Need Certification Class & Numbers

DEANNA SIMMONS DW 17563-B BACKFLOW TAB MINCEY DW 8626-C WW 9581-B NICK POLAND WW 15879-C LOU CUMMINGS WW 20341-C DS 19322 LEVEL 3 ART BARRETT DW 6371-C WW MARY THRASH WW 8413-A DW 8153-B BO WIDMANN DS 20982 LEVEL 3 NATHANAEL DOMINGUEZ DW 19833-C CHRIS BROWN WW 8576-B DW 14701-C RUSS VAUGHN WW 6387-A DW 5381-B ELE MASTER EC13001703 TERRY BRIGGS WW 4372-A DW 6487-C LINDA LAPSINS WW 13496-B BARRY COHAN WW 9193-B DW 8253-C DEAN WILSEY WW 10090-A KIRK BOULERICE WW 21221-C EDDIE KEARINS WW 7914-C HAROLD WILLIAMS WW 6241-B

I think this is everyone.

Dostana Simmond

Water Department Tel: 352-303-1256 coll Fax: 352-750-2035 E-mail: **DeAnna.Simmons@ch2m.com** 



## EXHIBIT "C"

## LETTER REGARDING CONSISTENCY WITH SUMTER COUNTY COMPREHENSIVE PLAN

Central Sumter Utility Company, LLC 1020 Lake Sumter Landing The Villages, FL 32162

February 5, 2013

Florida Public Service Commission Capital Service Office Center 2540 Shumard Oak Boulevard Tallahassee, FL 32399-0850

Reference: Central Sumter Utility Company, LLC ("CSU") – Expansion of Territory

Dear Sir,

CSU is filing an amendment with the Florida Public Service Commission for an expansion of its service territory. In conjunction with this amendment, I hereby certify to the best of my knowledge and belief that the provision of services to this new territory will be consistent with the water and wastewater sections of the local comprehensive plan at the time the application is filed, as approved by the Department of Community Affairs.

Please contact me should you have any questions.

Very truly yours,

Chief Financial Officer

JFW/lct L0015



# EXHIBIT "D"

EVIDENCE OF LAND OWNERSHIP

----

SUMTER COUNTY, FLORIDA DOC \$1,179 GLORIA NAYMARD, CLERK OF CIRCUIT COURT

ŝ

10/03/2005 #2005-35133 04:03:11PH B-1452 P-509

-6

#### 10/04/2005 11:51 FAX 13527930233

Farcel ID Minuber

251.

2014

Sumter Clerk

002/004

2 3 MCLIN & BURNSED PA

,

THIS DOCUMENT PREPARED BY: VALSRIG L. LORD, EXQUENE ROSS, SUNDSTROM & BENTLEY, LLP 600 S. Nord Lake Brd, Stc. 160 Alamona Reprop. FL 32701 (407) 830-6331 00 50 Doc 11 79 1200 50

#### General Warranty Deed

Medo this LT asy of Set Hawbort \_\_\_\_\_\_ 2005 A.D. by PhO, LTD., + Floride Bratted perturning, by PMO, Iac. + Planda corponetion, ico Canaral Permer, whose address is 1020 Lake Semier Landing, Ta- Villager, Florida 32162 (Generae), to CENTRAL SUMTER UTILITY COMPANY, LLC, + Pleyide limited inbilly corporation, whose port office address is 1020 Lake Summer Londing, The Villeges, Florida 32162 (Oraneer):

(Whenever used heredy the term "granter" and "granter" imiteds an the politice to the horizont and the tories, laged rep motions of bidly-dwela, and the testerbaury and matges of corporations)

With asset th, that the Granaer, for and in consideration of the stars of T in Dollars, (\$10.00) and other volumble considerations, receips whereof is horsely acknowledged, hereby grants, bargalas, salla, aliena, remiaes, releases, conveys and confirms unto the granase, all that corrain land staate in Surawe County, Florida, viz.

#### SEE EXHIBIT "A" ATTACHED HERETO.

Tagethar with sil the tenements, hereditaneous and apparenances thereto belonging or in anywine apportaining.

To Have and to Hold, the same in fee simple forever.

A nell the Oranion hereby coversests with the Grasses that the Grasses is independent in the simple, that the Grasses that and the Grasses and

This is Not the bomesteed property of the Gradier.

In Witness Whereof, the Orentor has signed and acaled these presents the sky and year first above written

Signed, sealed and delivered in our presence:

This Doris A. Pardo

PM3, LTD., a Florida United parasonhip. by PAG, bc., a Florida corporation, its Ocnoral Parpler The President

Mark O. Marac

Janat M. Contry

100 6126

State of Florida County of Summer

The force rouge is structure was be knowledged before me this 2 day of <u>EPTEMPEL</u>, 2005, by Mark G. Morso Vice Prevident of PIdD, Inc., the Occopy Statement of PidD, Inc., th who has produced Dorls A. Pardo - 7/29/2009 mintes Loni

CLERK'S MENO: LEGRISLITY OF THE WRITING, TYPING, OR PRINTING IS UNSATISFACTORY IN THIS DOCUMENT.



BCCUMENT HANDEL

09505 oct -

FPSC-COMPUSSION OF

100/700B

003/004


20.9

.

Sumter Clerk



7.SL



VEJ 15:01 TOT CON7/6A/01

EXHIBIT A

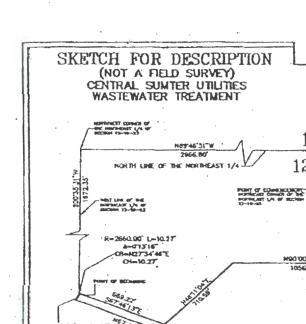
100, 100, GLORIA

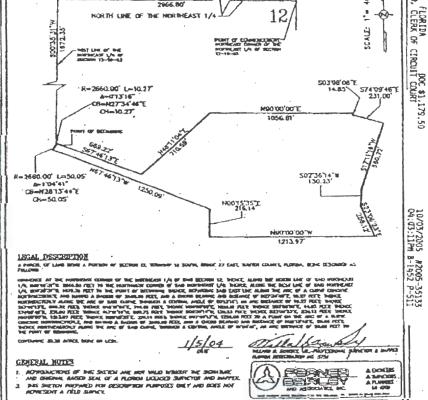
HAYWARD,

PG 'd

,

254





12-30-2003 321 41.000

-

## EXHIBIT "E"

## DESCRIPTION OF AREA PROPOSED TO BE SERVED

#### CENTRAL SUMTER UTILITY COMPANY FLORIDA PUBLIC SERVICE COMMISSION SERVICE AREA EXPANSION FEBRUARY 2013

#### AREA "A"

BEGINNING AT THE NORTHEAST CORNER OF THE NORTHWEST 1/4 OF THE SOUTHEAST 1/4 OF SECTION 3, TOWNSHIP 19 SOUTH, RANGE 23 EAST, SUMTER COUNTY, FLORIDA; RUN WEST 295.00 FEET, SOUTH 295.00 FEET, EAST 295.00 FEET, NORTH 295.00 FEET TO THE BEGINNING; LESS RIGHT-OF-WAY FOR C.R. 466A.

AND

AREA "B"

THE NORTH 305.68 FEET OF THE EAST 285.00 FEET OF THE WEST 528.07 FEET OF THE NORTH 1/2 OF THE SOUTHWEST 1/4 OF SECTION 4, TOWNSHIP 19 SOUTH, RANGE 23 EAST, SUMTER COUNTY, FLORIDA; LESS RIGHT-OF-WAY FOR C.R. 466A.

AND

AREA "C"

THAT PART OF THE N1/2 OF THE NE1/4 OF THE SE1/4 OF SECTION 8, TOWNSHIP 19 SOUTH, RANGE 23 EAST, SUMTER COUNTY, FLORIDA, LYING WITHIN THE FOLLOWING-DESCRIBED PARCEL:

THAT LAND LYING IN SECTIONS 8 AND 9, TOWNSHIP 19 SOUTH, RANGE 23 EAST, SUMTER COUNTY, FLORIDA, DESCRIBED AS FOLLOWS:

FROM THE SOUTHEAST CORNER OF THE NORTHEAST 1/4 OF THE SOUTHEAST 1/4 OF SAID SECTION 8 RUN N00°29'25"E, ALONG THE EAST LINE THEREOF A DISTANCE OF 317.95 FEET TO THE NORTHERLY RIGHT-OF-WAY OF C-44A ACCORDING TO THE RIGHT-OF-WAY MAP ON FILE IN THE PUBLIC RECORDS OF SUMTER COUNTY, FLORIDA AND THE POINT OF BEGINNING; THENCE DEPARTING SAID EAST LINE AND ALONG SAID NORTHERLY RIGHT-OF-WAY THE FOLLOWING COURSES: N57°12'30"W, 18.62 FEET; THENCE N65°08'45"W, 55.69 FEET; THENCE N64°55'26"W, 27.20 FEET; THENCE N65°09'05"W, 652.79 FEET; THENCE S71°31'02"W, 3.69 FEET; THENCE N65°35'30"W, 10.02 FEET TO THE SOUTHEASTERLY RIGHT-OF-WAY OF COUNTY ROAD 139 AS RECORDED IN OFFICIAL RECORDS BOOK 2088, PAGE 193, PUBLIC RECORDS OF SUMTER COUNTY, FLORIDA; THENCE DEPARTING SAID NORTHERLY RIGHT-OF-WAY AND ALONG SAID SOUTHEASTERLY RIGHT-OF-WAY THE FOLLOWING COURSES: N19°25'59"W, 39.56 FEET; THENCE N25°04'43"E, 239.29 FEET TO THE NORTH BOUNDARY OF THE LANDS DESCRIBED

Page 1 of 2

IN OFFICIAL RECORDS BOOK 2131, PAGE 399, PUBLIC RECORDS OF SUMTER COUNTY, FLORIDA.; THENCE DEPARTING SAID SOUTHEASTERLY RIGHT-OF-WAY AND ALONG SAID NORTH BOUNDARY AND THE SOUTHEASTERLY EXTENSION THEREOF, S65°09'05"E, 715.62 FEET; THENCE DEPARTING THE SOUTHEASTERLY EXTENSION OF SAID NORTH BOUNDARY, S00°57'59"W, 295.85 FEET TO SAID NORTHERLY RIGHT-OF-WAY OF C-44A; THENCE ALONG SAID NORTHERLY RIGHT-OF-WAY THE FOLLOWING COURSES: N65°02'56"W, 21.89 FEET; THENCE N57°12'30"W, 20.22 FEET TO THE POINT OF BEGINNING.

AND

AREA "D"

A PARCEL OF LAND BEING PORTIONS OF SECTIONS 8 AND 17, TOWNSHIP 19 SOUTH, RANGE 23 EAST, SUMTER COUNTY, FLORIDA, LYING SOUTHERLY OF THE SOUTHERLY RIGHT OF WAY LINE OF COUNTY ROAD 44-A AND LYING NORTHEASTERLY OF THE NORTHEASTERLY RIGHT OF WAY LINE OF STATE ROAD NUMBER 44, BEING MORE PARTICULARLY DESCRIBED AS FOLLOWS:

BEGIN AT THE SOUTHEAST CORNER OF "KERL & MILLER SUBDIVISION 1ST ADDITION", ACCORDING TO THE PLAT THEREOF AS RECORDED IN PLAT BOOK 2, PAGE 55, SUMTER COUNTY RECORDS, FLORIDA; THENCE N65°13'12"W, ALONG THE SOUTH BOUNDARY LINE THEREOF AND ALONG THE NORTHWESTERLY EXTENSION THEREOF FOR A DISTANCE OF 874.89 FEET; THENCE S22°30'28"W 716.00 FEET TO THE SOUTH LINE OF THE NORTHWEST 1/4 OF THE SOUTHWEST 1/4 OF AFORESAID SECTION 8; THENCE N89°28'01"W ALONG SAID SOUTH LINE FOR A DISTANCE OF 611.48 FEET; THENCE DEPARTING SAID SOUTH LINE, S00°25'18"E, 471.13 FEET TO THE NORTHEASTERLY RIGHT-OF-WAY LINE OF STATE ROAD NUMBER 44; THENCE THE FOLLOWING COURSES ALONG SAID NORTHEASTERLY RIGHT OF WAY LINE: S70°31'17"E, 296.92 FEET; THENCE S71°43'13"E. 300.33 FEET; THENCE S70°31'17"E. 350.12 FEET; THENCE S69°02'54"E, 2190.00 FEET; THENCE N20°57'06"E, 293.00 FEET; THENCE S69°02'54"E, 312.68 FEET; THENCE S00°40'13"W, 307.04 FEET; THENCE S69°02'55"E, TO THE WEST LINE OF THE NORTHEAST 1/4 OF THE NORTHEAST 1/4 OF SECTION 17; THENCE DEPARTING SAID RIGHT-OF-WAY LINE OF STATE ROAD 44 RUN NORTHERLY ALONG SAID WEST LINE TO THE SOUTHWEST CORNER OF THE SOUTH 1/2 OF THE SOUTHEAST 1/4 OF THE SOUTHEAST 1/4 OF SECTION 8: THENCE RUN NORTHERLY TO THE NORTHWEST CORNER OF SAID SOUTH 1/2 OF SOUTHEAST 1/4 OF SOUTHEAST 1/4; THENCE RUN EASTERLY TO THE NORTHEAST CORNER OF SAID SOUTH 1/2 OF SOUTHEAST 1/4 OF SOUTHEAST 1/4; THENCE ALONG THE EAST LINE OF SECTION 8, RUN NORTHERLY TO THE SOUTHERLY RIGHT-OF-WAY LINE OF COUNTY ROAD 44-A; THENCE NORTHWESTERLY ALONG SAID RIGHT-OF-WAY LINE TO A POINT ON THE NORTHERLY EXTENSION OF THE EASTERLY LINE OF AFORESAID KERL & MILLER SUBDIVISION; THENCE DEPARTING SAID RIGHT-OF-WAY LINE RUN SOUTHWESTERLY ALONG SAID EXTENSION LINE AND EASTERLY SUBDIVISION LINE TO THE POINT OF BEGINNING.

CONTAINING 177.11 ACRES, MORE OR LESS.

Page 2 of 2

# EXHIBIT "F"

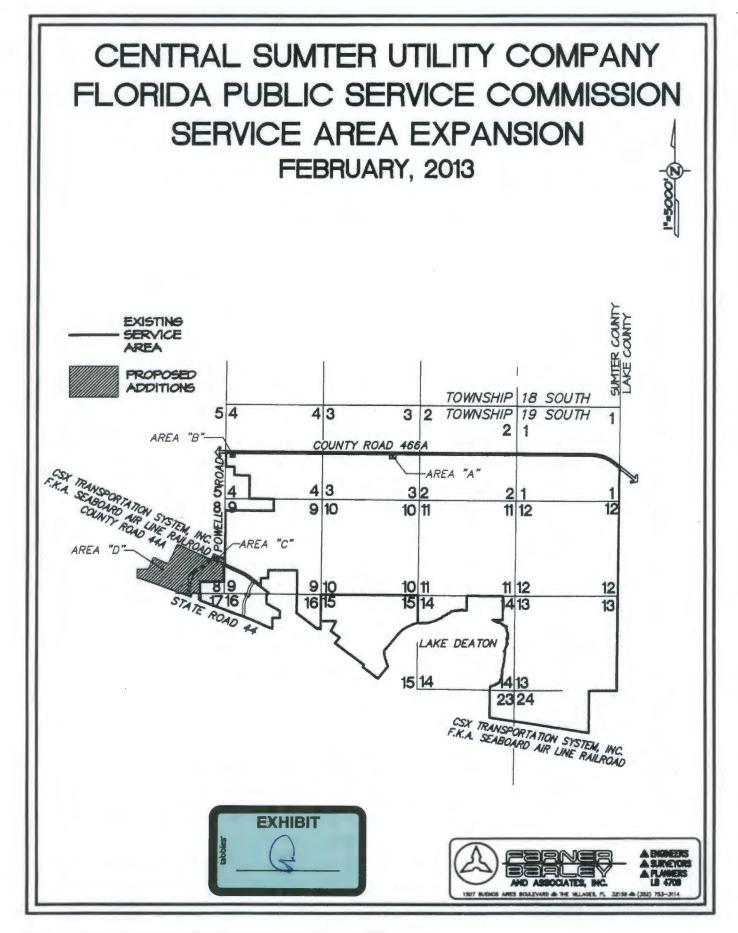
## DETAILED SYSTEM MAPS

---

# [Detailed system maps are 2' x 3' and will be provided directly to the engineering staff]

EXHIBIT "G"

## WATER AND WASTEWATER SERVICE AREA MAP



SASURAVEY NEWASURAVETUTY COMPANIESCS AD INTO SERVICE COMMASSION AREASSETCALS. IS 2012 Amr 2/5/2013 11128 AM Comm 2110 SIN

#### EXHIBIT "H"

#### CAPACITY OF EXISTING LINES, CAPACITY OF TREATMENT FACILITIES AND DESIGN CAPACITY OF PROPOSED EXTENSION



February 1, 2013

Mr. John Wise Treasurer Central Sumter Utility Company, LLC 1020 Lake Sumter Landing The Villages, FL 32162

Subject: Central Sumter Utility Company Proposed Territory Extension Evaluation of System Capacity

Dear Mr. Wise:

We have evaluated the capacity of the existing water and wastewater treatment facilities to serve the existing territory and the proposed territory extension. Based on our evaluation, which is described in more detail below, there is adequate water and wastewater capacity to serve all existing and proposed areas.

The CSU water treatment plant has a permitted maximum day capacity of 4.320 mgd, and the projected maximum daily demand at build-out is 3.703 mgd. The CSU wastewater treatment plant has a permitted annual average daily capacity of 1.60 mgd, and the projected annual average daily flow at build-out is 1.347 mgd. The build-out projections include both the existing and proposed service territory. Exhibits A and B provide a year by year projection through build-out of the anticipated connections and demands for both water and wastewater. Exhibit C provides information regarding the current flows, the permitted capacities, and the anticipated demands from the proposed territory extension.

The existing lines in the current service territory have been sized to adequately serve the proposed territory extension. Provisions have been made in the system design for these lines to be extended in the proposed territory. As the water distribution and wastewater collection system is designed and constructed in the proposed territory, the lines will be adequately sized to serve the anticipated demands.

Should you have any questions or need any additional information, please do not hesitate to contact our office.

Sincerely,

My auto II

John Arnett, III, P.E.

cc: Martin S. Friedman / Sundstrom, Friedman & Fumero

1038 Lake Sumter Landing • The Villages, Florida 32162



(352) 753-4747 • Fax: (352) 753-1296 • EB 27495

Year	Annual Home Sales	Avg. Annual Residential Connections (D.U.)	Residential Demand ADD (MGD)	Commercial Connections	Commercial Demand ADD (MGD)	New Home Construction Demands (MGD)	Unaccounted Losses (MGD)	ADD (MGD)	MDD (MGD)	PHD (MGD)
2011	162	81	0.007	4	0.002	0.002	0.001	0.012	0.031	0.043
2012	1,846	1,085	0.093	54	0.033	0.023	0.013	0.161	0.404	0.565
2013	2,400	3,208	0.276	160	0.097	0.030	0.037	0.440	1.099	1.538
2014	2,400	5,608	0.482	280	0.169	0.030	0.065	0.746	1.865	2.612
2015	2,400	8,008	0.689	399	0.242	0.030	0.093	1.053	2.632	3.685
2016	2,200	10,308	0.886	514	0.311	0.027	0.120	1.344	3.361	4.705
2017	184	11,500	0.989	573	0.347	0.002	0.134	1.472	3.679	5.151
2018	0	11,592	0.997	578	0.350	0.000	0.135	1.481	3.703	5.184

#### EXHIBIT A CSU WATER DEMAND PROJECTIONS (CUMMULATIVE VALUES)

NOTES: Average Annual Residential Connections = Cumulative Annual Home Sales for all prior years + 50% of current year home sales.

Average Daily Water Demand (ADD) per residential dwelling unit (gpd/du): Average Daily Water Demand (ADD) per commercial connection (gpd/unit): Unaccounted Losses are based on percentage of residential dwelling unit:

 1	_	_	_	-
86				
605				
10%				

45.3 gpcd

New Home Construction demands: 4,500 gallons per home.

Demands are based upon historical water usage within The Villages development.

Year	Annual Home Sales	Avg. Annual Residential Connections (D.U.)	Residential Flow AADF (MGD)	Commercial Connections	Commercial Flow AADF (MGD)	Total AADF (MGD)	MMADF (MGD)	MMADF BOD (LB/DAY)	MMADF TSS (LB/DAY)
2011	162	81	0.007	4	0.002	0.009	0.012	49	39
2012	1,846	1,085	0.093	54	0.033	0.126	0.158	657	525
2013	2,400	3,208	0.276	160	0.097	0.373	0.466	1,942	1,553
2014	2,400	5,608	0.482	280	0.169	0.651	0.814	3,395	2,716
2015	2,400	8,008	0.689	399	0.242	0.930	1.163	4,847	3,878
2016	2,200	10,308	0.886	514	0.311	1.197	1.497	6,239	4,992
2017	184	11,500	0.989	573	0.347	1.336	1.670	6,961	5,569
2018	0	11,592	0.997	578	0.350	1.347	1.683	7,017	5,613

EXHIBIT B CSU WASTEWATER FLOW AND LOAD PROJECTIONS (CUMMULATIVE VALUES)

NOTES:

Average Daily Wastewater Flow (ADF) per residential dwelling unit (gpd/du):Average Daily Wastewater Flow (ADF) per commercial connection (gpd/unit):Influent BOD Loading (lb/day) projected at500Influent TSS Loading (lb/day) projected at400MMADF = AADF X1.25

86 605 45.3 gpcd

Flows are based upon historical water usage within The Villages development.

# EXHIBIT "C"

# CSU WATER SYSTEM

CURRENT MAX. DAY FLOWS (MGD MDD)	CURRENT MAX. DAY CAPACITY (MGD MDD)	ANTICIPATED MAX. DAY DEMAND OF NEW AREA (MGD MDD)		
1.494	4.320	0.340		

## CSU WASTEWATER SYSTEM

CURRENT FLOWS (MGD)	CURRENT CAPACITY (MGD AADF)	ANTICIPATED DEMAND OF NEW AREA (MGD AADF)		
0.196*	1.600	0.122		

\* ADF for December 2012 (month with highest flow to date).

MGD = Million Gallons Per Day MDD = Maximum Daily Demand ADF = Average Daily Flow AADF = Annual Average Daily Flow EXHIBIT "I"

PERMITS



#### STATE OF FLORIDA DOMESTIC WASTEWATER FACILITY PERMIT

#### PERMITTEE:

Central Sumter Utility Company, LLC

#### **RESPONSIBLE AUTHORITY:**

Mr. John Wise Treasurer 1020 Lake Sumter Landing The Villages, FL 32162 john.wise@thevillages.com 352-753-2121

#### FACILITY:

Central Sumter Utility Company WWTF 2123 Buena Vista Boulevard The Villages, FL 32162 Sumter County Latitude: 28° 52' 56" N Longitude: 81° 58' 49" W

This permit is issued under the provisions of Chapter 403, Florida Statutes (F.S.), and applicable rules of the Florida Administrative Code (F.A.C.). The above-named permittee is hereby authorized to construct and operate the facilities shown on the application and other documents attached hereto or on file with the Department and made a part hereof and specifically described as follows:

#### TREATMENT FACILITIES:

Operation of an existing 1.60 MGD annual average daily flow (AADF), Type I, oxidation ditch domestic wastewater treatment plant consisting of: influent screening, one surge basin of 400,000 gallons, two anoxic basins of 382,000 gallons each for 764,000 gallons total volume, two oxidation ditches of 737,000 gallons each for 1,474,000 gallons total volume, two clarifiers of 345,396 gallons and 3,848 square feet each for 690,792 gallons total volume and 7,696 square feet of total surface area, two traveling bridge filters of 585 square feet each for 1,170 square feet total surface area, two chlorine contact chambers of 64,716 gallons each for 130,000 gallons total volume and four sludge holding tanks of 150,000 gallons each for 600,000 gallons total volume. Disinfection is achieved by using liquid sodium hypochlorite solution. This plant is operated to provide secondary treatment with high-level disinfection.

#### **REUSE:**

Land Application R-001: An existing 1.6 MGD annual average daily flow (AADF) permitted capacity slow-rate public access system (R-001). Central Sumter Utility Company (CSU) WWTF will serve as a source plant for up to 1.6 MGD AADF of reclaimed water to the North Sumter Utility Master Reuse System (NSU MRS) through a high service pumping station. The NSU MRS is a Part III slow rate public access land application system serving the CSU and NSU service areas and is permitted under Department permit number FLA516708.



PERMIT NUMBER: FL PA FILE NUMBER: FL ISSUANCE DATE: De EXPIRATION DATE: De

FLA499951 FLA499951-002-DW1P/NR December 20, 2012 December 19, 2017



Rick Scott Governor

Jennifer Carroll Lt. Governor

Herschel T. Vinyard Jr. Secretary

PERMITTEE Central Sumter Utility Company 1020 Lake Sumter Landing The Villages, FL 32162

Attn: John Wise Treasurer PERMIT/CERTIFICATION PWS ID Number: 660-5038 Permit Number: 0299422-013-WC/M1 Date of Issue: December 27, 2011 Expiration Date: December 26, 2016 County: Sumter Lat/Long: Sect/Town/Range: N/A Project: Elevated Storage Tank DRY LINE PERMIT

This permit is issued under the provisions of Chapter 403, Florida Statutes, and Florida Administrative Code Rule(s) 62-555. The above named permittee is hereby authorized to perform the work or operate the facility shown on the application and approved drawing(s), plans, and other documents, attached hereto or on file with the department and made a part hereof and specifically described as follows:

Construction of a new elevated storage tank with water distribution piping stub outs to serve a new service area. The construction is to be in accordance with engineering design drawings and related documents prepared by Robert A. Ern, Jr., P.E., [Booth, Ern, Straughan & Hiott, Inc.] and is to include the following:

A new 500,000 gallon capacity elevated storage tank;

106 linear feet of sixteen-inch water main valved and connected to 430 linear feet of sixinch water main for future use;

Overflow designed for drainage to the onsite storm water system;

Telementary equipment as necessary;

This is a dry line approval and requires separate approval prior to being placed in service. The Department's acknowledgement of document(s) required by Specific Conditions No. 5 and No. 6 shall constitute such approval for service.

Location: North of CR 44A in an undeveloped area of The Villages, in Sumter County, Florida.

Specific Conditions

1. The permittee has acknowledged they understand the construction of the water lines covered by this permit prior to the clearance of an approved source, is at the permittee's own risk.

www.dep.state.fl.us



Rick Scott Governor

Jennifer Carroll Lt. Governor

Herschel T. Vinyard Jr. Secretary

PERMITTEE Central Sumter Utility Company 1020 Lake Sumter Landing The Villages, FL 32162

Attn: John F. Wise, Treasurer john.wise@thevillages.com PERMIT/CERTIFICATION PWS ID Number: 660-5038 Permit Number: 0299422-011-WC/02 Date of Issue: October 28, 2011 Expiration Date: October 27, 2016 County: Sumter Lat/Long: 28°/51'/32" N / 81°/58'/38" W and 28°/51'/31" N / 81°/58'/39" W Sect/Town/Range: Project: Central Sumter Utilities WTP No. 1

This permit is issued under the provisions of Chapter 403, Florida Statutes, and Florida Administrative Code Rule(s) 62-555. The above-named permittee is hereby authorized to perform the work or operate the facility shown on the application and approved drawing(s), plans, and other documents attached hereto or on file with the department and made a part hereof and specifically described as follows:

Construction of a new community water system to serve The Villages project. The construction is to be in accordance with engineering drawings and related documents prepared by Robert A. Ern, P.E., [Booth, Ern, Straughan & Hiott, Inc.] and is to include the following:

Use of two new 16" diameter wells, Wells CSU-WS-1 and CSU-WS-2, each equipped with a 50 hp vertical turbine pump discharging 1,500 GPM @ approximately 90 ft of TDH;

A packed tower aeration system for hydrogen sulfide removal;

A pH adjustment system utilizing liquid sulfuric acid to provide pH adjustment prior to aeration;

A concrete clearwell, with two 25 hp constant speed vertical turbine transfer pumps, with capacity of 1,750 GPM @ 30 ft of TDH;

A two-chambered covered biofilter unit to scrub the odor from the packed aeration offgas;

Three, 150 hp, 2,500 GPM @ 165 ft of TDH vertical turbine high service pumps with variable frequency drives (VFD's);

A gas chlorination system utilizing 150 lb cylinders;

www.dep.state.fl.us



Charlie Crist Governor

Jeff Kottkamp Lt. Governor

Mimi A. Drew Secretary

PERMITTEE Central Sumter Utility Company, LLC 990 Old Mill Run The Villages, FL 32162

John F. Wise, Treasurer john.wise@thevillages.com

PERMIT/CERTIFICATION PWS ID Number: 660-XXXX Permit Number: 0299422-007-WC/M1 Date of Issue: November 9, 2010 Expiration Date: November 8, 2015 County: Sumter Lat/Long: NA Sect/Town/Range: Project: Central Sumter Utility WTP #1

This permit is issued under the provisions of Chapter 403, Florida Statutes (F.S.) and Florida Administrative Code (F.A.C.) Rules 62-555 and 62-4. The above named permittee is hereby authorized to perform the work or operate the facility shown on the application and approved drawing(s), plans, and other documents, attached hereto or on file with the department and made a part hereof and specifically described as follows:

Construction of a 500,000 gallon ground storage tank and associated piping and appurtanances to serve future development. The potable water system components shall be constructed in accordance with the plans and specifications prepared by Robert A. Ern, P.E., [Booth, Ern, Straughan & Hiott, Inc.].

This is a dry line approval and requires separate approval prior to being placed in service. The Department's acknowledgement of document(s) required by Specific Conditions No. 5 and No. 6 shall constitute such approval for service.

The PWS ID number indicated above is temporary. No official PWS ID number may be assigned to this facility until the Department has received a permit application to construct the well or wells that will provide the raw water supply for this utility.

Location: County Road 466A, in Sumter County, Florida.

Specific Conditions:

1. All construction must be in accordance with this permit. Before commencing work on project changes for which a construction permit modification is required per 62-555.536(1), the permittee shall submit to the Department a written request for a permit modification. Each such request shall be accompanied by one copy of a revised construction permit application, the proper processing fee and one copy of either a revised preliminary design report or revised drawings, specifications and design data. [F.A.C. Rule 62-555.536]

"More Protection, Less Process" www.dep.state.fl.us

#### EXHIBIT "J"

## METHOD OF FINANCING

Central Sumter Utility, L.L.C. 1020 Lake Sumter Landing The Villages, FL 32162

February 5, 2013

Florida Public Service Commission 2540 Shumard Oak Boulevard Tallahassee, FL 32399-0850

Reference: Central Sumter Utility Company, LLC ("CSU") - Expansion of Territory

Dear Sir,

CSU intends to finance the construction of its potable water and wastewater utility system with funds from the following two sources.

- CIAC collections CSU will collect main extension charges for residential water and wastewater. These collections of CIAC will become substantial, as it is anticipated that CSU will hookup approximately 2,800 residential homes per year.
- 2. Loans from its affiliate- The Holding Company of The Villages, Inc. has agreed to provide financial assistance to CSU in order for CSU to be able to expand and meet its financial obligations.

CSU has constructed a new wastewater plant and a new potable water plant to serve its territory, including the expansion territory. The wastewater and potable water plants are operational.

Please contact me should you need further information.

Very truly yours, John F. Wise

Vice President Finance

JFW/lct L0017



# EXHIBIT "K"

Original & two (2) copies of the revised Water and wastewater tariff sheets

### SECOND REVISED SHEET NO. 3.0 CANCELS FIRST REVISED SHEET NO. 3.0

CENTRAL SUMTER UTILITY COMPANY, LLC WASTEWATER TARIFF

### TERRITORY AUTHORITY

CERTIFICATE NUMBER - 540-S

COUNTY - Sumter

COMMISSION ORDER(s) APPROVING TERRITORY SERVED -

Order Number	Date Issued	Docket No.	Filing Type
PSC-05-0844-PAA-WS	August 18, 2005	050192-WS	Original Certificate
PSC-12-0551-FOF-WS	October 17, 2012	120207-WS	Amendment & Name Correction
PSC-13WS			Amendment-Territory Extension

(Continued on Sheet No. 3.1)

H. G. MORSE ISSUING OFFICER

(Continued from Sheet No. 3.5)

#### DESCRIPTION OF TERRITORY SERVED (CONTINUED)

#### AREA "A"

BEGINNING AT THE NORTHEAST CORNER OF THE NORTHWEST 1/4 OF THE SOUTHEAST 1/4 OF SECTION 3, TOWNSHIP 19 SOUTH, RANGE 23 EAST, SUMTER COUNTY, FLORIDA; RUN WEST 295.00 FEET, SOUTH 295.00 FEET, EAST 295.00 FEET, NORTH 295.00 FEET TO THE BEGINNING; LESS RIGHT-OF-WAY FOR C.R. 466A.

AND

AREA "B"

THE NORTH 305.68 FEET OF THE EAST 285.00 FEET OF THE WEST 528.07 FEET OF THE NORTH 1/2 OF THE SOUTHWEST 1/4 OF SECTION 4, TOWNSHIP 19 SOUTH, RANGE 23 EAST, SUMTER COUNTY, FLORIDA; LESS RIGHT-OF-WAY FOR C.R. 466A.

AND

AREA "C"

THAT PART OF THE N1/2 OF THE NE1/4 OF THE SE1/4 OF SECTION 8, TOWNSHIP 19 SOUTH, RANGE 23 EAST, SUMTER COUNTY, FLORIDA, LYING WITHIN THE FOLLOWING-DESCRIBED PARCEL:

THAT LAND LYING IN SECTIONS 8 AND 9, TOWNSHIP 19 SOUTH, RANGE 23 EAST, SUMTER COUNTY, FLORIDA, DESCRIBED AS FOLLOWS:

FROM THE SOUTHEAST CORNER OF THE NORTHEAST 1/4 OF THE SOUTHEAST 1/4 OF SAID SECTION 8 RUN N00°29'25"E, ALONG THE EAST LINE THEREOF A DISTANCE OF 317.95 FEET TO THE NORTHERLY RIGHT-OF-WAY OF C-44A ACCORDING TO THE RIGHT-OF-WAY MAP ON FILE IN THE PUBLIC RECORDS OF SUMTER COUNTY, FLORIDA AND THE POINT OF BEGINNING; THENCE DEPARTING SAID EAST LINE AND ALONG SAID NORTHERLY RIGHT-OF-WAY THE FOLLOWING COURSES: N57°12'30"W, 18.62 FEET; THENCE N65°08'45"W, 55.69 FEET; THENCE N64°55'26"W, 27.20 FEET; THENCE N65°09'05"W, 652.79 FEET; THENCE S71°31'02"W, 3.69 FEET; THENCE N65°35'30"W, 10.02 FEET TO THE SOUTHEASTERLY RIGHT-OF-WAY OF COUNTY ROAD 139 AS RECORDED IN OFFICIAL RECORDS BOOK 2088, PAGE 193, PUBLIC RECORDS

(Continued on Sheet No. 3.7)

H. G. MORSE ISSUING OFFICER

(Continued from Sheet No. 3.6)

#### DESCRIPTION OF TERRITORY SERVED (CONTINUED)

OF SUMTER COUNTY, FLORIDA; THENCE DEPARTING SAID NORTHERLY RIGHT-OF-WAY AND ALONG SAID SOUTHEASTERLY RIGHT-OF-WAY THE FOLLOWING COURSES: N19°25'59"W, 39.56 FEET; THENCE N25°04'43"E, 239.29 FEET TO THE NORTH BOUNDARY OF THE LANDS DESCRIBED IN OFFICIAL RECORDS BOOK 2131, PAGE 399, PUBLIC RECORDS OF SUMTER COUNTY, FLORIDA.; THENCE DEPARTING SAID SOUTHEASTERLY RIGHT-OF-WAY AND ALONG SAID NORTH BOUNDARY AND THE SOUTHEASTERLY EXTENSION THEREOF, S65°09'05"E, 715.62 FEET; THENCE DEPARTING THE SOUTHEASTERLY EXTENSION OF SAID NORTH BOUNDARY, S00°57'59"W, 295.85 FEET TO SAID NORTHERLY RIGHT-OF-WAY OF C-44A; THENCE ALONG SAID NORTHERLY RIGHT-OF-WAY THE FOLLOWING COURSES: N65°02'56"W, 21.89 FEET; THENCE N57°12'30"W, 20.22 FEET TO THE POINT OF BEGINNING.

AND

AREA "D"

A PARCEL OF LAND BEING PORTIONS OF SECTIONS 8 AND 17, TOWNSHIP 19 SOUTH, RANGE 23 EAST, SUMTER COUNTY, FLORIDA, LYING SOUTHERLY OF THE SOUTHERLY RIGHT OF WAY LINE OF COUNTY ROAD 44-A AND LYING NORTHEASTERLY OF THE NORTHEASTERLY RIGHT OF WAY LINE OF STATE ROAD NUMBER 44, BEING MORE PARTICULARLY DESCRIBED AS FOLLOWS:

BEGIN AT THE SOUTHEAST CORNER OF "KERL & MILLER SUBDIVISION 1ST ADDITION", ACCORDING TO THE PLAT THEREOF AS RECORDED IN PLAT BOOK 2, PAGE 55, SUMTER COUNTY RECORDS, FLORIDA; THENCE N65°13'12"W, ALONG THE SOUTH BOUNDARY LINE THEREOF AND ALONG THE NORTHWESTERLY EXTENSION THEREOF FOR A DISTANCE OF 874.89 FEET; THENCE S22°30'28"W 716.00 FEET TO THE SOUTH LINE OF THE NORTHWEST 1/4 OF THE SOUTHWEST 1/4 OF AFORESAID SECTION 8; THENCE N89°28'01"W ALONG SAID SOUTH LINE FOR A DISTANCE OF 611.48 FEET; THENCE

(Continued on Sheet No. 3.8)

H. G. MORSE ISSUING OFFICER

(Continued from Sheet No. 3.7)

DEPARTING SAID SOUTH LINE, S00°25'18"E, 471.13 FEET TO THE NORTHEASTERLY RIGHT-OF-WAY LINE OF STATE ROAD NUMBER 44; THENCE THE FOLLOWING COURSES ALONG SAID NORTHEASTERLY RIGHT OF WAY LINE: S70°31'17"E, 296.92 FEET; THENCE S71°43'13"E, 300.33 FEET; THENCE S70°31'17"E, 350.12 FEET; THENCE S69°02'54"E, 2190.00 FEET; THENCE N20°57'06"E, 293.00 FEET; THENCE S69°02'54"E, 312.68 FEET; THENCE S00°40'13"W, 307.04 FEET; THENCE S69°02'55"E, TO THE WEST LINE OF THE NORTHEAST 1/4 OF THE NORTHEAST 1/4 OF SECTION 17; THENCE DEPARTING SAID RIGHT-OF-WAY LINE OF STATE ROAD 44 RUN NORTHERLY ALONG SAID WEST LINE TO THE SOUTHWEST CORNER OF THE SOUTH 1/2 OF THE SOUTHEAST 1/4 OF THE SOUTHEAST 1/4 OF SECTION 8; THENCE RUN NORTHERLY TO THE NORTHWEST CORNER OF SAID SOUTH 1/2 OF SOUTHEAST 1/4 OF SOUTHEAST 1/4; THENCE RUN EASTERLY TO THE NORTHEAST CORNER OF SAID SOUTH 1/2 OF SOUTHEAST 1/4 OF SOUTHEAST 1/4; THENCE ALONG THE EAST LINE OF SECTION 8, RUN NORTHERLY TO THE SOUTHERLY RIGHT-OF-WAY LINE OF COUNTY ROAD 44-A; THENCE NORTHWESTERLY ALONG SAID RIGHT-OF-WAY LINE TO A POINT ON THE NORTHERLY EXTENSION OF THE EASTERLY LINE OF AFORESAID KERL & MILLER SUBDIVISION; THENCE DEPARTING SAID RIGHT-OF-WAY LINE RUN SOUTHWESTERLY ALONG SAID EXTENSION LINE AND EASTERLY SUBDIVISION LINE TO THE POINT OF BEGINNING.

CONTAINING 177.11 ACRES, MORE OR LESS.

H. G. MORSE ISSUING OFFICER

#### TERRITORY AUTHORITY

CERTIFICATE NUMBER - 631 - W

COUNTY - Sumter

COMMISSION ORDER(s) APPROVING TERRITORY SERVED -

Order Number	Date Issued	Docket No.	Filing Type
PSC-05-0844-PAA-WS	August 18, 2005	050192-WS	Original Certificate
PSC-12-0551-FOF-WS	October 17, 2012	120207-WS	Amendment & Name Correction
PSC-13WS			Amendment-Territory Extension

(Continued on Sheet No. 3.1)

H. G. MORSE ISSUING OFFICER

PRESIDENT\_\_\_\_\_

(Continued from Sheet No. 3.5)

# DESCRIPTION OF TERRITORY SERVED (CONTINUED)

#### AREA "A"

BEGINNING AT THE NORTHEAST CORNER OF THE NORTHWEST 1/4 OF THE SOUTHEAST 1/4 OF SECTION 3, TOWNSHIP 19 SOUTH, RANGE 23 EAST, SUMTER COUNTY, FLORIDA; RUN WEST 295.00 FEET, SOUTH 295.00 FEET, EAST 295.00 FEET, NORTH 295.00 FEET TO THE BEGINNING; LESS RIGHT-OF-WAY FOR C.R. 466A.

AND

AREA "B"

THE NORTH 305.68 FEET OF THE EAST 285.00 FEET OF THE WEST 528.07 FEET OF THE NORTH 1/2 OF THE SOUTHWEST 1/4 OF SECTION 4, TOWNSHIP 19 SOUTH, RANGE 23 EAST, SUMTER COUNTY, FLORIDA; LESS RIGHT-OF-WAY FOR C.R. 466A.

AND

AREA "C"

THAT PART OF THE N1/2 OF THE NE1/4 OF THE SE1/4 OF SECTION 8, TOWNSHIP 19 SOUTH, RANGE 23 EAST, SUMTER COUNTY, FLORIDA, LYING WITHIN THE FOLLOWING-DESCRIBED PARCEL:

THAT LAND LYING IN SECTIONS 8 AND 9, TOWNSHIP 19 SOUTH, RANGE 23 EAST, SUMTER COUNTY, FLORIDA, DESCRIBED AS FOLLOWS:

FROM THE SOUTHEAST CORNER OF THE NORTHEAST 1/4 OF THE SOUTHEAST 1/4 OF SAID SECTION 8 RUN N00°29'25"E, ALONG THE EAST LINE THEREOF A DISTANCE OF 317.95 FEET TO THE NORTHERLY RIGHT-OF-WAY OF C-44A ACCORDING TO THE RIGHT-OF-WAY MAP ON FILE IN THE PUBLIC RECORDS OF SUMTER COUNTY, FLORIDA AND THE POINT OF BEGINNING; THENCE DEPARTING SAID EAST LINE AND ALONG SAID NORTHERLY RIGHT-OF-WAY THE FOLLOWING COURSES: N57°12'30"W, 18.62 FEET; THENCE N65°08'45"W, 55.69 FEET; THENCE N64°55'26"W, 27.20 FEET; THENCE N65°09'05"W, 652.79 FEET; THENCE S71°31'02"W, 3.69 FEET; THENCE N65°35'30"W, 10.02 FEET TO THE SOUTHEASTERLY RIGHT-OF-WAY OF COUNTY ROAD

(Continued to Sheet No. 3.7)

H. G. MORSE ISSUING OFFICER

PRESIDENT

(Continued from Sheet No. 3.6)

#### DESCRIPTION OF TERRITORY SERVED (CONTINUED)

139 AS RECORDED IN OFFICIAL RECORDS BOOK 2088, PAGE 193, PUBLIC RECORDS OF SUMTER COUNTY, FLORIDA; THENCE DEPARTING SAID NORTHERLY RIGHT-OF-WAY AND ALONG SAID SOUTHEASTERLY RIGHT-OF-WAY THE FOLLOWING COURSES: N19°25'59"W, 39.56 FEET; THENCE N25°04'43"E, 239.29 FEET TO THE NORTH BOUNDARY OF THE LANDS DESCRIBED IN OFFICIAL RECORDS BOOK 2131, PAGE 399, PUBLIC RECORDS OF SUMTER COUNTY, FLORIDA.; THENCE DEPARTING SAID SOUTHEASTERLY RIGHT-OF-WAY AND ALONG SAID NORTH BOUNDARY AND THE SOUTHEASTERLY EXTENSION THEREOF, S65°09'05"E, 715.62 FEET; THENCE DEPARTING THE SOUTHEASTERLY EXTENSION OF SAID NORTH BOUNDARY, S00°57'59"W, 295.85 FEET TO SAID NORTHERLY RIGHT-OF-WAY OF C-44A; THENCE ALONG SAID NORTHERLY RIGHT-OF-WAY THE FOLLOWING COURSES: N65°02'56"W, 21.89 FEET; THENCE N57°12'30"W, 20.22 FEET TO THE POINT OF BEGINNING.

AND

AREA "D"

A PARCEL OF LAND BEING PORTIONS OF SECTIONS 8 AND 17, TOWNSHIP 19 OUTH, RANGE 23 EAST, SUMTER COUNTY, FLORIDA, LYING SOUTHERLY OF THE SOUTHERLY RIGHT OF WAY LINE OF COUNTY ROAD 44-A AND LYING NORTHEASTERLY OF THE NORTHEASTERLY RIGHT OF WAY LINE OF STATE ROAD NUMBER 44, BEING MORE PARTICULARLY DESCRIBED AS FOLLOWS:

BEGIN AT THE SOUTHEAST CORNER OF "KERL & MILLER SUBDIVISION 1ST ADDITION", ACCORDING TO THE PLAT THEREOF AS RECORDED IN PLAT BOOK 2, PAGE 55, SUMTER COUNTY RECORDS, FLORIDA; THENCE N65°13'12"W, ALONG THE SOUTH BOUNDARY LINE THEREOF AND ALONG THE NORTHWESTERLY EXTENSION THEREOF FOR A DISTANCE OF 874.89 FEET; THENCE S22°30'28"W 716.00 FEET TO THE SOUTH LINE OF THE NORTHWEST 1/4 OF THE SOUTHWEST 1/4 OF AFORESAID SECTION 8; THENCE N89°28'01"W ALONG SAID SOUTH LINE FOR A DISTANCE OF 611.48 FEET; THENCE

(Continued to Sheet No. 3.8)

H. G. MORSE ISSUING OFFICER

(Continued from Sheet No. 3.7)

#### DESCRIPTION OF TERRITORY SERVED (CONTINUED)

DEPARTING SAID SOUTH LINE, S00°25'18"E, 471.13 FEET TO THE NORTHEASTERLY RIGHT-OF-WAY LINE OF STATE ROAD NUMBER 44; THENCE THE FOLLOWING COURSES ALONG SAID NORTHEASTERLY RIGHT OF WAY LINE: S70°31'17"E, 296.92 FEET; THENCE S71°43'13"E, 300.33 FEET; THENCE S70°31'17"E, 350.12 FEET; THENCE S69°02'54"E, 2190.00 FEET; THENCE N20°57'06"E, 293.00 FEET; THENCE 312.68 FEET; THENCE S00°40'13"W, 307.04 FEET; THENCE S69°02'54"E, S69°02'55"E, TO THE WEST LINE OF THE NORTHEAST 1/4 OF THE NORTHEAST 1/4 OF SECTION 17; THENCE DEPARTING SAID RIGHT-OF-WAY LINE OF STATE ROAD 44 RUN NORTHERLY ALONG SAID WEST LINE TO THE SOUTHWEST CORNER OF THE SOUTH 1/2 OF THE SOUTHEAST 1/4 OF THE SOUTHEAST 1/4 OF SECTION 8; THENCE RUN NORTHERLY TO THE NORTHWEST CORNER OF SAID SOUTH 1/2 OF SOUTHEAST 1/4 OF SOUTHEAST 1/4; THENCE RUN EASTERLY TO THE NORTHEAST CORNER OF SAID SOUTH 1/2 OF SOUTHEAST 1/4 OF SOUTHEAST 1/4; THENCE ALONG THE EAST LINE OF SECTION 8, RUN NORTHERLY TO THE SOUTHERLY RIGHT-OF-WAY LINE OF COUNTY ROAD 44-A; THENCE NORTHWESTERLY ALONG SAID RIGHT-OF-WAY LINE TO A POINT ON THE NORTHERLY EXTENSION OF THE EASTERLY LINE OF AFORESAID KERL & MILLER SUBDIVISION; THENCE DEPARTING SAID RIGHT-OF-WAY LINE RUN SOUTHWESTERLY ALONG SAID EXTENSION LINE AND EASTERLY SUBDIVISION LINE TO THE POINT OF BEGINNING.

CONTAINING 177.11 ACRES, MORE OR LESS.

H. G. MORSE ISSUING OFFICER

# EXHIBIT "L"

# WATER AND WASTEWATER CERTIFICATES

. ....

### FLORIDA PUBLIC SERVICE COMMISSION

### authorizes Central Sumter Utility Company, LLC pursuant to Certificate Number 631-W

to provide water service in Sumter County in accordance with the provisions of Chapter 367, Florida Statutes, and the Rules. Regulations, and Orders of this Commission in the territory described by the Orders of this Commission. This authorization shall remain in force and effect until superseded, suspended, cancelled or revoked by Order of this Commission.

Order Number	Date Issued	Docket Number	Filing Type
PSC-05-0844-FOF-WS	08/18/2005	050192-WS	Original Certificate
PSC-12-0551-FOF-WS	10/17/2012	120207-WS	Amendment and Name Correction

### FLORIDA PUBLIC SERVICE COMMISSION

### authorizes Central Sumter Utility Company, LLC pursuant to Certificate Number 540-S

to provide wastewater service in Sumter County in accordance with the provisions of Chapter 367, Florida Statutes, and the Rules, Regulations, and Orders of this Commission in the territory described by the Orders of this Commission. This authorization shall remain in force and effect until superseded, suspended, cancelled or revoked by Order of this Commission.

Order Number	Date Issued	Docket Number	Filing Type
PSC-05-0844-FOF-WS		050192-WS	Original Certificate
PSC-12-0551-FOF-WS		120207-WS	Amendment and Name Correction

# EXHIBIT "M"

# AFFIDAVIT OF CURRENT ANNUAL REPORT AND TARIFFS

### AFFIDAVIT

### STATE OF FLORIDA COUNTY OF SEMINOLE

BEFORE ME, the undersigned authority, authorized to administer oaths and take acknowledgments, personally appeared MARTIN S. FRIEDMAN, ESQUIRE, who, after being duly sworn on oath, did depose and say that he is the attorney for CENTRAL SUMTER UTILITY COMPANY, LLC, that CENTRAL SUMTER UTILITY COMPANY, LLC, has a Tariff on file with the Public Service Commission; and that on February 5, 2013, he verified on the Public Service Commission's website that CENTRAL SUMTER UTILITY COMPANY, LLC, has a current Annual Report on file.

FURTHER AFFIANT SAYETH NAUGHT.

MARTIN S. FRIEDMAN

Sworn to and subscribed before me this day of February, 2013, by MARTIN S. FRIEDMAN, who is personally known to me.



PRINTED NAME:

NOTARY PUBLIC

My Commission Expires:

**EXHIBIT "M"** 

## EXHIBIT "N"

# AFFIDAVIT OF MAILING NOTICES GOVERNMENTAL ENTITIES

### AFFIDAVIT

### STATE OF FLORIDA COUNTY OF SEMINOLE

BEFORE ME, the undersigned authority, authorized to administer oaths and take acknowledgments, personally appeared MICHELE PARKS, who, after being duly sworn on oath, did depose and say that she is the paralegal to MARTIN S. FRIEDMAN, the attorney for Central Sumter Utility Company, LLC, and that on 8<sup>TH</sup> day of February, 2013, she did send by regular U.S. mail, a copy of the notice attached hereto to each of the utilities, governmental bodies, agencies, or municipalities, in accordance with the list provided by the Florida Public Service Commission, which is also attached hereto.

FURTHER AFFIANT SAYETH NAUGHT.

MICHELE PARK

SWORN AND SUBSCRIBED to before me this 8<sup>TH</sup> day of February, 2013, by MICHELE PARKS, who is personally known to me.



Notary Public - State of Florida

Print Name:

My Commission Expires: \_\_\_\_\_

**EXHIBIT "N"** 

### NOTICE OF APPLICATION FOR AMENDMENT TO WATER AND WASTEWATER CERTIFICATES

Notice is hereby given on the 8<sup>TH</sup> day of February, 2013, pursuant to Section 367.045, Florida Statutes, and Section 25-30.030, Florida Administrative Code, of the Application of Central Sumter Utility Company, LLC, 1020 Lake Sumter Landing, The Villages, Florida 32162, of its intent to apply to the Florida Public Service Commission to extend its service area to provide water and wastewater service to the property described below in Sumter County, Florida:

### AREA "A"

BEGINNING AT THE NORTHEAST CORNER OF THE NORTHWEST 1/4 OF THE SOUTHEAST 1/4 OF SECTION 3, TOWNSHIP 19 SOUTH, RANGE 23 EAST, SUMTER COUNTY, FLORIDA; RUN WEST 295.00 FEET, SOUTH 295.00 FEET, EAST 295.00 FEET, NORTH 295.00 FEET TO THE BEGINNING; LESS RIGHT-OF-WAY FOR C.R. 466A.

and

#### AREA "B"

THE NORTH 305.68 FEET OF THE EAST 285.00 FEET OF THE WEST 528.07 FEET OF THE NORTH 1/2 OF THE SOUTHWEST 1/4 OF SECTION 4, TOWNSHIP 19 SOUTH, RANGE 23 EAST, SUMTER COUNTY, FLORIDA; LESS RIGHT-OF-WAY FOR C.R. 466A.

#### and

#### AREA "C"

THAT PART OF THE N1/2 OF THE NE1/4 OF THE SE1/4 OF SECTION 8, TOWNSHIP 19 SOUTH, RANGE 23 EAST, SUMTER COUNTY, FLORIDA, LYING WITHIN THE FOLLOWING-DESCRIBED PARCEL:

THAT LAND LYING IN SECTIONS 8 AND 9, TOWNSHIP 19 SOUTH, RANGE 23 EAST, SUMTER COUNTY, FLORIDA, DESCRIBED AS FOLLOWS:

FROM THE SOUTHEAST CORNER OF THE NORTHEAST 1/4 OF THE SOUTHEAST 1/4 OF SAID SECTION 8 RUN N00°29'25"E, ALONG THE EAST LINE THEREOF A DISTANCE OF 317.95 FEET TO THE NORTHERLY RIGHT-OF-WAY OF C-44A ACCORDING TO THE RIGHT-OF-WAY MAP ON FILE IN THE PUBLIC RECORDS OF SUMTER COUNTY, FLORIDA AND THE POINT OF BEGINNING; THENCE DEPARTING SAID FAST LINE AND ALONG SAID NORTHERLY RIGHT-OF-WAY THE FOLLOWING COURSES: N57°12'30"W, 18.62 FEET; THENCE N65°08'45"W, 55.69 FEET; THENCE N64°55'26"W, 27.20 FEET; THENCE N65°09'05"W, 652.79 FEET; THENCE S71°31'02"W, 3.69 FEET; THENCE N65°35'30"W, 10.02 FEET TO THE SOUTHEASTERLY RIGHT-OF-WAY OF COUNTY ROAD 139 AS RECORDED IN OFFICIAL RECORDS BOOK 2088, PAGE 193, PUBLIC RECORDS OF SUMTER COUNTY, FLORIDA; THENCE DEPARTING SAID NORTHERLY RIGHT-OF-WAY AND ALONG SAID SOUTHEASTERLY RIGHT-OF-WAY THE FOLLOWING COURSES: N19°25'59"W, 39.56 FEET; THENCE N25°04'43"E, 239.29 FEET TO THE NORTH BOUNDARY OF THE LANDS DESCRIBED IN OFFICIAL RECORDS BOOK 2131, PAGE 399, PUBLIC RECORDS OF SUMTER COUNTY, FLORIDA.; THENCE DEPARTING SAID SOUTHEASTERLY RIGHT-OF-WAY AND ALONG SAID NORTH BOUNDARY AND THE SOUTHEASTERLY EXTENSION THEREOF, S65°09'05"E, 715.62 FEET; THENCE DEPARTING THE SOUTHEASTERLY EXTENSION OF SAID NORTH BOUNDARY, S00°57'59"W, 295.85 FEET

TO SAID NORTHERLY RIGHT-OF-WAY OF C-44A; THENCE ALONG SAID NORTHERLY RIGHT-OF-WAY THE FOLLOWING COURSES: N65°02'56"W, 21.89 FEET; THENCE N57°12'30"W, 20.22 FEET TO THE POINT OF BEGINNING.

and

#### AREA "D"

A PARCEL OF LAND BEING PORTIONS OF SECTIONS 8 AND 17, TOWNSHIP 19 SOUTH, RANGE 23 EAST, SUMTER COUNTY, FLORIDA, LYING SOUTHERLY OF THE SOUTHERLY RIGHT OF WAY LINE OF COUNTY ROAD 44-A AND LYING NORTHEASTERLY OF THE NORTHEASTERLY RIGHT OF WAY LINE OF STATE ROAD NUMBER 44, BEING MORE PARTICULARLY DESCRIBED AS FOLLOWS:

BEGIN AT THE SOUTHEAST CORNER OF "KERL & MILLER SUBDIVISION 1ST ADDITION", ACCORDING TO THE PLAT THEREOF AS RECORDED IN PLAT BOOK 2, PAGE 55, SUMTER COUNTY RECORDS, FLORIDA; THENCE N65°13'12"W, ALONG THE SOUTH BOUNDARY LINE THEREOF AND ALONG THE NORTHWESTERLY EXTENSION THEREOF FOR A DISTANCE OF 874.89 FEET: THENCE S22°30'28"W 716.00 FEET TO THE SOUTH LINE OF THE NORTHWEST 1/4 OF THE SOUTHWEST 1/4 OF AFORESAID SECTION 8; THENCE N89°28'01"W ALONG SAID SOUTH LINE FOR A DISTANCE OF 611.48 FEET; THENCE DEPARTING SAID SOUTH LINE, S00°25'18"E, 471.13 FEET TO THE NORTHEASTERLY RIGHT-OF-WAY LINE OF STATE ROAD NUMBER 44: THENCE THE FOLLOWING COURSES ALONG SAID NORTHEASTERLY RIGHT OF WAY LINE: S70°31'17"E, 296.92 FEET; THENCE S71°43'13"E, 300.33 FEET; THENCE S70°31'17"E, 350.12 FEET; THENCE S69°02'54"E, 2190.00 FEET; THENCE N20°57'06"E, 293.00 FEET; THENCE \$69°02'54"E, 312.68 FEET; THENCE \$00°40'13"W, 307.04 FEET; THENCE S69°02'55"E, TO THE WEST LINE OF THE NORTHEAST 1/4 OF THE NORTHEAST 1/4 OF SECTION 17; THENCE DEPARTING SAID RIGHT-OF-WAY LINE OF STATE ROAD 44 RUN NORTHERLY ALONG SAID WEST LINE TO THE SOUTHWEST CORNER OF THE SOUTH 1/2 OF THE SOUTHEAST 1/4 OF THE SOUTHEAST 1/4 OF SECTION 8; THENCE RUN NORTHERLY TO THE NORTHWEST CORNER OF SAID SOUTH 1/2 OF SOUTHEAST 1/4 OF SOUTHEAST 1/4; THENCE RUN EASTERLY TO THE NORTHEAST CORNER OF SAID SOUTH 1/2 OF SOUTHEAST 1/4 OF SOUTHEAST 1/4; THENCE ALONG THE EAST LINE OF SECTION 8, RUN NORTHERLY TO THE SOUTHERLY RIGHT-OF-WAY LINE OF COUNTY ROAD 44-A; THENCE NORTHWESTERLY ALONG SAID RIGHT-OF-WAY LINE TO A POINT ON THE NORTHERLY EXTENSION OF THE EASTERLY LINE OF AFORESAID KERL & MILLER SUBDIVISION; THENCE DEPARTING SAID RIGHT-OF-WAY LINE RUN SOUTHWESTERLY ALONG SAID EXTENSION LINE AND EASTERLY SUBDIVISION LINE TO THE POINT OF BEGINNING.

Any objections to the Application must be made in writing <u>and filed</u> with the Director, Division of Commission Clerk and Administrative Services, Florida Public Service Commission, 2540 Shumard Oak Boulevard, Tallahassee, Florida 32399-0850, with a copy to Martin S. Friedman, Esquire, Sundstrom, Friedman & Fumero, LLP, 766 N. Sun Drive, Suite 4030, Lake Mary, Florida 32746, within 30 days from the date of this Notice. The objection must state the grounds for the objection with particularity.

CENTRAL SUMTER UTILITY COMPANY, LLC

### LIST OF WATER AND WASTEWATER UTILITIES IN SUMTER COUNTY (VALID FOR 60 DAYS) 02/06/2013 - 04/06/2013

#### UTILITY NAME

#### SUMTER COUNTY

MANAGER

AQUA UTILITIES FLORIDA, INC. (WS768) P. O. BOX 2480 LADY LAKE, FL 32158-2480

CEDAR ACRES INC (WU917) % JEROME A. SIMONS, P.A. 4700 SHERIDAN STREET, SUITE N HOLLYWOOD, FL 33021-3416

CENTRAL SUMTER UTILITY COMPANY, LLC (WS897) 1020 LAKE SUMTER LANDING THE VILLAGES, FL 32159-2699

.

CONTINENTAL UTILITY, INC. (WS606) 50 CONTINENTAL BLVD. WILDWOOD, FL 34785-8147

194 - L

ORANGE BLOSSOM UTILITIES, INC. (WS912) P. O. BOX 217 LADY LAKE, FL 32158-0217 TERRY RAKOCY (352) 674-2828

DAVID J. SIMONS (954) 963-2225

JOHN WISE (352) 753-6270

THOMAS EATON (352) 748-0100

F. MARSHALL DETERDING (850) 877-6555

- 1 -

\_\_\_\_

-----

### LIST OF WATER AND WASTEWATER UTILITIES IN SUMTER COUNTY (VALID FOR 60 DAYS) 02/06/2013 - 04/06/2013

#### UTILITY NAME

#### GOVERNMENTAL AGENCIES

MANAGER

CLERK, BOARD OF COUNTY COMMISSIONERS, SUMTER COUNTY THE VILLAGES SUMTER CO. SERVICE CENTER 7375 POWELL ROAD WILDWOOD, FL 34785-4203

DEP SOUTHWEST DISTRICT 13051 N. TELECOM PARKWAY TEMPLE TERRACE, FL 33637-0926

MAYOR, CITY OF BUSHNELL P. O. BOX 115 BUSHNELL, FL 33513-0115

MAYOR, CITY OF CENTER HILL P. O. BOX 649 CENTER HILL, FL 33514-0649

MAYOR, CITY OF COLEMAN WEST CENTRAL AVENUE P. O. BOX 456 COLEMAN, FL 33521-0456

MAYOR, CITY OF WEBSTER P. O. BOX 28 WEBSTER, FL 33597-0028

MAYOR, CITY OF WILDWOOD 100 NORTH MAIN STREET WILDWOOD, FL 34785-4047

1

S.W. FLORIDA WATER MANAGEMENT DISTRICT 2379 BROAD STREET BROOKSVILLE, FL 34609-6899

WITHLACOOCHEE REG. PLANNING COUNCIL 1241 S.W. 10TH STREET OCALA, FL 34474-2798

### LIST OF WATER AND WASTEWATER UTILITIES IN SUMTER COUNTY (VALID FOR 60 DAYS) 02/06/2013 - 04/06/2013

#### UTILITY NAME

### STATE OFFICIALS

MANAGER

OFFICE OF PUBLIC COUNSEL 111 WEST MADISON STREET SUITE 812 TALLAHASSEE, FL 32399-1400

n de la constante de la consta

OFFICE OF COMMISSION CLERK FLORIDA PUBLIC SERVICE COMMISSION 2540 SHUMARD OAK BOULEVARD TALLAHASSEE, FL 32399-0850

# EXHIBIT "O"

# AFFIDAVIT OF MAILING NOTICE TO PROPERTY OWNERS

(To be late filed)