Matilda Sanders

From:

Bronwyn Ferrell

bferrell@sfflaw.com>

Sent:

Friday, May 24, 2013 9:47 AM

To:

Filings@psc.state.fl.us

Cc:

John Wharton; Pat Brady

Subject:

Docket No. 090459-WS

Attachments:

Fourth Amendment to Water Lease.pdf; Third Amendment to Wastewater Le.pdf

a. The full name, address, telephone number, and e-mail address of the person responsible for the electronic filing

John L. Wharton Sundstrom, Friedman & Fumero, LLP 2548 Blairstone Pines Drive Tallahassee, FL 32301 (850) 877-6555 jwharton@sfflaw.com

b. The docket number and title if filed in an existing docket:

Docket: 090459-WS

Application of Bluefield Utilities, LLC

c. The name of the party on whose behalf the document is filed:

Bluefield Utilities

d. The total number of pages in each attached document:

Third Amendment to Wastewater Lease – 6 pages

Fourth Amendment to Water Lease – 7 pages

e. A brief but complete description of each attached document.

Amendment to Leases

BRONWYN R. FERRELL

Legal Assistant

DOCUMENT NUMBER-CATE

02897 MAY 24 =



SUNDSTROM, FRIEDMAN & FUMERO, LLP
Attorneys at Law
2548 Blairstone Pines Drive
Tallahassee, Florida 32301
T: 850.877.6555
F: 850.656.4029
brevell@sfflaw.com
www.sfflaw.com

Tallahassee • Lake Mary • Boca Raton

Notice: This email message, and any attachments hereto, contains confidential information that is legally privileged. If you are not the intended recipient, you must not review, transmit, convert to hard copy, copy, use or disseminate this email or any attachments to it. If you have received this email in error, please notify us immediately by return mail or by telephone at (888) 877-6555 and delete the original and all copies of this transmission, including any attachments. Thank you.

THIRD AMENDMENT TO WASTEWATER LEASE AGREEMENT

THIS THIRD AMENDMENT TO WASTEWATER LEASE AGREEMENT (this "Amendment") is hereby entered into by and between EVANS PROPERTIES, INC., a Florida corporation ("Lessor"), and BLUEFIELD UTILITIES, LLC, a Florida limited liability company ("Lessee") on May 23, 2013.

WITNESSETH:

WHEREAS, Lessor and Lessee entered into that certain Wastewater Lease Agreement (the "Wastewater Lease Agreement") dated September 2, 2009.

WHEREAS, Lessor and Lessee executed that certain First Amendment to Wastewater Lease Agreement dated February 15, 2012 (the "First Amendment"), and that certain Second Amendment to Wastewater Lease Agreement dated January 22, 2013 (the "Second Amendment"). (The Wastewater Lease Agreement, as amended by the First Amendment and the Second Amendment, shall hereinafter be collectively referred to as the "Lease").

WHEREAS, Lessor and Lessee have deemed it in their best interest to amend the terms of the Lease as provided hereinbelow.

NOW THEREFORE, in consideration of Ten Dollars (\$10.00) in hand paid, the mutual promises and covenants contained herein, and other good and valuable consideration, the receipt and sufficiency of which are hereby acknowledged, the parties hereby agree as follows:

- 1. Exhibit "A" to the Lease is hereby replaced by the sketches and legal descriptions attached hereto as Exhibit "A". Lessor and Lessee hereby agree that the term "Leased Premises" as used in the Lease shall hereafter refer to the real property described in Exhibit "A", attached hereto.
- 2. Except as otherwise provided herein, all provisions of the Lease shall remain in full force and effect as amended hereby.
- 3. This Amendment may be executed in any number of identical counterparts each of which shall be deemed to be an original for all purposes but all of which shall constitute one and the same instrument, and a copy of such signature received through telefax transmission shall bind the party whose signature is so received as if such signature were an original. In making proof of this Amendment, it shall not be necessary to produce or account for more of such counterparts than are required to show that each party hereto executed at least one such counterpart.



IN WITNESS WHEREOF, the parties hereto have executed this Third Amendment to Wastewater Lease Agreement on the date shown above.

LESSOR:

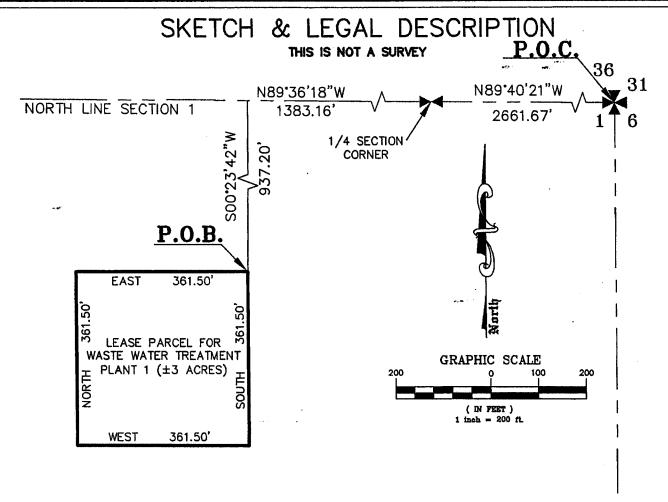
EVANS PROPERTIES, INC., a

Florida corporation

[CORPORATE SEAL]

LESSEE:

BLUEFIELD UTILITIES, LLC, a Florida limited liability company



A PARCEL OF LAND LYING IN SECTION 1, TOWNSHIP 36 SOUTH, RANGE 38 EAST, BEING MORE PARTICULARLY DESCRIBED AS FOLLOWS

COMMENCING AT THE NORTHEAST CORNER OF SAID SECTION 1, THENCE N89'40'39"W, ALONG THE NORTH LINE OF THE NORTHEAST 1/4 OF SAID SECTION 1, A DISTANCE OF 2661.67 FEET TO THE NORTH 1/4 SECTION CORNER; THENCE N89'36'18"W, CONTINUING ALONG THE NORTH LINE OF THE NORTHWEST 1/4 OF SAID SECTION 1, A DISTANCE OF 1383.16 FEET; THENCE SOO'23'42"W A DISTANCE OF 937.20 FEET TO THE POINT OF BEGINNING OF THE FOLLOWING DESCRIBED PARCEL;

THENCE SOUTH A DISTANCE OF 361.50 FEET, THENCE WEST A DISTANCE OF 361.50 FEET, THENCE NORTH A DISTANCE OF 361.50 FEET, THENCE EAST A DISTANCE OF 361.50 FEET TO THE POINT OF BEGINNING.

CONTAINING 3.000 ACRES, MORE OR LESS.

NOTE: THIS IS NOT A SKETCH OF SURVEY, BUT ONLY A GRAPHIC DEPICTION OF THE DESCRIPTION SHOWN HEREON. THERE HAS BEEN NO FIELD WORK, VIEWING OF THE SUBJECT PROPERTY OR MONUMENTS SET IN CONNECTION WITH THE PREPARATION OF THE INFORMATION SHOWN HEREON.

NOTE: LANDS SHOWN HEREON WERE NOT ABSTRACTED FOR RIGHT-OF-WAY AND/OR EASEMENTS OF RECORD.

P.O.B. = POINT OF BEGINNING P.O.C. = POINT OF COMMENCEMENT

BEARINGS SHOWN HEREON ARE ASSUMED AND RELATIVE TO THE NORTH LINE OF THE NORTHWEST 1/4 OF SECTION 1 HAVING A BEARING OF N89'40'21"W.

Michael I. Kolodziejczyk

Professional Surveyor & Mapper Florida Certificate No. 3864

Page 1 of 4

SKETCH & DESCRIPTION

OF LEASE PARCEL FOR

WASTE WATER TREATMENT PLANT 1 SITE SAINT LUCIE COUNTY - I.D. 1

09-077.001 File: calc.dwg

Date: 5-18-2013

Tech: GLM



CULPEPPER & TERPENING, INC

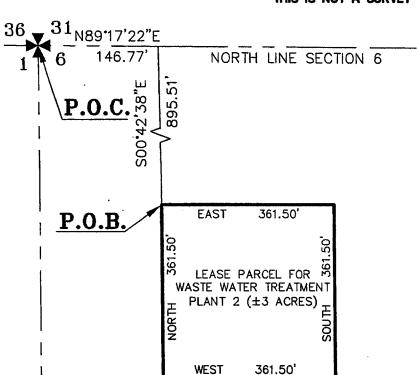
Sheet 1 of 1

CONSULTING ENGINEERS | LAND SURVEYORS 2980 SOUTH 25th STREET FORT PIERCE, FLORIDA 34981

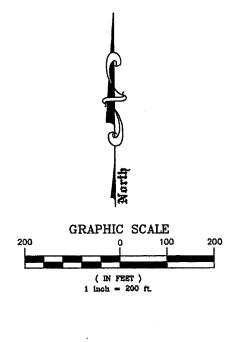
PHONE 772-464-3537 FAX 772-464-9497 STATE OF FLORIDA CERTIFICATION No. LB 4286



THIS IS NOT A SURVEY



60



A PARCEL OF LAND LYING IN SECTION 6, TOWNSHIP 36 SOUTH, RANGE 39 EAST, BEING MORE PARTICULARLY DESCRIBED AS FOLLOWS

COMMENCING AT THE NORTHWEST CORNER OF SAID SECTION 6, THENCE N89"17'22"E, ALONG THE NORTH LINE OF SAID SECTION 6, A DISTANCE OF 146.77 FEET; THENCE S00"42'38"E A DISTANCE OF 895.51 FEET TO THE POINT OF BEGINNING OF THE FOLLOWING DESCRIBED PARCEL;

THENCE EAST A DISTANCE OF 361.50 FEET; THENCE SOUTH A DISTANCE OF 361.50 FEET, THENCE WEST A DISTANCE OF 361.50 FEET, THENCE NORTH A DISTANCE OF 361.50 FEET TO THE POINT OF BEGINNING.

CONTAINING 3.000 ACRES, MORE OR LESS.

NOTE: THIS IS NOT A SKETCH OF SURVEY, BUT ONLY A GRAPHIC DEPICTION OF THE DESCRIPTION SHOWN HEREON. THERE HAS BEEN NO FIELD WORK, VIEWING OF THE SUBJECT PROPERTY OR MONUMENTS SET IN CONNECTION WITH THE PREPARATION OF THE INFORMATION SHOWN HEREON.

NOTE: LANDS SHOWN HEREON WERE NOT ABSTRACTED FOR RIGHT-OF-WAY AND/OR EASEMENTS OF RECORD.

P.O.B. = POINT OF BEGINNING
P.O.C. = POINT OF COMMENCEMENT

BEARINGS SHOWN HEREON ARE ASSUMED AND RELATIVE TO THE NORTH LINE OF SECTION 6 HAVING A BEARING OF N89"17"22"E.

Michael T. Kolodziejczyk

521-13

Date

Professional Surveyor & Mapper Florida Certificate No. 3864

Page 2 of 4

Sheet 1 of 1

SKETCH & DESCRIPTION

OF LEASE PARCEL FOR

WASTE WATER TREATMENT PLANT 2 SITE

SAINT LUCIE COUNTY - I.D. 1

File: 09-077.001 calc.dwg

Date: 5-18-2013

Tech: GLM



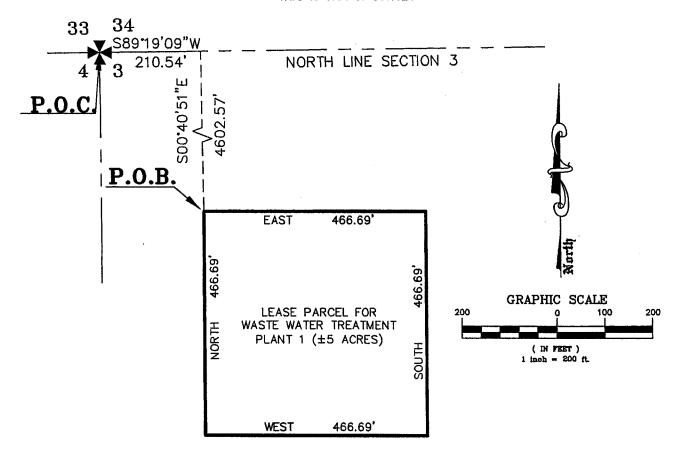
CULPEPPER & TERPENING, INC

consulting engineers | Land Surveyors 2980 SOUTH 25th STREET' FORT PIERCE, FLORIDA 34981 PHONE 772-464-3537 FAX 772-464-9497 www.ct-eng.com

STATE OF FLORIDA CERTIFICATION No. LB 4286

SKETCH & LEGAL DESCRIPTION

THIS IS NOT A SURVEY



A PARCEL OF LAND LYING IN SECTION 3, TOWNSHIP 37 SOUTH, RANGE 37 EAST, BEING MORE PARTICULARLY DESCRIBED AS FOLLOWS

COMMENCING AT THE NORTHWEST CORNER OF SAID SECTION 3, THENCE S89'19'09"W, ALONG THE NORTH LINE OF SAID SECTION 3, A DISTANCE OF 210.54 FEET; THENCE S00'40'51"E A DISTANCE OF 4602.57 FEET TO THE POINT OF BEGINNING OF THE FOLLOWING DESCRIBED PARCEL;

THENCE EAST A DISTANCE OF 466.69 FEET, THENCE SOUTH A DISTANCE OF 466.69 FEET, THENCE WEST A DISTANCE OF 466.69 FEET, THENCE NORTH A DISTANCE OF 466.69 FEET TO THE POINT OF BEGINNING.

CONTAINING 5.000 ACRES, MORE OR LESS.

NOTE: THIS IS NOT A SKETCH OF SURVEY, BUT ONLY A GRAPHIC DEPICTION OF THE DESCRIPTION SHOWN HEREON. THERE HAS BEEN NO FIELD WORK, VIEWING OF THE SUBJECT PROPERTY OR MONUMENTS SET IN CONNECTION WITH THE PREPARATION OF THE INFORMATION SHOWN HEREON.

NOTE: LANDS SHOWN HEREON WERE NOT ABSTRACTED FOR RIGHT-OF-WAY AND/OR EASEMENTS OF RECORD.

P.O.B. = POINT OF BEGINNING
P.O.C. = POINT OF COMMENCEMENT

BEARINGS SHOWN HEREON ARE ASSUMED AND RELATIVE TO THE NORTH LINE OF SECTION 3 HAVING A BEARING OF S89"9'09"W.

Michael T. Kolodziejczyk

Professional Surveyor & Mapper Florida Certificate No. 3864 5-21-13

Page 3 of 4

SKETCH & DESCRIPTION

OF LEASE PARCEL FOR

WASTE WATER TREATMENT PLANT SITE 1 File: 09-077.001

calc.dwg Date: 5-18-2013

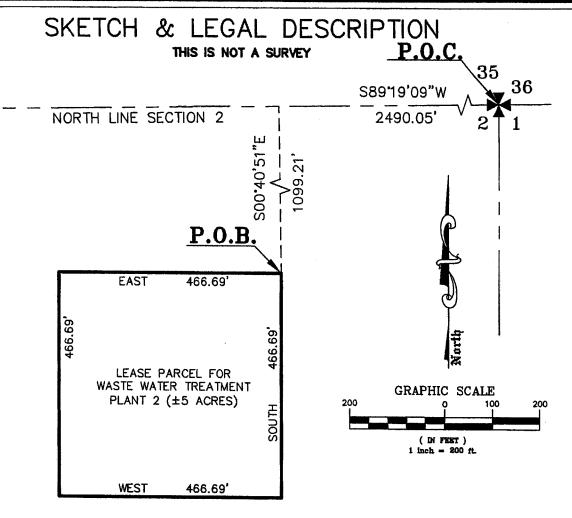
Tech: GLM



CULPEPPER & TERPENING, INC

Sheet 1 of 1

2980 SOUTH 25th STREET
FORT PIERCE, FLORIDA 34981
PHONE 772-464-3537 FAX 772-464-9497
www.ct-eng.com



A PARCEL OF LAND LYING IN SECTION 2, TOWNSHIP 37 SOUTH, RANGE 37 EAST, BEING MORE PARTICULARLY DESCRIBED AS FOLLOWS

COMMENCING AT THE NORTHEAST CORNER OF SAID SECTION 2, THENCE \$89"19'09"W, ALONG THE NORTH LINE OF SAID SECTION 2, A DISTANCE OF 2490.05 FEET; THENCE \$00'40'51"E A DISTANCE OF 1099.21 FEET TO THE POINT OF BEGINNING OF THE FOLLOWING DESCRIBED PARCEL;

THENCE SOUTH A DISTANCE OF 466.69 FEET, THENCE WEST A DISTANCE OF 466.69 FEET, THENCE NORTH A DISTANCE OF 466.69 FEET, THENCE EAST A DISTANCE OF 466.69 FEET TO THE POINT OF BEGINNING.

CONTAINING 5.000 ACRES, MORE OR LESS.

NOTE: THIS IS NOT A SKETCH OF SURVEY, BUT ONLY A GRAPHIC DEPICTION OF THE DESCRIPTION SHOWN HEREON. THERE HAS BEEN NO FIELD WORK, VIEWING OF THE SUBJECT PROPERTY OR MONUMENTS SET IN CONNECTION WITH THE PREPARATION OF THE INFORMATION SHOWN HEREON.

NOTE: LANDS SHOWN HEREON WERE NOT ABSTRACTED FOR RIGHT-OF-WAY AND/OR EASEMENTS OF RECORD.

P.O.B. = POINT OF BEGINNING
P.O.C. = POINT OF COMMENCEMENT

BEARINGS SHOWN HEREON ARE ASSUMED AND RELATIVE TO THE NORTH LINE OF SECTION 2 HAVING A BEARING OF S89"19'09"W.

Michael T. Kolodziejczyk Professional Surveyor & Mapper

Florida Certificate No. 3864

Page 4 of 4

5-21-13 Date

09-077.001 CULPEPPER & TERPENING, INC

SKETCH & DESCRIPTION
OF LEASE PARCEL FOR

WASTE WATER TREATMENT
PLANT SITE 2
SAINT LUCIE COUNTY - 1.D. 2

File: 09-077.001 calc.dwg Date: 5-18-2013

Tech: GLM



2980 SOUTH 25th STREET FORT PIERCE, FLORIDA 34981 PHONE 772-464-3537 FAX 772-464-9497 www.ct-eng.com

Sheet 1 of 1

STATE OF FLORIDA CERTIFICATION No. LB 4286