September 21, 2017

Ms. Melinda Watts
Office of Commission Clerk
Florida Public Service Commission
2540 Shumard Oak Blvd
Tallahassee, Florida 32399-0850
Mwatts@PSC.STATE.FL.US



Re: Docket No. 20170178-WS – Application for original certificates of authorization for existing utility currently charging for water and wastewater service in Polk County, by The Harbor.

Dear Ms. Watts:

Per your letter dated September 20, 2017, listing the deficiencies on the above referenced application, I am submitting the required information in # 8 Territory map. I believe these maps meet the requirement of Rule 25-30.034(1)(k)3., of Florida Administrative Code. I have also provided the legal description pursuant to Rule 25-30.034(1)(k)1., F.A.C.

The Harbor Waterfront Resort Territory Information and Map

The land referred to herein below is situated in the County of Polk, State of Florida, and is described as follows:

TRACT I: Commence at the Northwest corner of Section 28, Township 29 South, Range 29 East, Polk County, Florida, run East along the North boundary of said Section 28 a distance of 2543.93 feet for point of beginning, said point being the Southeast corner of Lot 1 Block G of Tiotie Beach Estates, Unit Number Two as recorded in Plat Book 41, Page 17, Public Records of Polk County, Florida, thence following the Southeasterly boundary of Block G, run North 0°08'15" East 24.46 feet, North 55°11'25" East 245.00 feet and South 89°51'45" East 42.00 feet to the Southeast corner of Lot 6 in said Block G, thence North 0°08'15" East along the East line of said Lot 6 a distance of 131.99 feet to the Northeast corner of said Lot 6, said point being on the South line of Kissimmee Boulevard as shown on the plat of said Tiotie Beach Estates, Unit Number Two, thence South 89°51'45" East along said South line 40 feet, thence South 0°08'15" West 372.00 feet, thence South 89°51'45" East 100.00 feet, thence South 0°08'15" West 90.00 feet, thence South 89°51'45" East 50.00 feet, thence North 0°08'15" East 90.00 feet, thence South 89°51'45" East 475.00 feet, thence South 00°08'15" West 160.81 feet, thence South 80°49'24" West 45.00 feet, thence South 61°22'49" West 28.56 feet, South 0°08'15" West 142.44 feet, thence South 89°51'45" East 215.55 feet to a point on a curve concave Southwesterly having a radius of 35.00 feet, thence Easterly and Southerly along said curve through a central angle 235°27'57" an arc distance of 143.85 feet, said arc having a chord bearing South 40°57'02" East, thence South 8°08'15" West 50.09 feet, thence North 89°51'45" West 25.24 feet, thence North 8°08'15" East 53.46 feet to a point on a curve concave Northeasterly having a radius of 35.00 feet, thence Northwesterly along said curve through a central angle of 40°29'10" an arc distance of 24.73 feet, said arc having a chord bearing North 40°57'02" West, thence North 89°51'45" West 349.16 feet, thence South 0°08'15" West 125.00 feet, thence North 89°51'45" West 908.46 feet to a point on the East line of Lot 2 in Block C of Tiotie Beach Estates, Unit Number Three as recorded in Plat Book 41, Page 20, Public Records of Polk County, Florida, said point being 101.00 feet North of the Southeast corner of Lot 2 in said Block C, thence following the Easterly boundary of said Block C, run North 124.00 feet, North 04°52'17" West 118.25 feet and North 35°00'00" East 375.00 feet to the point of beginning.

TRACT II: The South 22.00 feet of the North 75.84 feet of Section 28, Township 29 South, Range 29 East, Polk County, Florida, lying West of the waters of Lake Rosalie, LESS the West 2826.76 feet thereof. (MARK LANE)

TRACT III: The North 20.0 feet of the South 216.16 feet of Section 21, Township 29 South, Range 29 East, Polk County, Florida, lying West of the waters of Lake Rosalie, LESS the West 2826.74 feet thereof. (OPAL DRIVE)

Permitted Exceptions

- Grant of Easement recorded in Book 1218, Page 120, of the Public Records of Polk County, Florida.
- Grant of Easement recorded in Book 1223, Page 595, of the Public Records of Polk County, Florida.
- Grant of Easement recorded in Book 1223, Page 597, of the Public Records of Polk County, Florida.
- 4. Grant of Easement recorded in Book 1225, Page 522, of the Public Records of Polk County, Florida.
- Grant of Easement recorded in Book 1228, Page 826, of the Public Records of Polk County, Florida.
- 6. Grant of Easement recorded in Book 1234, Page 194, of the Public Records of Polk County, Florida.
- 7. Grant of Easement recorded in Book 1307, Page 963, of the Public Records of Polk County, Florida.
- 8. Grant of Easement recorded in Book 1627, Page 215, of the Public Records of Polk County, Florida.
- Easements made subject to and reserved in Warranty Deed recorded in Book 1862, Page 1403, of the Public Records of Polk County, Florida.
- Declaration of Covenants, Conditions, Restrictions and Easements, which contains provisions for a private charge or assessments, recorded in Book 1570, Page 615 and amended in Book 8244, Page 502, of the Public Records of Polk County, Florida.
- Distribution Easement granted to Florida Power Corporation as set forth in instrument recorded in Book 2330, Page 1413, of the Public Records of Polk County, Florida.

- 12. Road Easement for Ingress and Egress recorded in Book 2735, Page 1669, of the Public Records of Polk County, Florida.
- Easement granted to South Florida Water Management District in Book 8410, Page 1125, of the Public Records of Polk County, Florida.

It is located on a 13.34-acre site at 11001 and 10511 Monroe Court in Lake Wales, Polk County, Florida. The assessor's parcel numbers are: 29-29-21-000000-024080, 29-29-21-000000-024250, 29-29-21-000000-024520, 29-29-28-000000-013350, 29-29-28-000000-013390 and 29-29-28-000000-013420.

The legal description of the subject property is as follows:

Parcel 212929-000000-024080

BEG 2543.93 FT E OF SW COR SEC RUN N 24.46 FT N 55 DEG 11 MIN 25 SEC E 245 FT E 42 FT N 131.99

FT E 40 FT S TO SEC LINE W TO POB LESS BEG SW COR OF SEC RUN E 2543,93 FT RUN N 24.46 FT N

55 DEG 03 MIN 20 SEC E 44.34 FT TO POB RUN S 34 DEG 56 MIN 40 SEC E 60 FT N 55 DEG 03 MIN 20

SEC E 100 FT N 34 DEG 56 MIN 40 SEC W 60 FT S 55 DEG 03 MIN 20 SEC W TO POB

Parcel 212929-000000-024250

N 20 FT OF S 216.16 FT OF SEC LYING W OF LK ROSALIE LESS W 2826.74 FT BEING TRACT III OF UNREC

SURVEY & LESS THAT PART LYING WITHIN FOLLOWING DESC BEG SW COR OF SEC 21 RUN E 3333.99

FT N 496.16 FT TO POB RUN S 200 FT W 57.25 FT S 80 FT E 434 FT S 20 FT S 15 DEG 31 MIN 45 SEC E

104.31 FT TO N R/W OF CANAL E ALONG R/W TO WATERS OF LAKE ROSALIE NLY ALONG WATERS TO

PT 485 FT E OF POB W 485 FT M/L TO POB

Parcel 282929-000000-024520

BEG SW COR OF SEC RUN E 2543.98 FT RUN N 24.46 FT N 55 DEG 03 MIN 20 SEC E 44.34 FT TO POB

RUN S 34 DEG 56 MIN 40 SEC E 60 FT N 55 DEG 03 MIN 20 SEC E 100 FT N 34 DEG 56 MIN 40 SEC W 60

FT S 55 DEG 03 MIN 20 SEC W TO POB

Parcel 282929-000000-013350

BEG 2543.93 FT E OF NW COR OF SEC RUN S 35 DEG W 375 FT S 04 DEG 52 MIN E 118.25 FT S 124 FT

E 908.46 FT N 125 FT E 349.16 FT SELY ALONG CURVE 24.73 FT S 08 DEG 08 MIN 15 SEC W 53.46 FT E

25.24 FT N 08 DEG 08 MIN 15 SEC E 50.09 FT NLY & WLY ALONG CURVE 143.85 FT W 215.55 FT N 142.44

FT N 61 DEG 22 MIN 49 SEC E 28.56 FT N 80 DEG 49 MIN 24 SEC E 45.06 FT N 160.81 FT W 475 FT S 90

FT W 50 FT N 90 FT W 100 FT N TO SEC LINE W TO POB LESS COM 2543.93 FT E OF NW COR OF SEC RUN S 35 DEG

Parcel 282929-000000-013390

S 22 FT OF N 75.84 FT OF SEC LYING W OF LAKE ROSALIE LESS W 2826.76 FT BEING TRACT II OF UNREC SURVEY

Parcel 282929-000000-013420

COM 2543.93 FT E OF NW COR OF SEC RUN S 35 DEG W 375 FT S 04 DEG 52 MIN E 118.25 FT S 124 FT

E 908.46 FT N 320 FT W 50 FT TO POB W 75 FT N 60 FT E 75 FT S 60 FT TO POB COM 2543.93 FT E OF NW COR OF SEC RUN S 35 DEG W 375 FT S 04 DEG 52 MIN E 118.25 FT S 124 FT

E 908.46 FT N 320 FT W 50 FT TO POB W 75 FT N 60 FT E 75 FT S 60 FT TO POB

Should you have any questions in regards to any of the information provided in this letter, please contact me at (727) 359-6881 or email me at kimw@coastalincomeproperties.com.

Sincerely,

Kimbordy Whits

Kimberly Whitt Executive Assistant

Coastal Income Properties-The Harbor, LLC

PLAT MAP



Parcel ID: 292921000000024080

Owner1:

THE HARBOR

7710 7711100

Location
Address:

10511 MONROE CT

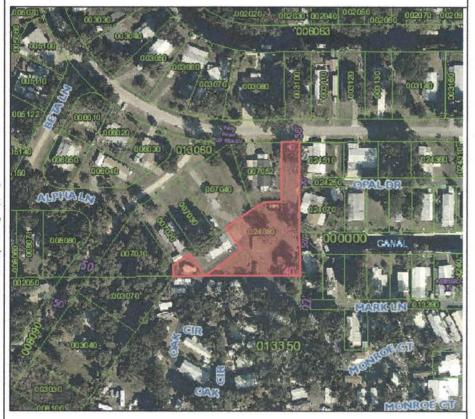
City/St/Zip: LAKE WALES FL 33898-6914

MAP DISCLAIMER:

All maps are worksheets used for illustrative purposes only, they are not surveys. The Polk County Property Appraiser assumes no responsibility for errors in the information and does not guarantee the data is free from error or inaccuracy. The information is provided "as is."

PROPERTY DESC DISCLAIMER:

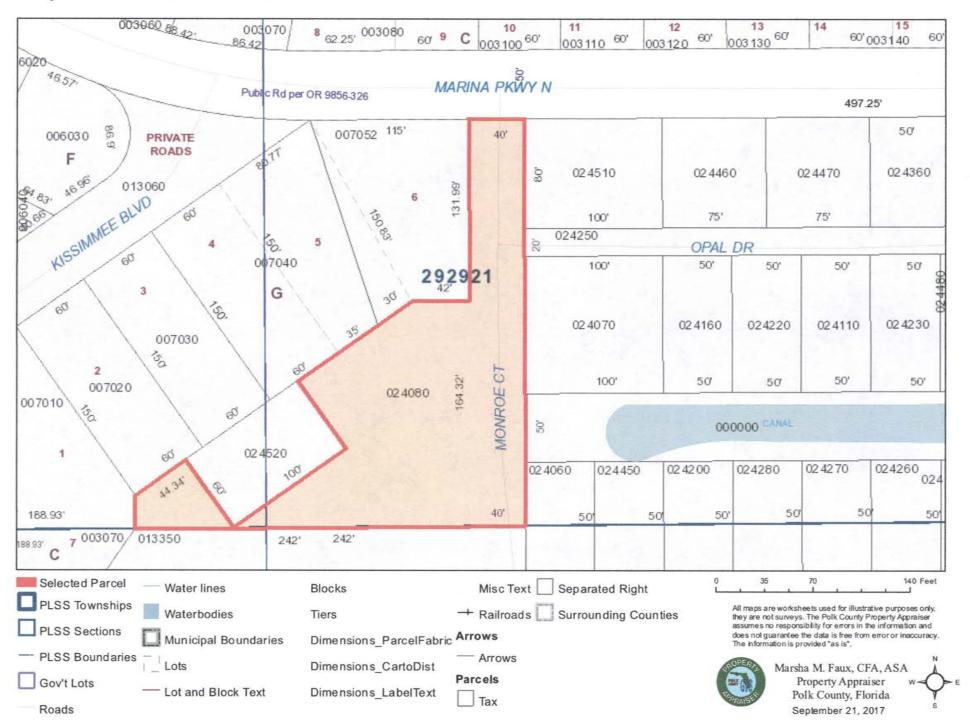
This property description is a condensed version of the original legal description recorded in the public records. It does not include the section, township, range, or the county where the property is located. The property description should not be used when conveying property. The Property Appraiser assumes no responsibility for the consequences of inappropriate uses or interpretations of the property description. No warranties, expressed or implied, are provided for the data herein, its use, or its interpretation.



Property Description:

BEG 2543.93 FT E OF SW COR SEC RUN N 24.46 FT N 55 DEG 11 MIN 25 SEC E 245 FT E 42 FT N 131.99 FT E 40 FT S TO SEC LINE W TO POB LESS BEG SW COR OF SEC RUN E 2543.93 FT RUN N 24.46 FT N 55 DEG 03 MIN 20 SEC E 44.34 FT TO POB RUN S 34 DEG 56 MIN 40 SEC E 60 FT N 55 DEG 03 MIN 20 SEC W TO POB

Map 292921000000024080



Parcel ID: 292

292921000000024520

Owner1:

COASTAL INCOME PROPERTIES

TU

THE HARBOR

Location

11001 MONROE CT

Address:

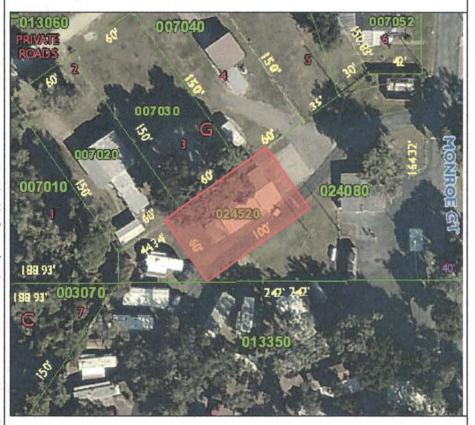
City/St/Zip: LAKE WALES FL 33898

MAP DISCLAIMER:

All maps are worksheets used for illustrative purposes only, they are not surveys. The Polk County Property Appraiser assumes no responsibility for errors in the information and does not guarantee the data is free from error or inaccuracy. The information is provided "as is."

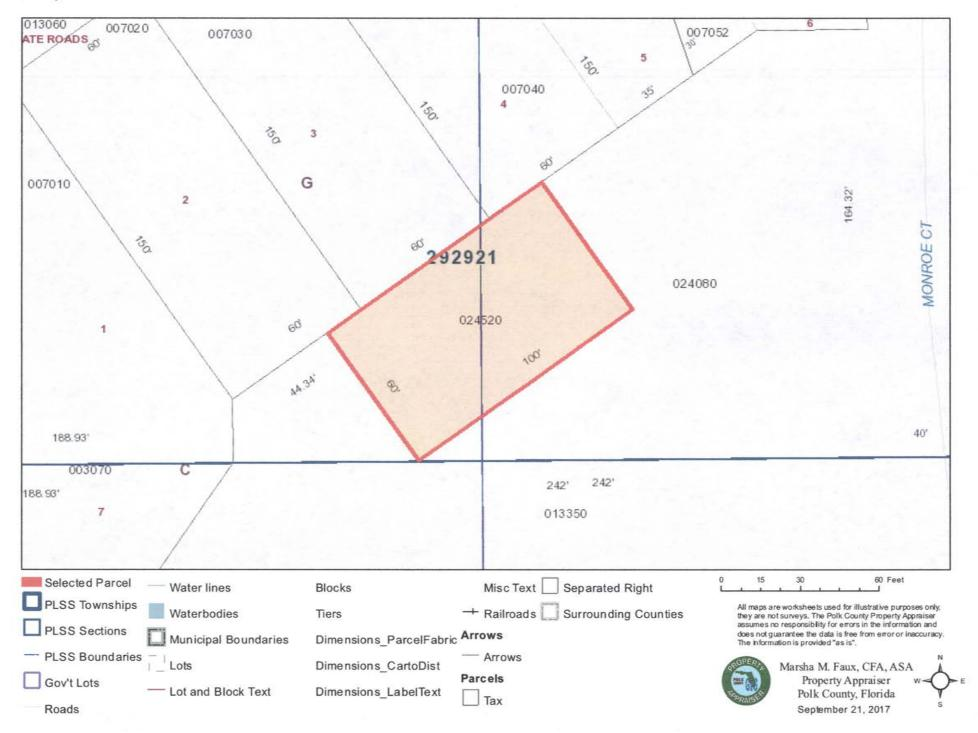
PROPERTY DESC DISCLAIMER:

This property description is a condensed version of the original legal description recorded in the public records. It does not include the section, township, range, or the county where the property is located. The property description should not be used when conveying property. The Property Appraiser assumes no responsibility for the consequences of inappropriate uses or interpretations of the property description. No warranties, expressed or implied, are provided for the data herein, its use, or its interpretation.



Property Description:

BEG SW COR OF SEC RUN E 2543.98 FT RUN N 24.46 FT N 55 DEG 03 MIN 20 SEC E 44.34 FT TO POB RUN S 34 DEG 56 MIN 40 SEC E 60 FT N 55 DEG 03 MIN 20 SEC E 100 FT N 34 DEG 56 MIN 40 SEC W 60 FT S 55 DEG 03 MIN 20 SEC W TO POB



Parcel ID: 292928000000013350

Owner1: COASTAL INCOME PROPERTIES

THE HARBOR

Location

10511 MONROE CT

Address:

City/St/Zip: LAKE WALES FL 33898-6914

MAP DISCLAIMER:

All maps are worksheets used for illustrative purposes only, they are not surveys. The Polk County Property Appraiser assumes no responsibility for errors in the information and does not guarantee the data is free from error or inaccuracy. The information is provided "as is."

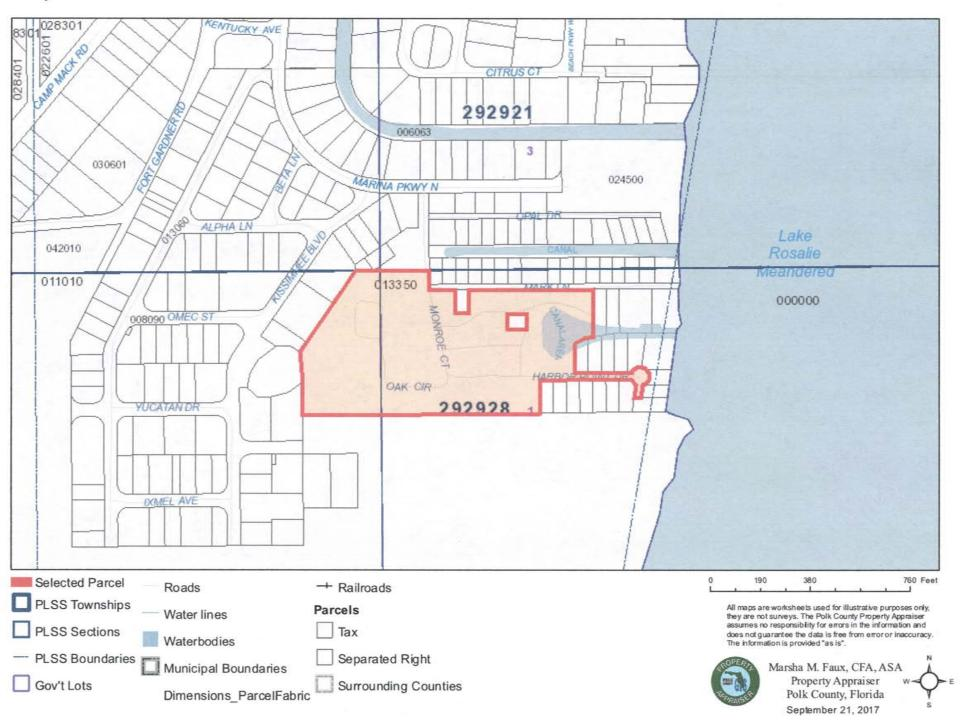
PROPERTY DESC DISCLAIMER:

This property description is a condensed version of the original legal description recorded in the public records. It does not include the section, township, range, or the county where the property is located. The property description should not be used when conveying property. The Property Appraiser assumes no responsibility for consequences of inappropriate uses interpretations of the property description. No warranties, expressed or implied, are provided for the data herein, its use, or its interpretation.



Property Description:

BEG 2543.93 FT E OF NW COR OF SEC RUN S 35 DEG W 375 FT S 04 DEG 52 MIN E 118.25 FT S 124 FT E 908.46 FT N 125 FT E 349.16 FT SELY ALONG CURVE 24.73 FT S 08 DEG 08 MIN 15 SEC W 53.46 FT E 25.24 FT N 08 DEG 08 MIN 15 SEC E 50.09 FT NLY & WLY ALONG CURVE 143.85 FT W 215.55 FT N 142.44 FT N 61 DEG 22 MIN 49 SEC E 28.56 FT N 80 DEG 49 MIN 24 SEC E 45.06 FT N 160.81 FT W 475 FT S 90 FT W 50 FT N 90 FT W 100 FT N TO SEC LINE W TO POB LESS COM 2543.93 FT E OF NW COR OF SEC RUN S 35 DEG W 375 FT S 04 DEG 52 MIN E 118.25 FT S 124 FT E 908.46 FT N 320 FT W 50 FT TO POB W 75 FT N 60 FT E 75 FT S 60 FT TO POB



Parcel ID:

292928000000013390

Owner1:

COASTAL INCOME PROPERTIES

THE HARBOR

Location

0 MARK LN

Address:

City/St/Zip: LAKE WALES FL 33898

MAP DISCLAIMER:

All maps are worksheets used for illustrative purposes only, they are not surveys. The Polk County Property Appraiser assumes no responsibility for errors in the information and does not guarantee the data is free from error or inaccuracy. The information is provided "as is."

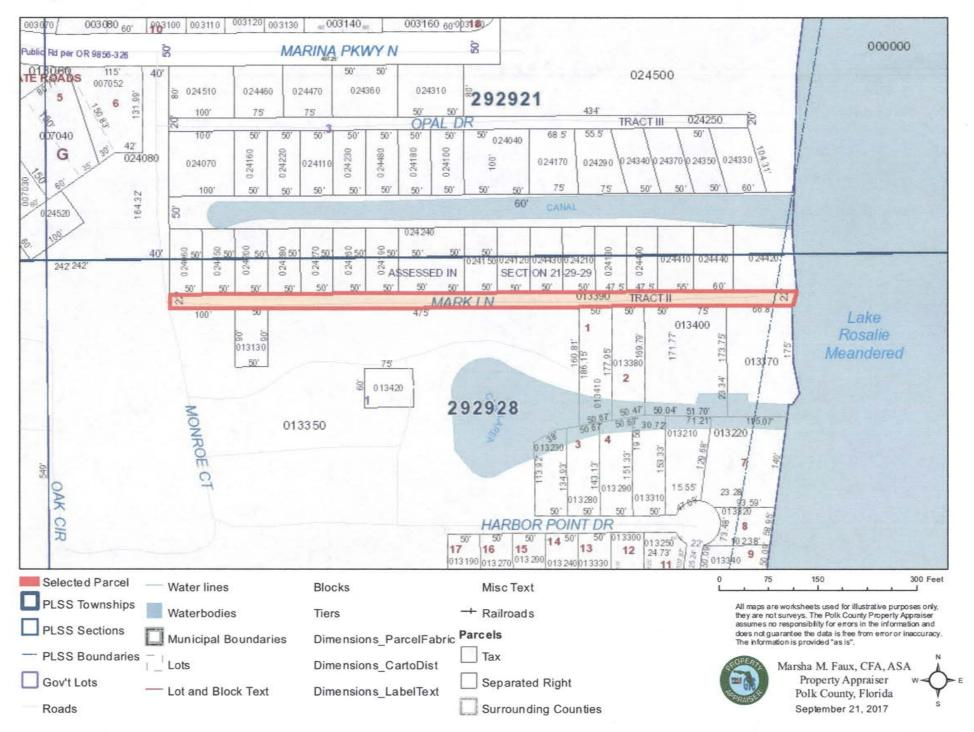
PROPERTY DESC DISCLAIMER:

This property description is a condensed version of the original legal description recorded in the public records. It does not include the section, township, range, or the county where the property is located. The property description should not be used when conveying property. The Property Appraiser assumes no responsibility consequences of inappropriate uses or interpretations of the property description. No warranties, expressed or implied, are provided for the data herein, its use, or its interpretation.



Property Description:

S 22 FT OF N 75.84 FT OF SEC LYING W OF LAKE ROSALIE LESS W 2826.76 FT BEING TRACT II OF UNREC SURVEY



Parcel ID: 292928000000013420

Owner1:

THE HARBOR

Location

10511 MONROE CT

Address:

City/St/Zip: LAKE WALES FL 33898-6914

MAP DISCLAIMER:

All maps are worksheets used for illustrative purposes only, they are not surveys. The Polk County Property Appraiser assumes no responsibility for errors in the information and does not guarantee the data is free from error or inaccuracy. The information is provided "as is."

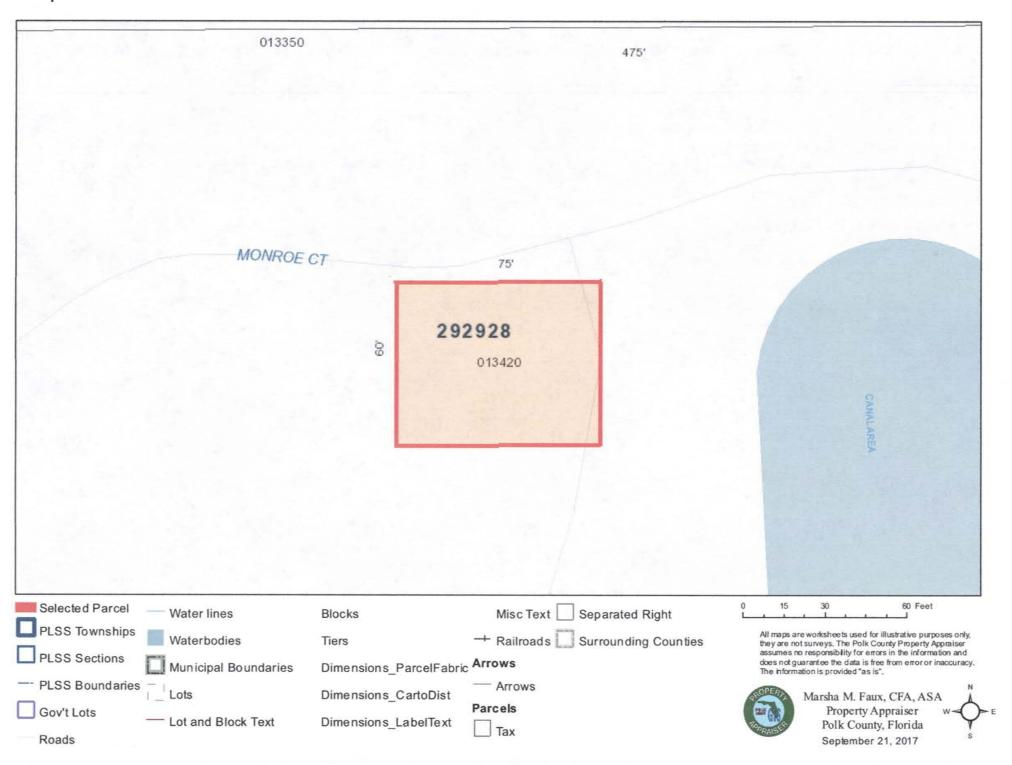
PROPERTY DESC DISCLAIMER:

This property description is a condensed version of the original legal description recorded in the public records. It does not include the section, township, range, or the county where the property is located. The property description should not be used when conveying property. The Property Appraiser assumes no responsibility for the consequences of inappropriate uses or interpretations of the property description. No warranties, expressed or implied, are provided for the data herein, its use, or its interpretation.



Property Description:

COM 2543.93 FT E OF NW COR OF SEC RUN S 35 DEG W 375 FT S 04 DEG 52 MIN E 118.25 FT S 124 FT E 908.46 FT N 320 FT W 50 FT TO POB W 75 FT N 60 FT E 75 FT S 60 FT TO POB



Parcel ID:

292921000000024250

Owner1:

COASTAL INCOME PROPERTIES

Owner1:

THE HARBOR LLC

Location

0 OPAL DR

Address:

City/St/Zip: LAKE WALES FL 33898

MAP DISCLAIMER:

All maps are worksheets used for illustrative purposes only, they are not surveys. The Polk County Property Appraiser assumes no responsibility for errors in the information and does not guarantee the data is free from error or inaccuracy. The information is provided "as is."

PROPERTY DESC DISCLAIMER:

This property description is a condensed version of the original legal description recorded in the public records. It does not include the section, township, range, or the county where the property is located. The property description should not be used when conveying property. The Property Appraiser assumes no responsibility for the consequences of inappropriate uses or interpretations of the property description. No warranties, expressed or implied, are provided for the data herein, its use, or its interpretation.



Property Description:

N 20 FT OF S 216.16 FT OF SEC LYING W OF LK ROSALIE LESS W 2826.74 FT BEING TRACT III OF UNREC SURVEY & LESS THAT PART LYING WITHIN FOLLOWING DESC BEG SW COR OF SEC 21 RUN E 3333.99 FT N 496.16 FT TO POB RUN S 200 FT W 57.25 FT S 80 FT E 434 FT S 20 FT S 15 DEG 31 MIN 45 SEC E 104.31 FT TO N R/W OF CANAL E ALONG R/W TO WATERS OF LAKE ROSALIE NLY ALONG WATERS TO PT 485 FT E OF POB W 485 FT M/L TO POB

