### MERRITT ISLAND UTILITY COMPANY

September 21, 2017

FILED 9/28/2017 DOCUMENT NO. 07950-2017 FPSC - COMMISSION CLERK

Office of Commission Clerk Florida Public Service Commission Public Service Commission 2540 Shumard Oak Blvd. Tallahassee, FL 32399 RECEIVED FPSC 2017 SEF 28 AM 9: 28 COMMISSION

Re: Docket No. 20170142-SU - Application for amendment of Certificate 137-S for extension of wastewater service territory in Brevard County, by Merritt Island Utility Company, Inc. – Second Response to Staff Deficiency Letter

Dear Commission Clerk,

Merritt Island Utility Company (Merritt Island) submits its second response to Staff Deficiency Letter dated August 1, 2017. Please find attached hereto the following requested information:

- 1) The legal description of the territory proposed to be served. This is only the territory to be added. This information was obtained from Plat Book 28, Page 7, Brevard County Public Records and Plat Book 29, Page 18, Brevard County Public Records. This legal description has been certified by a licensed and registered land surveyor.
- 2) Plat Book 28, Page 7 and Plat Book 29, Page 18, Brevard County Public Records.
- 3) Revised Proposed Customer Notice
- 4) The complete revised legal description of the resulting territory including the existing and expanded portions.
- 5) Revised Wastewater Tariff Sheet No. 3.1
- A revised territory map with the correct <u>existing</u> service territory (including new amendment).
- 7) A territory map with the current service territory.

The legal description of the territory proposed to be served was obtained directly from the plats recorded at Brevard County. As you can see from these attachments, the descriptions were Certified by a licensed registered surveyor. These existing customers are contained in these recorded plats and the Board of County Commissioners also certified these plat maps and territory descriptions. There should not be any confusion on the part of these existing customers who have been receiving wastewater service from this utility since at least 1996 or earlier.

Merritt Island does not agree that three separate maps are necessary. Attached are two maps. The first is a map showing the existing incorrect territory and a map showing the correct existing territory with the amended area. A simple comparison of the two clearly shows what areas are being added to the territory.

AFD \_\_\_\_ APA \_\_\_ ECO | maj

GCL

COM

IDM

4939 Cross Bayou Boulevard, New Port Richey, Florida 34652 Tel: 727-848-8292 Merritt Island Utility Company Second Response to Staff Deficiency Letter September 21, 2017

If the Commission staff believes revisions should be made, Merritt Island is not opposed to the staff making revisions and/or writing a territory description. Please keep in mind any additional expenditures ultimately would be passed onto the ratepayers. Merritt Island continues to diligently maintain expenditures at a minimum.

Please include this letter and attachment in the above reference docket.

Respectfully Submitted,

Troy Rendell

Manager of Regulated Utilities

// For Merritt Island Utility Company, Inc.

#### Merritt Island Utility Company Territory to be added

From Plat Book 28 Page 7, Brevard County Public Records, and Plat Book 29, Page 18, Brevard County Public Records Certified by licensed and registered land surveyor

#### Colony Park North - Unit 3

A portion of the South ½ of the S.E. ¼ of Section 15, Township 23 S., Range 36 E, Brevard County, Florida, being more particularly described as follows: Commence at the N.E. Corner of the South ½ of the S.E. ¼ of aforesaid Section 15; thence S 88° 09′ 37″ W along the north line of the South ½ of the S.E. ¼ of said Section 15, a distance of 1,547.55 feet to the Point of Beginning of the lands herein described; thence continue S 88° 09′ 37″ W along the north line of the S.E. ¼ of said Section 15, a distance of 1,085.06 feet to the N.W. corner of the S ½ of the S.E. ¼ of said Section 15; thence S 00° 41′ 31″ E along the west line of the S.E. ¼ of said Section 15, a distance of 2,015.00 feet; thence S 00° 41′ 31″ E a distance of 66.18 feet; thence N 88° 09′ 37″ E a distance of 450.09 feet; thence N 88° 09′ 42″ E a distance of 50.01 feet; thence N 88°09′ 37″ E a distance of 242.01 feet; thence S 84° 54′ 05″ E a distance of 458.64 feet; thence N 89° 20′ 56″ E a distance of 321.53 feet; thence N 00° 35′ 04″ W along the west line of Colony Park North Unit 2 as recorded in the Plat Book 24, Page 74, Brevard County Public Records, and its extension, a distance of 105.00 feet; thence S 89° 20′ 04″ W along the west line of said Colony Park North Unit 2, and its extension, a distance of 231.88 feet; thence S 89° 00′ 32″ W a distance of 675.01 feet; thence N 00° 39′ 04″ W a distance of 30.00 feet to the Point of Beginning. Containing 12.48 acres more or less.

#### Mission Acres

The south ¼ of the SW ¼ of the SW ¼ of Section 14, Township 23 South Range 36 East, lying West of now existing County Road, being more particularly described as follows: Commence at the Southwest corner of Section 14, Township 23 South, range 36 East; thence N 89° 54′ 47″ E along the South line of said Section 14 for a distance of 1,163.12 feet to a point on the Westerly right of way line of a County Road; thence N 33°56′ 42″ E along said Westerly right of way for a distance of 286.74 feet to a point on the East line of the South ¼ of the SW ¼ of the SW ¼ of said Section 14; thence go Northerly along the East line of the South ¼ of the SW ¼ of said Section 14, N 0°06′25″ E for a distance of 91.67 feet to a point being the Northeast corner of the South ¼ of the SW ¼ of the SW ¼ of said Section 14; thence run along the North line of the South ¼ of the SW ¼ of the SW ½ of the SW ¼ of the SW ¼ of the SW ¼ of said Section 14; thence of 1,323.41 feet to a point being the Northwest corner of the South ¼ of the SW ¼ of the SW ¼ of the SW ¼ of the SW ¼ of said Section 14; thence run Southerly along the West line of said Section 14, South 330.00 feet to the Point of Beginning, said parcel contains 9.580 acres more or less; less and except the West 30.00 feet thereof.

# NOTICE OF APPLICATION FOR AMENDMENT TO CERTIFICATE OF AUTHORIZATION TO EXTEND WASTEWATER SERVICE AREA

#### **DOCKET NO. 20170018-SU**

APPLICATION FOR AMENDMENT OF CERTIFICATE NO. 137-S FOR EXTENSION OF WASTEWATER SERVICE TERRITORY IN BREVARD COUNTY BY MERRITT ISLAND UTILITY COMPANY, INC.

#### DATE OF CUSTOMER NOTICE - September XX, 2017

Notice is hereby given that Merritt Island Utility Company, Inc. has filed an Application for Extension of Service Territory and Amendment of Certificate in Brevard County Florida pursuant to Section 367.045, Florida Statutes, and Rule 24-30.036, Florida Administrative Code.

This extension is necessary to correct a previously approved erroneous service territory description to include existing customers already being provided service. No new customers are being added or requested due to this amendment. Merritt Island Utility Company, Inc. is not requesting a change to its rates, classifications, charges, or rules and regulations; therefore your current rates will not be affected by this transfer. The Merritt Island Utility Company wastewater system provides service to the Colony Park Development and surrounding community in Brevard County, Florida. The additional service territory to include all existing wastewater customers currently being served is more particularly described as follows:

#### WASTEWATER LEGAL DESCRIPTION

#### Colony Park North - Unit 3

A portion of the South ½ of the S.E. ¼ of Section 15, Township 23 S., Range 36 E, Brevard County, Florida, being more particularly described as follows: Commence at the N.E. Corner of the South ½ of the S.E. ¼ of aforesaid Section 15; thence S 88° 09' 37" W along the north line of the South ½ of the S.E. ¼ of said Section 15, a distance of 1,547.55 feet to the Point of Beginning of the lands herein described; thence continue S 88° 09' 37" W along the north line of the S.E. ¼ of said Section 15, a distance of 1,085.06 feet to the N.W. corner of the S ½ of the S.E. ¼ of said Section 15; thence S 00° 41' 31" E along the west line of the S.E. ¼ of said Section 15, a distance of 235.77 feet; thence N 89° 18' 29" E a distance of 2,015.00 feet; thence S 00° 41' 31" E a distance of 66.18 feet; thence N 88° 09' 37" E a distance of 450.09 feet; thence N 88° 09' 42" E a distance of 50.01 feet; thence N 88°09' 37" E a distance of 242.01 feet; thence S 84° 54' 05" E a distance of 458.64 feet; thence N 89° 20' 56" E a distance of 321.53 feet; thence N 00° 35' 04" W along the west line of Colony Park North Unit 2 as recorded in the Plat Book 24, Page 74, Brevard County Public Records, and its extension, a distance of 105.00 feet; thence S 89° 20' 04" W along the west line of said Colony Park North Unit 2, and its extension, a distance of 231.88 feet; thence S 89° 00' 32" W a distance of 675.01 feet; thence N 00° 39' 04" W a distance of 30.00 feet to the Point of Beginning. Containing 12.48 acres more or less.

#### Mission Acres

The south ¼ of the SW ¼ of the SW ¼ of Section 14, Township 23 South Range 36 East, lying West of now existing County Road, being more particularly described as follows: Commence at the Southwest corner of Section 14, Township 23 South, range 36 East; thence N 89° 54′ 47″ E along the South line of said Section 14 for a distance of 1,163.12 feet to a point on the Westerly right of way line of a County Road; thence N 33°56′ 42″ E along said Westerly right of way for a distance of 286.74 feet to a point on the East line of the South ¼ of the SW ¼ of said Section 14; thence go Northerly along the East line of the South ¼ of the SW ¼ of the SW ¼ of said Section 14, N 0°06′25″ E for a distance of 91.67 feet to a point being the Northeast corner of the South ¼ of the SW ¼ of said Section 14; thence run along the North line of the South ¼ of the SW ¼ of the SW ¼ of said Section 14; thence run Southerly along the West line of said Section 14, South 330.00 feet to the Point of Beginning, said parcel contains 9.580 acres more or less; less and except the West 30.00 feet thereof.

Common Street Names Affected by Transfer: Lafitte Ct.: Creole Ct,: Baker Rd.: Whaley Rd.: Laroche Rd.: Heavenly St.: St. Charles Ave.: Latour Ct.

For more information concerning this notice, please contact the Utility at the address below.

Merritt Island Utility Company, Inc. c/o 4939 Cross Bayou Blvd. New Port Richey, FL 34652 Office: (727) 848-8292 Fax: (727) 848-7701 E-mail: trendell@uswatercorp.net Any objection to the said application must be made in writing <u>and filed</u> with the Office of Commission Clerk, Florida Public Service Commission, 2540 Shumard Oak Boulevard, Tallahassee, Florida 32399-0850, no later than thirty (30) days after the last date that the notice was mailed or published, whichever is later.

#### WASTEWATER LEGAL DESCRIPTION

In Township 23 South, Range 36 East, Brevard County, Florida

Section 14 & 15

Begin at the Southwest corner of said Section 14, Township 23 South, Range 36 East, which is also the Point of Beginning; thence run North 89°54'47" East along the South line of said section 14 for a distance of 1163.12 feet to a point on the Westerly right of way line of a County Road; thence North 33°56'42" East along said Westerly right of way line for a distance of 286.74 feet to a point on the East line of the South 1/4 of the SW 1/4 of the SW 1/4 of said section 14; thence go North 0°06'25" East for a distance of 91.67 feet; thence run North 75°28'48" West for a distance of 25.08 feet; thence North 2°00'24" West for a distance of 985.22 feet; thence South 89°11'06" West for a distance of 569.57 feet; thence South 0°48'54" East for a distance of 10 feet; thence South 87°05'16" West a distance of 710.58; thence South 0°39'04" East, 30.99 feet; thence North 89°35'04" West, 477.03 feet; thence South 0°38'31" West, 25 feet; thence South 68°21'32" West, 84.30 feet; thence South 76°38'12" West, 83.63 feet; thence South 89°20'56" West, 234.00 feet; thence North 0°56'37" West, 81.56 feet; thence South 89°00'32" West, 675.01 feet; thence North 00°39'04" West, 30.00 feet; thence South 88°09'37" West, 1,085.06 feet; thence South 00°41'31" East, 239.77 feet; thence North 89°18'29" East, 205.00 feet; thence South 00°41'31" East, 66.18 feet; thence North 88°09'37" East, 742.10 feet; thence South 84°34'05" East, 498.64 feet; thence North 89°20'56" East, 319.55 feet; thence South 00°39'04" West, 384.45 feet; thence South 87°45'45" West, 358.30 feet; thence South 02°14'15" East, 150.00 feet to a point on the South boundary of St. Charles Avenue; thence Westerly 30 feet more or less; thence South 02°14'15" East, 400.00 feet; thence North 88°7'24" East, 1251.15 feet, more or less to the Point of Beginning.

## MERRITT ISLAND UTILITY COMPANY WASTEWATER TARIFF

REVISED SHEET NO. 3.1 CANCELS ORIGINAL SHEET NO. 3.1

#### **DESCRIPTION OF TERRITORY SERVED**

In Township 23 South, Range 36 East, Brevard County, Florida

Section 14 & 15

Begin at the Southwest corner of said Section 14, Township 23 South, Range 36 East, which is also the Point of Beginning; thence run North 89°54'47" East along the South line of said section 14 for a distance of 1163.12 feet to a point on the Westerly right of way line of a County Road; thence North 33°56'42" East along said Westerly right of way line for a distance of 286.74 feet to a point on the East line of the South 1/4 of the SW 1/4 of the SW 1/4 of said section 14; thence go North 0°06'25" East for a distance of 91.67 feet; thence run North 75°28'48" West for a distance of 25.08 feet; thence North 2°00'24" West for a distance of 985.22 feet; thence South 89°11'06" West for a distance of 569.57 feet; thence South 0°48'54" East for a distance of 10 feet; thence South 87°05'16" West a distance of 710.58; thence South 0°39'04" East, 30.99 feet; thence North 89°35'04" West, 477.03 feet; thence South 0°38'31" West, 25 feet; thence South 68°21'32" West, 84.30 feet; thence South 76°38'12" West, 83.63 feet; thence South 89°20'56" West, 234.00 feet; thence North 0°56'37" West, 81.56 feet; thence South 89°00'32" West, 675.01 feet; thence North 00°39'04" West, 30.00 feet; thence South 88°09'37" West, 1,085.06 feet; thence South 00°41'31" East, 239.77 feet; thence North 89°18'29" East, 205.00 feet; thence South 00°41'31" East, 66.18 feet; thence North 88°09'37" East, 742.10 feet; thence South 84°34'05" East, 498.64 feet; thence North 89°20'56" East, 319.55 feet; thence South 00°39'04" West, 384.45 feet; thence South 87°45'45" West, 358.30 feet; thence South 02°14'15" East, 150.00 feet to a point on the South boundary of St. Charles Avenue; thence Westerly 30 feet more or less; thence South 02°14'15" East, 400.00 feet; thence North 88°7'24" East, 1251.15 feet, more or less to the Point of Beginning.

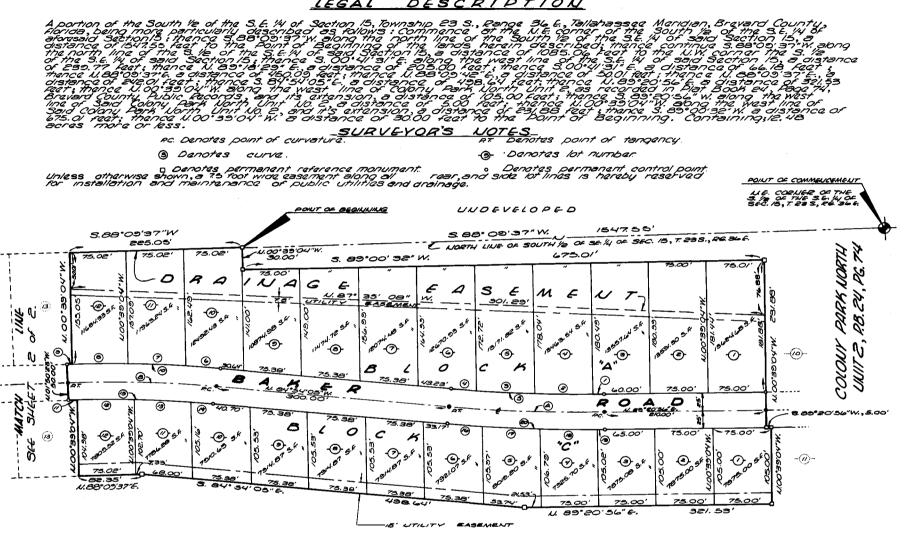
WS-15-0098

GARY DEREMER ISSUING OFFICER

# CULUNY PARK NORTH-HINI

A Subdivision in Section 15, T. 23 S., RG. 36 E., Brevard County, Florida.

#### LEGAL DESCRIPTION



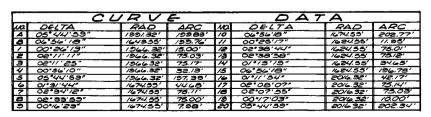
UNDEVELOPED

Note! easis or bearings assumed for computational purposes only and do not refer to the true meridian.



SCALE 1" \* 60"

FOR MORTGAGEE JOINDER IN DEDICATION SEE Q.R. BOOK \$230, PAGE 2396 FOR DEED RESTRICTIONS SEE OR BOOK 2280 , PAGE 2398 .



ENGINEERS & SURVEYORS MERRITT ISLAND , FLORIDA

255 FORTENBERRY ROAD+RO. BOX 217- PHONE 305/452-8340

PLAT BOOK 28 AND PAGE

DEDICATION

KNOW ALL MEN BY THESE PRESENTS, That the Corporation named below, being the owner in fee simple of the lands described in COLONY PARK NORTH UNIT'S

hereby dedicates said lands and plat for the uses and purposes therein expressed and dedicates the streets alleys thoroughfores

IN WITNESS WHEREOF, has caused these p and attested to by the officers named below and its corporate sea to be affixed hereto on JANUARY 14th 1981 So By anion Baker

Allest: Laker Baker

Signed and sealed in the presence of Richard Q. Brewer. Joseph W. Mayor Bris J Burn

STATE OF FLORIDA COUNTY OF BREVARD.
THIS IS TO CERTIFY, Thet on JANKARY (A. 128).
before me, on officer duly authorized to take adnewledgments
State and County aforesoid, personally appeared ANTION.

ENAKER and ESTRER DAKER.
PREMichael and SPIPETARY.

SAKER and SAKER. GAKER.

President and SECRETARY
of the above named corporation incorporated under the laws of the
State of FLORIDA.

to me known to be the individuals
and officers described in and who executed the foregoing Dedication
and severally acknowledged the execution thereof to be their free act
and deed as such officers thereunto duly authorized; that the official
seed of said corporation is duly offixed thereto; and that the saigledcation is the act and deed of said corporation.

IN WITNESS WHEREOF, I have herete set my hand and seal on the above date. Marion S. Descon

My Commission Expires Quasa 6, 1982

CERTIFICATE OF SURVEYOR

CERTIFICATE OF SURVEYOR

NOW ALL MEN BY THESE PRESENTS, That the undersigned, being a licensed and registered land surveyor, does hereby certify that reversion of the lands as shown in the foregoing plat; that said plat is a surveyor representation of the lands therein described and platted; a surveyor representation of the lands therein described and platted; a surveyor representation of the lands therein described and platted; a survey representation for the lands therein described and platted; a survey representation to the lands the land lands as a survey of the lands of the land

CERTIFICATE OF APPROVAL BY MUNICIPALITY THIS IS TO CERTIFY. That on.....

MAYOR.

CERTIFICATE OF ACCEPTANCE OF DEDICATION BY BOARD OF COUNTY COMMISSIONERS

THIS IS TO CERTIFY That the Board of County:Comm drainage easements, utility easements, lakes, pathways, spen space and other rights of way, easements and areas dedica use on this plat. Tal M. Stule

ATTEST:

R Chairman of the Board A. S. Clark of the Board

CERTIFICATE OF APPROVAL BY BOARD OF COUNTY COMMISSIONERS

THIS IS TO CERTIFY, That on FCBRMARY 5,178, the foregoing plat was approved by the Board of Chunty Commissioners of Brevard-County, Florida.

Yal M. Stulle

Chairmon of the Board | Shipper | Colored of the Board | Colored of

Clerk of the Board Whiskell

CERTIFICATE OF APPROVAL BY PLANNING AND ZONING COMMISSION
THIS IS TO CERTIFY, That on FEARWARY 5, 1981
Zening Commission of the glarge COMMIX approved the foregoing plot.

Planning and Zoning Director

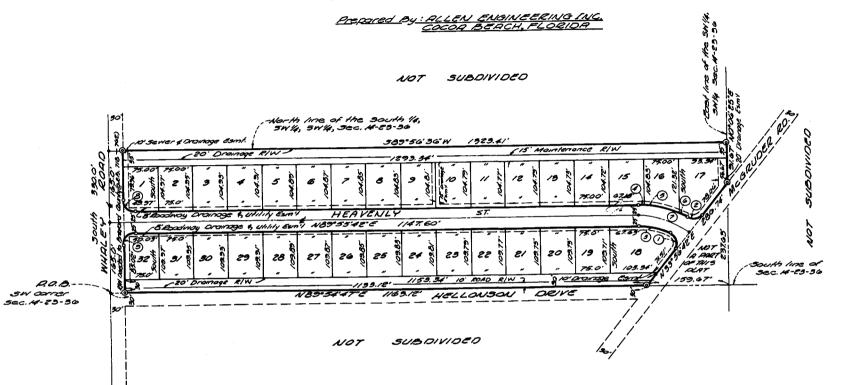
CERTIFICATE OF CLERK

## MISSION ACRES

A SUBDIVISION OF A PORTION OF THE SWILL OF THE SWILL OF SECTION 14, TOWNSHIP 23 SOUTH, RANGE 36 EAST BREVARD COUNTY, FLORIDA

50° 100° 200°

SCALE: /"=100" FEBRUARY, 1980



#### LEGAL DESCRIPTION

LEARL DESCRIPTION

The South 14 of the SWM of the SWM of Section 14, Township E3 South large 36 East, lying West of the town existing County Road, being more particularly described as follows: Begin of the Southwest corner of Section 14, Township E3 South, Range 36 Cost; thence run N899447 along the South line of Soid Section 14 for a distance of 1163.12 feet to a point on the Westerly right of may line of a County Road; thence N39556421 along soud Mesterly right of may line for a distance of 286. The feet to a point on the East line of the South 14 of the SWM of Soid Section 14; thence and Northerly along the Cost line of the South 14 of the SWM of the SWM of the SWM of soid Section 14. Nordest for a distance of 91.67 feet to a point being the Northeast carner of the South 14 of the SWM of the SWM of soid Section 14. Thence run along the North line of the South 14 of the SWM of the SWM, 380° 86° W for a distance of 1323.41 feet to a point being the Northwest corner of the South 14 of the SWM of the SWM, 1860° 86° W for a distance run Southerly along the Northwest corner of the South 16 of the SWM of the SWM of the SWM, 380° 86° W for SWM for the SWM of the SWM, 380° 86° W for a distance run Southerly along the Northwest corner of the SwM of the SWM of the SWM of the Rout of Cognining, Soid parcal contains 3580 acres more arless; less and except the Northwest corner parcel contons 9,580 acres more or less; less and except the West 30,00 feet thereof.

	700.00	0.5 0. 0.	
1	2/2.39	2.00.3	7.44
5	2/2.39	2049'34	77.20
6	2/2.39	508'20'	19.05
7	187.39	34°01'00	111.85
8	25.00	9000118	39.30'
•	25.00	895542	39.24

CURVE DATA TABLE

1 25.00 10029:03" 13.81"

2 25.00' 85'37'/8' 30.63' 167 49: 25 3/37 66.70

NO. Rodius Delto | Arc

For Deed Restrictions See 020 1859 Rage 2439

#### SURVEYOR'S NOTES

- 1. @ Denotes permonent Reference Monument 2. . Denotes Permonent Control Monument
- 3. The bearings shown are based on an assumed meridian

#### ERSEMENT NOTES

- 1. A 75' Wide Cosement is reserved along the sides of all lats for the Installation and mantenance of Public Utilities and Drainage facilities.
- NOTE:
  1. Access to all lots are from HEAVENLY WAY.

This is to certify that the Board of County
Commissioners by its approval or this pick
hereby occepts all roads streets, alleys, mor-
puchfores parks conals drainage easements,
untitu engements lakes pothwoys open sours
and other rights of way, exements and areas dedicated for public use on this plat.
dedicated for public use offiling pion.

AT BOOK	29					
ND PAGE	18					
	DICATION  E PRESENTS, That the Corporat					
M1951ON ACRES  aby dedicates said lands and plat for the uses and purpose ressed and dedicates the Streets, alleys, thoroughfarer als and drainage easements shown hereon to the perpetual tite, and						

es therein es, parks, use of the IN WITHESS WHEREOF, has caused these presents to be attested to by the officers named below and its corporate affixed hereto on FCDTUATY 15 1030 by obern of the property of the president of TEEN MISSIONS INTERNATIONAL INC.

Address FO BOX 1030
Merritt Isbrid, Plonida
32052 Signed and sealed in the presence of:

Roht M. Selyer Benago 7 Stimmer

county of brevard STATE OF Florida THIS IS TO CERTIFY, That on .... before me, an officer duly authorized to take admowledgments in the 

of the above named corporation incorporated under the laws of the Stote of POPLOO to me known to be the individual and officers described in and who executed the foregoing Dedication and severally acknowledged the execution thereof to be their free or and deed as such officers thereunto duly authorized; that the official seal of said corporation is duly affixed thereto; and that the said Deeli cation is the act and deed of said corporation.

TOVION

A Along

SEAL

IN WITNESS WHEREOF, I have hereto set my hand and seal on the above date.

Bloria O Mc Lerry NOTARY PUBLIC Glorio T. Mc Lerry

My Commission Expires August 25, 1981

CERTIFICATE OF SURVEYOR 

CERTIFICATE OF ACCEPTANCE OF DEDICATION BY BOARD OF COUNTY COMMISSIONERS

THIS IS TO CERTIFY, That the Board of Edge hereby accepts all roads, streets, alleys,

RCuenstead, W ATTEST!

CERTIFICATE OF APPROVAL BY BOARD

CERTIFICATE OF APPROVAL
BY PLANNING AND ZONING COMMISSION APRIL 23,1981 HIS IS TO CERTIFY, That on

Planting Director Zoning Director

CERTIFICATE OF CLERK

I HERBY CERTIFY, That I have examined the futtigating blat and find that it complies in form with all the requirements of Chapter 177. Flantes Sections, and was filed for receipt as Interface. Clark of the Circuit Court CAND HAEAVE -

# COLONY PARK NORTH-UNIT 3

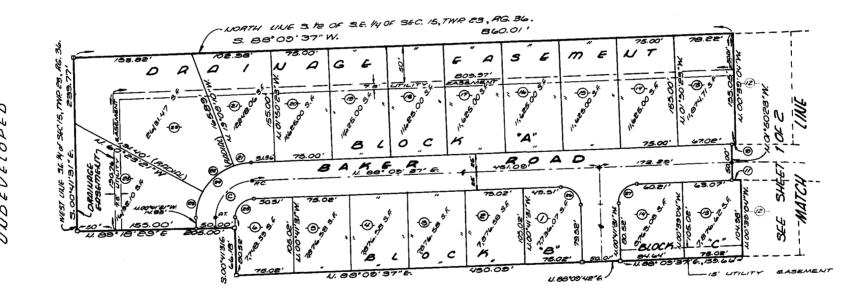
A Subdivision in Section 15, T. 23 S., RG. 36 E., Brevard County, Florida.

### SURVEYOR'S NOTES

Unless otherwise snown, a 7.5 foot wide easement along all side and rear lot lines, is hereby reserved, for the installation and maintenance of public utilities and drainage, refer to the true meridian. Basis of bearings assumed for computational purposes and do not refer to the true meridian.

- AC. Denotes point of curvature.
- Denotes curve.
- o Danotas parmanent raference monument.
- RT. Danotes point of tangency.
- -9- Denotes lot number.
- · Denotes permanent control point.

#### UNDEVELOPED



UNDEVELOPED



CURVE		DATA	
	DELTA	RAD	ARC
c	88*5/'08"	50.00'	77.53'
9	00'16'25'	1674.55	7.98'
"	00°25'17"	1624.55	//. 95'_
2/	17.17.47"	75.00'	22.64'
22	41.12.11	75.00'	54.00'
28	30.19.10.	75.00'	39.67
24	88*\$/'08"	75.00	1/6.31
25	88*5/'08"	es.00'	38.77
26	9/*08'52"	25.00'	39.77
27	88*5/*08*	25.00'	36.77

-CHQ

ENGINEERS & SURVEYORS

MERRITT ISLAND , FLORIDA

255 FORTENBERRY RD. - RO. BOX 217 - PHONE 305 / 452 - 8340

SHEET 2 of 2