

Matthew R. Bernier ASSOCIATE GENERAL COUNSEL

September 16, 2020

VIA ELECTRONIC FILING

Adam J. Teitzman, Commission Clerk Florida Public Service Commission 2540 Shumard Oak Boulevard Tallahassee, Florida 32399-0850

> Re: Joint Petition of Tri-County Electric Cooperative and Duke Energy Florida, LLC, for Approval of a Territorial Agreement in Jefferson, Madison, and Taylor Counties; Docket No.

Dear Mr. Teitzman:

Enclosed for filing is the Joint Petition of Tri-County Electric Cooperative and Duke Energy Florida, LLC, for Approval of a Territorial Agreement in Jefferson, Madison, and Taylor Counties, with supporting Attachment 1 and Exhibits A-E.

Thank you for your assistance in this matter. Please feel free to call me at (850) 521-1428 should you have any questions concerning this filing.

Sincerely,

/s/ Matthew R. Bernier

Matthew R. Bernier

MRB/cmk Enclosure



BEFORE THE FLORIDA PUBLIC SERVICE COMMISSION

In re: Joint Petition of Tri-County Electric Cooperative and Duke Energy Florida, LLC for Approval of a Territorial Agreement in Jefferson, Madison and Taylor Counties.

Submitted for filing:

Docket No.

September 16, 2020

JOINT PETITION TO APPROVE TERRITORIAL AGREEMENT

Tri-County Electric Cooperative ("TCEC") and Duke Energy Florida, LLC ("DEF") (collectively, the "Joint Petitioners"), pursuant to Section 366.04(2)(d), Fla. Stat., and Rules 25-6.0440, & 28-106.201, F.A.C., jointly petition the Florida Public Service Commission ("the Commission") for approval of a territorial agreement (the "Agreement") in Jefferson, Madison and Taylor counties.

In support hereof, the Joint Petitioners represent as follows:

1. The Joint Petitioners are electric utilities organized under the laws of Florida and are subject to the regulatory jurisdiction of the Commission pursuant to Section 366.04(2), Florida Statutes.

2. TCEC's principal offices are located in Madison, Florida. DEF's principal offices are located in St. Petersburg, Florida.

3. For purposes of this Joint Petition, the contact information of the Joint Petitioners shall be that of their respective undersigned attorneys, and all pleadings, notices, and other communications in this matter should be served on the Joint Petitioners' undersigned attorneys.

4. To best avoid duplication of services and wasteful expenditures, as well as to best protect the public health and safety from potentially hazardous conditions, the Joint Petitioners have negotiated the Agreement delineating their respective service boundaries in Jefferson, Madison and Taylor counties. The Agreement is attached hereto as Attachment 1 along with accompanying maps and written descriptions delineating the territorial boundaries to which the Joint Petitioners have agreed. The territorial boundaries have been modified in each county that is a part of this proposed Agreement. The modified territorial boundaries are depicted in the Territorial Boundary maps attached in Exhibit A and a written description of the territorial boundaries is included in Exhibit D as required by Rule 25-6.0440(1)(a), F.A.C. This proposed Agreement has been negotiated for a term of thirty (30) years (the "initial term") and shall remain in effect thereinafter unless either Party provides written notice of termination at least twelve (12) months prior to the expiration of the initial term or twelve (12) months prior to the expiration of the initial term or twelve (12) months prior to the expiration of the initial term.

5. The Joint Petitioners intend to complete all transfers of Extra-Territorial Customers within thirty-six (36) months of the Effective Date of the Agreement.

6. In this Agreement, 193 customers are being transferred from TCEC to DEF (12 commercial and 181 residential) and 225 customers are being transferred from DEF to TCEC (37 commercial and 188 residential). In accordance with Rule 25-6.0440(1)(d), F.A.C.,

the affected customers subject to transfer were sent written notification of this proposed Agreement prior to the filing of this Joint Petition. Sample copies of the letters providing such notification are attached as Exhibit E. As of the time of filing, no negative responses to the notification letters have been received. A summary of the responses ultimately received, if any, will be provided to the Commission by a supplemental filing.

7. The Commission has long recognized that properly constructed territorial agreements between adjacent utilities are in the public interest. The Agreement will avoid duplication of services and wasteful expenditures, as well as protect the public health and safety from potentially hazardous conditions. For these reasons, the Joint Petitioners believe and, therefore, represent that the Commission's approval of the Agreement is in the public interest.

8. The Joint Petitioners are unaware of any disputed issues of material facts pertaining to this Petition.

WHEREFORE, TCEC and DEF respectfully request that the Commission grant this Joint Petition and approve the Agreement.

Respectfully submitted,

/s/ Matthew R. Bernier

Matthew R. Bernier Associate General Counsel Duke Energy Florida Post Office Box 14042 St. Petersburg, Florida 33733-4042 Telephone: 727-820-4692 Facsimile: 727-820-5249 Email: matthew.bernier@duke-energy.com FLRegulatoryLegal@duke-energy.com E. Dylan Rivers Ausley McMullen 123 South Calhoun Street P.O. Box 391 Tallahassee, Florida 32302 Telephone: 850- 425-5495 Email: drivers@ausley.com

Attorney for Tri-County Electric Cooperative

Attorney for Duke Energy Florida, LLC

ATTACHMENT 1

Territorial Agreement

Tri-County Electric Cooperative

and

Duke Energy Florida, LLC

Jefferson, Madison & Taylor counties

TERRITORIAL AGREEMENT

<u>Section 0.1</u>: Tri-County Electric Cooperative ("TCEC"), and Duke Energy Florida, LLC d/b/a Duke Energy ("DEF") (collectively, the "Parties" and individually, a "Party") enter into this Territorial Agreement (the "Agreement") on this 15th day of September, 2020.

WITNESSETH:

<u>Section 0.2</u>: WHEREAS, TCEC by virtue of Chapter 425, Florida Statutes, and the Charter issued to it thereunder, is authorized and empowered to furnish retail electric service to its members, governmental agencies and political subdivisions, customers, and to other persons as defined by the laws of Florida, and pursuant to such authority, presently furnishes electric service to members and customers in areas of Jefferson, Madison and Taylor counties; and

<u>Section 0.3</u>: WHEREAS, DEF is authorized by Chapter 366, Florida Statutes, to furnish retail electric service to customers throughout the State of Florida, and pursuant to such authority, presently furnishes electric service to customers in areas of Jefferson, Madison and Taylor counties; and

<u>Section 0.4</u>: WHEREAS, TCEC and DEF were parties to a territorial agreement delineating their respective service territories in Jefferson, Madison and Taylor counties, which was approved by the Florida Public Service Commission (the "Commission") in Order No. PSC 92-1214-FOR-EU, issued October 27, 1992 in Docket No. 920538-EU (the "Expired Agreement"). The Expired Agreement had a twenty (20) year term through October 27, 2012; and <u>Section 0.5:</u> WHEREAS, the Parties desire to enter into a new Agreement to better serve their interests and the interests of their customers in realizing the planning, operational, and customer service benefits provided to their respective electric systems by a properly constructed, approved, and supervised territorial agreement; and

<u>Section 0.6:</u> WHEREAS, the respective retail service areas of the Parties are contiguous, with the result that, absent the establishment of a territorial agreement defining the Party's respective service territories, duplication of service facilities would be likely to occur; and

<u>Section 0.7:</u> WHEREAS, the Commission has previously recognized that duplication of service facilities results in needless and wasteful expenditures and may create hazardous situations, both being detrimental to the public interest; and

<u>Section 0.8</u>: WHEREAS, the Parties hereto desire to continue to avoid and eliminate circumstances which may create wasteful expenditures and hazardous situations by consolidating the territorial boundary lines between their respective retail service territories in Jefferson, Madison and Taylor counties; and

<u>Section 0.9</u>: WHEREAS, the Commission is empowered by the Florida legislature, pursuant to Section 366.04(2)(d), Florida Statutes, to approve territorial agreements and the Commission, as a matter of long-standing regulatory policy, has encouraged retail territorial agreements between electric utilities subject to its jurisdiction based on its findings that such agreements, when properly established and administered by the Parties and actively supervised by the Commission, avoid uneconomic duplication of facilities, promote safe and efficient operations by utilities in rendering electric service provided to their customers, and therefore serve the public interest.

NOW, THEREFORE, in consideration of the mutual covenants and agreements herein contained, which shall be construed as being interdependent, the Parties hereby agree as follows:

ARTICLE I

DEFINITIONS

<u>Section 1.1</u>: <u>Territorial Boundary Line(s)</u>. As used herein, the term "Territorial Boundary Line(s)" shall mean the boundary line(s) depicted on the maps attached hereto as Exhibit A which delineate and differentiate the Parties' respective Territorial Areas in Jefferson, Madison and Taylor counties. The portions of the counties which are not subject to this agreement are marked on the maps as "Not Part of This Agreement." Additionally, as required pursuant to Rule 25-6.0440(1)(a), F.A.C., a written description of the territorial areas served is attached as Exhibit D. If there are any discrepancies between Exhibit A and Exhibit D, then the territorial boundary maps in Exhibit A shall prevail.

<u>Section 1.2</u>: <u>TCEC Territorial Area</u>. As used herein, the term "TCEC Territorial Area" shall mean the geographic areas in Jefferson, Madison and Taylor counties allocated to TCEC as its retail service territory and labeled as "Tri-County Electric Coop" on the maps contained in Exhibit A.

<u>Section 1.3</u>: <u>DEF Territorial Area</u>. As used herein, the term "DEF Territorial Area" shall mean the geographic area in Jefferson, Madison and Taylor counties allocated to DEF as its retail service territory and labeled as "Duke Energy" on the maps contained in Exhibit A. <u>Section 1.4</u>: <u>Point of Use</u>. As used herein, the term "Point of Use" shall mean the location within the Territorial Area of a Party where a customer's end-use facilities consume electricity, wherein such Party shall be entitled to provide retail electric service under this Agreement, irrespective of where the customer's point of delivery or metering is located.

<u>Section 1.5</u>: <u>New Customer</u>. As used herein, the term "New Customer" shall mean all customers applying for retail electric service to either Party after the Effective Date of this Agreement at a Point of Use in the Territorial Area of either Party.

<u>Section 1.6</u>: <u>Existing Customer</u>. As used herein, the term "Existing Customer" shall mean any person receiving retail electric service from either Party as of the Effective Date of this Agreement.

<u>Section 1.7</u>: <u>Extra-Territorial Customers</u>. As used herein, the term "Extra-Territorial Customers" shall mean those customers served by either Party on the Effective Date of the Agreement who are located within the Territorial Area of the other Party established by such Agreement.

<u>Section 1.8</u>: <u>Temporary Service Customers</u>. As used herein, the term "Temporary Service Customers" shall mean customers who are being served under the temporary service provisions provided in Section 2.3 of this Agreement.

<u>Section 1.9:</u> <u>Commission</u>. As used herein, the term "Commission" shall mean the Florida Public Service Commission.

<u>Section 2.0</u>: <u>Effective Date.</u> As used herein, the term "Effective Date" shall mean the date on which the final Order of the Commission granting approval of this Agreement in its entirety becomes no longer subject to judicial review.

ARTICLE II

RETAIL ELECTRIC SERVICE

Section 2.1: In General. Except as otherwise specifically provided herein, under the terms of this Agreement, TCEC shall have the exclusive authority to furnish retail electric service within the TCEC Territorial Area and DEF shall have the exclusive authority to furnish retail electric service in the DEF Territorial Area. The Territorial Boundary Line shall not be altered or affected by any change that may occur in the corporate limits of any municipality or county through annexation or otherwise unless such change is agreed to in writing by the Parties and approved by the Commission.

Section 2.2: Service to New Customers. The Parties agree that neither of them will knowingly serve or attempt to serve any New Customer whose Point of Use is located within the Territorial Area of the other Party, except as specifically provided in Section 2.3 below.

<u>Section 2.3</u>: <u>Temporary Service</u>. The Parties recognize that in exceptional circumstances, economic constraints or good engineering practices may indicate that a New Customer's Point of Use either cannot or should not be immediately served by the Party in whose Territorial Area such Point of Use is located. In such instances, upon written request by the Party in whose Territorial Area the New Customer's Point of Use is located, the other Party

may, in its sole discretion, agree in writing, to temporarily provide service to such New Customer. Prior to the commencement of temporary service, the Party providing such service shall inform the New Customer of the temporary nature of its service and that the other Party will ultimately serve the New Customer. Such temporary service shall be discontinued upon written notice from the requesting Party of its intent and ability to provide service, which the Parties shall coordinate to minimize any inconvenience to the customer. In conjunction with such discontinuance, the Party providing temporary service hereunder shall be compensated by the requesting Party in accordance with Section 3.4 for its distribution facilities used exclusively to provide such service, which the requesting Party may elect to acquire. The requesting Party shall not be entitled to compensation for any loss of revenues for the period during which such temporary service is provided.

<u>Section 2.4</u>: <u>Referral of Service Request</u>. In the event that a prospective New Customer requests or applies for service from either Party to be provided to a Point of Use located in the Territorial Area of the other Party, the Party receiving the request or application shall advise the prospective New Customer that such service is not permitted under this Agreement and shall refer the prospective New Customer to the other Party.

<u>Section 2.5</u>: <u>Correction of Inadvertent Service Errors</u>. If any situation is discovered during the term of this Agreement in which either Party is inadvertently providing retail electric service to a customer's Point of Use located within the Territorial Area of the other Party, service to such customer by the other Party will be established at the earliest practical time, but in any event within twelve (12) months of the date the inadvertent service error was discovered. Until service by the other Party can be reasonably established, the inadvertent service will be deemed to be temporary service provided and governed in accordance with Section 2.3 above.

ARTICLE III

TRANSFER OF CUSTOMERS AND FACILITIES

<u>Section 3.1</u>: <u>In General</u>. It is the intent of the Parties that all customers of either Party shall be served by the Party in whose Territorial Area they are located at the earliest practicable time. Accordingly, the Parties intend to complete all transfers of the Extra-Territorial Customers within thirty-six (36) months of the Effective Date of the Agreement, and will notify the Commission in writing if circumstances require additional time.

In accordance with Rule 25-6.0440(1)(d), F.A.C., the affected customers subject to transfer have been sent written notification of this Agreement and the transfer provisions described above. Sample copies of the letters providing such notification are attached as Exhibit E.

In the event that circumstances arise during the term of this Agreement in which the Parties agree that, based on sound economic considerations or good engineering practices, an area located in the Territorial Area of one Party would be better served if reallocated to the service territory of the other Party, the Parties shall jointly petition the Commission for approval of a modification of the Territorial Boundary line that places the area in question (the "Reallocated Area") within the Territorial Area of the other Party and transfer of the customers located in the Reallocated Area to the other Party. <u>Section 3.2</u>: <u>Transfer of Extra-Territorial Customers</u>. The Extra-Territorial Customers currently served by DEF and subject to transfer to TCEC pursuant to this Agreement are listed by the service address and/or other identifying factor in Exhibit B, attached hereto. The Extra-Territorial Customers currently served by TCEC and subject to transfer to DEF pursuant to this Agreement are listed by the service address and/or other service address and/or other identifying factor in Exhibit C, attached hereto.

<u>Section 3.3</u>: <u>Transfer of Related Service Facilities</u>. In conjunction with the transfer of Extra-Territorial Customers pursuant to Sections 3.1 and 3.2 above, the receiving Party may elect to purchase the electric distribution facilities of the transferring Party used exclusively for providing electric service to the transferred customers for an amount to be determined in accordance with Section 3.4 below.

<u>Section 3.4</u>: <u>Compensation for Transferred Facilities</u>. The receiving Party shall compensate the transferring Party for the electric distribution facilities used exclusively for providing electric service to the transferred customers in an amount based upon the replacement cost (new), less depreciation calculated on a straight-line basis over the life of the asset (facility) as determined from the transferring Party's books and records. The replacement cost shall be determined by applying a cost calculator such as the Handy Whitman index or a common engineering cost estimation methodology to the original cost, as long as both Parties apply the same estimation method. <u>Section 3.5</u>; <u>Transfer Segment Closings</u>. The Parties shall mutually agree on a closing date for each transfer segment, allowing sufficient time for the Parties to identify the customers and facilities to be transferred; to determine the compensation for transferred customers and facilities; and to prepare the appropriate closing statements, assignments, and other instruments to transfer and convey the transferring Party's interest in the electric distribution facilities to the receiving Party pursuant to Section 3.3 above. At the closing, the receiving Party shall pay the transferring Party the compensation due it, and the transferring Party shall execute and deliver to the receiving Party the assignments and other instruments referred to above.

ARTICLE IV

OPERATION AND MAINTENANCE

<u>Section 4.1</u>: <u>Facilities to Remain</u>. Other than as expressly provided for herein, no generating plant, transmission line, substation, distribution line, or related equipment shall be subject to transfer or removal hereunder; provided, however, that each Party shall operate and maintain its lines and facilities in a manner that minimizes any interference with the operations of the other Party. To facilitate this objective, in the event either Party intends to construct, locate, or relocate its distribution facilities in or directly adjacent to the Territorial Area of the other Party, such Party shall notify the other Party in writing at least thirty (30) days prior to commencement of such intended action.

<u>Section 4.2</u>: <u>TCEC Facilities to be Served</u>. Nothing herein shall be construed to prevent or in any way inhibit the right and authority of TCEC to serve any TCEC facility

located in the DEF Territorial Area which is used exclusively in connection with TCEC's business as an electric utility; provided, however, that TCEC shall construct, operate, and maintain said lines and facilities in such manner as to minimize any interference with DEF's operation in the DEF Territorial Area, including notice to DEF pursuant to Section 4.1.

<u>Section 4.3</u>: <u>DEF Facilities to be Served</u>. Nothing herein shall be construed to prevent or in any way inhibit the right and authority of DEF to serve any DEF facility located in the TCEC Territorial Area which is used exclusively in connection with DEF's business as an electric utility; provided, however, that DEF shall construct, operate, and maintain said lines and facilities in such manner as to minimize any interference with TCEC's operation in the TCEC Territorial Area, including notice to TCEC pursuant to Section 4.1.

ARTICLE V

Section 5.1: <u>Commission Approval</u>. The Parties and the provisions and performance of this Agreement are subject to the regulatory authority of the Commission, and appropriate approval by the Commission of the provisions of this Agreement shall be a condition precedent to the validity, enforceability, and applicability hereof. This Agreement shall have no effect whatsoever until Commission approval has been obtained. Any proposed modification to this Agreement, whether proposed jointly or by either Party, shall be submitted to the Commission for consideration and approval prior to becoming effective. In addition, either Party may petition the Commission to resolve any dispute concerning the provisions of this Agreement or the Partys' performance hereunder. Section 5.2: Liability in the Event of Disapproval. In the event the Commission's approval is not obtained as required by Section 5.1, neither Party will have any claim against the other arising under this Agreement.

<u>Section 5.3</u>: <u>Supersedes Prior Agreements</u>. Upon approval by the Commission, this Agreement shall be deemed to specifically supersede any and all prior agreements between the Parties regarding their respective retail service areas in Jefferson, Madison and Taylor counties.

ARTICLE VI

DURATION

<u>Section 6.1</u>: <u>Term</u>. This Agreement shall continue and remain in effect for a period of thirty (30) years from the Effective Date. After expiration of the twenty (20) year term provided herein, this Agreement shall remain in effect thereinafter unless either Party provides written notice of Termination at least 12 months prior to the termination of the agreement as contemplated by Section 8.3.

ARTICLE VII

CONSTRUCTION OF AGREEMENT

<u>Section 7.1</u>: <u>Other Electric Utilities</u>. Nothing in this Agreement shall restrict or affect in any manner the right of either Party to establish its retail service area with respect to any other electric utility. The Parties understand that TCEC or DEF may, from time to time and subject to Commission approval, enter into territorial agreements with other electric utilities that have adjacent or overlapping service areas and that, in such event, nothing herein shall be construed to prevent TCEC or DEF from designating any portion of its Territorial Area under this Agreement as the service area of such other electric utility.

<u>Section 7.2</u>: <u>Bulk Power for Resale</u>. Nothing herein shall be construed to prevent either Party from providing a bulk power supply for resale purposes, as defined in the Final Judgement dated August 19, 1971 in United States of America v. Florida Power Corporation and Tampa Electric Company, Case No. 68-297-Civ-T regardless of where the purchaser for resale may be located. Further, no other section or provision of this Agreement shall be construed as applying to a bulk power supply for resale purposes.

Section 7.3: Intent and Interpretation. It is hereby declared to be the purpose and intent of the Parties that this Agreement shall be interpreted and construed, among other things, to further this State's policy of actively regulating and supervising the service territories of electric utilities; supervising the planning, development, and maintenance of a coordinated electric power grid throughout Florida; avoiding uneconomic duplication of generation, transmission, and distribution facilities; and encouraging the installation and maintenance of facilities necessary to fulfill the Partys' respective obligations to serve.

ARTICLE VIII

MISCELLANEOUS

<u>Section 8.1</u>: <u>Negotiations</u>. Whatever terms or conditions may have been discussed during the negotiations leading up to the execution of this Agreement, the only terms and conditions agreed upon are those set forth herein, and no alteration, modification, enlargement, or supplement to this Agreement shall be binding upon

<u>Section 8.2</u>: <u>Notices</u>. Notices and other written communications contemplated by this Agreement shall be deemed to have been given if sent by certified mail, postage prepaid, by prepaid private courier as follows:

To Tri-County Electric Cooperative:

To Duke Energy Florida:

E. Dylan Rivers Ausley McMullen 123 South Calhoun Street P.O. Box 391 Tallahassee, Florida 32302 Voice: (850) 425-5495 Email: <u>drivers@ausley.com</u> Attorney for Tri-County Electric Cooperative Catherine Stempien, State President Duke Energy Florida, LLC P.O. Box 14042 St. Petersburg, Florida 33733 Fax: 727-820-5044

Either Party may change its designated representative or address to which such notices or communications shall be sent by giving written notice thereof to the other Party in the manner herein provided.

IN WITNESS WHEREOF, the Parties have caused this Agreement to be executed in triplicate in their respective corporate names and their corporate seals affixed by their duly authorized officers on the day and year first above written. Either Party may change its designated representative or address to which such notices or communications shall be sent by giving written notice thereof to the other Party in the manner herein provided.

IN WITNESS HEREOF, the Parties have caused this Agreement to be executed in triplicate in their respective corporate names and their corporate seals affixed by their duly authorized officers on the day and year first above written.

TRI-COUNTY ELECTRIC COOPERATIVE, INC.

ATTEST:

- / trhug By

Secretary

DUKE ENERGY FLORIDA, LLC

ATTEST:

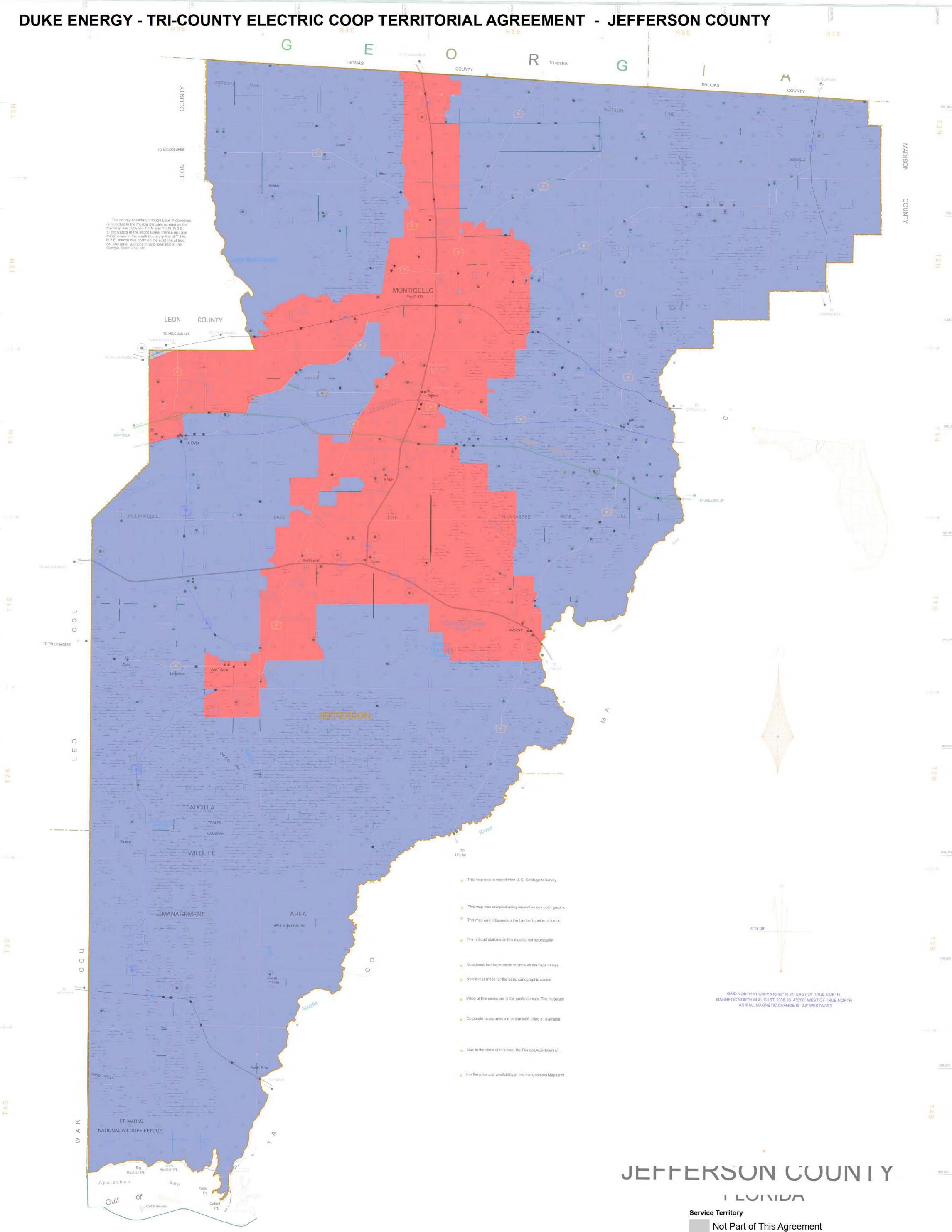
By

Catherine Stempien Duke Energy Florida State President

<u>/s/ Matthew R. Bernier</u> Matthew R. Bernier Associate General Counsel

Ехнівіт А

MAPS DEPICTING THE TERRITORIAL BOUNDARY LINES AND SERVICE TERRITORIES OF TRI-COUNTY ELECTRIC COOPERATIVE & DUKE ENERGY FLORIDA IN JEFFERSON, MADISON AND TAYLOR COUNTIES



UTILITY


Duke Energy Florida

Tri-County Electric Coop, Inc (TCEC)

GENERAL LEGEND

INTERSTATE HIGHWAY				
	NARROW STREAM	 T₁k 	BOAT RAMP	
DIVIDED U.S. HIGHWAY	WIDE STREAM	· 4	POST OFFICE	
U.S. HIGHWAY	LAKE, RESERVOIR OR POND		SCHOOL	
STATE HIGHWAY	MEANDERED LAKE	· 4	CHURCH	
COUNTY HIGHWAY	MARSH OR SWAMP		CEMETERY	
• (00)	HIGHWAY BRIDGE	· (i)	CHURCH WITH CEMETERY	
INTERSTATE ROUTE	STATE BOUNDARY LINE	. 0	FAIRGROUNDS, RACE COURSE OR RODEO ARENA	
U.S. ROUTE	COUNTY BOUNDARY LINE	. 0	GOVERNMENTAL RESEARCH STATION	
	CIVIL TOWNSHIP BOUNDARY	· 4	FIRE CONTROL HEADQUARTERS	
COUNTY ROUTE	LAND GRANT LINE	. 0	LOOKOUT TOWER	
RAILROAD TRACK	SECTION LINE		CORRECTIONAL INSTITUTION	
RAILROAD STATION	INCORPORATED AREA	. =	DEPARTMENT OF TRANSPORTATION FACILITY	
GRADE CROSSING	COUNTY SEAT		SOLID WASTE MANAGEMENT FACILITY	
RAILROAD ABOVE	• OTHER CITY OR VILLAGE	-	POWER SUBSTATION	
LOCAL IMPROVED SURFACE ROAD	WELCOME STATION	- 84	COMMUNICATIONS FACILITY	
LOCAL UNIMPROVED SURFACE ROAD	- EP		LOCKED GATE OR FENCE	
PRIVATE ROAD	(CHe)		TRIANGULATION STATION	
CANAL OR DRAINAGE DITCH			LOCATION OF SYMPOL	

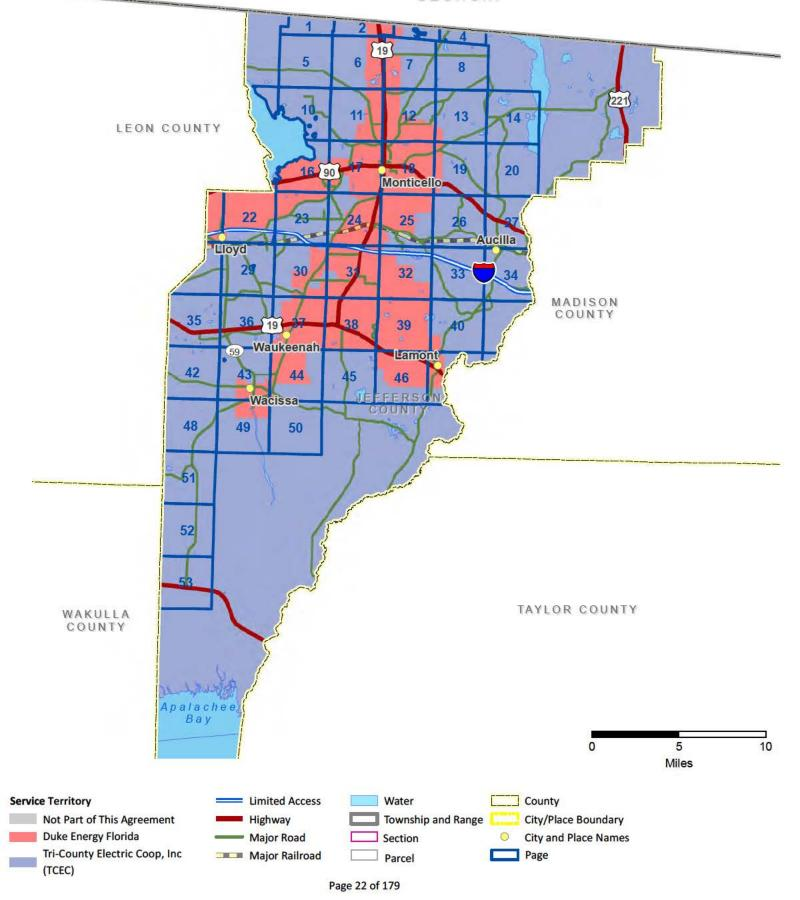




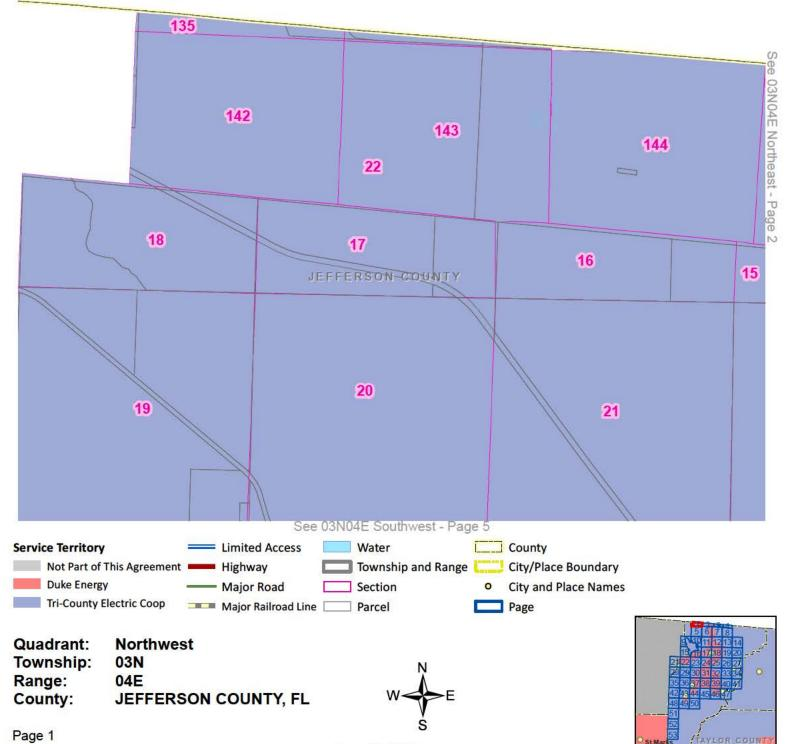
DUKE ENERGY - TRI-COUNTY ELECTRIC COOPERATIVE TERRITORIAL AGREEMENT JEFFERSON COUNTY PAGE INDEX



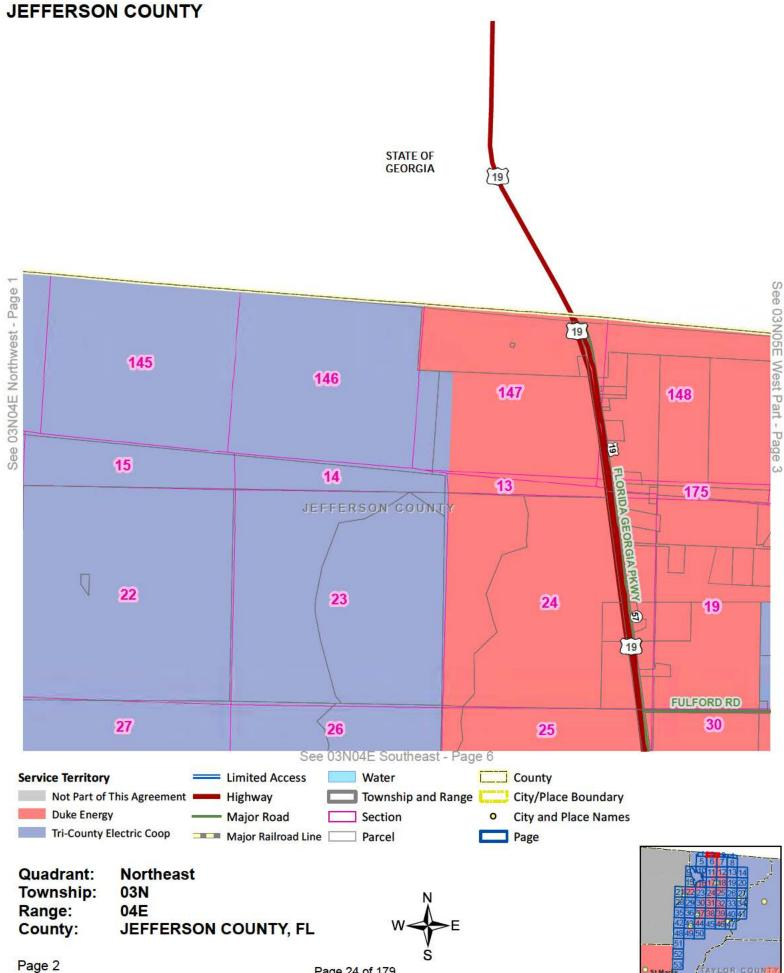
State of GEORGIA



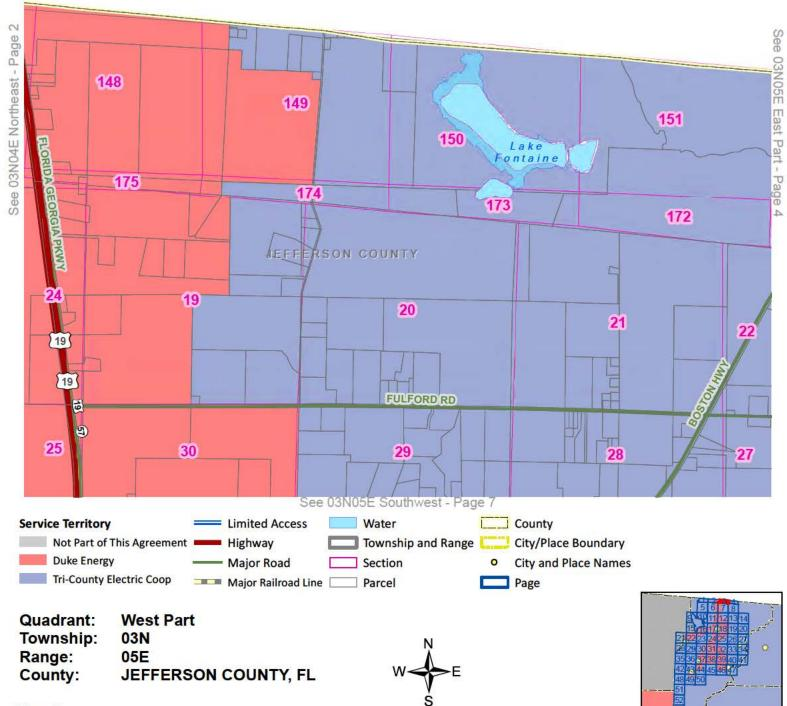




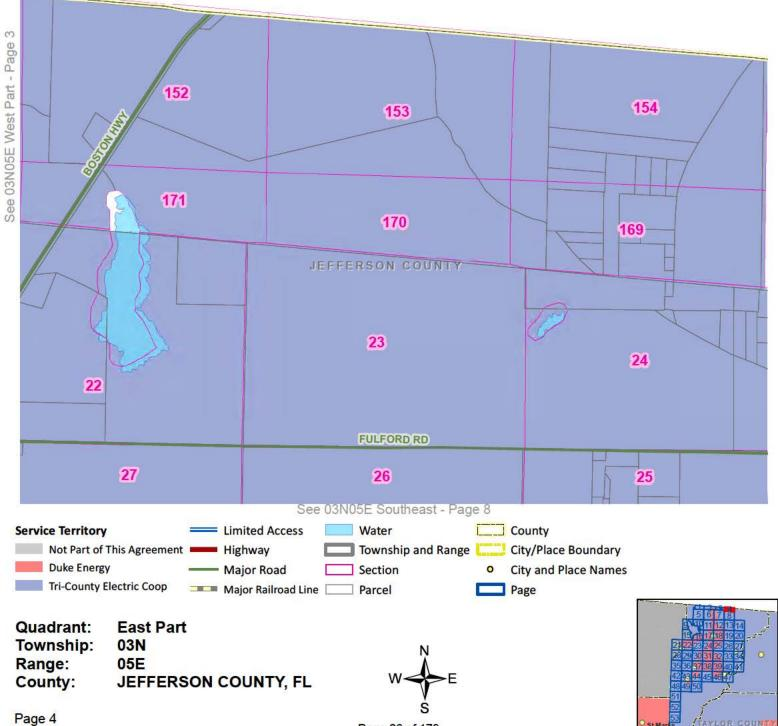
Page 23 of 179





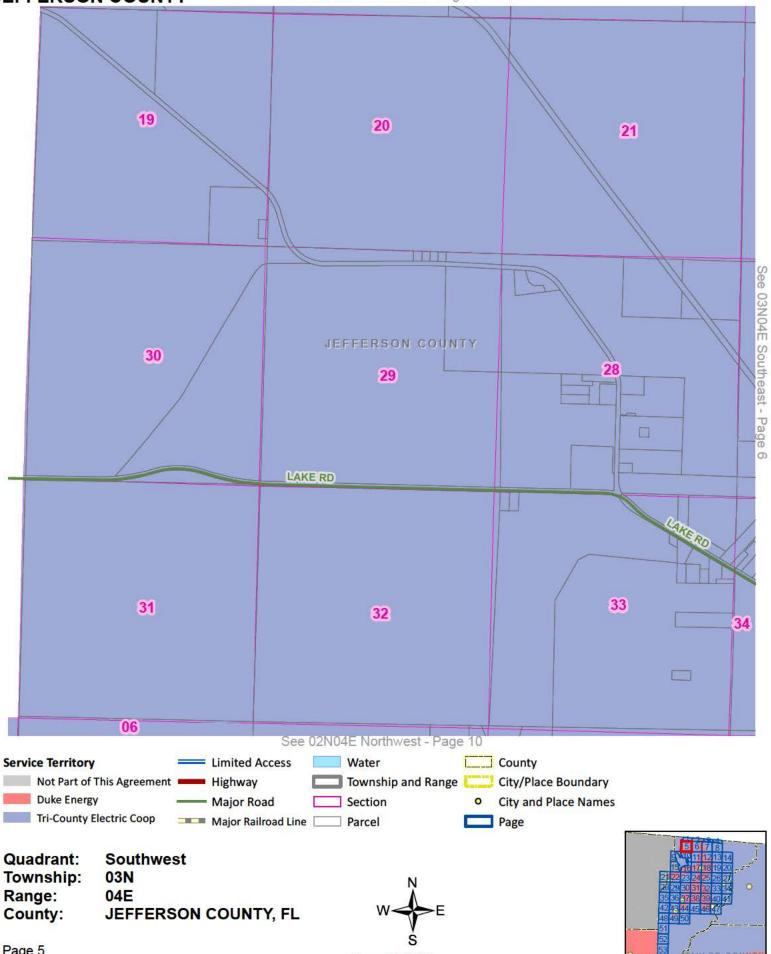




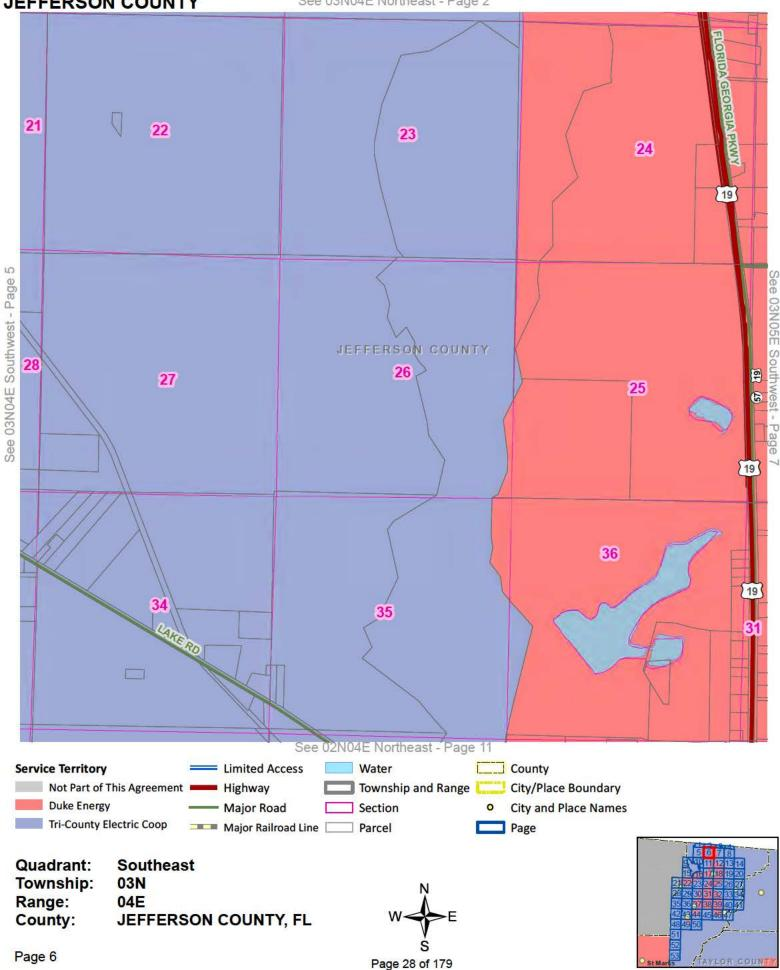


Page 26 of 179

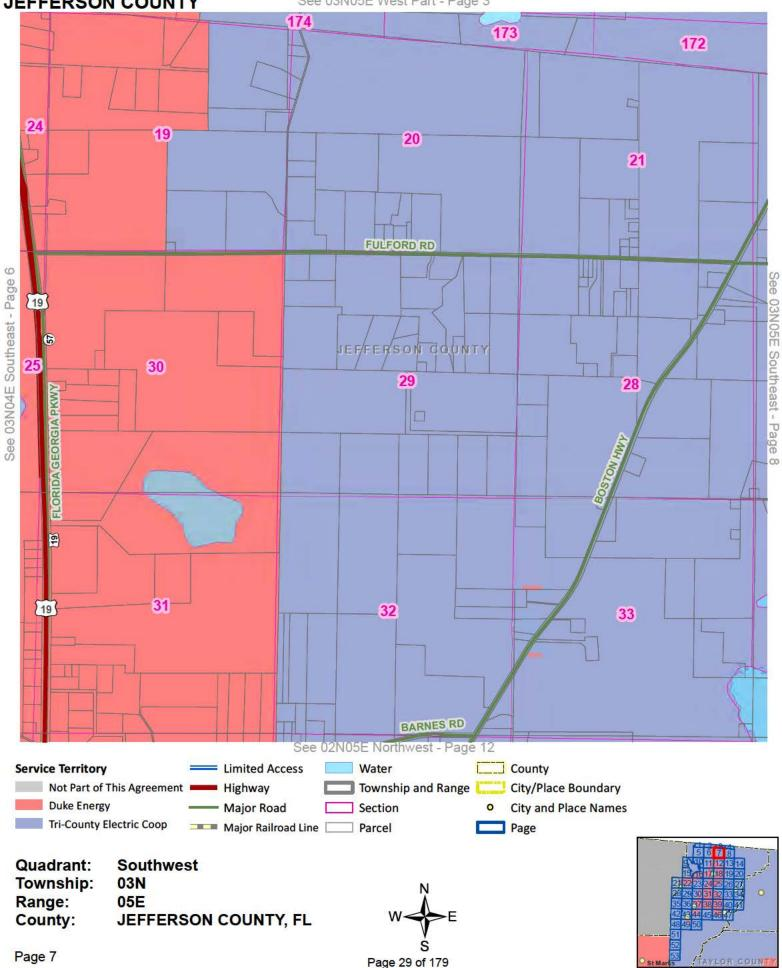
DUKE ENERGY - TRI COUNTY ELECTRIC CO-OP TERRITORIAL AGREEMENT JEFFERSON COUNTY See 03N04E Northwest - Page 1



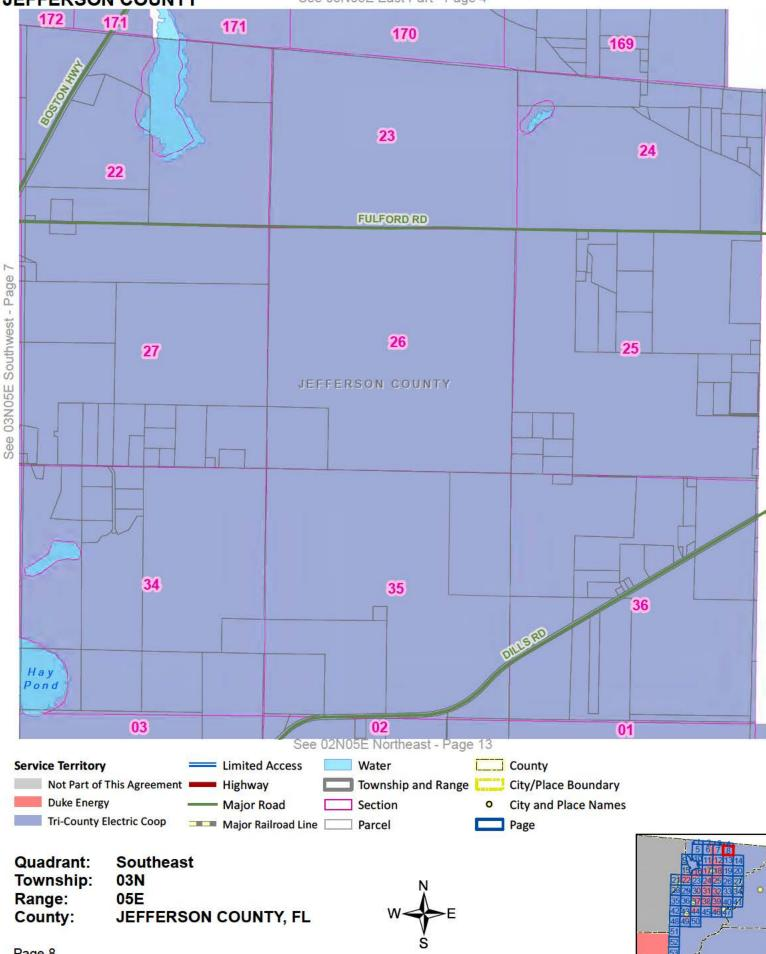


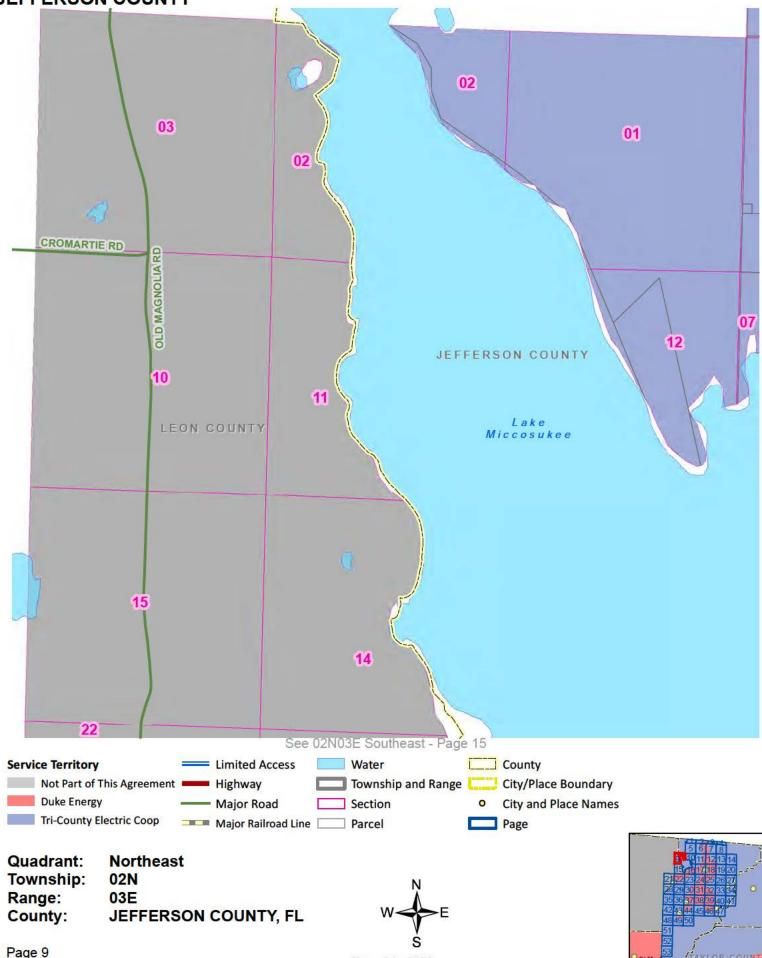


DUKE ENERGY - TRI COUNTY ELECTRIC CO-OP TERRITORIAL AGREEMENT JEFFERSON COUNTY See 03N05E West Part - Page 3

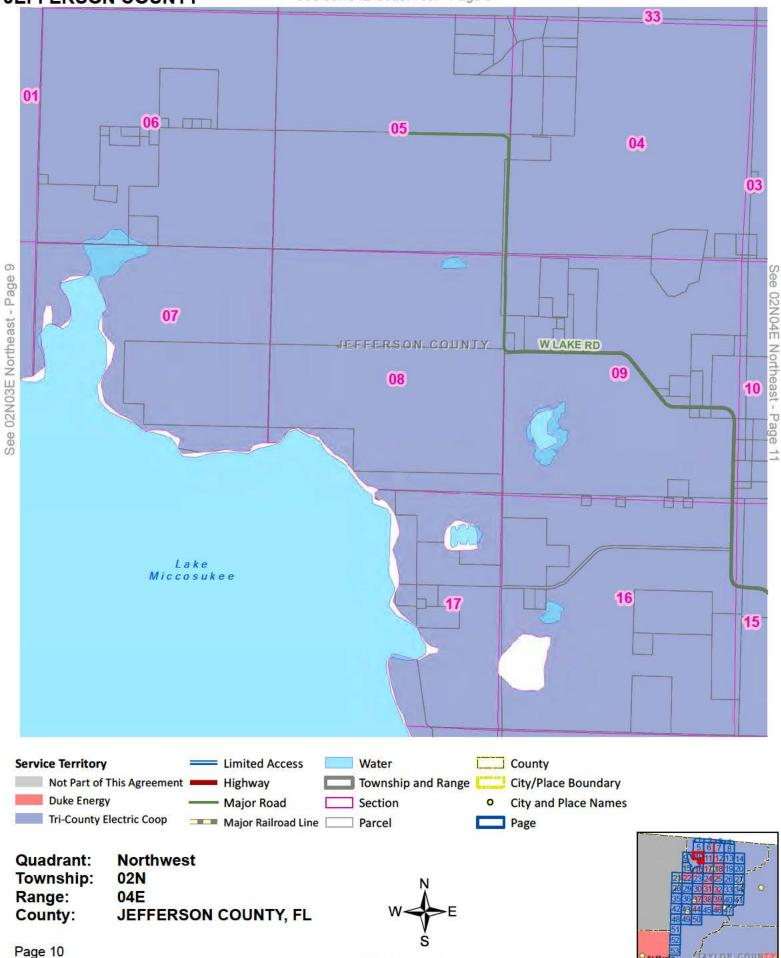


DUKE ENERGY - TRI COUNTY ELECTRIC CO-OP TERRITORIAL AGREEMENT JEFFERSON COUNTY See 03N05E East Part - Page 4



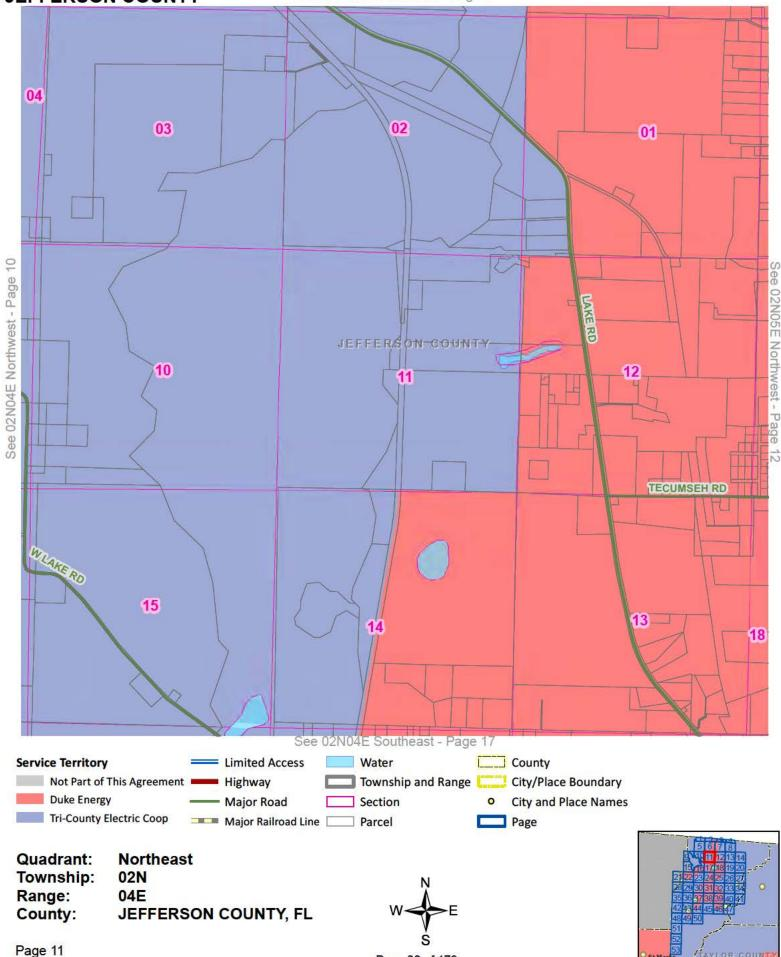


See 03N04E Southwest - Page 5



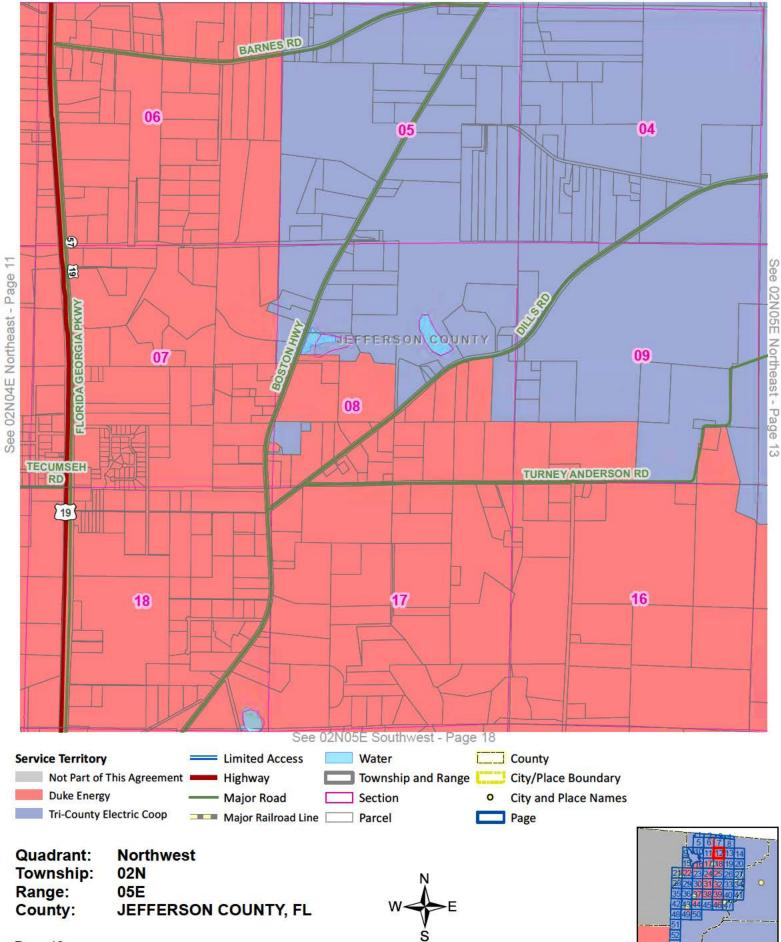
Page 32 of 179

See 03N04E Southeast - Page 6



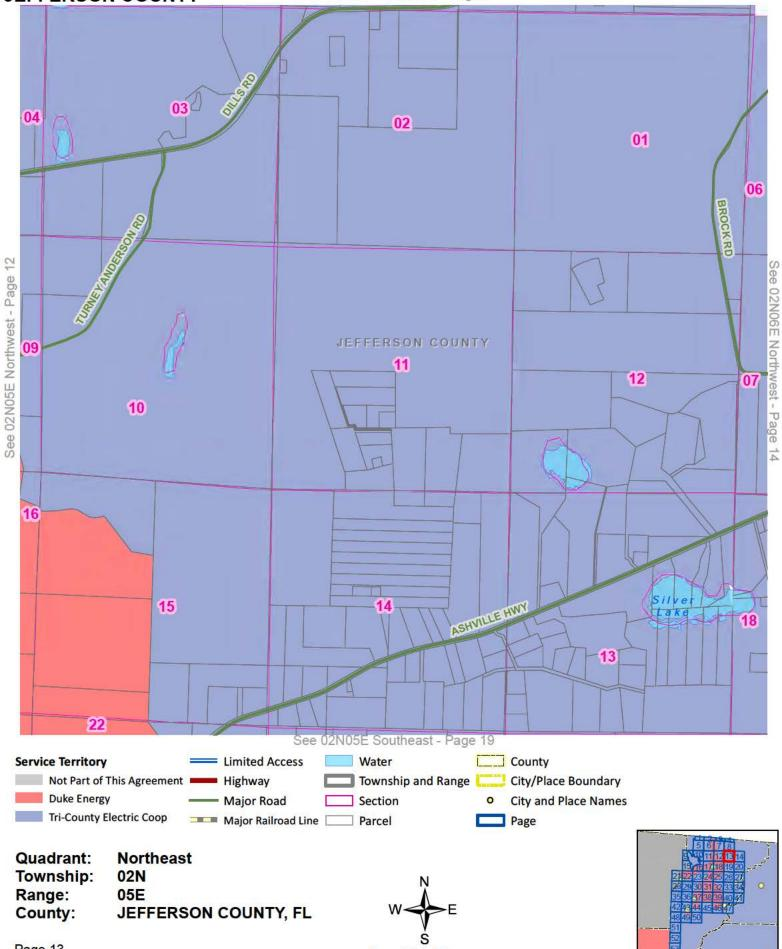
Page 33 of 179

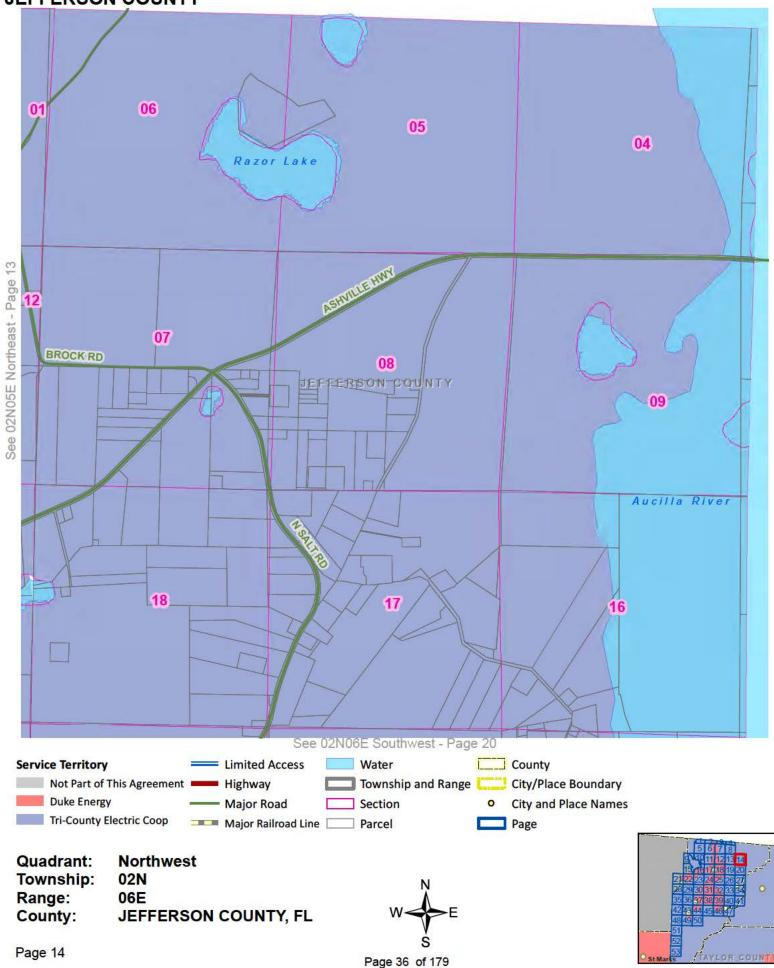
DUKE ENERGY - TRI COUNTY ELECTRIC CO-OP TERRITORIAL AGREEMENT JEFFERSON COUNTY See 03N05E Southwest - Page 7



TAYLOR COUNT

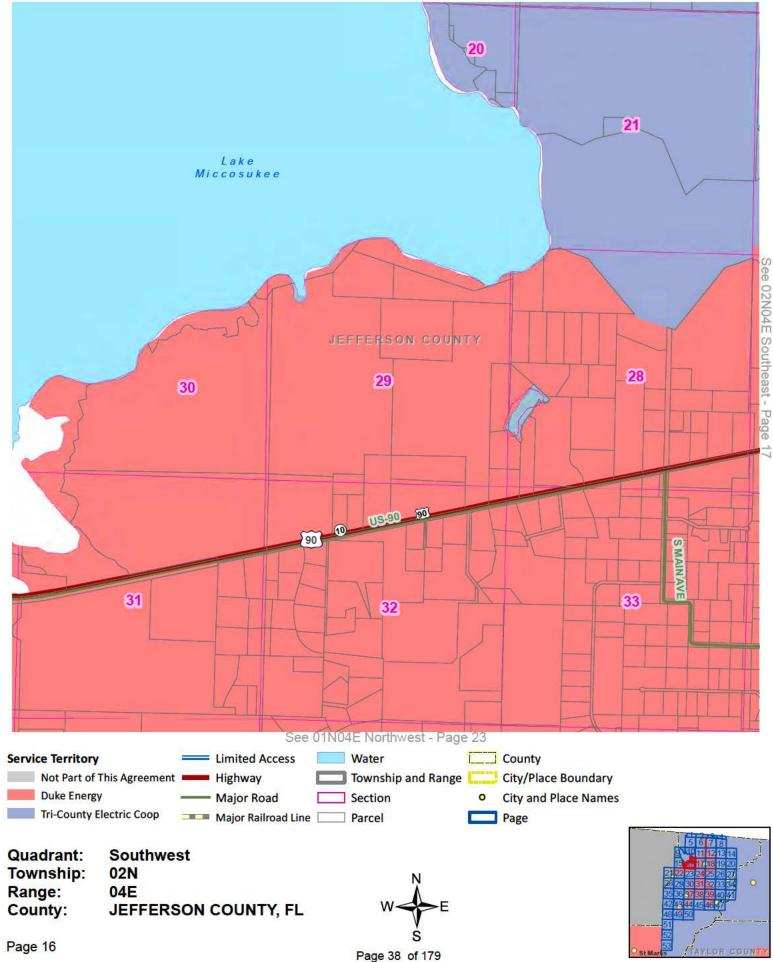
DUKE ENERGY - TRI COUNTY ELECTRIC CO-OP TERRITORIAL AGREEMENT JEFFERSON COUNTY See 03N05E Southeast - Page 8



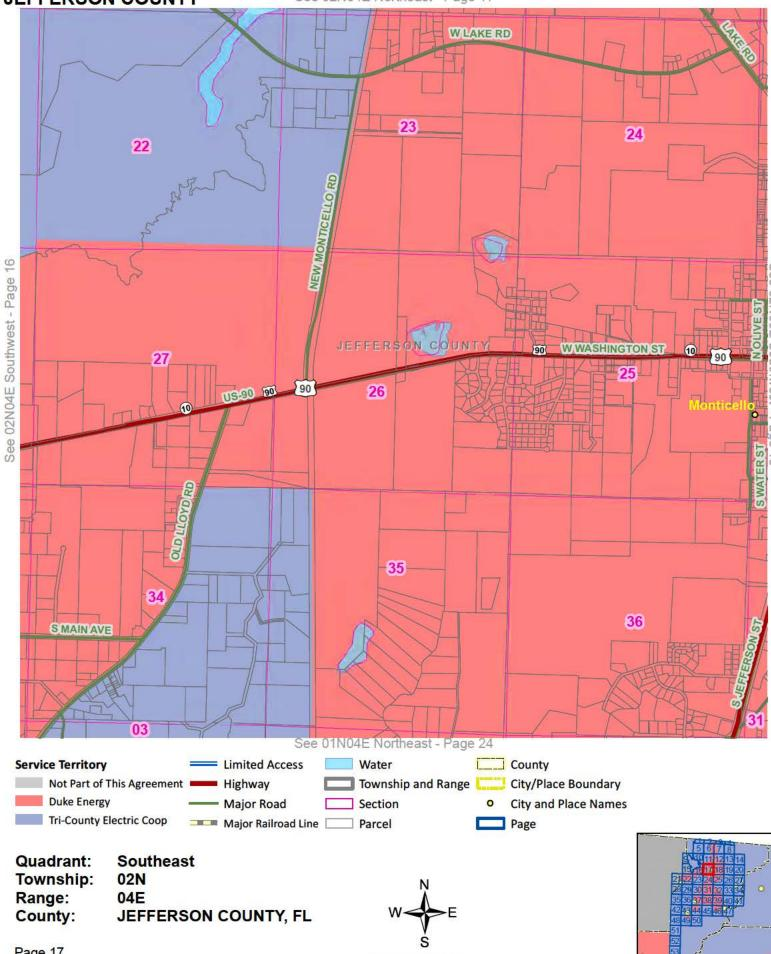


DUKE ENERGY - TRI COUNTY ELECTRIC CO-OP TERRITORIAL AGREEMENT JEFFERSON COUNTY See 02N03E Northeast



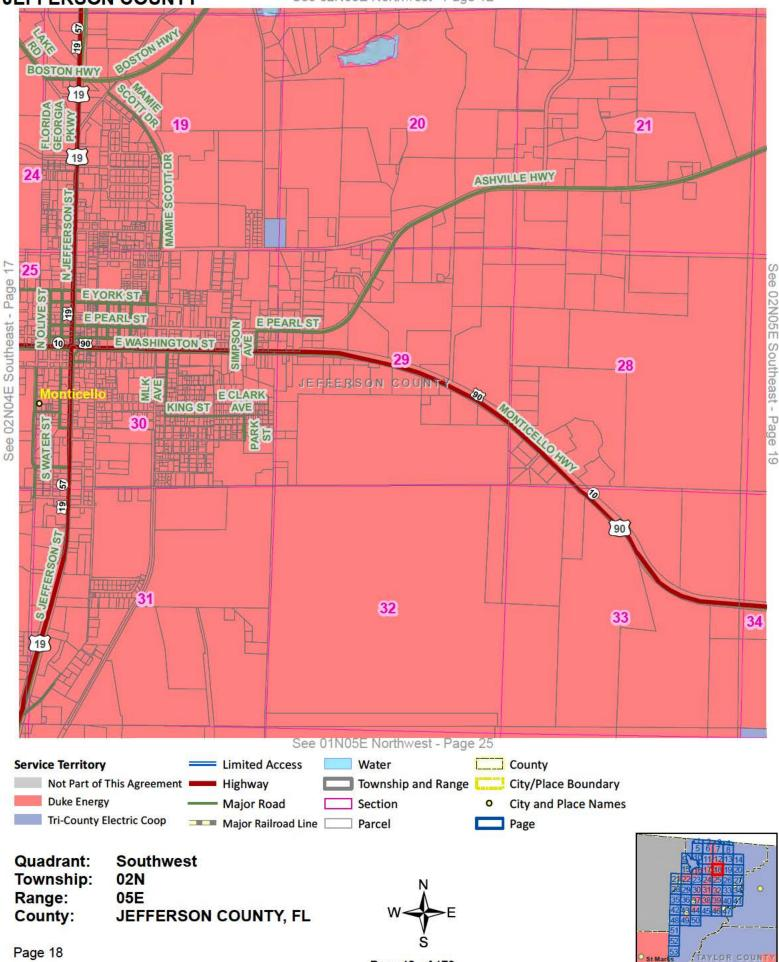


DUKE ENERGY - TRI COUNTY ELECTRIC CO-OP TERRITORIAL AGREEMENT JEFFERSON COUNTY See 02N04E Northeast - Page 11

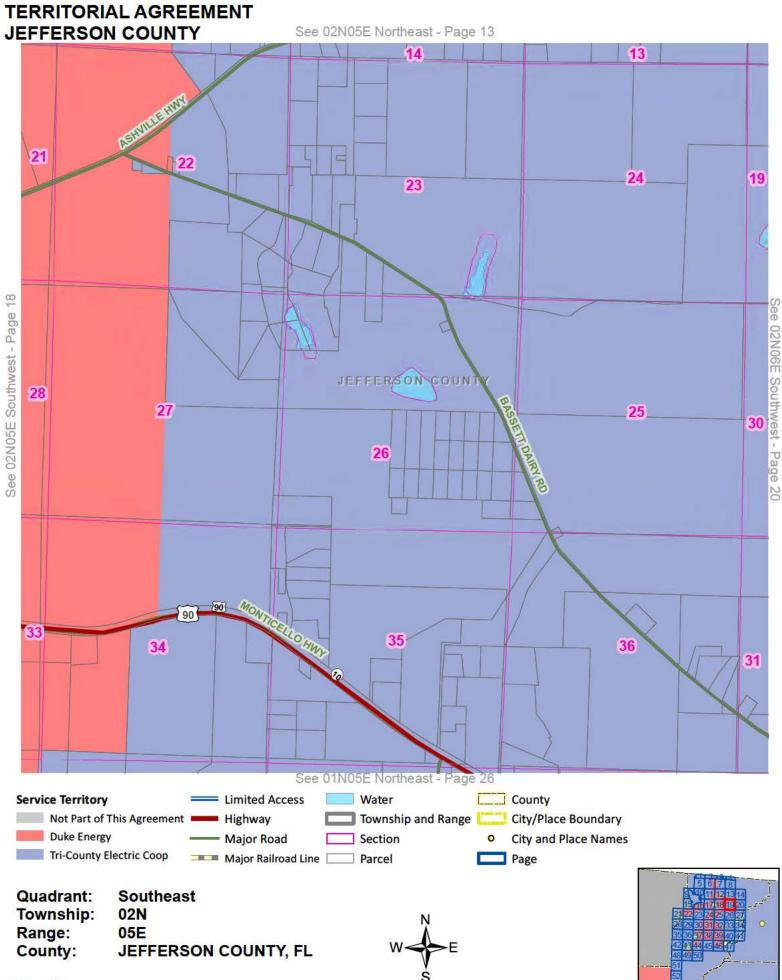


υ



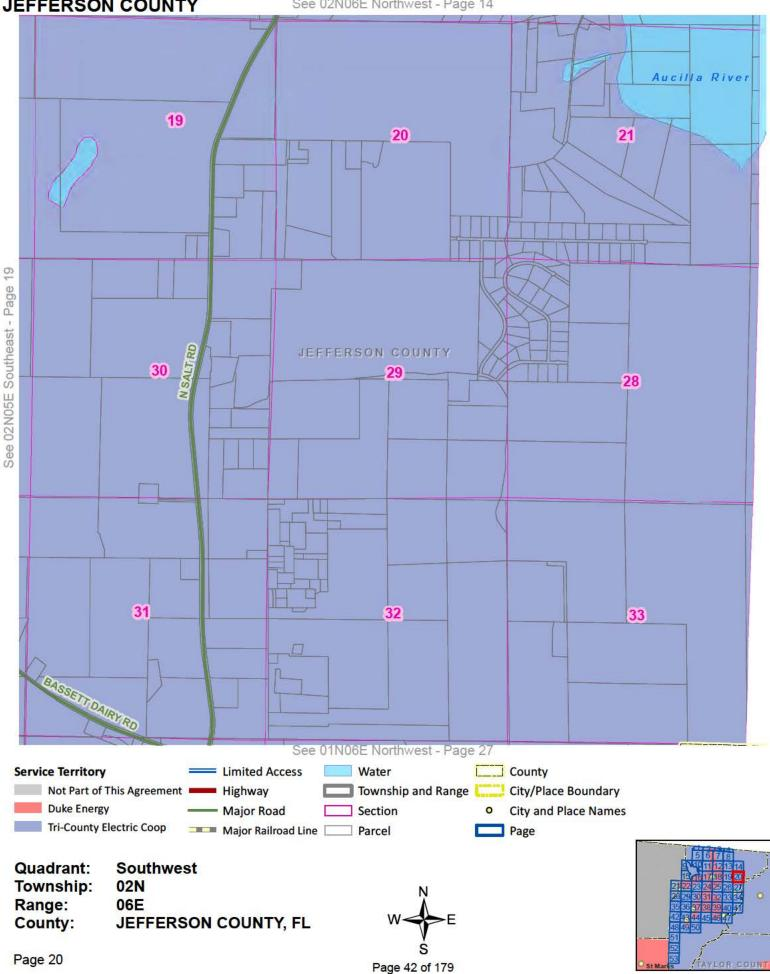


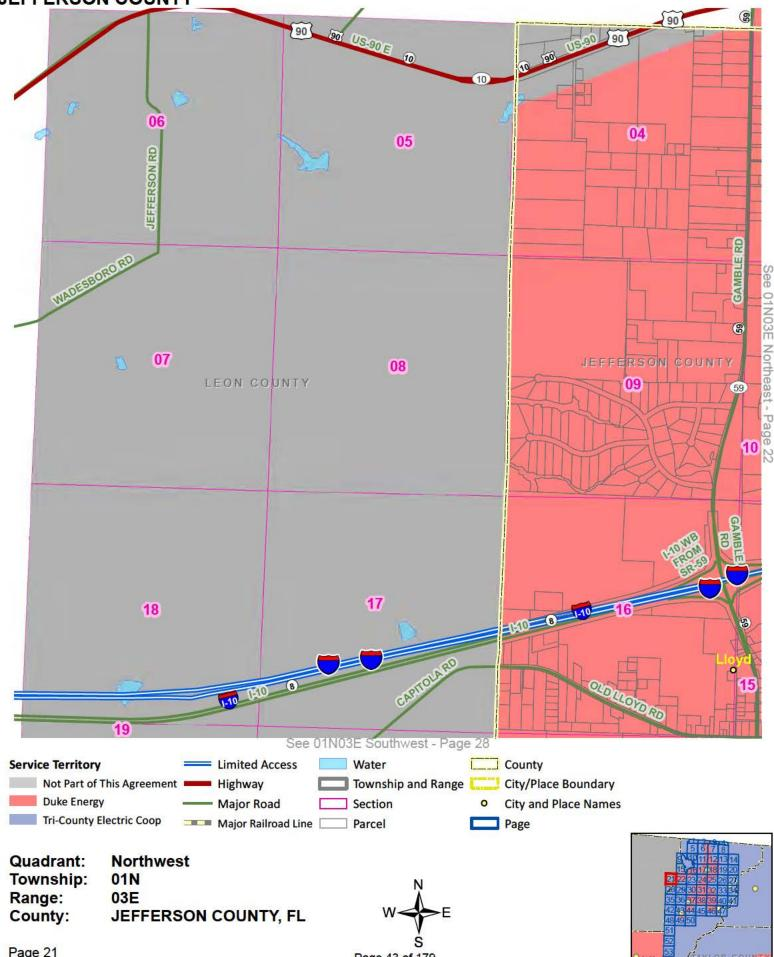
Page 40 of 179



DUKE ENERGY - TRI COUNTY ELECTRIC CO-OP

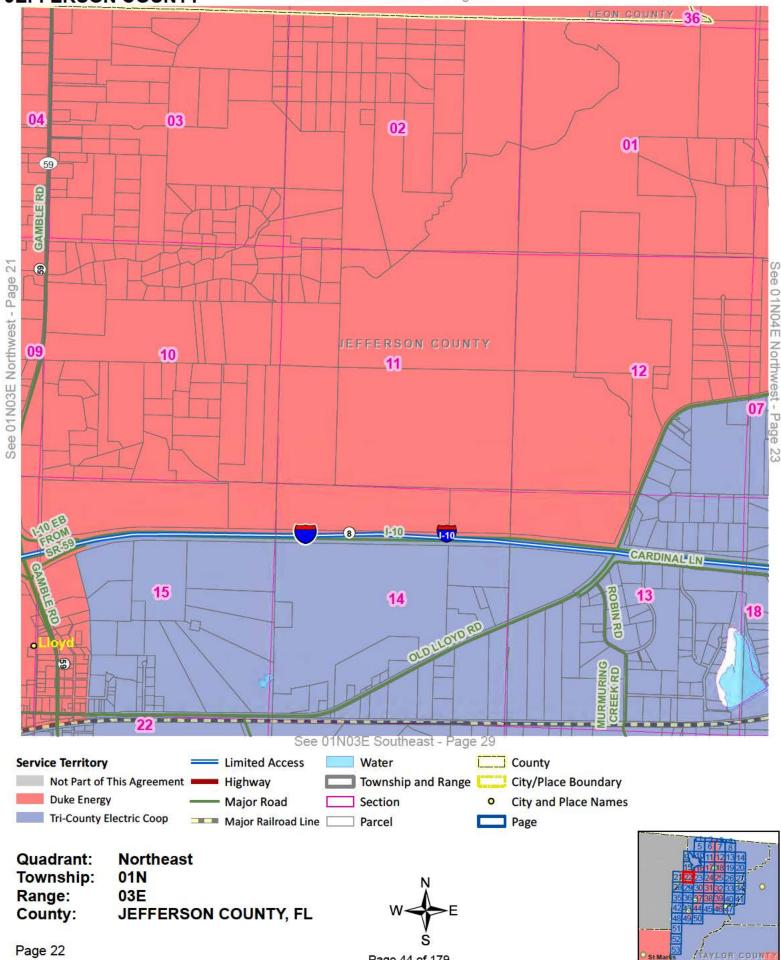





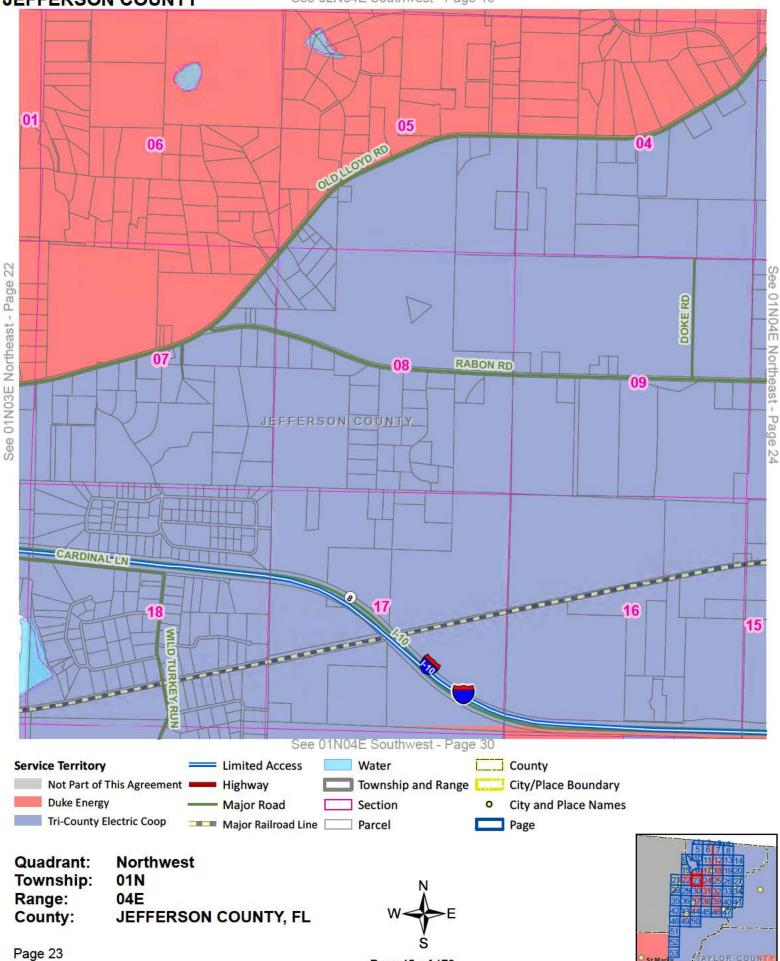


Page 43 of 179

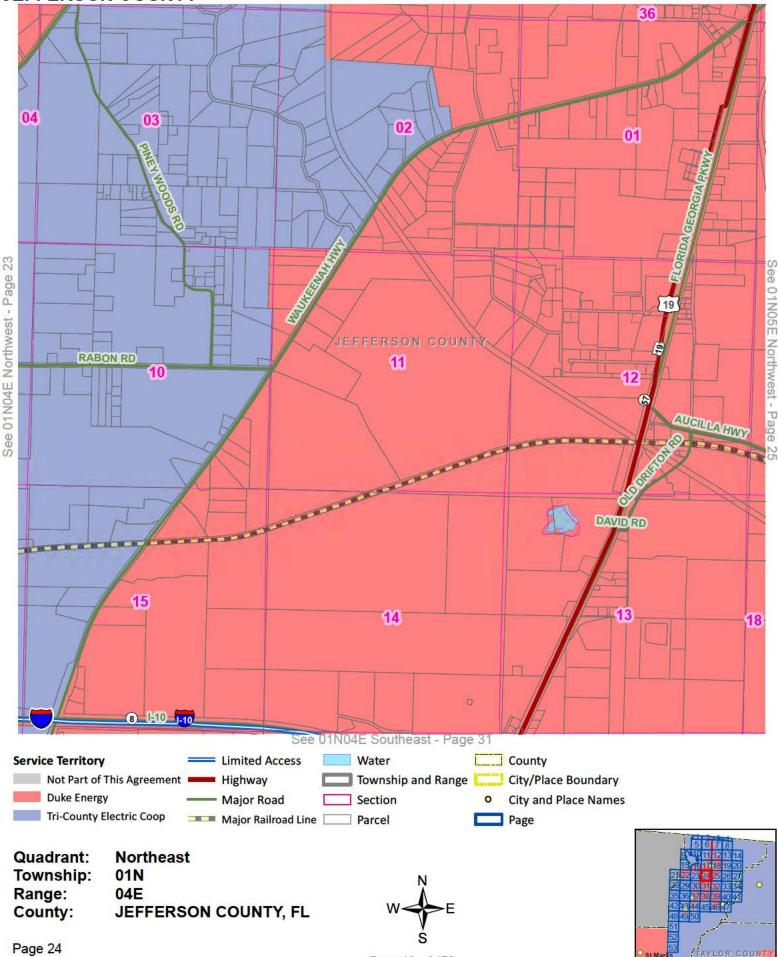
DUKE ENERGY - TRI COUNTY ELECTRIC CO-OP TERRITORIAL AGREEMENT JEFFERSON COUNTY See 02N03E Southeast - Page 15





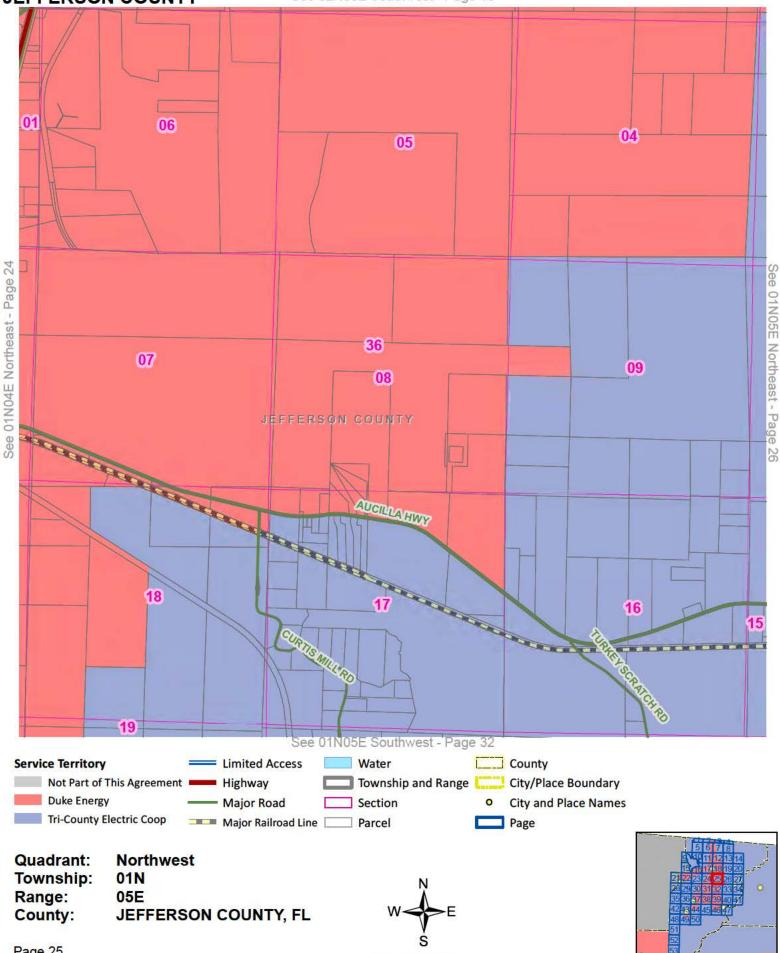


See 02N04E Southeast - Page 17

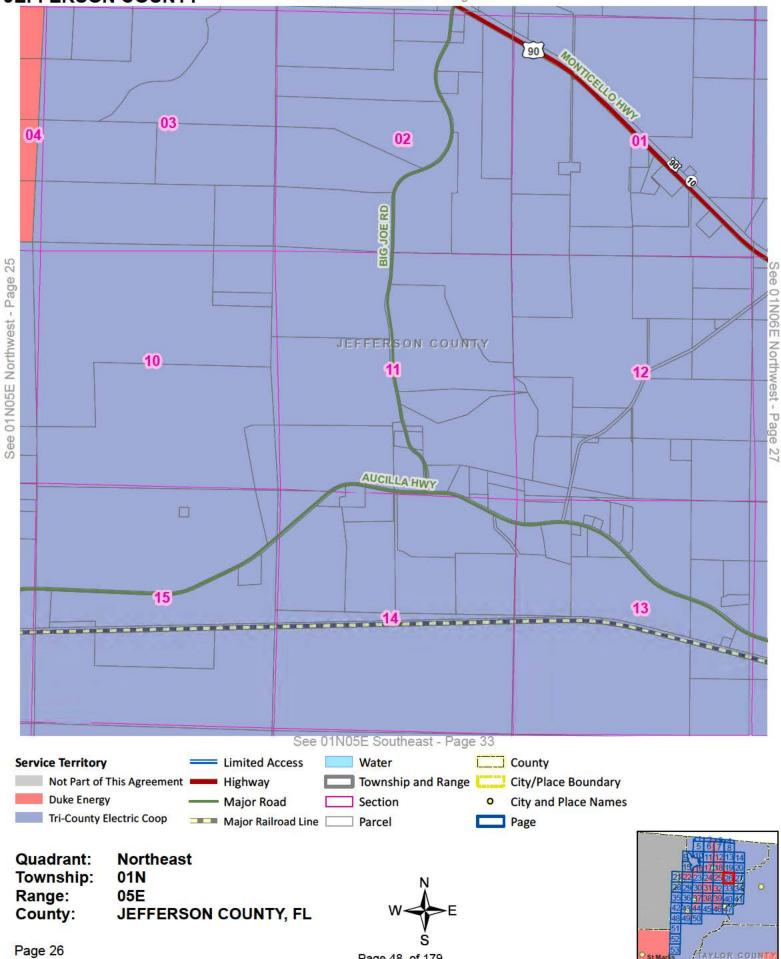


Page 46 of 179

DUKE ENERGY - TRI COUNTY ELECTRIC CO-OP TERRITORIAL AGREEMENT JEFFERSON COUNTY See 02N05E Southwest - Page 18

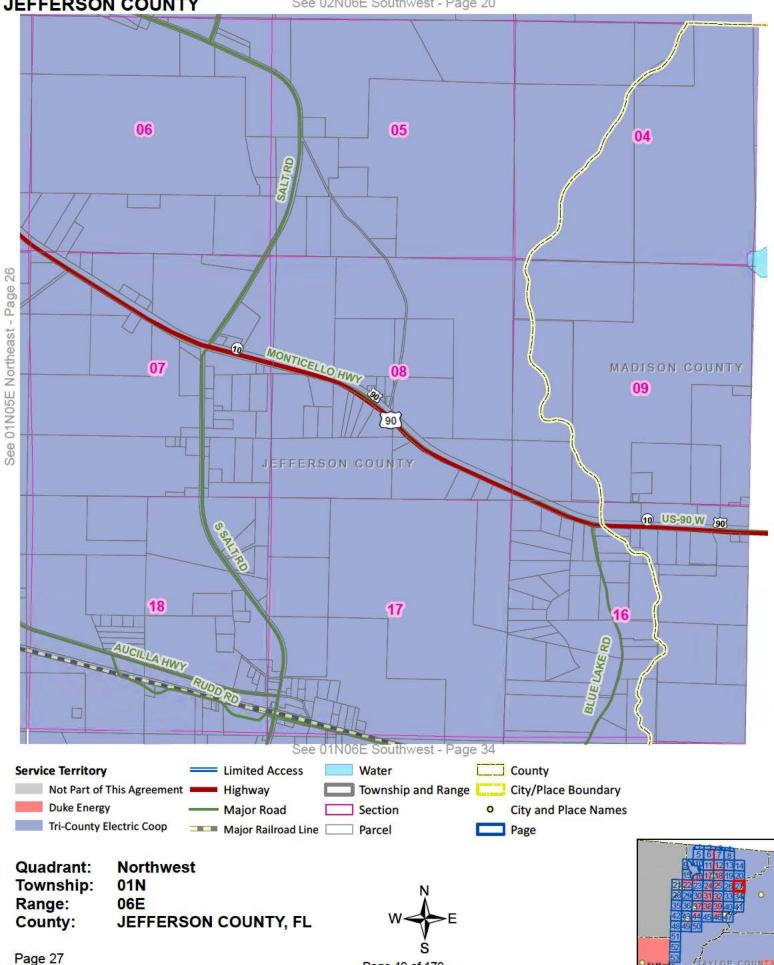


DUKE ENERGY - TRI COUNTY ELECTRIC CO-OP TERRITORIAL AGREEMENT JEFFERSON COUNTY See 02N05E Southeast - Page 19

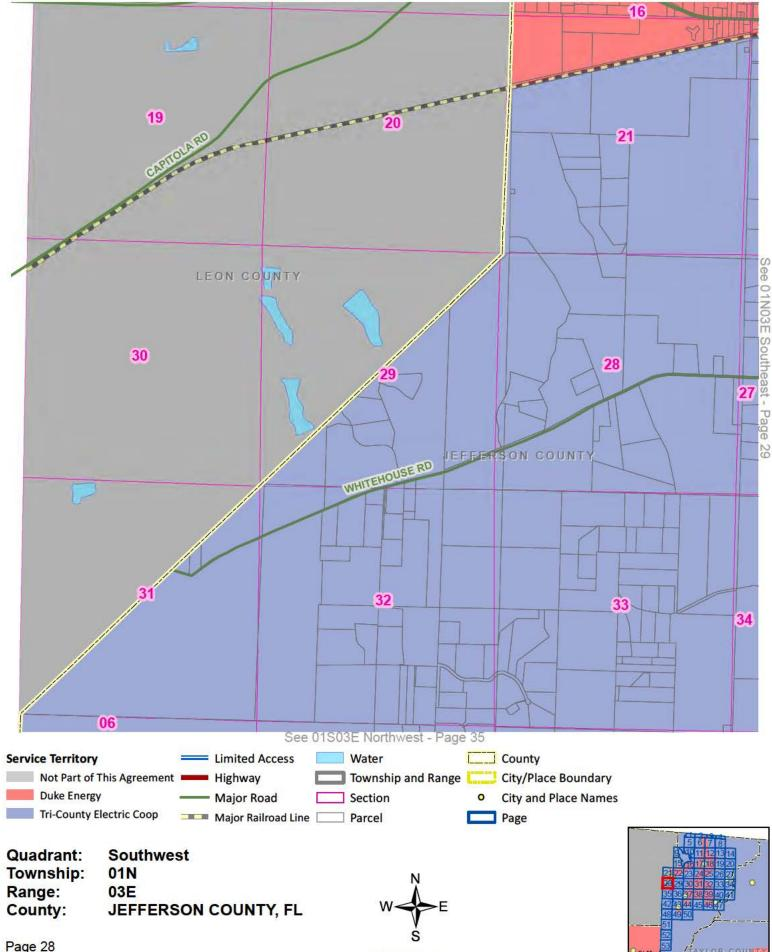


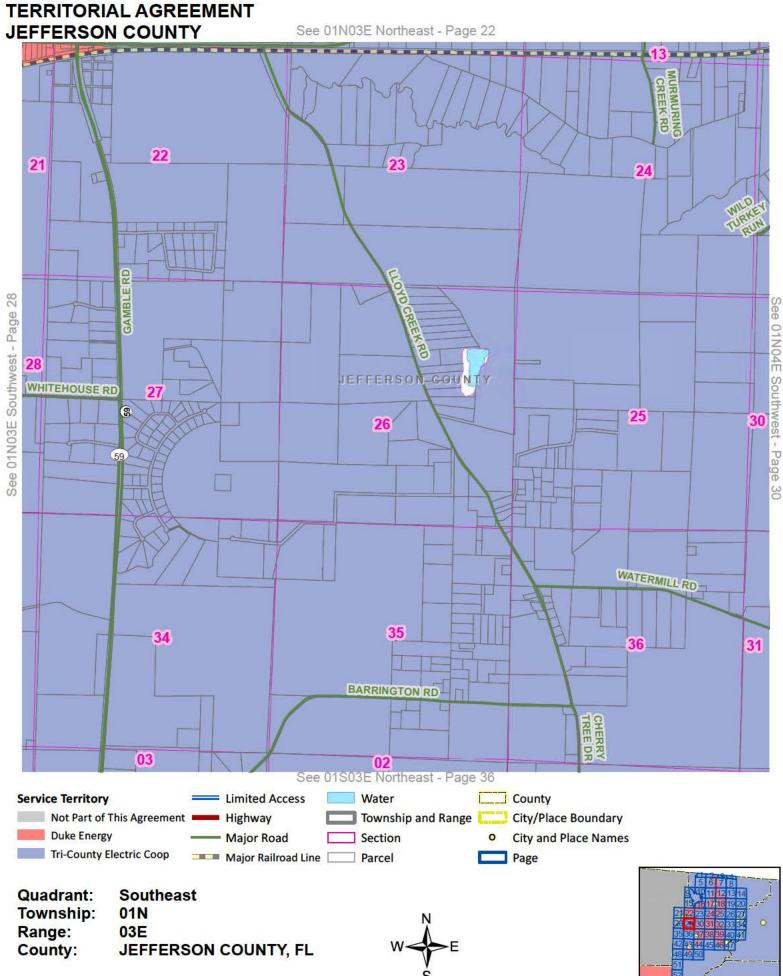
Page 48 of 179







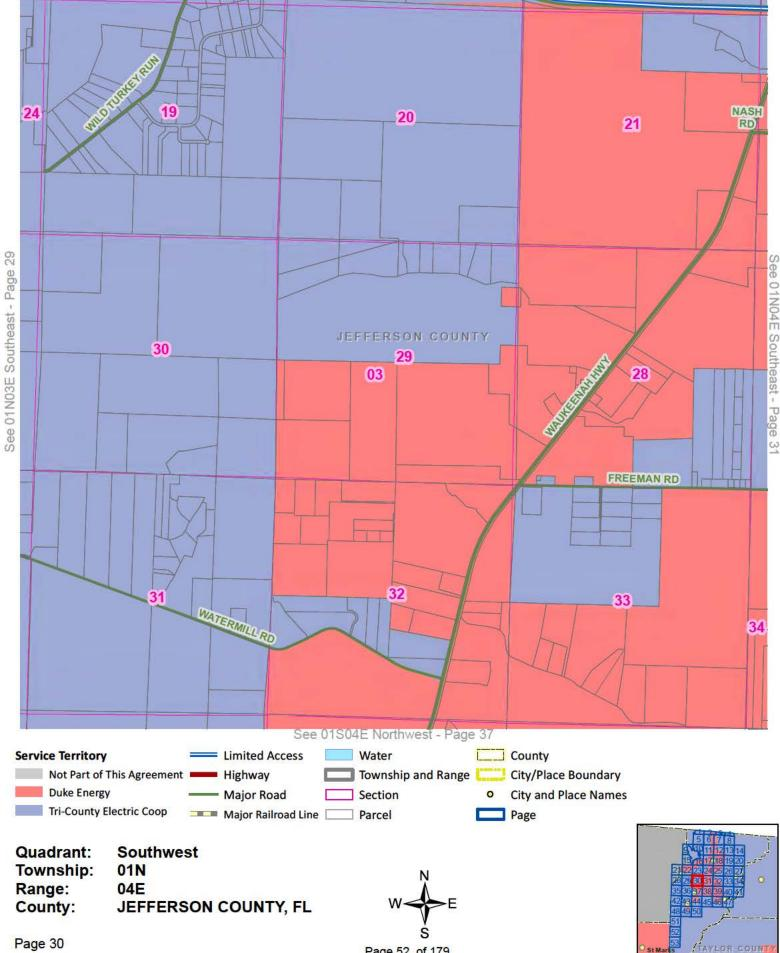




DUKE ENERGY - TRI COUNTY ELECTRIC CO-OP TERRITORIAL AGREEMENT

YLOR COUN

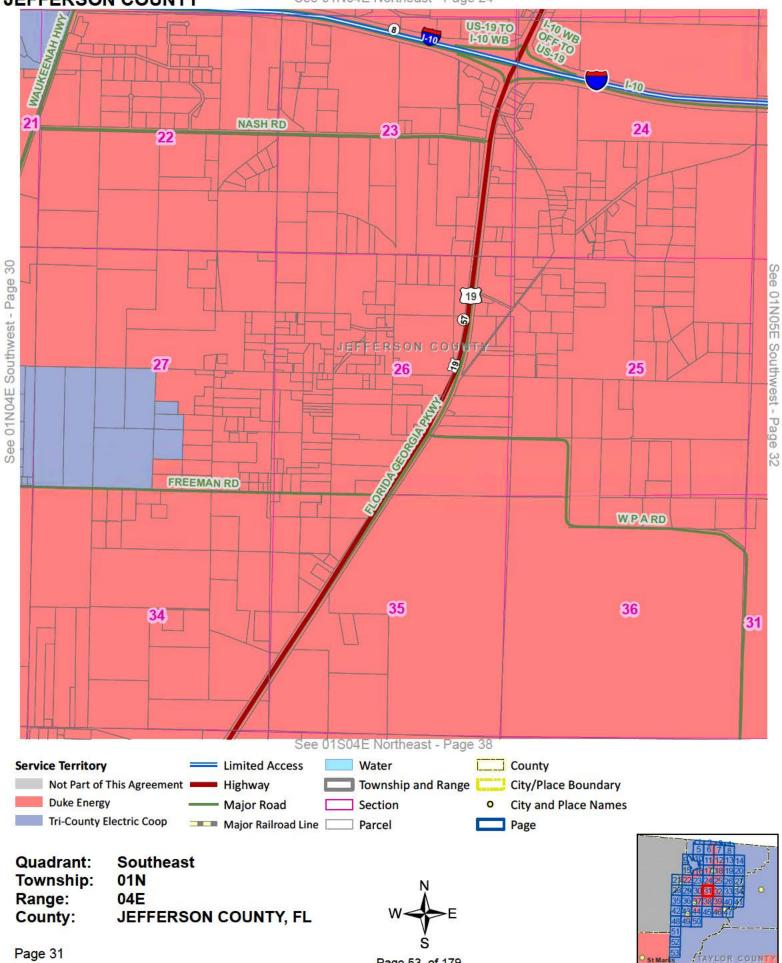
DUKE ENERGY - TRI COUNTY ELECTRIC CO-OP TERRITORIAL AGREEMENT JEFFERSON COUNTY See 01N04E Northwest - Page 23



Page 30

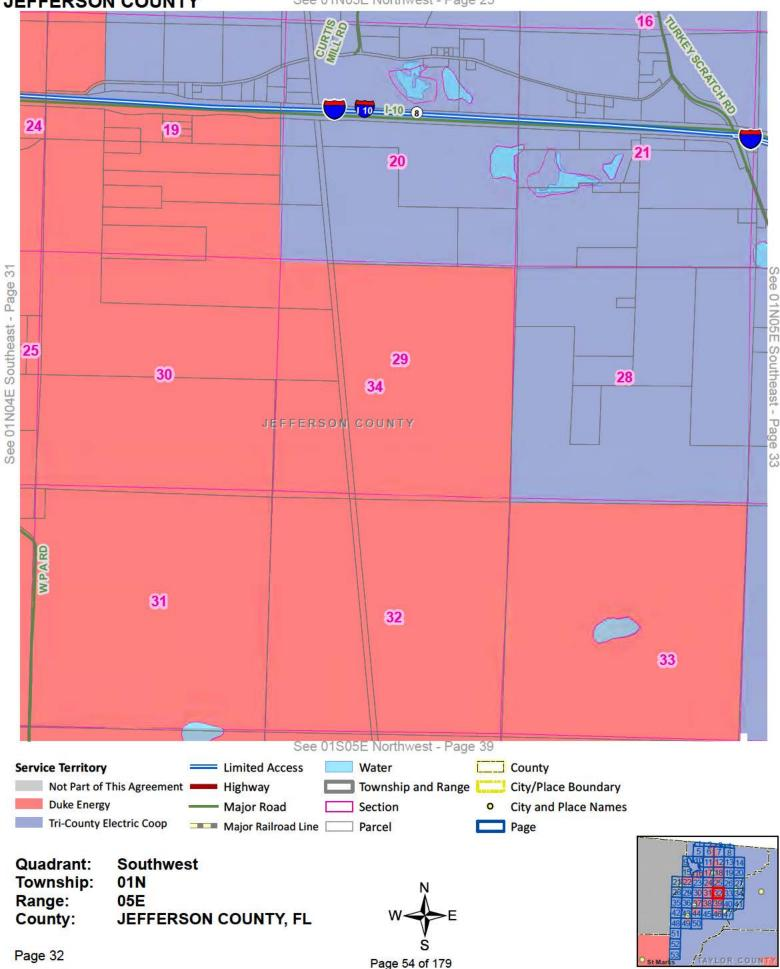
Page 52 of 179

See 01N04E Northeast - Page 24

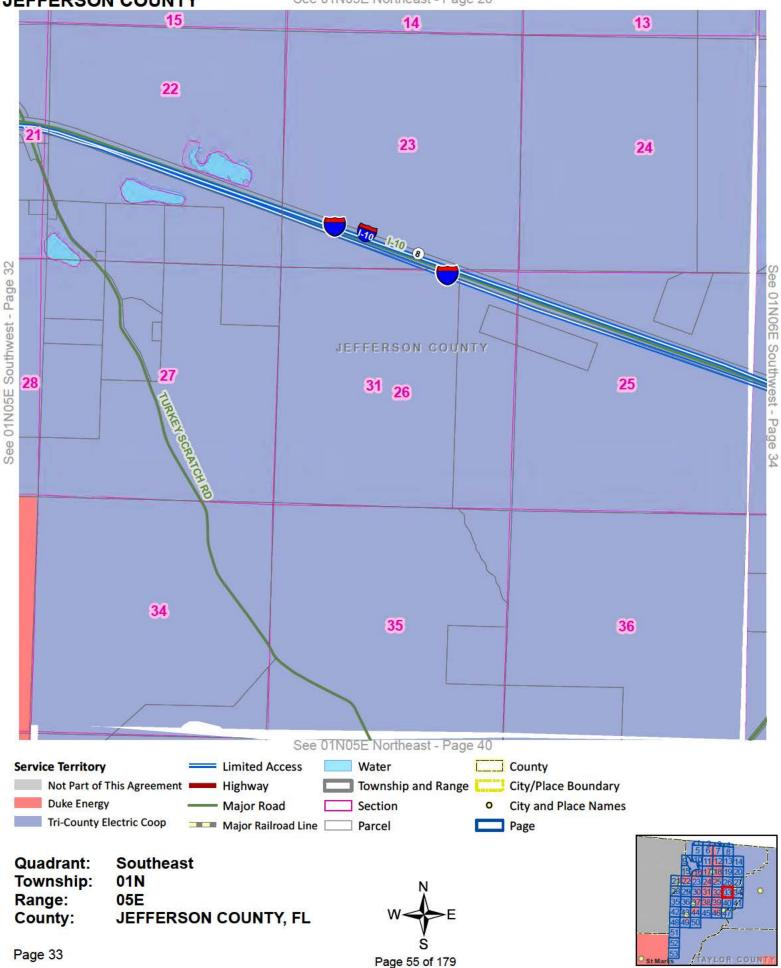


Page 53 of 179

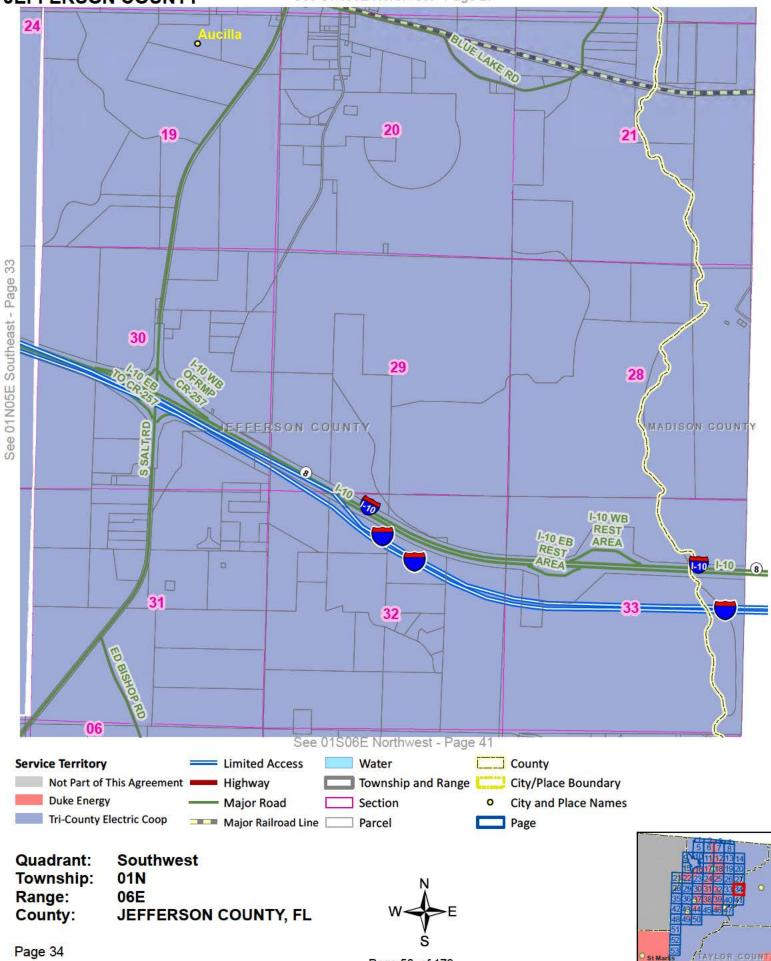




See 01N05E Northeast - Page 26



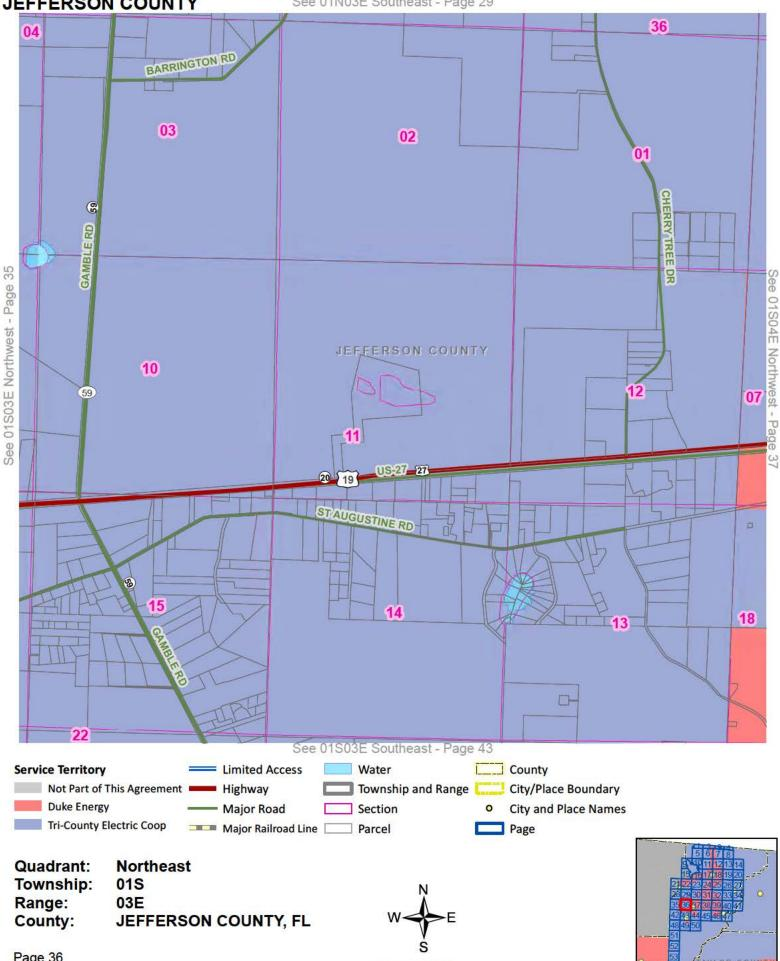
See 01N06E Northwest - Page 27



See 01N03E Southwest - Page 28

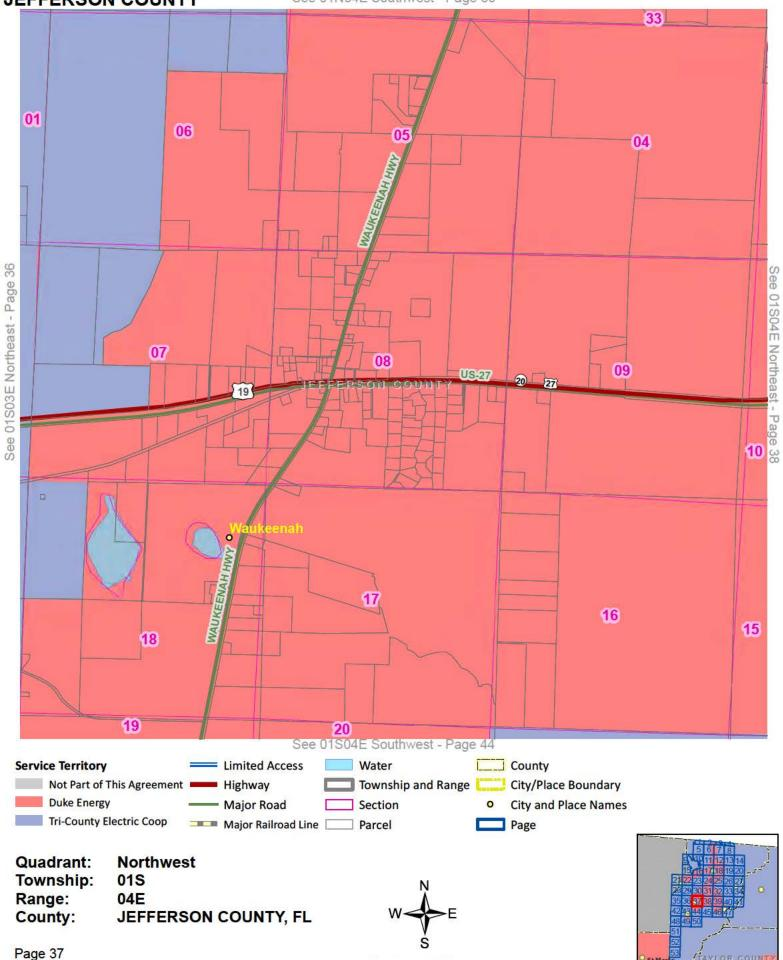


DUKE ENERGY - TRI COUNTY ELECTRIC CO-OP TERRITORIAL AGREEMENT JEFFERSON COUNTY See 01N03E Southeast - Page 29



Page 58 of 179

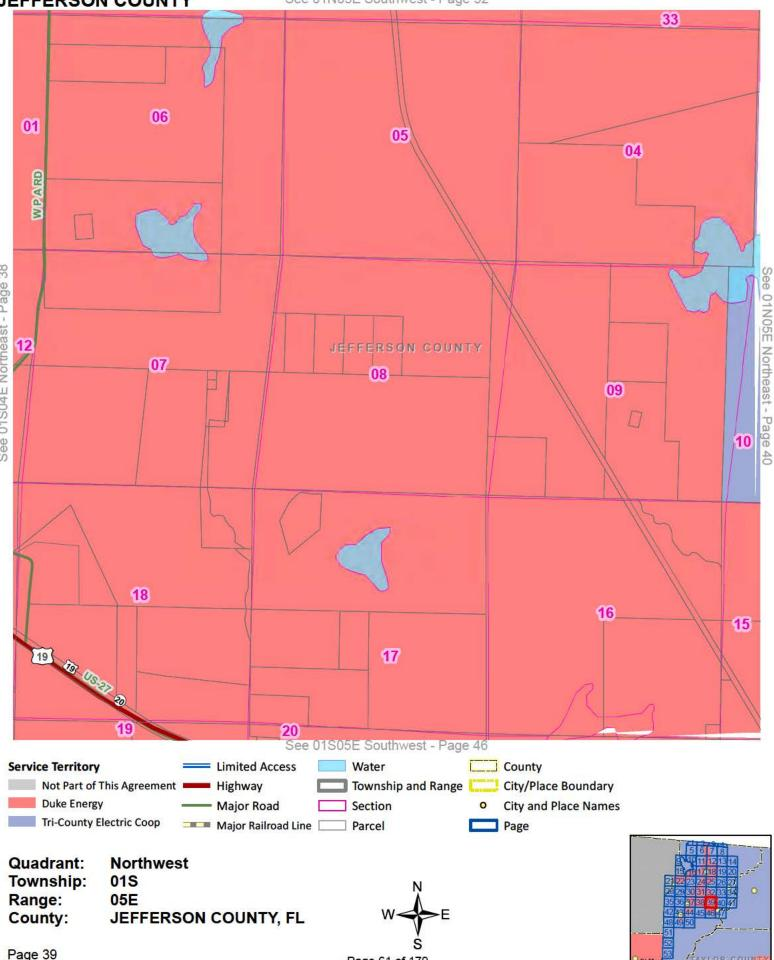
See 01N04E Southwest - Page 30



DUKE ENERGY - TRI COUNTY ELECTRIC CO-OP TERRITORIAL AGREEMENT JEFFERSON COUNTY See 01N04E Southeast - Page 31

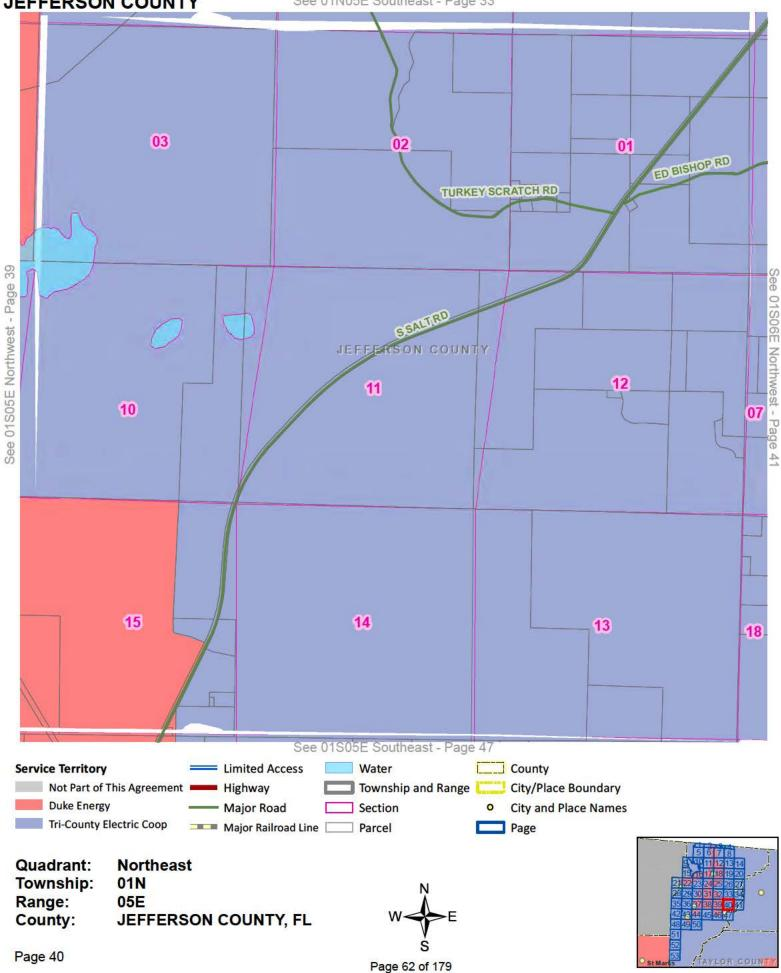


See 01N05E Southwest - Page 32

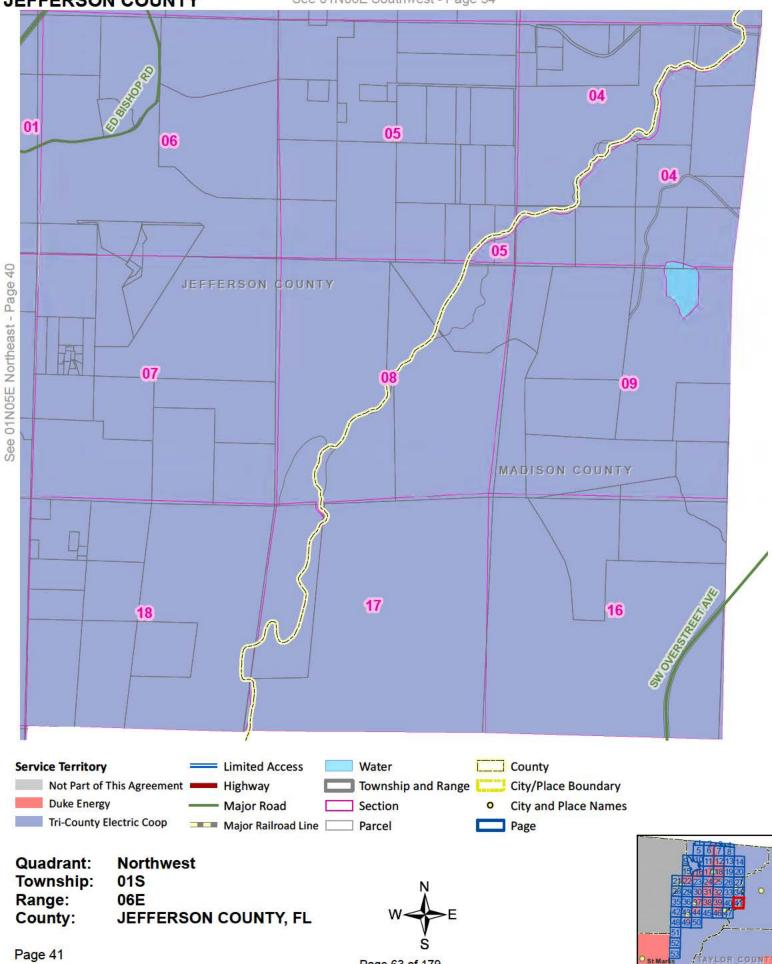


Page 61 of 179

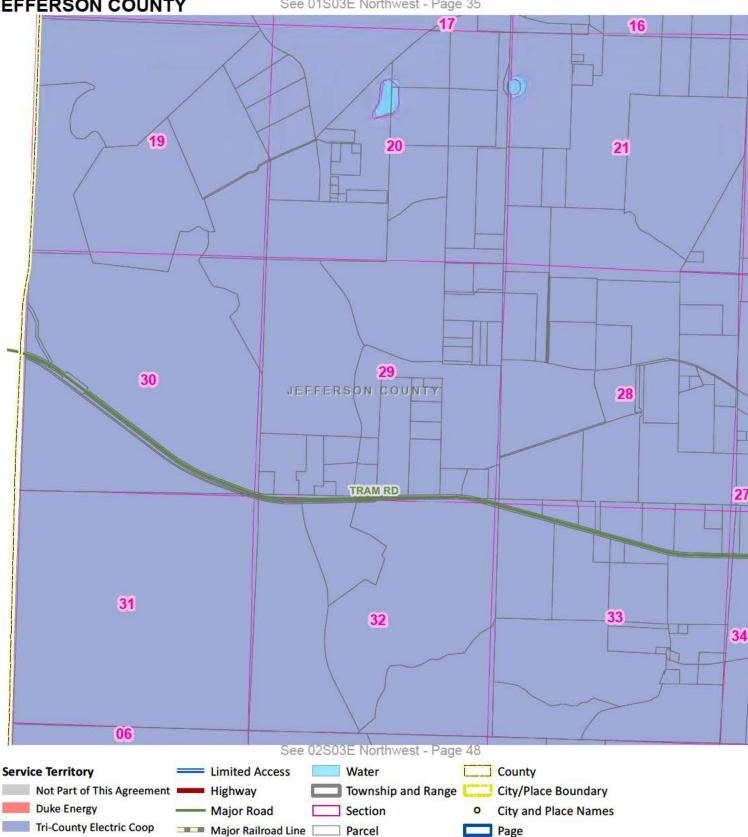
DUKE ENERGY - TRI COUNTY ELECTRIC CO-OP TERRITORIAL AGREEMENT JEFFERSON COUNTY See 01N05E Southeast - Page 33







DUKE ENERGY - TRI COUNTY ELECTRIC CO-OP TERRITORIAL AGREEMENT JEFFERSON COUNTY See 01S03E Northwest - Page 35



Quadrant:	Southwest
Township:	015
Range:	03E
County:	JEFFERSON COUNTY, FL



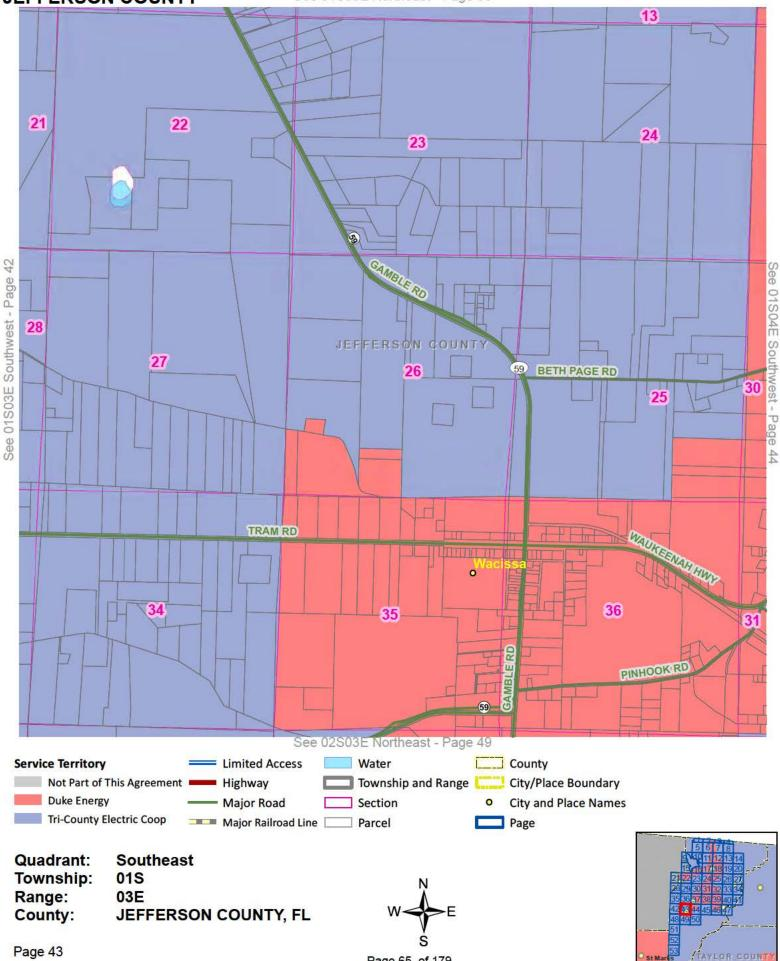


See 01S03E Southeast - Page 43

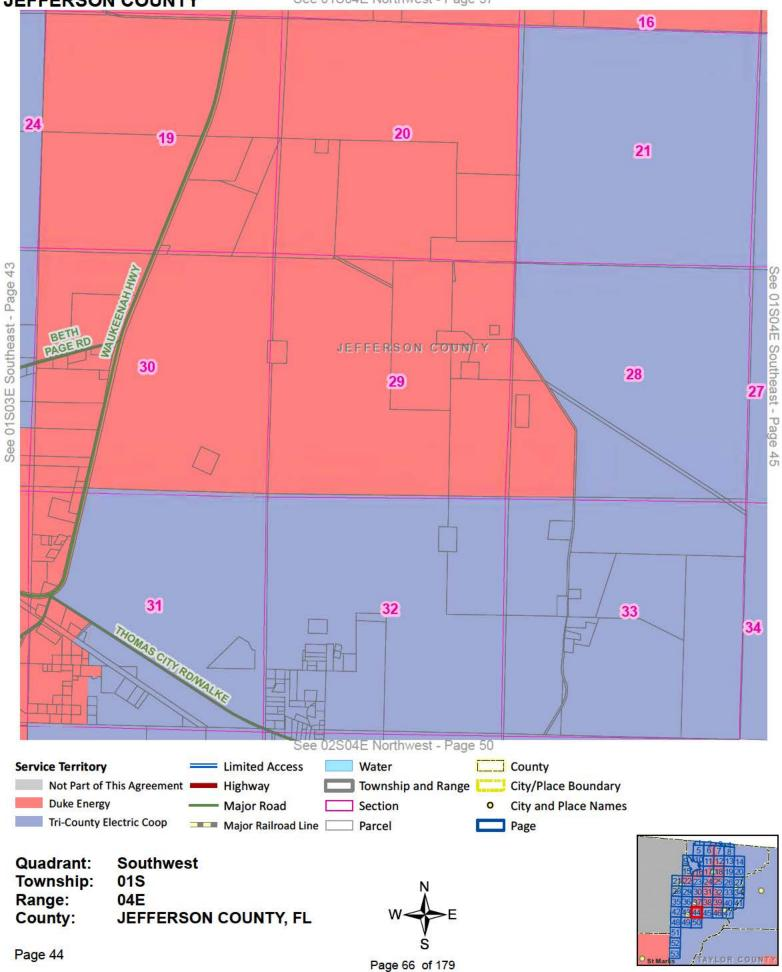
Page 42

Page 64 of 179

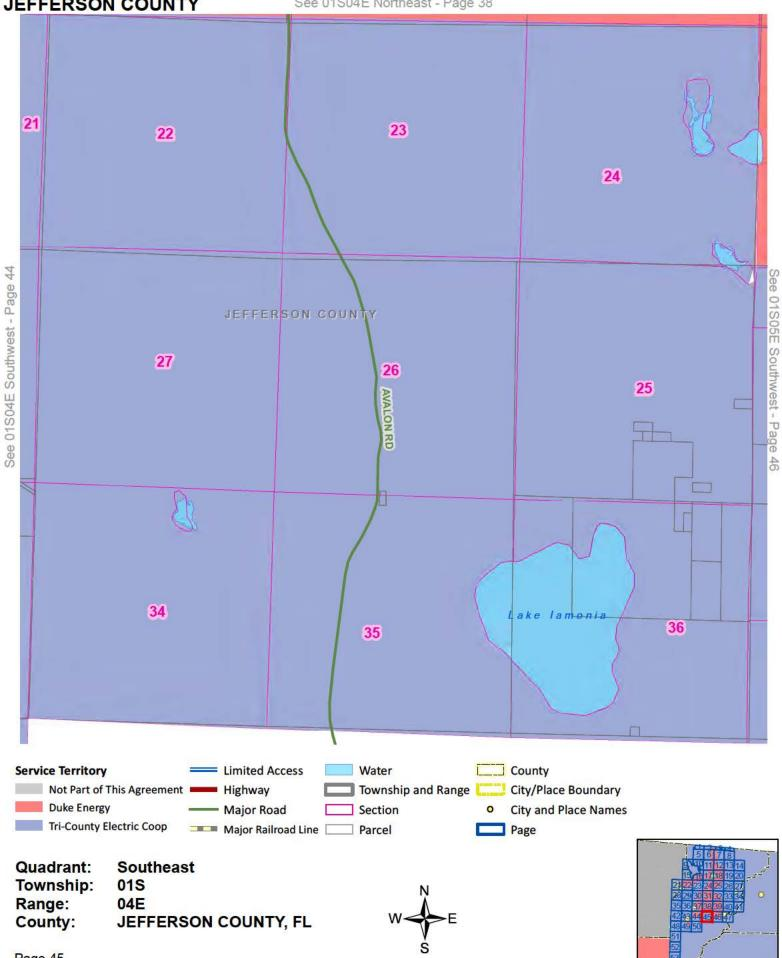
DUKE ENERGY - TRI COUNTY ELECTRIC CO-OP TERRITORIAL AGREEMENT JEFFERSON COUNTY See 01S03E Northeast - Page 36







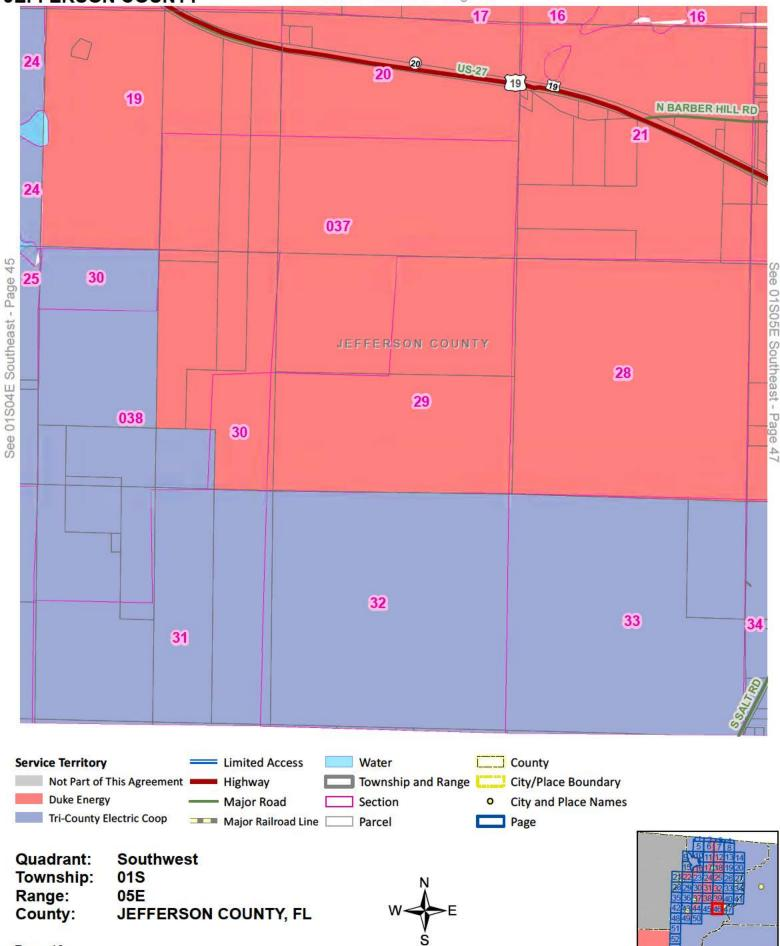




Page 45

Page 67 of 179

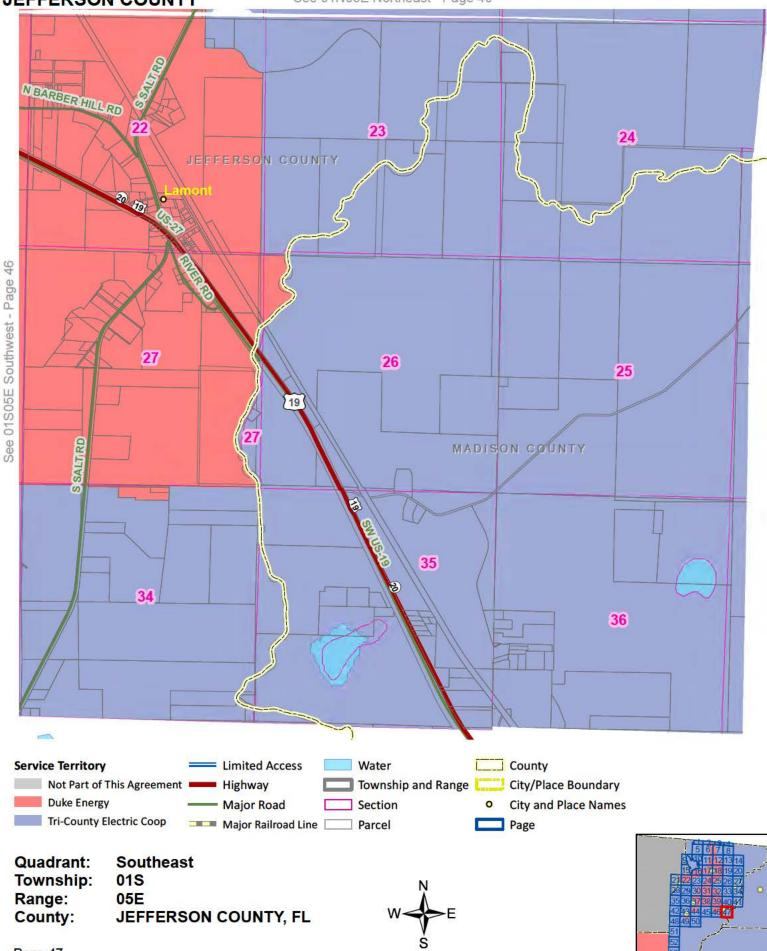
DUKE ENERGY - TRI COUNTY ELECTRIC CO-OP TERRITORIAL AGREEMENT JEFFERSON COUNTY See 01S05E Northwest - Page 39



Page 46

Page 68 of 179

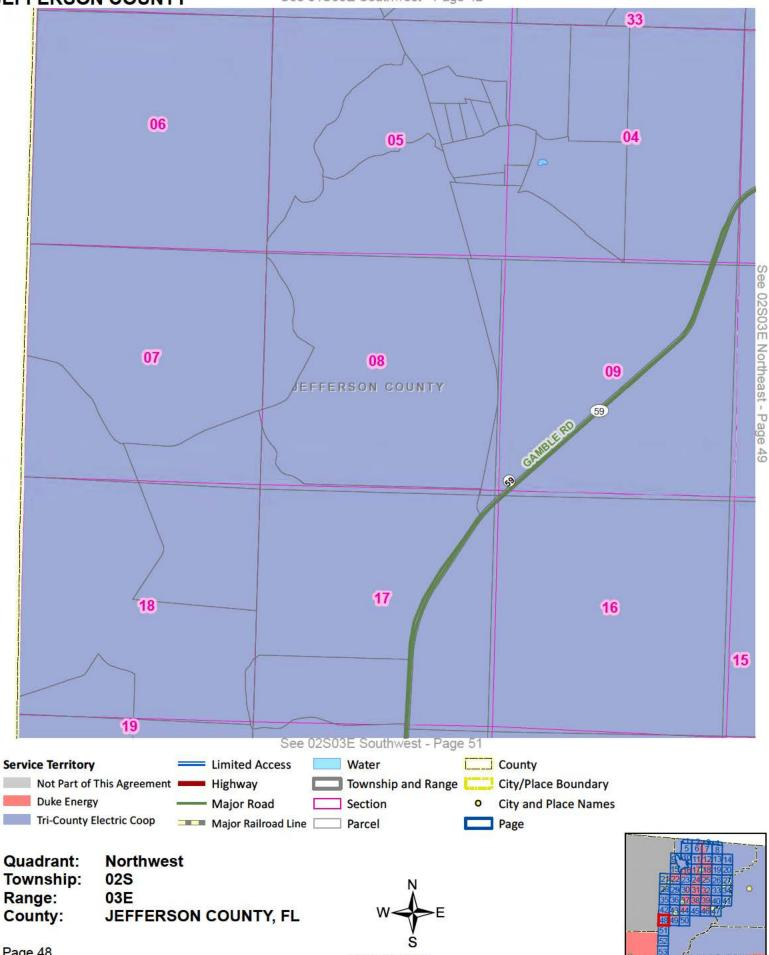
DUKE ENERGY - TRI COUNTY ELECTRIC CO-OP TERRITORIAL AGREEMENT JEFFERSON COUNTY See 01N05E Northeast - Page 40



Page 69 of 179

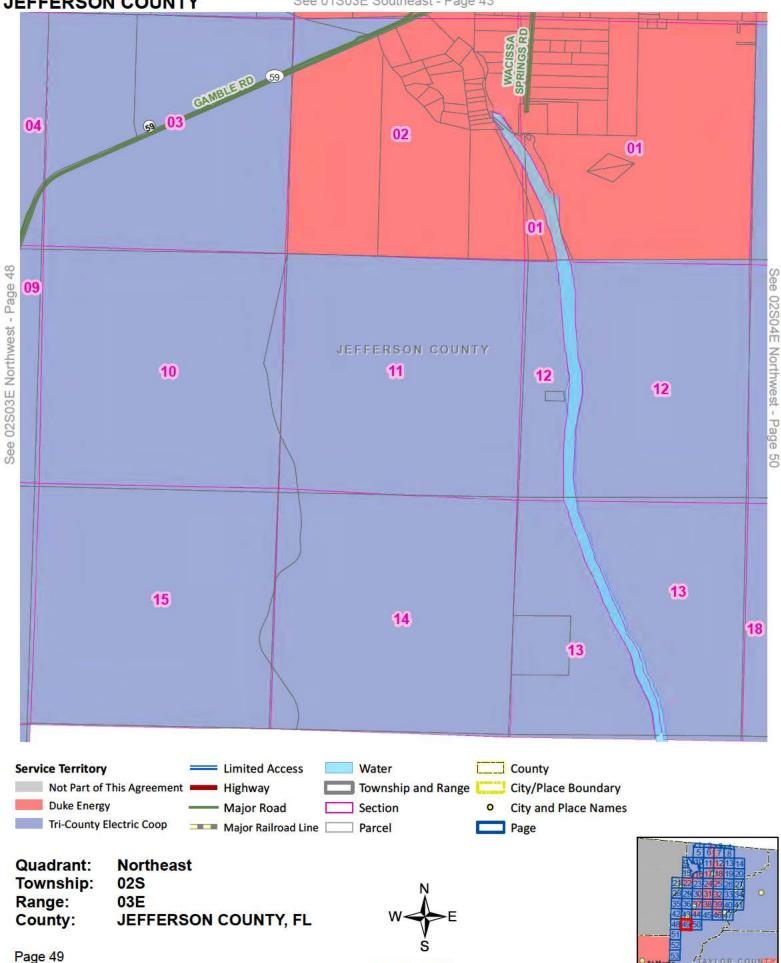
LOR COUN

See 01S03E Southwest - Page 42



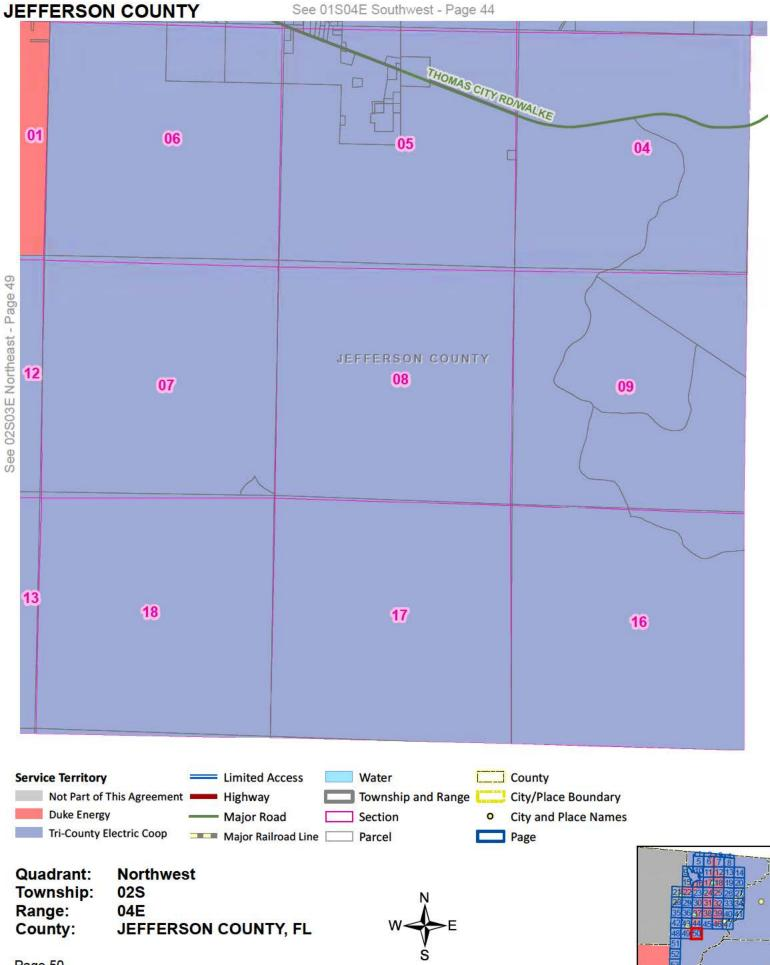


See 01S03E Southeast - Page 43



Page 71 of 179

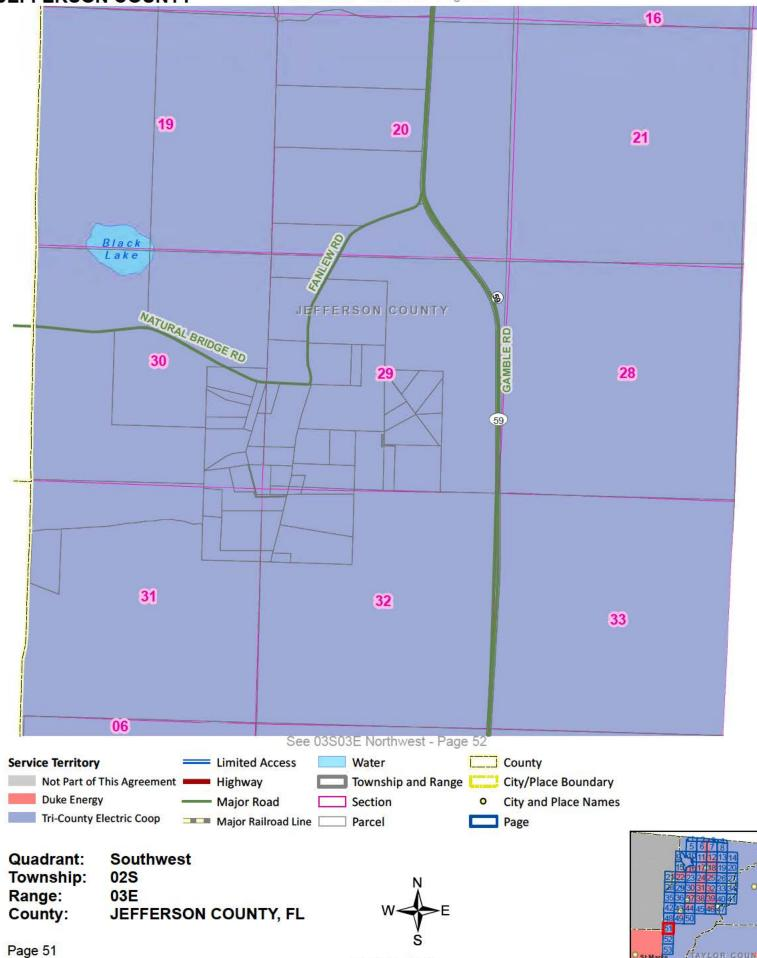
DUKE ENERGY - TRI COUNTY ELECTRIC CO-OP TERRITORIAL AGREEMENT



Page 50

Page 72 of 179

See 02S03E Northwest - Page 48

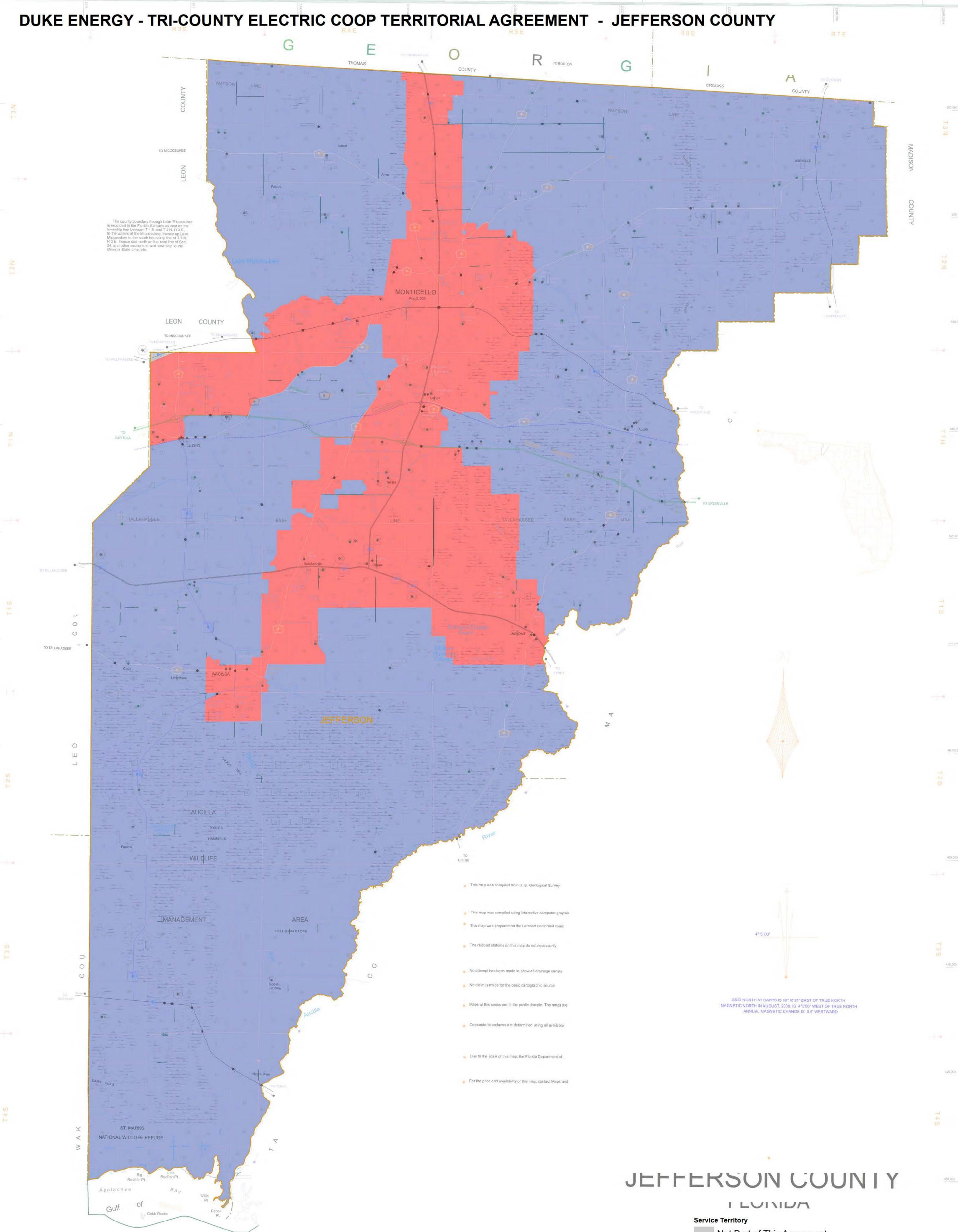


DUKE ENERGY - TRI COUNTY ELECTRIC CO-OP TERRITORIAL AGREEMENT JEFFERSON COUNTY See 02S03E Southwest - Page 51



DUKE ENERGY - TRI COUNTY ELECTRIC CO-OP TERRITORIAL AGREEMENT JEFFERSON COUNTY See 03S03E Northwest - Page 52





GENERAL LEGEND

INTERSTATE LUCI MANY		
INTERSTATE HIGHWAY	NARROW STREAM	BOAT RAMP
DIVIDED U.S. HIGHWAY	WIDE STREAM	POST OFFICE
U.S. HIGHWAY	LAKE, RESERVOIR OR POND	SCHOOL
STATE HIGHWAY	MEANDERED LAKE	CHURCH
COUNTY HIGHWAY	MARSH OR SWAMP	CEMETERY
• (00)	HIGHWAY BRIDGE	CHURCH WITH CEMETERY
INTERSTATE ROUTE	STATE BOUNDARY LINE	😱 🦳 FAIRGROUNDS, RACE COURSE OR RODEO ARENA
	COUNTY BOUNDARY LINE	GOVERNMENTAL RESEARCH STATION
STATE ROUTE	CIVIL TOWNSHIP BOUNDARY	FIRE CONTROL HEADQUARTERS
COUNTY ROUTE	LAND GRANT LINE	LOOKOUT TOWER
RAILROAD TRACK	SECTION LINE	CORRECTIONAL INSTITUTION
RAILROAD STATION	INCORPORATED AREA	DEPARTMENT OF TRANSPORTATION FACILITY
GRADE CROSSING	COUNTY SEAT	SOLID WASTE MANAGEMENT FACILITY
RAILROAD ABOVE	• OTHER CITY OR VILLAGE	POWER SUBSTATION
LOCAL IMPROVED SURFACE ROAD	WELCOME STATION	COMMUNICATIONS FACILITY
LOCAL UNIMPROVED SURFACE ROAD		LOCKED GATE OR FENCE
PRIVATE ROAD	- COM	TRIANGULATION STATION
CANAL OR DRAINAGE DITCH		LOCATION OF SYMBOL

Not Part of This Agreement

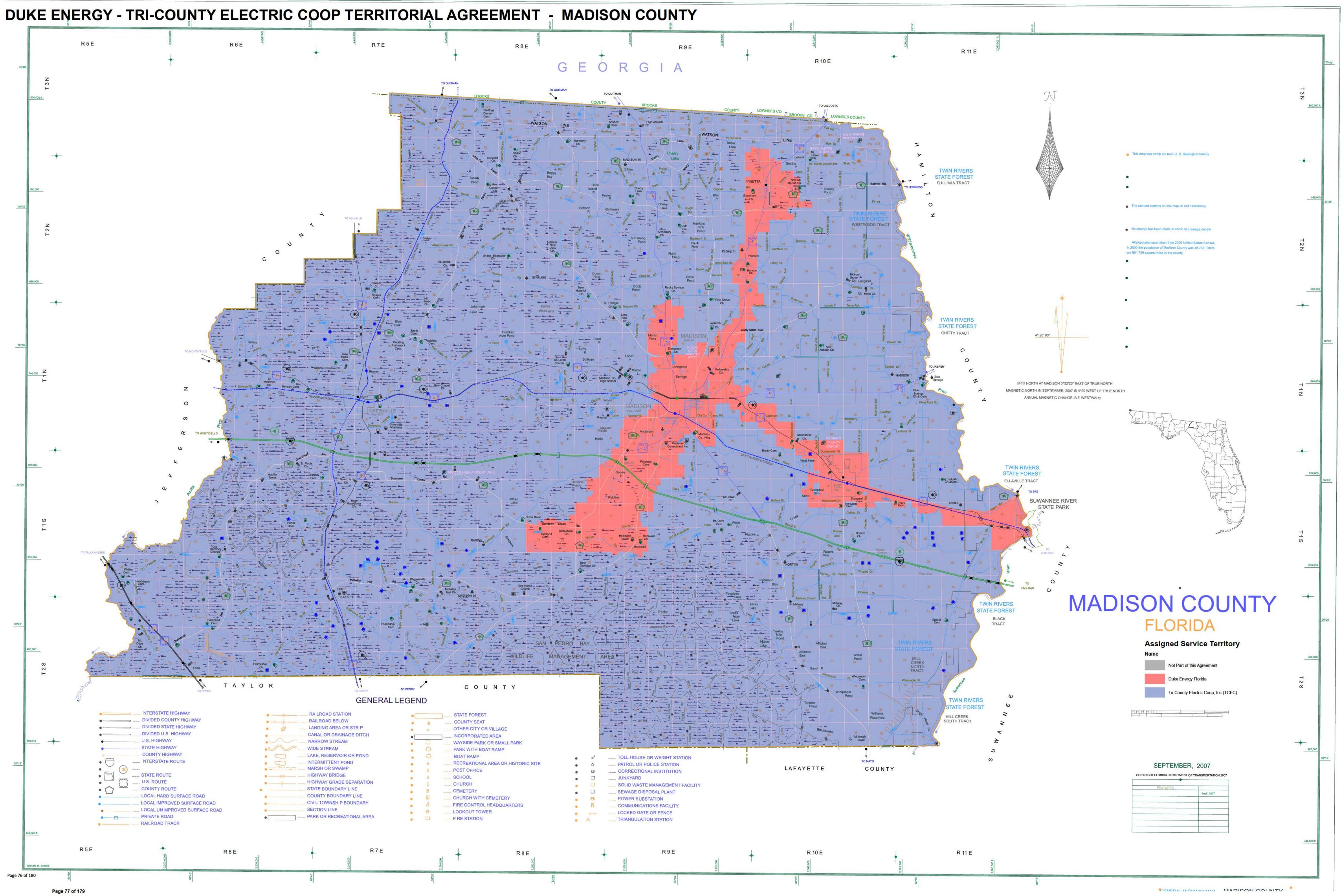
UTILITY

Duke Energy Florida

Tri-County Electric Coop, Inc (TCEC)

AUGUST, 2008

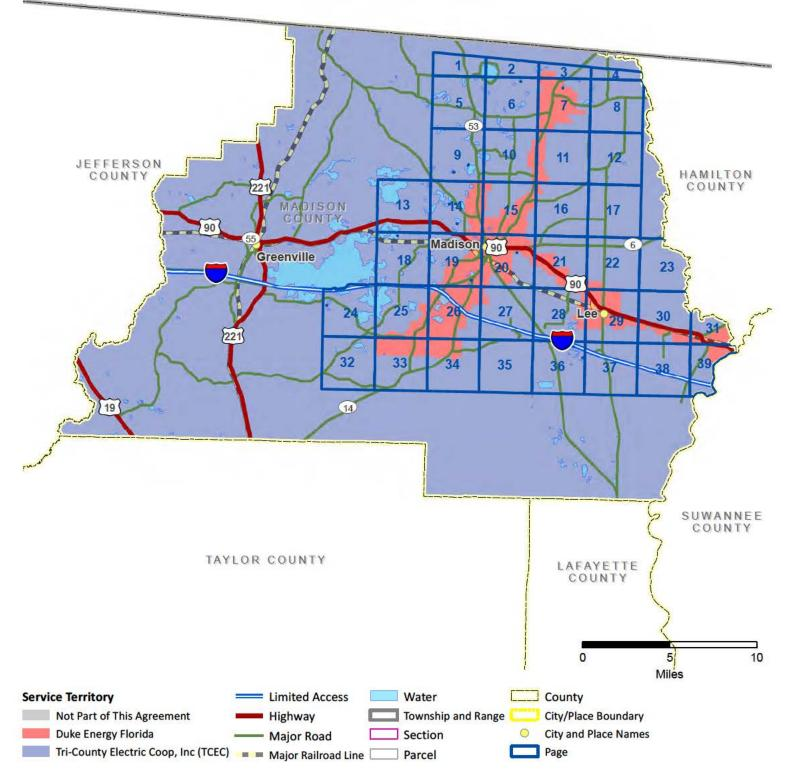


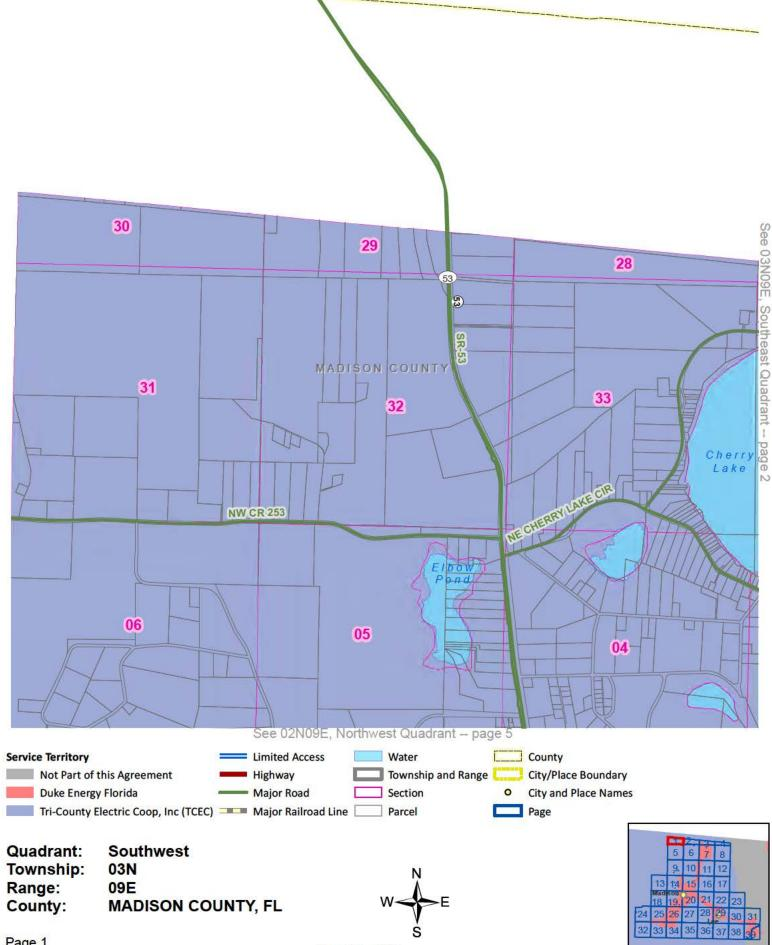


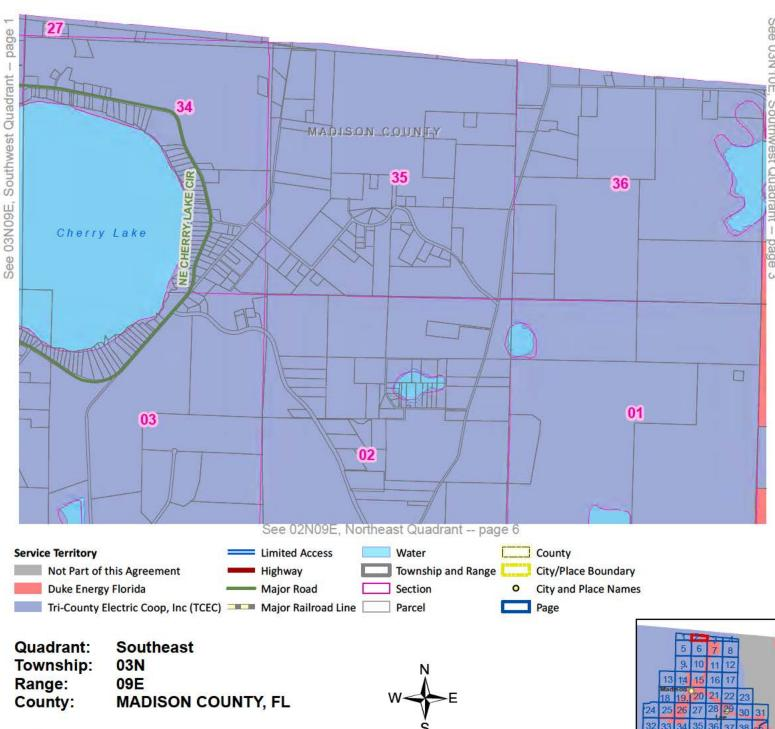
DUKE ENERGY - TRI-COUNTY ELECTRIC COOPERATIVE TERRITORIAL AGREEMENT MADISON COUNTY PAGE INDEX

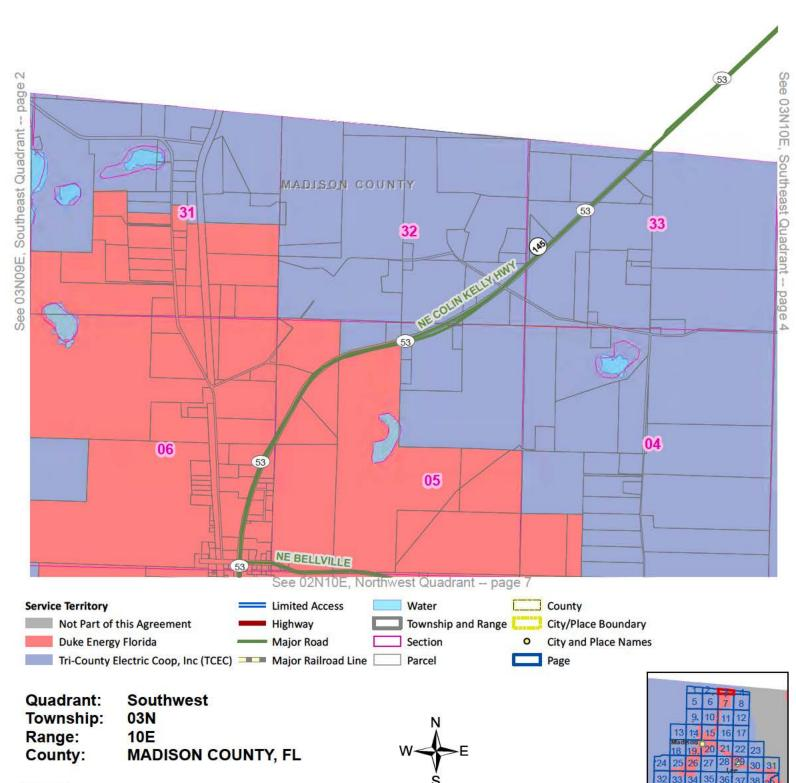


STATE OF GEORGIA



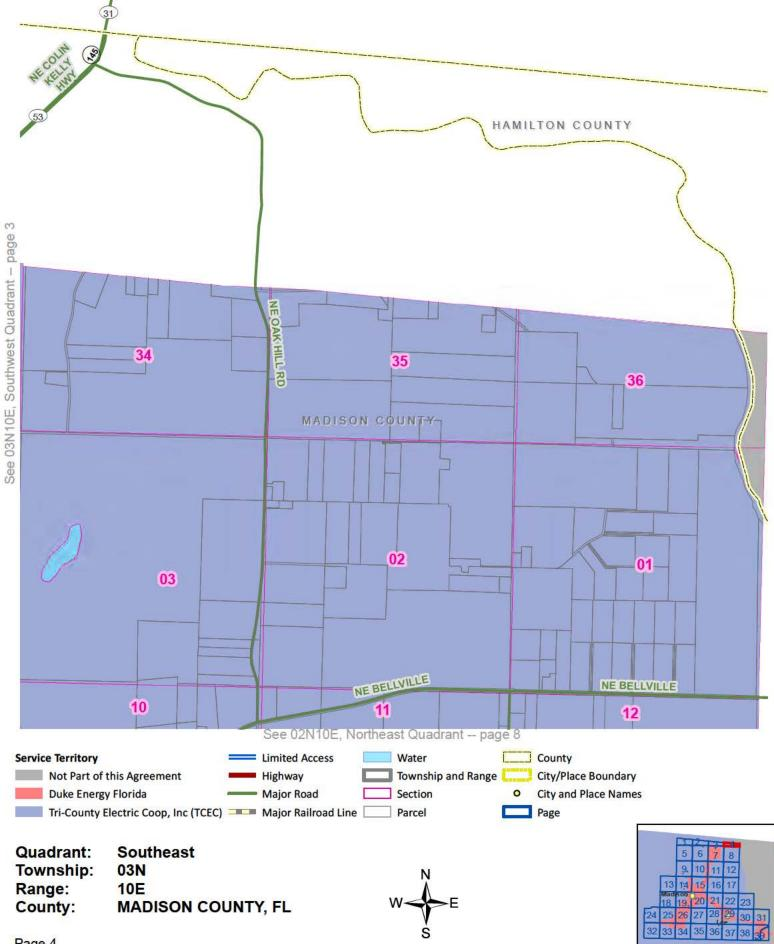






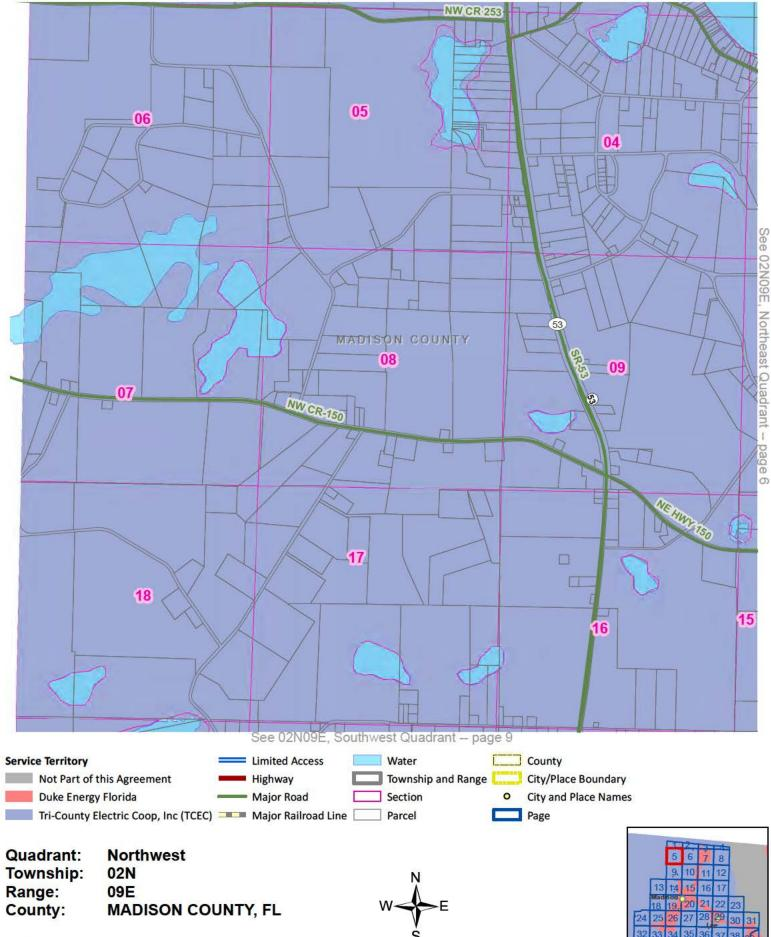
Page 3

Page 81 of 179

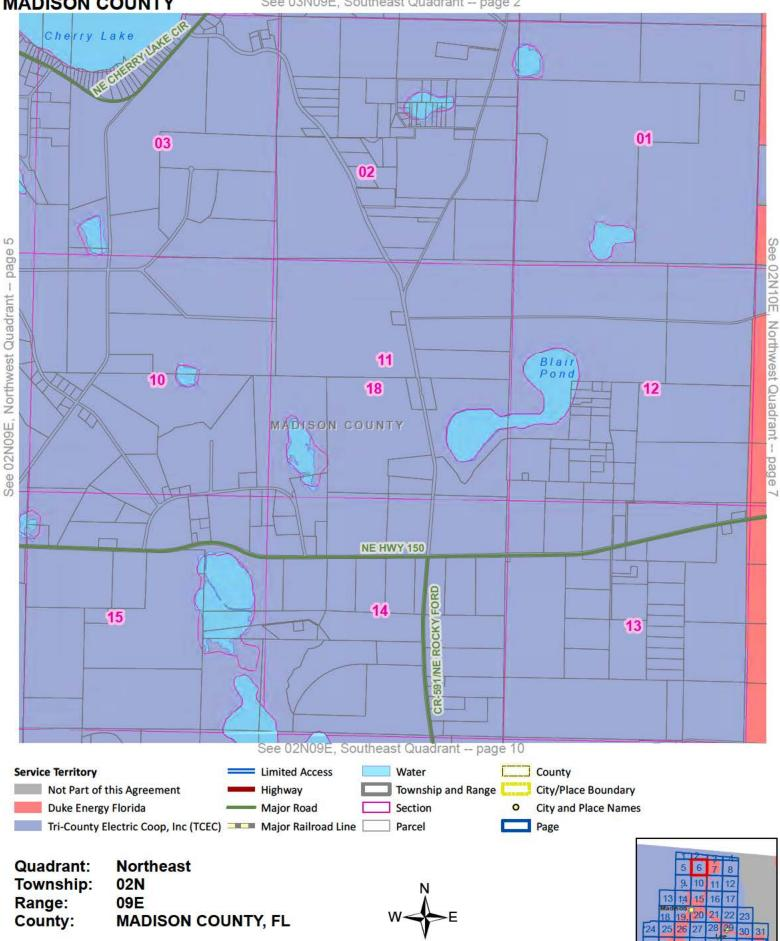


See 03N10E,

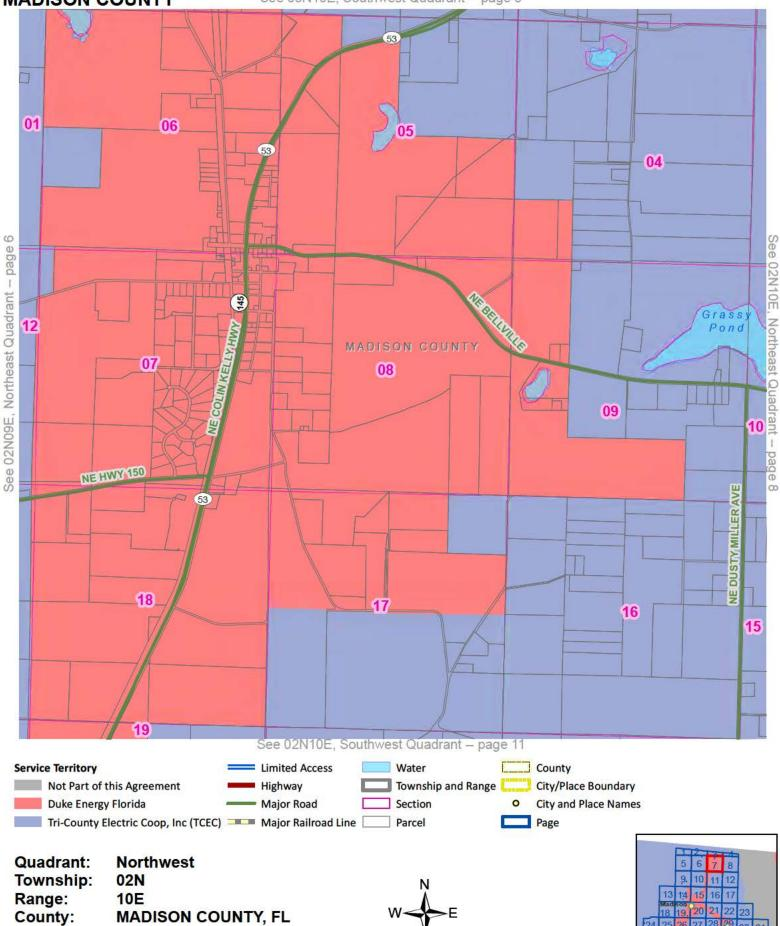




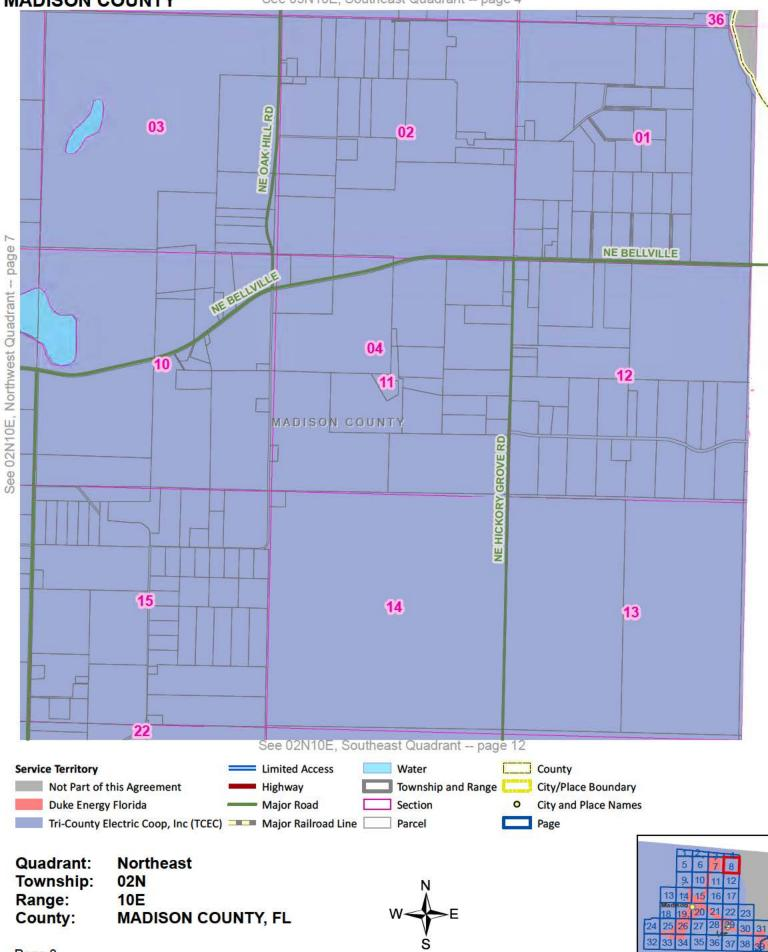
DUKE ENERGY - TRI COUNTY ELECTRIC CO-OP TERRITORIAL AGREEMENT MADISON COUNTY See 03N09E, Southeast Quadrant -- page 2



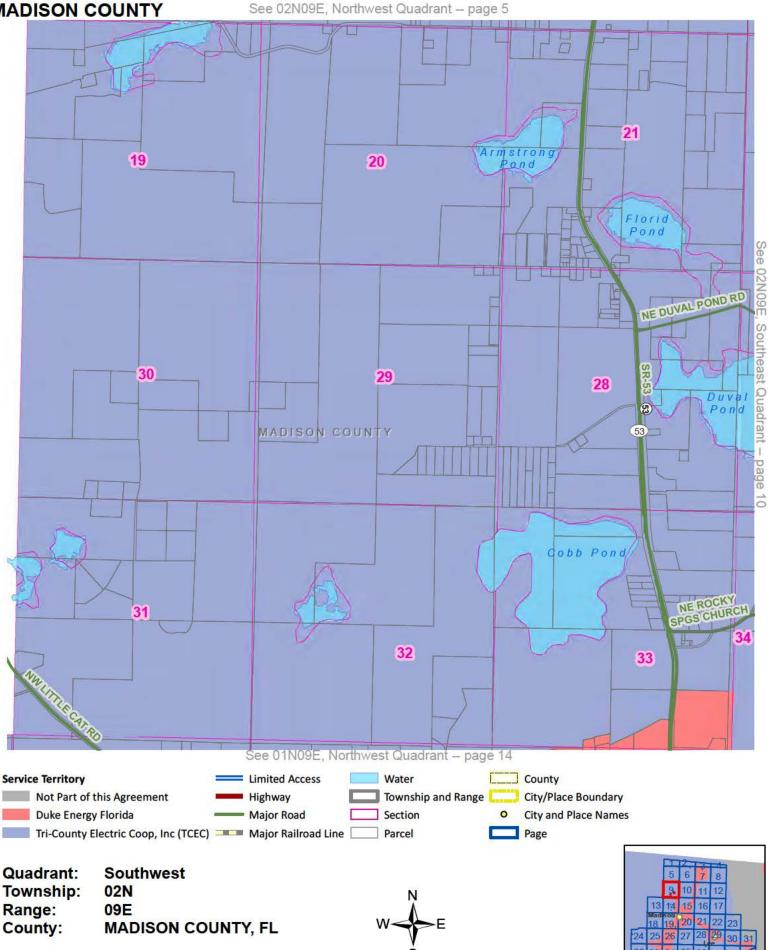
DUKE ENERGY - TRI COUNTY ELECTRIC CO-OP TERRITORIAL AGREEMENT MADISON COUNTY See 03N10E, Southwest Quadrant -- page 3



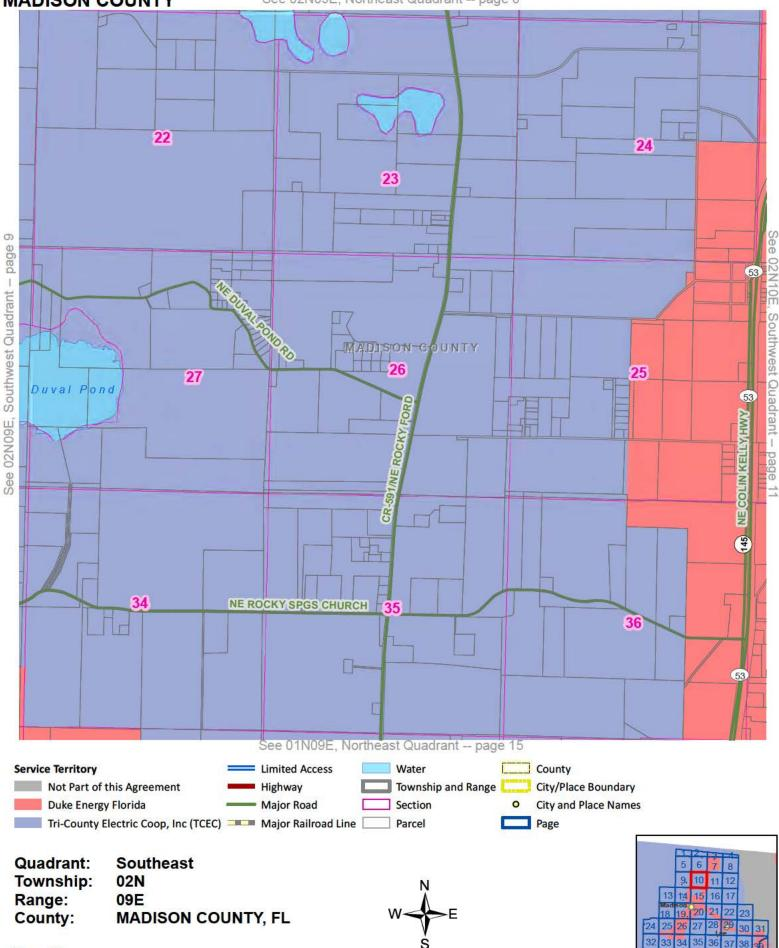
DUKE ENERGY - TRI COUNTY ELECTRIC CO-OP TERRITORIAL AGREEMENT MADISON COUNTY See 03N10E, Southeast Quadrant -- page 4



DUKE ENERGY - TRI COUNTY ELECTRIC CO-OP TERRITORIAL AGREEMENT MADISON COUNTY See 02N09E, Northwest Quad



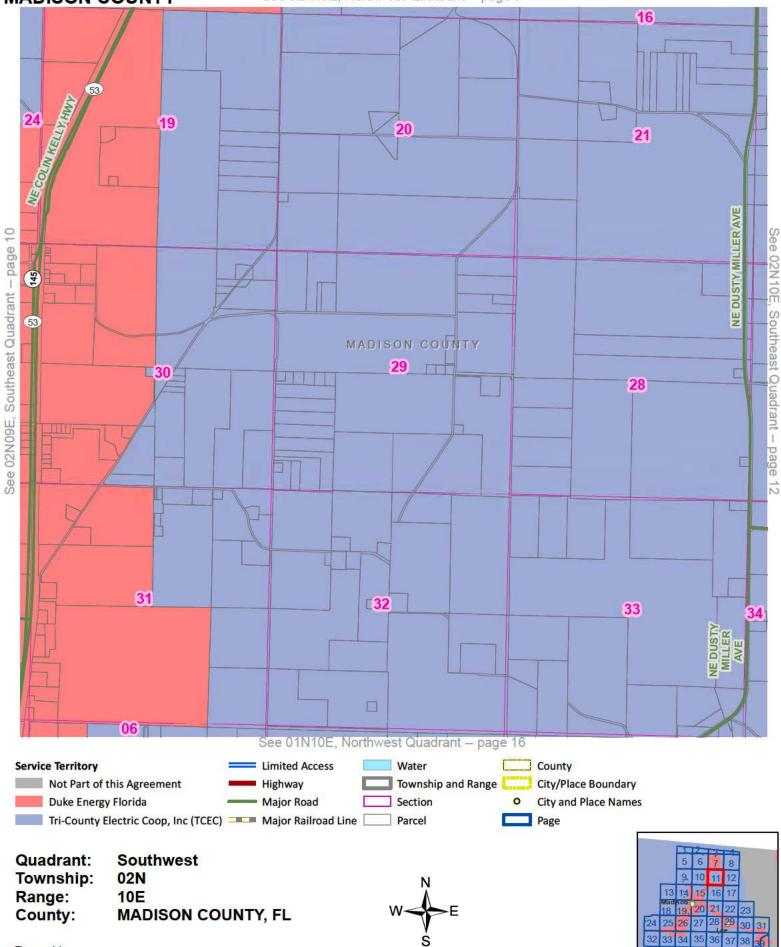
DUKE ENERGY - TRI COUNTY ELECTRIC CO-OP TERRITORIAL AGREEMENT MADISON COUNTY See 02N09E, Northeast Quadrant -- page 6



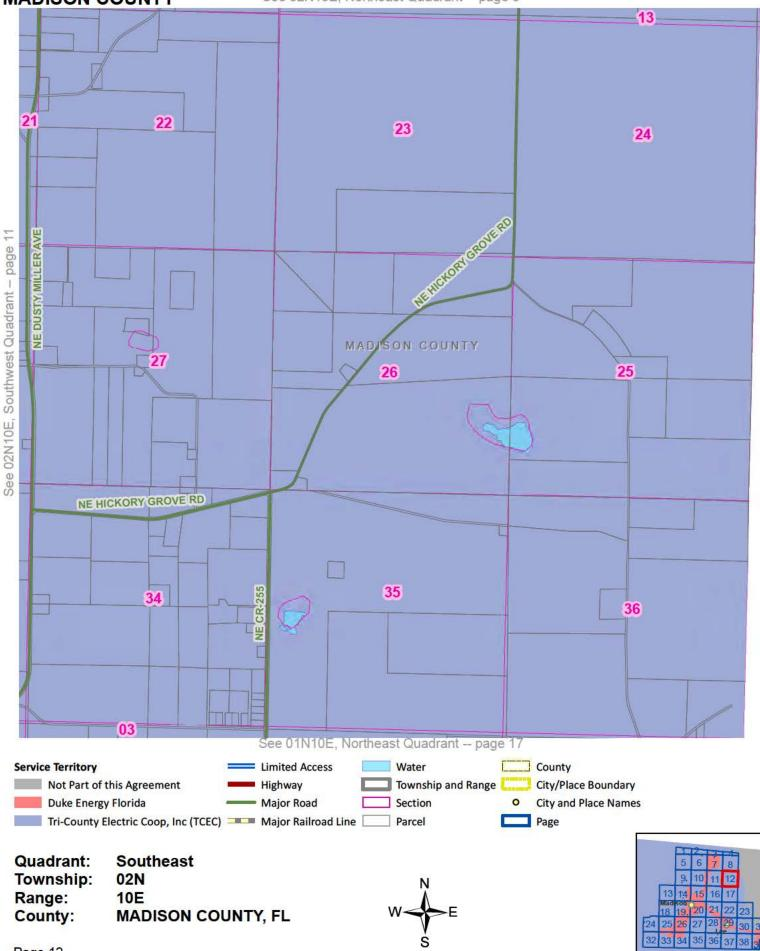
Page 10

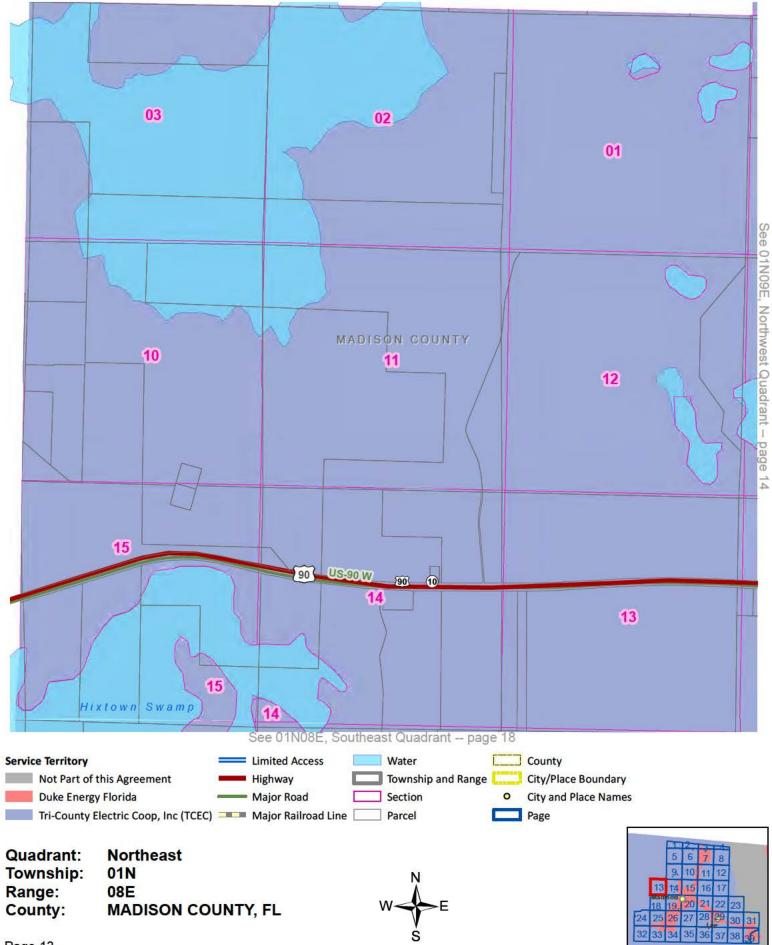
Page 88 of 179



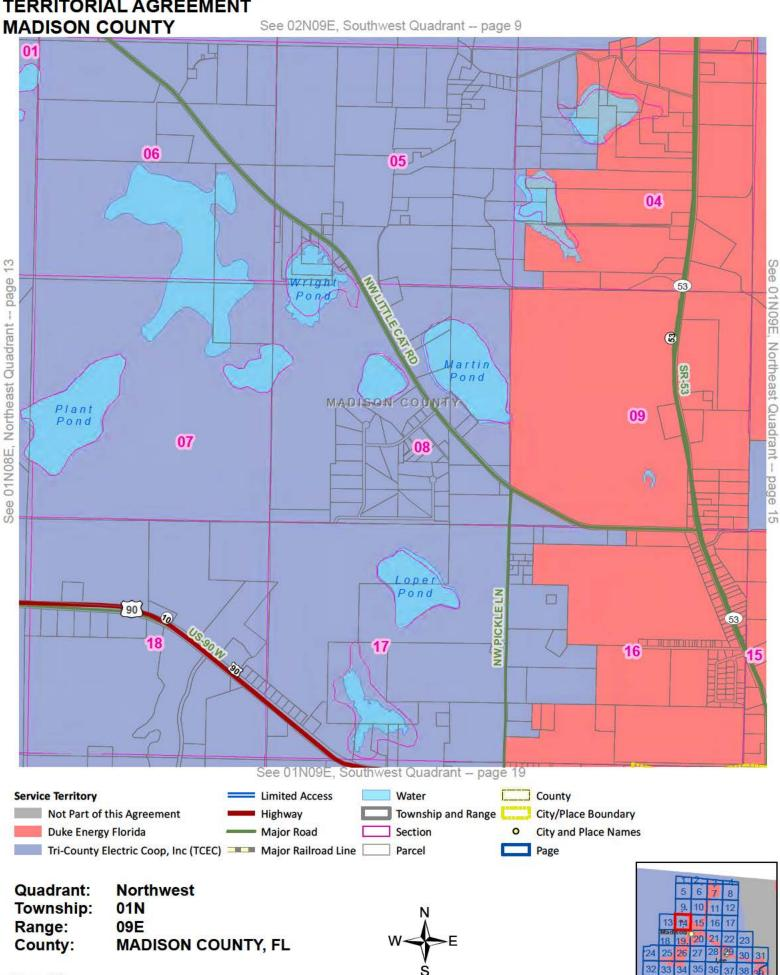








Page 91 of 179

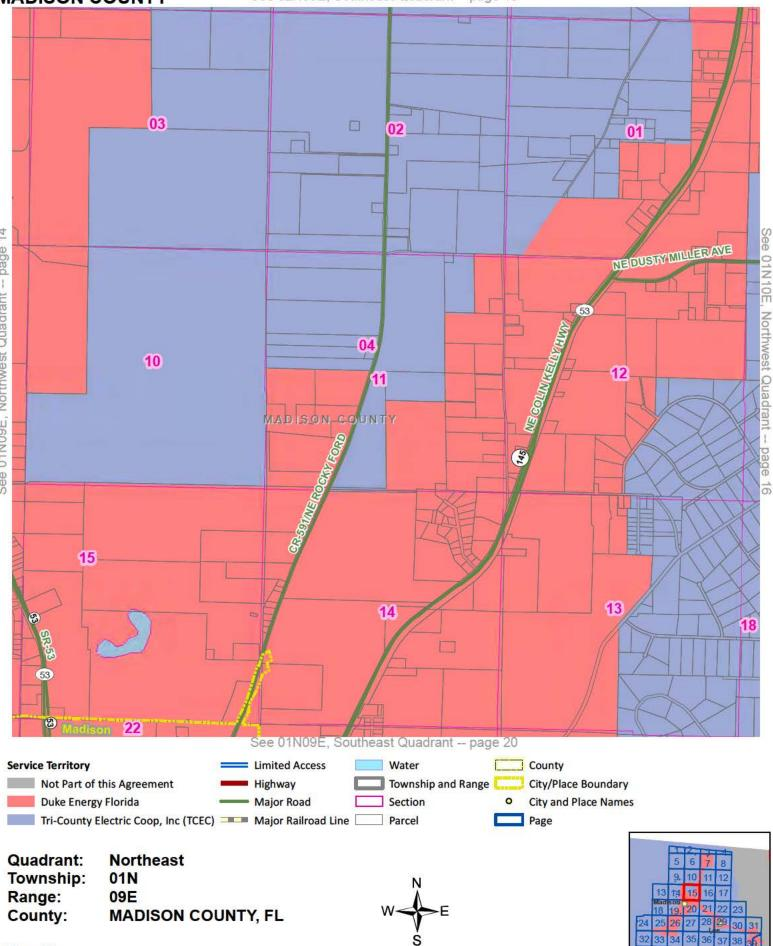


DUKE ENERGY - TRI COUNTY ELECTRIC CO-OP TERRITORIAL AGREEMENT

Page 14

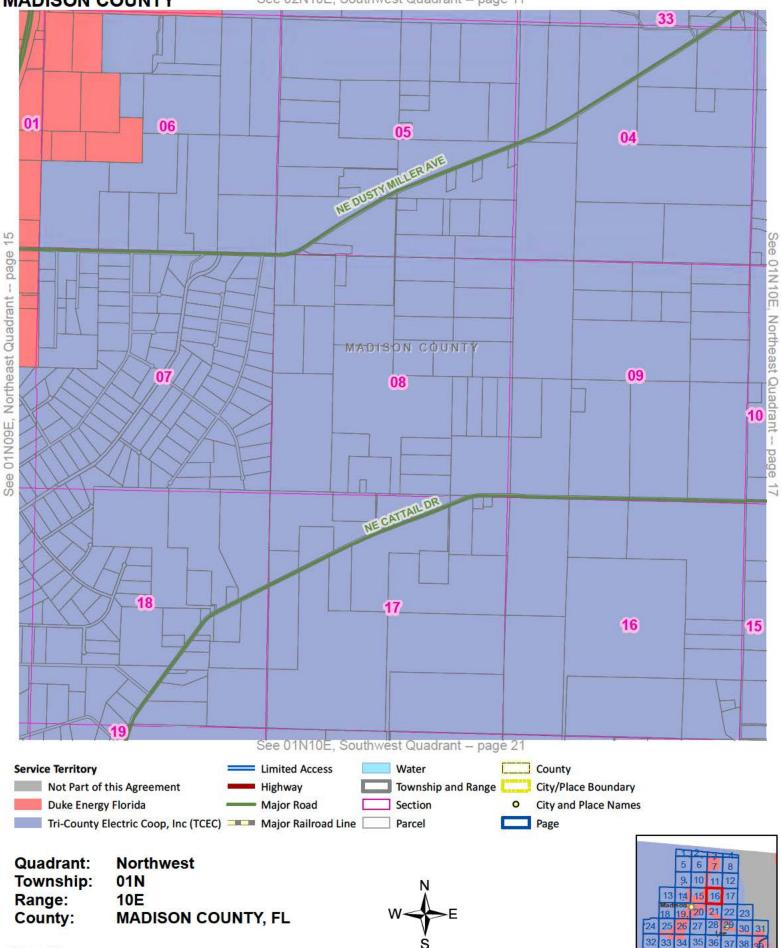
Page 92 of 179





Page 93 of 179

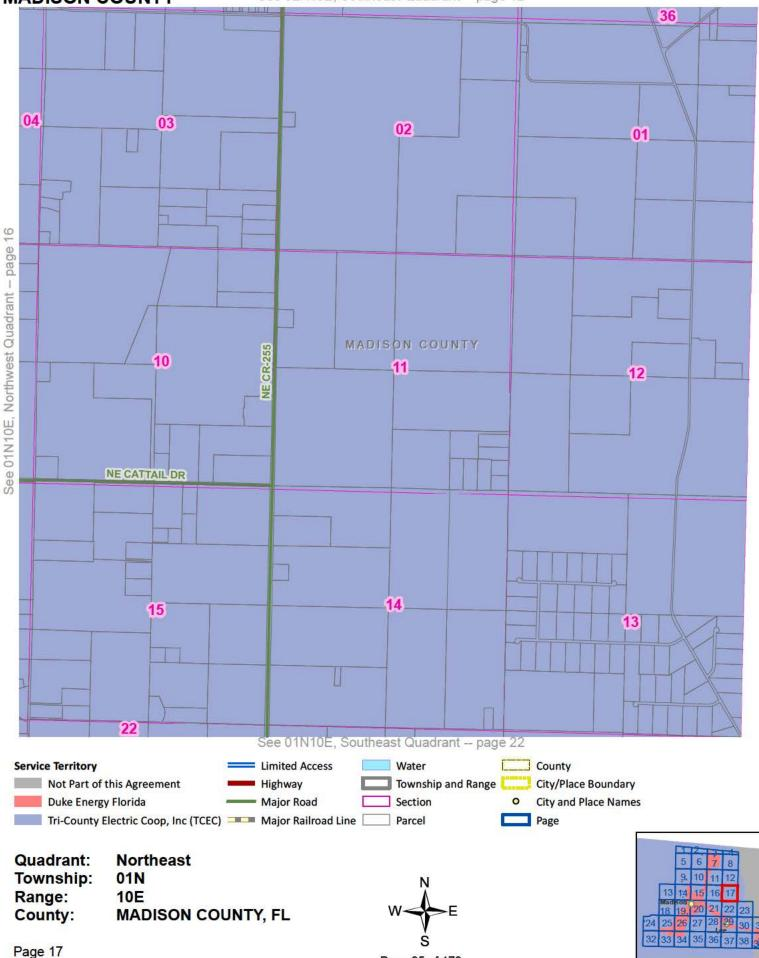
DUKE ENERGY - TRI COUNTY ELECTRIC CO-OP TERRITORIAL AGREEMENT MADISON COUNTY See 02N10E, Southwest Quadrant – page 11



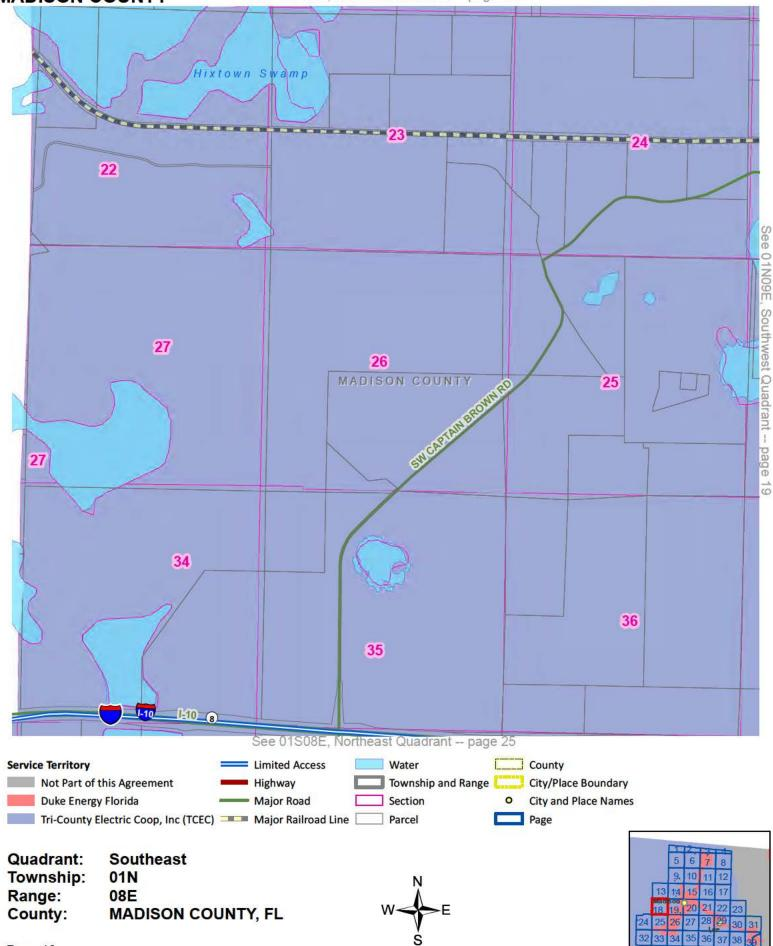
Page 16

Page 94 of 179

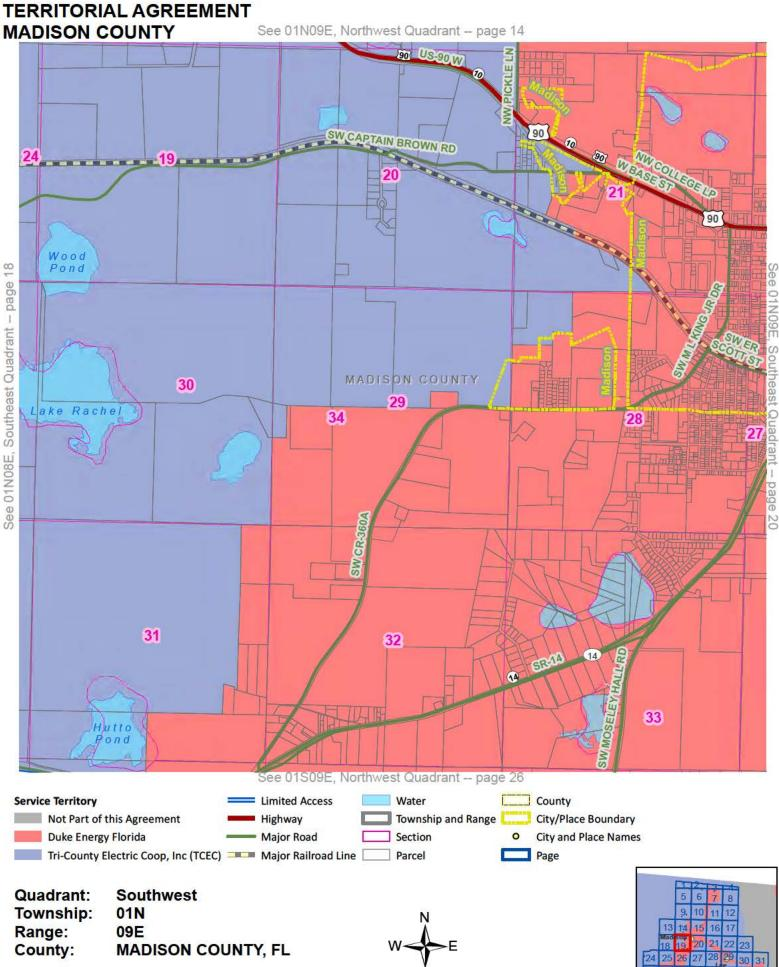






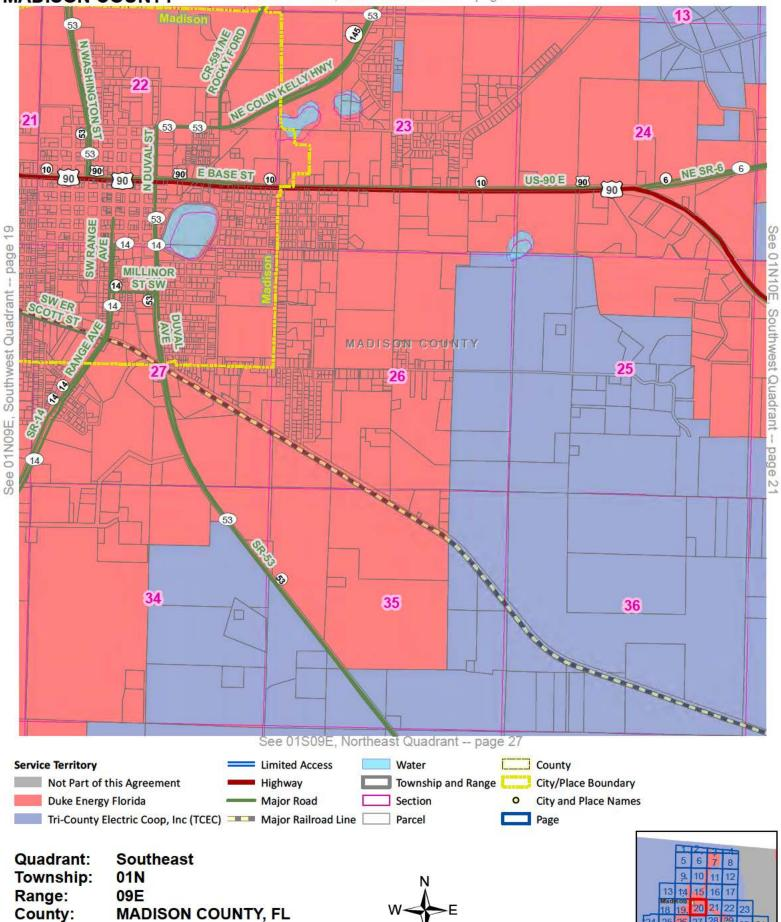


Page 96 of 179



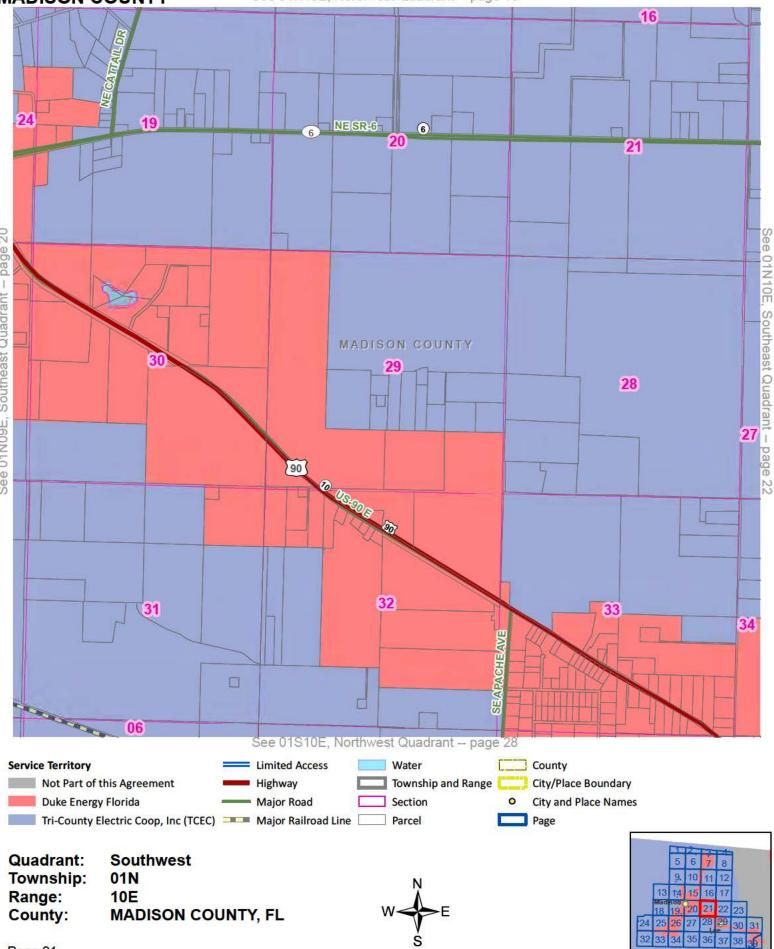
DUKE ENERGY - TRI COUNTY ELECTRIC CO-OP

DUKE ENERGY - TRI COUNTY ELECTRIC CO-OP TERRITORIAL AGREEMENT MADISON COUNTY See 01N09E, Northeast Quadrant -- page 15



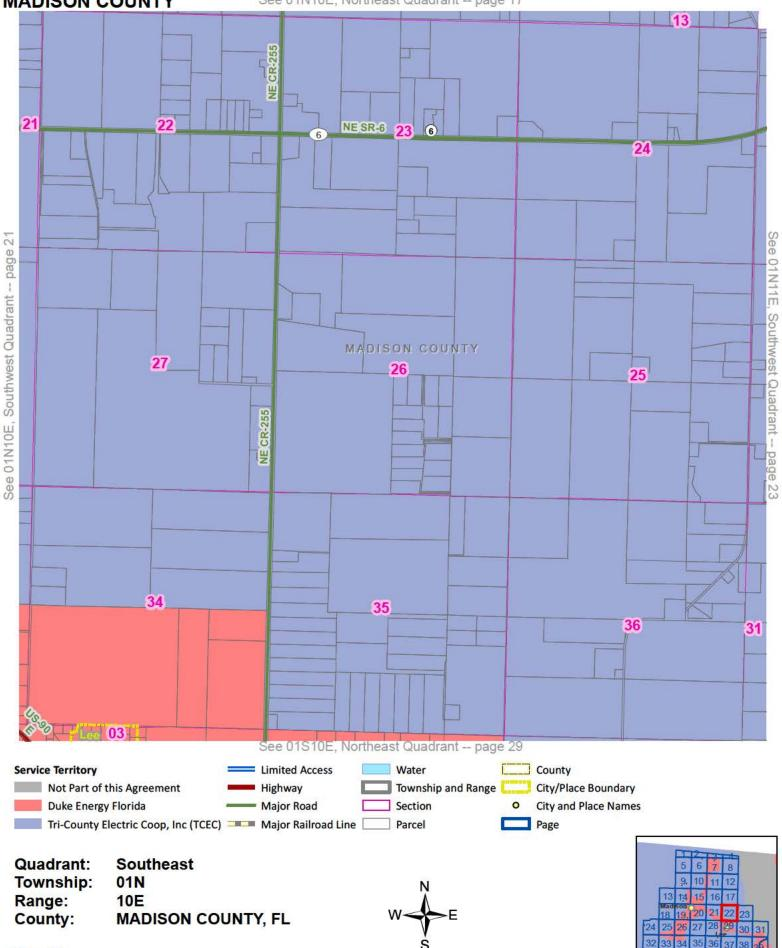
s

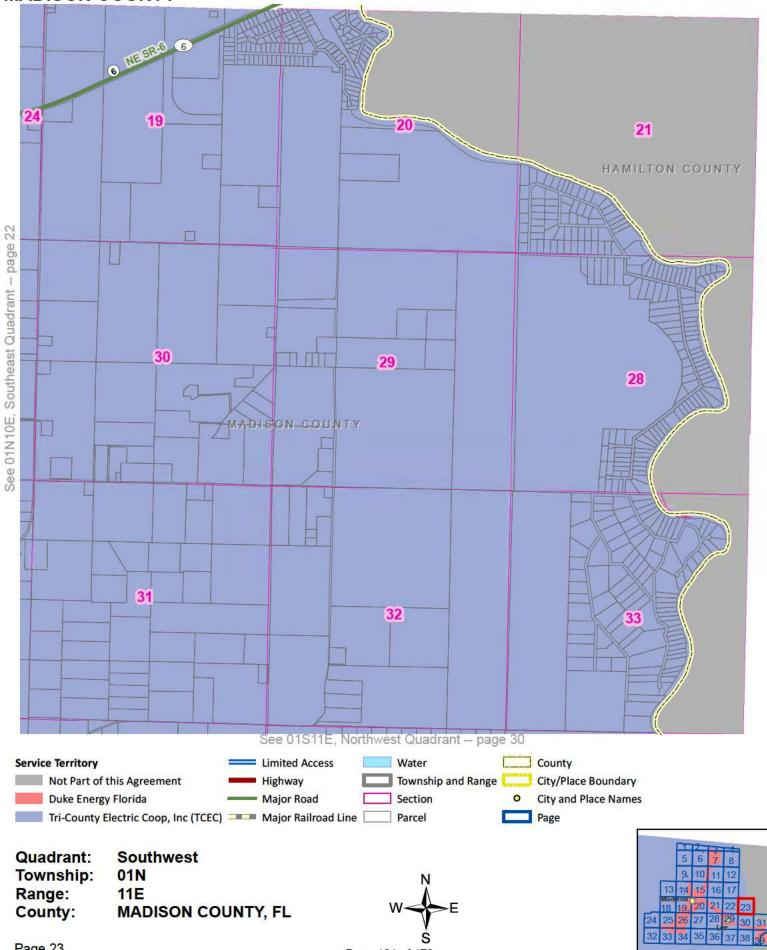


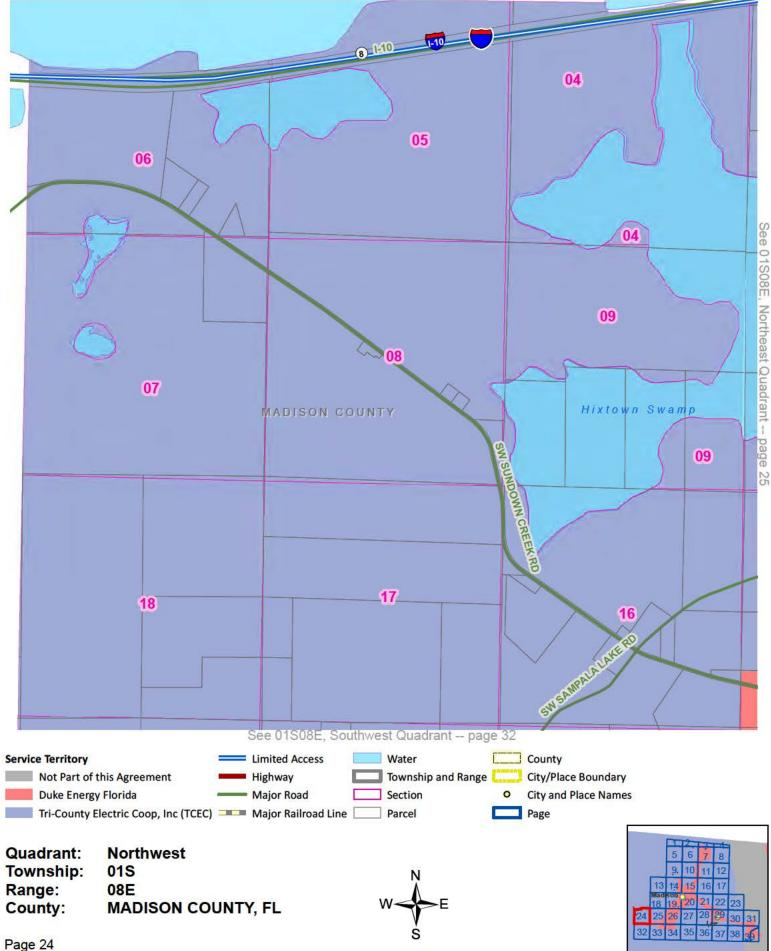


See 01N09E, Southeast Quadrant - page 20

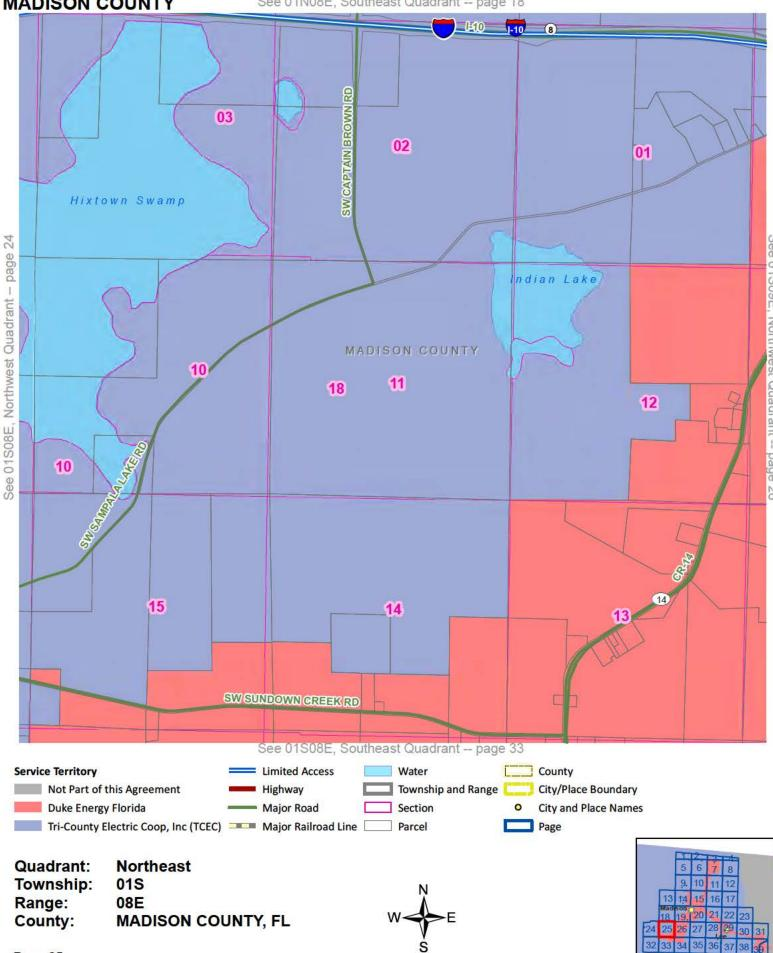
DUKE ENERGY - TRI COUNTY ELECTRIC CO-OP TERRITORIAL AGREEMENT MADISON COUNTY See 01N10E, Northeast Quadrant -- page 17





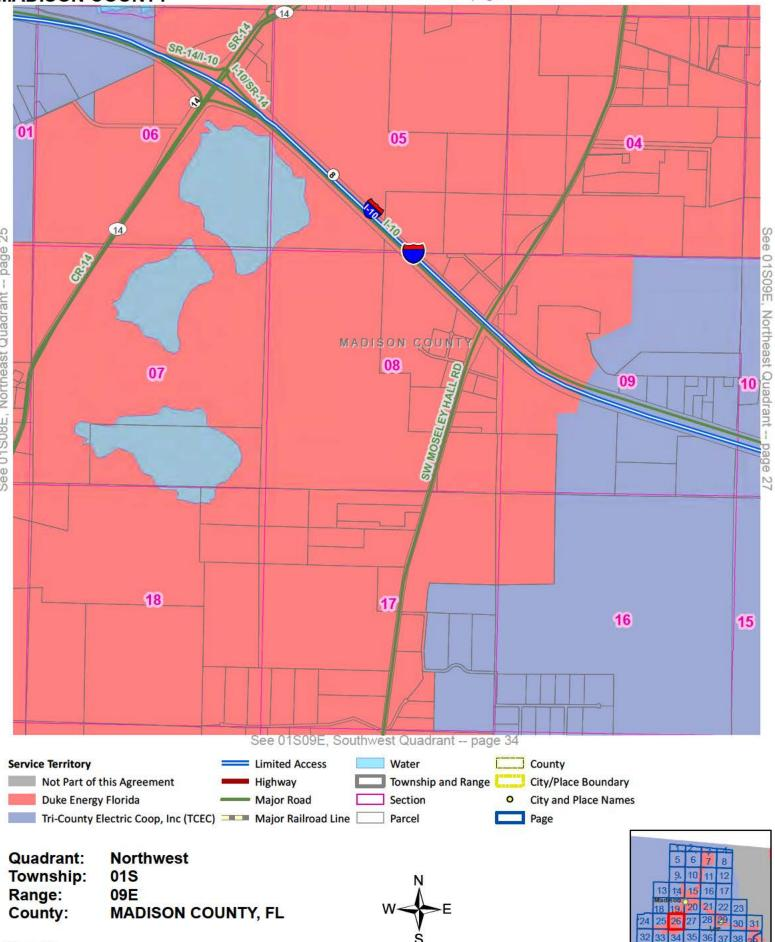


DUKE ENERGY - TRI COUNTY ELECTRIC CO-OP TERRITORIAL AGREEMENT MADISON COUNTY See 01N08E, Southeast Quadrant -- page 18



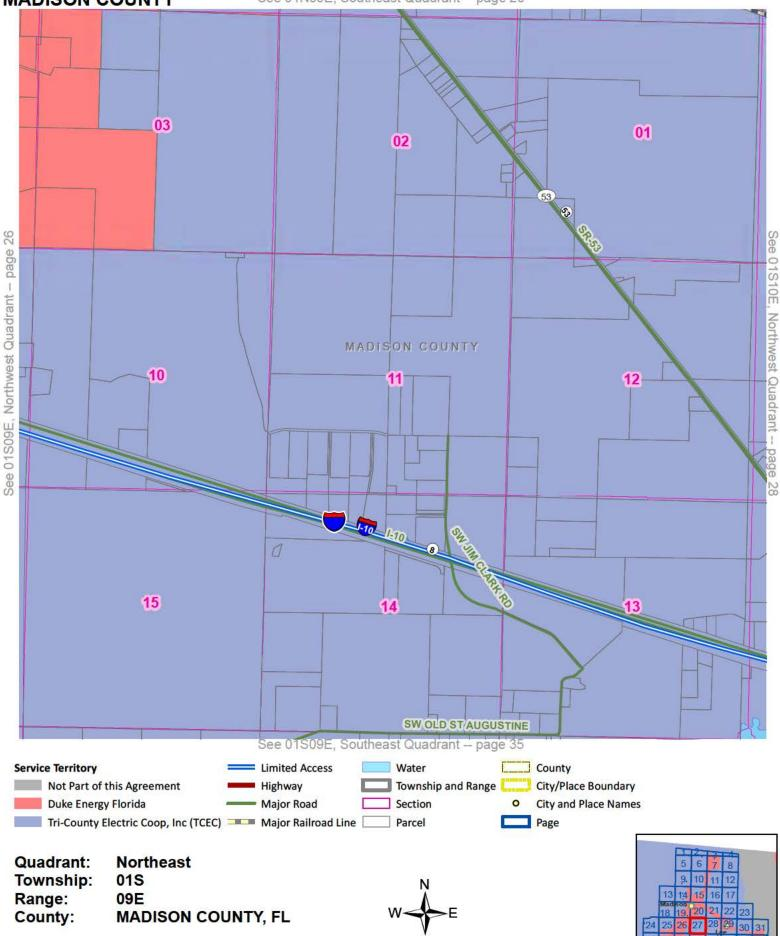
Page 103 of 179



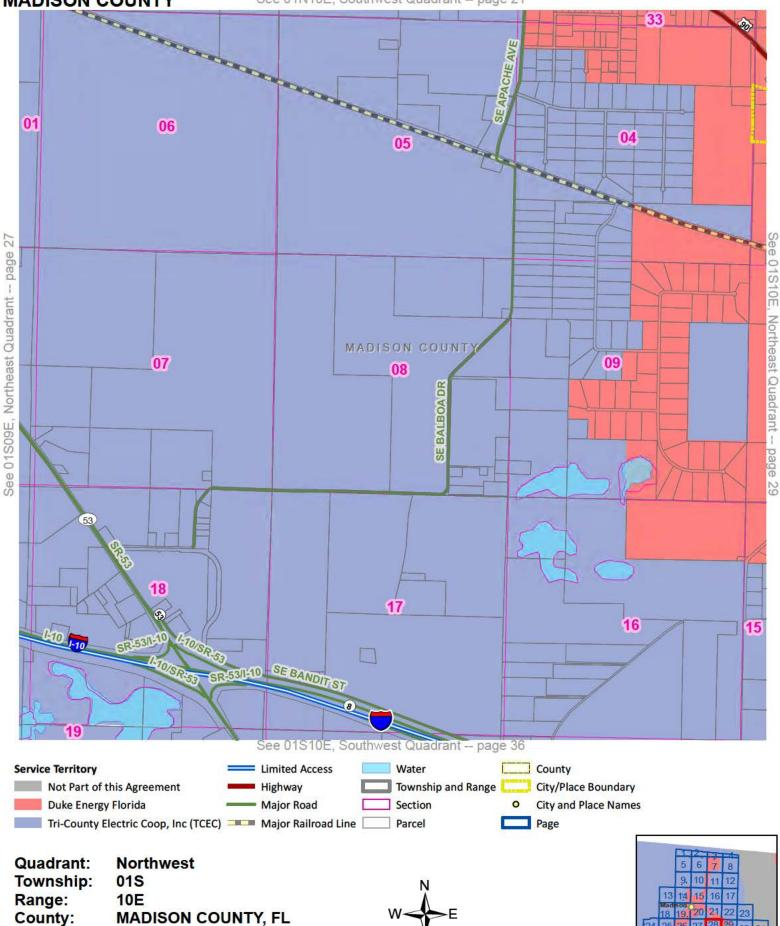


See 01S08E, Northeast Quadrant -- page 25

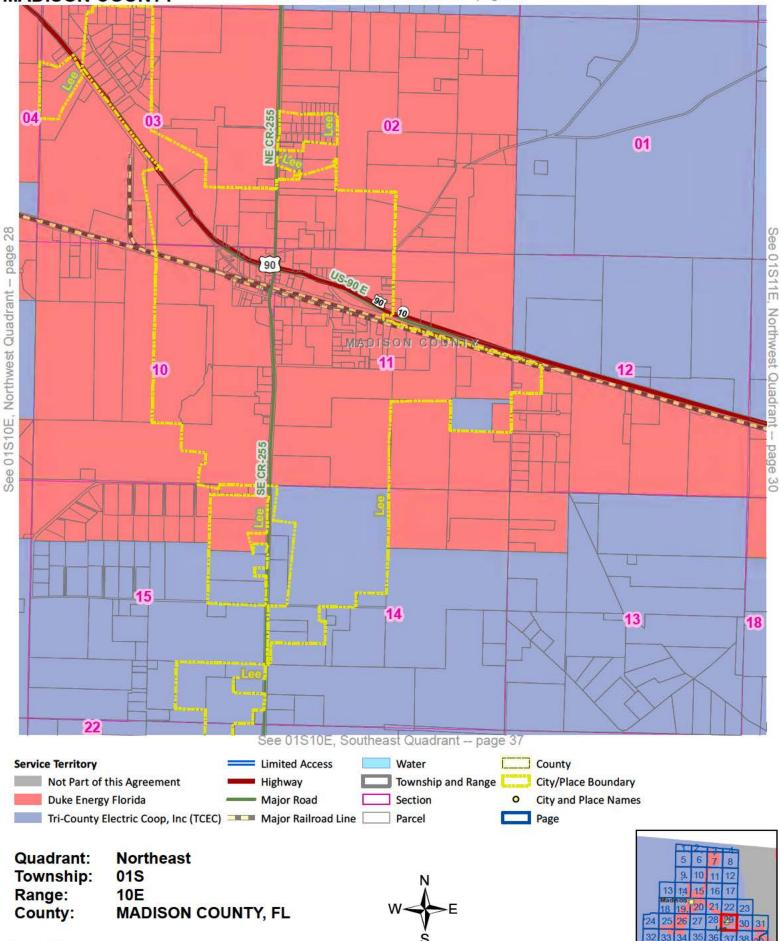
DUKE ENERGY - TRI COUNTY ELECTRIC CO-OP TERRITORIAL AGREEMENT MADISON COUNTY See 01N09E, Southeast Quadrant -- page 20



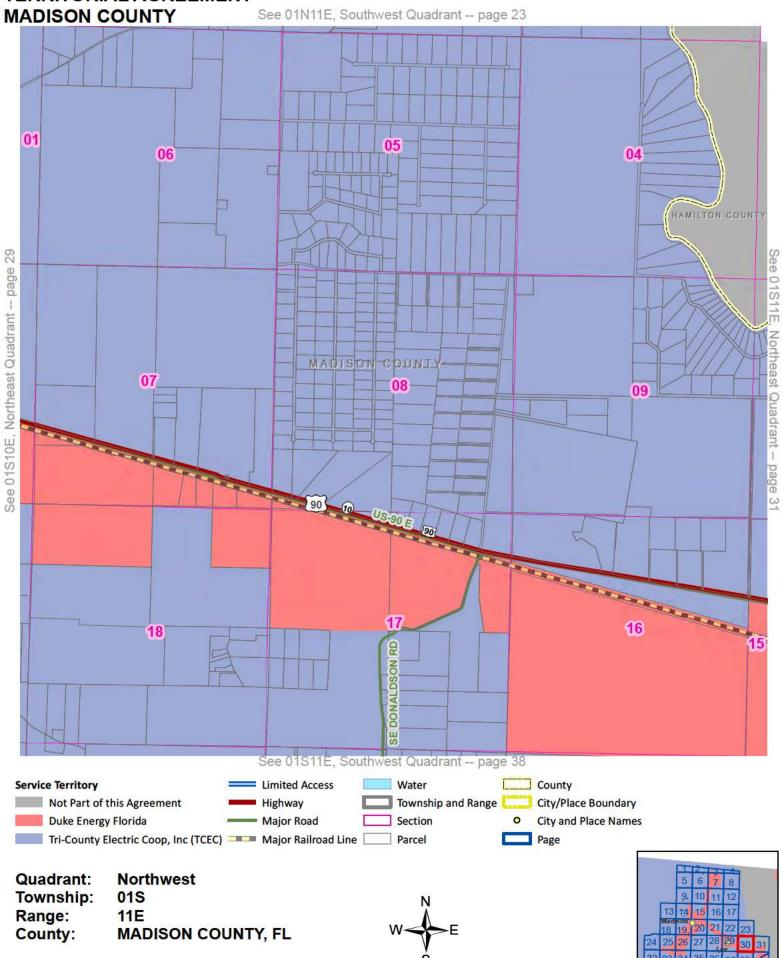
DUKE ENERGY - TRI COUNTY ELECTRIC CO-OP TERRITORIAL AGREEMENT MADISON COUNTY See 01N10E, Southwest Quadrant – page 21



DUKE ENERGY - TRI COUNTY ELECTRIC CO-OP TERRITORIAL AGREEMENT MADISON COUNTY See 01N10E, Southeast Quadrant -- page 22

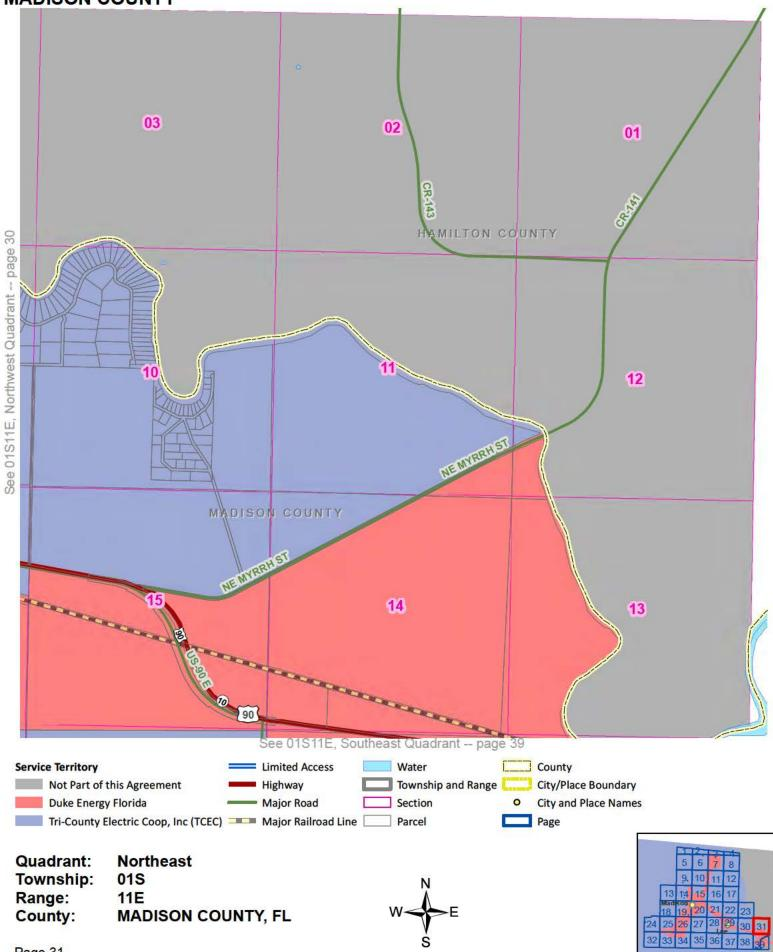


Page 29

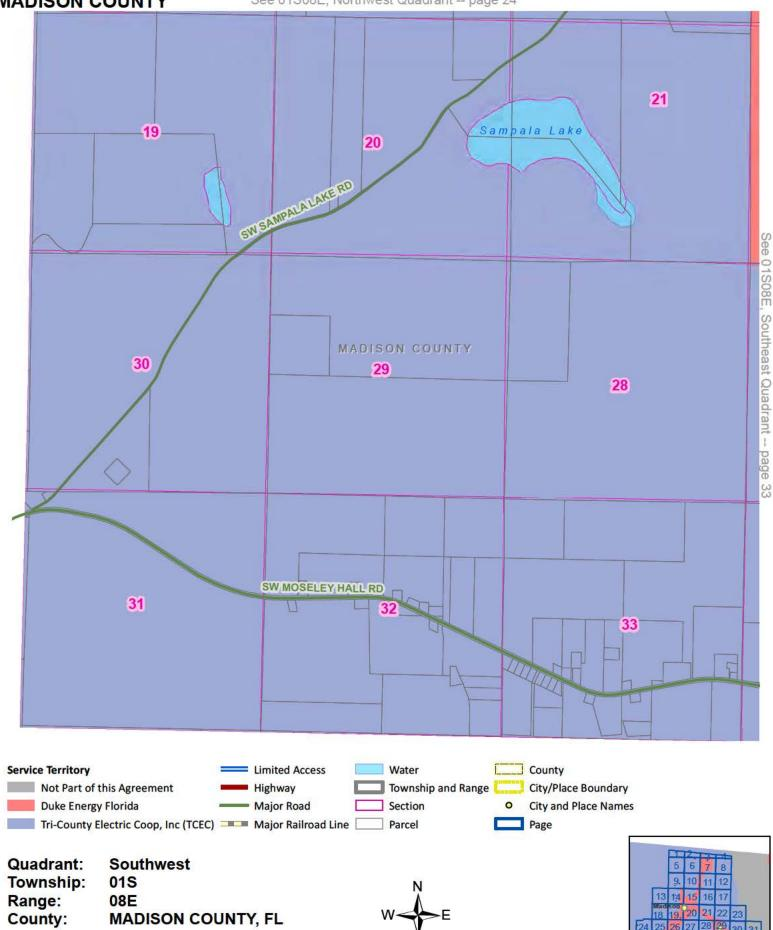


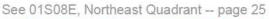
Page 30

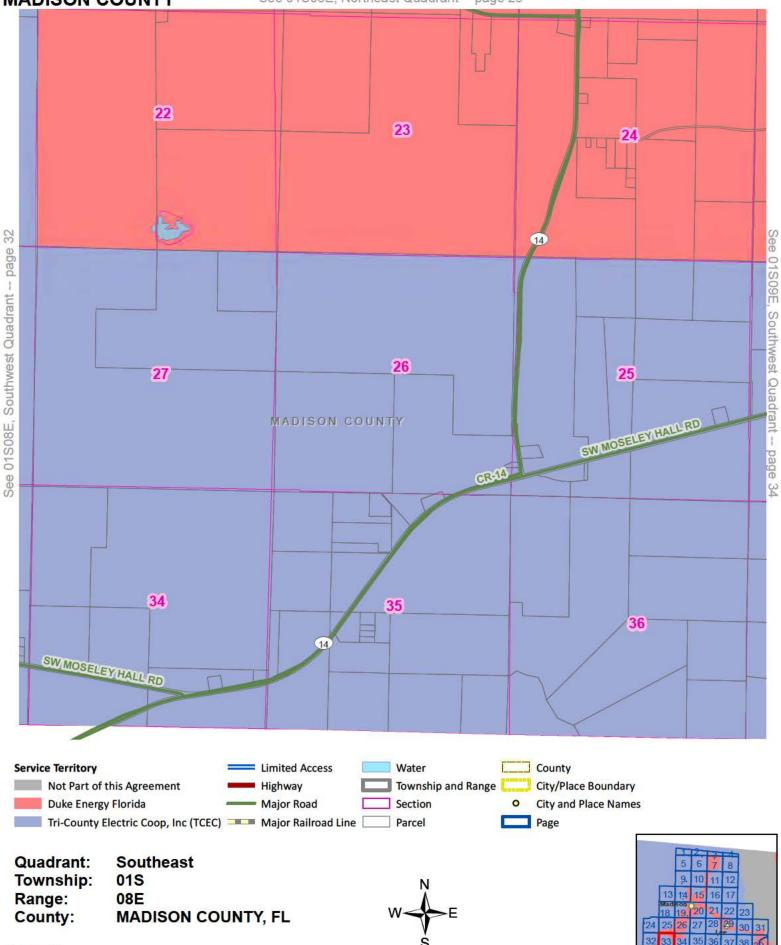
Page 108 of 179



DUKE ENERGY - TRI COUNTY ELECTRIC CO-OP TERRITORIAL AGREEMENT MADISON COUNTY See 01S08E, Northwest Quadrant -- page 24

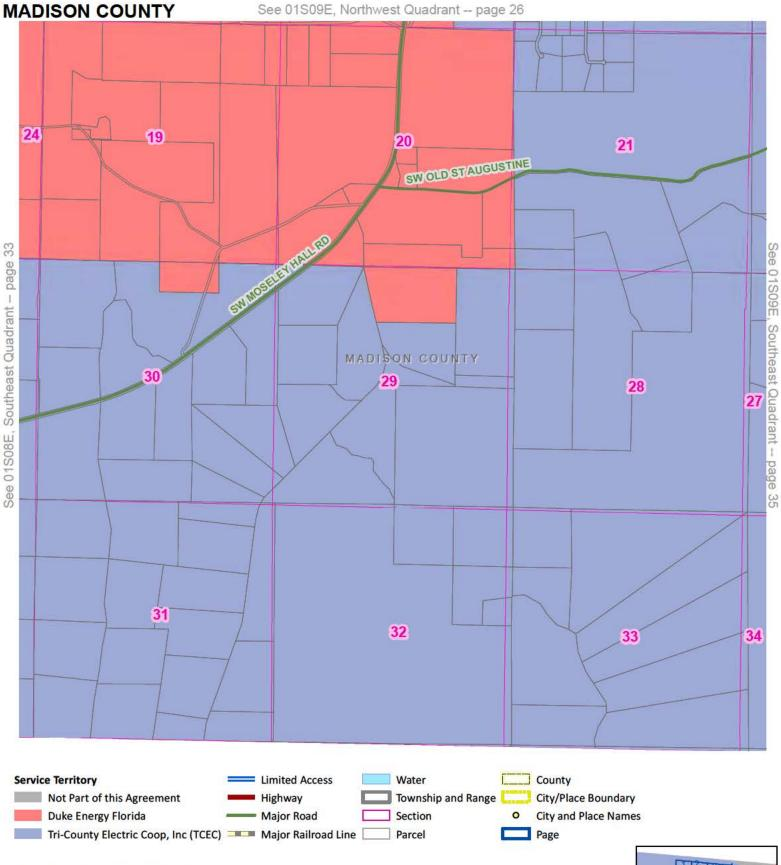






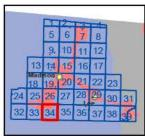
Page 33

Page 111 of 179

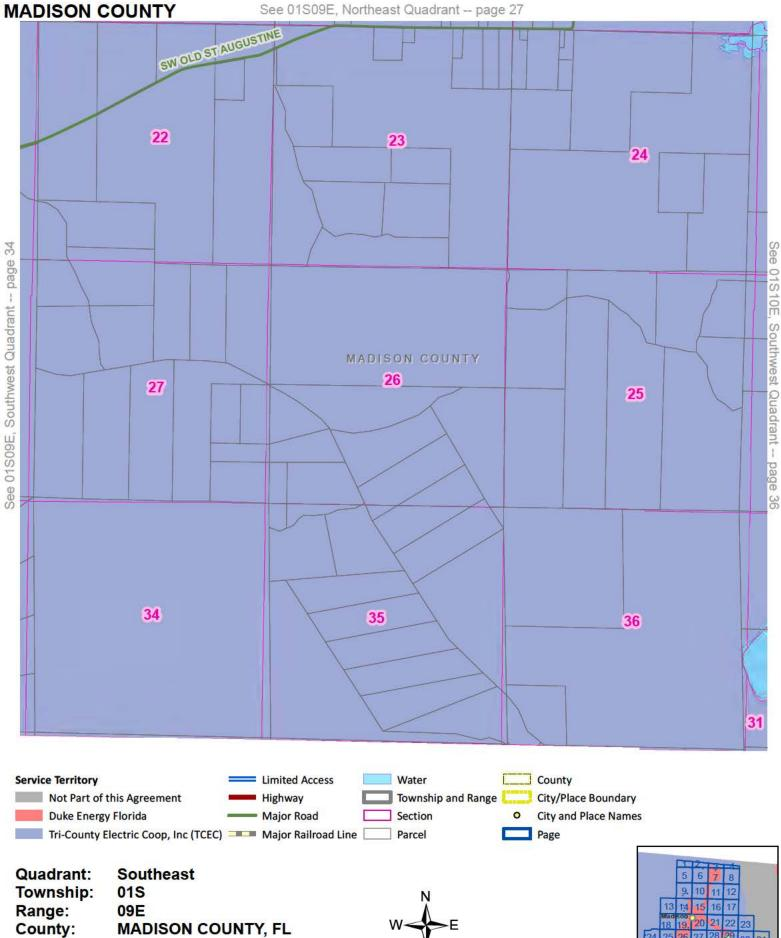


Quadrant:SouthwestTownship:01SRange:09ECounty:MADISON COUNTY, FL



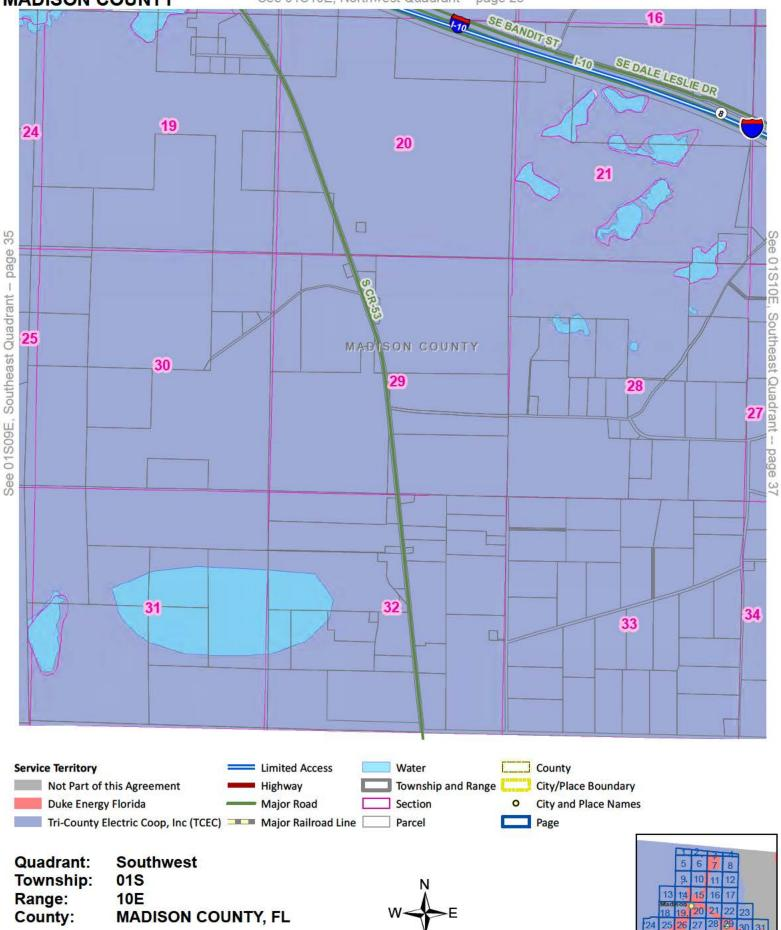


DUKE ENERGY - TRI COUNTY ELECTRIC CO-OP TERRITORIAL AGREEMENT MADISON COUNTY See 01509F. Northeast Quadr

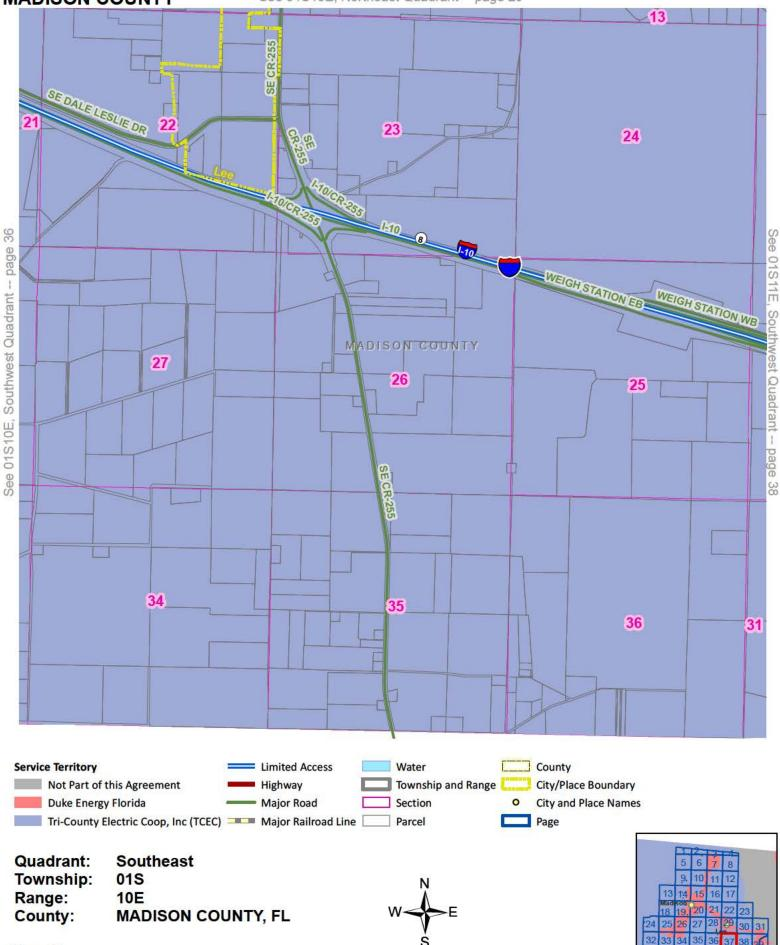


S

DUKE ENERGY - TRI COUNTY ELECTRIC CO-OP TERRITORIAL AGREEMENT MADISON COUNTY See 01S10E, Northwest Quadrant -- page 28

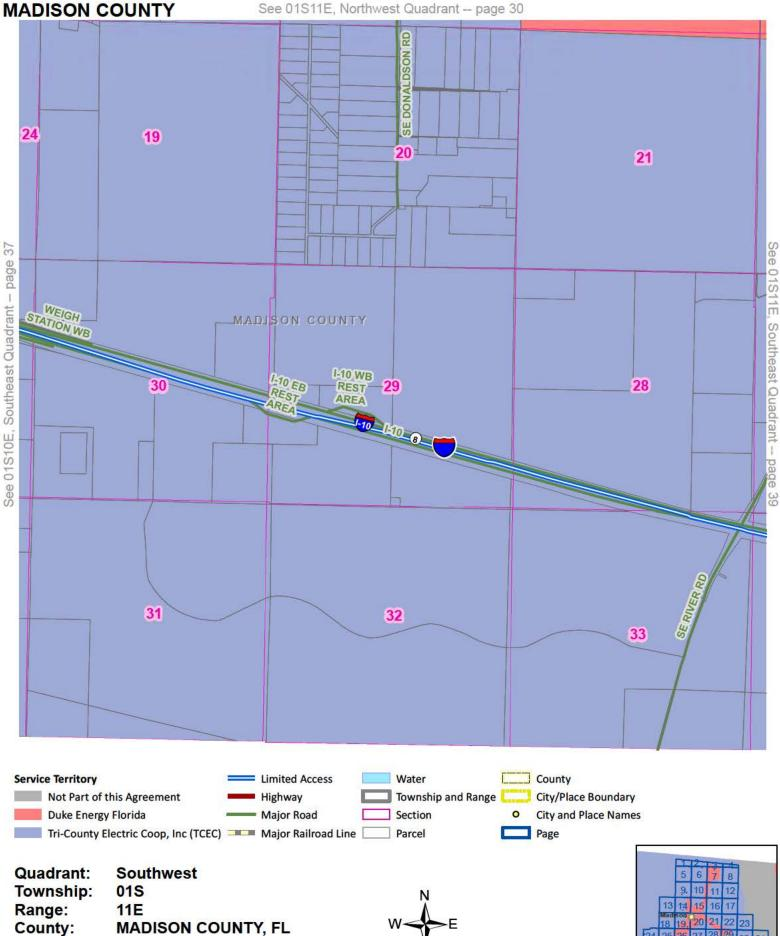


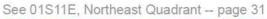


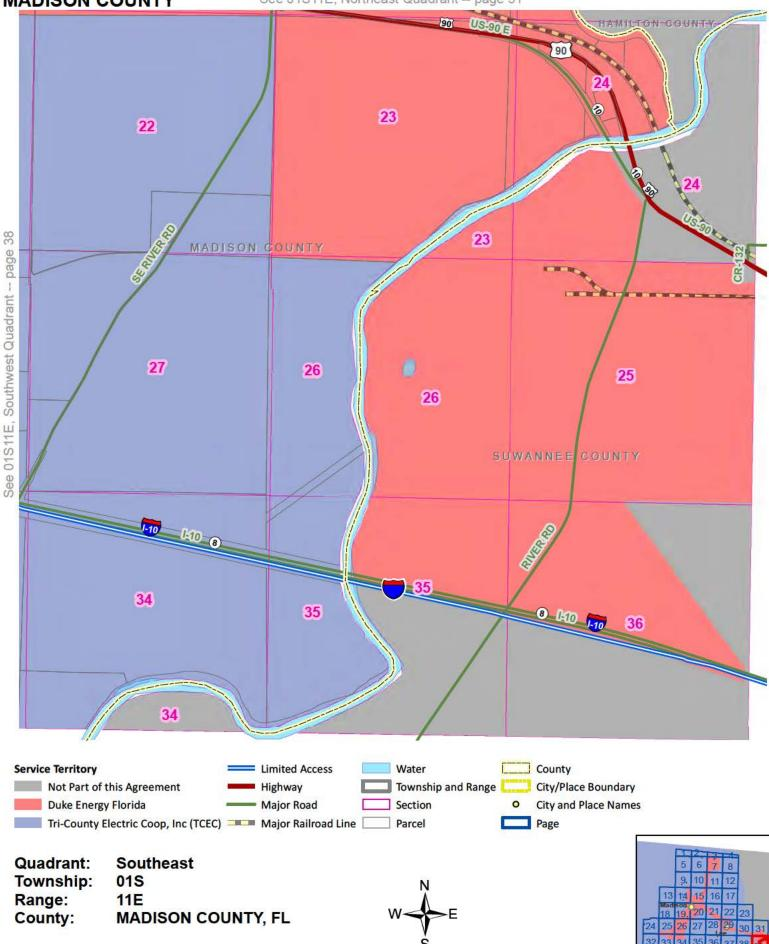


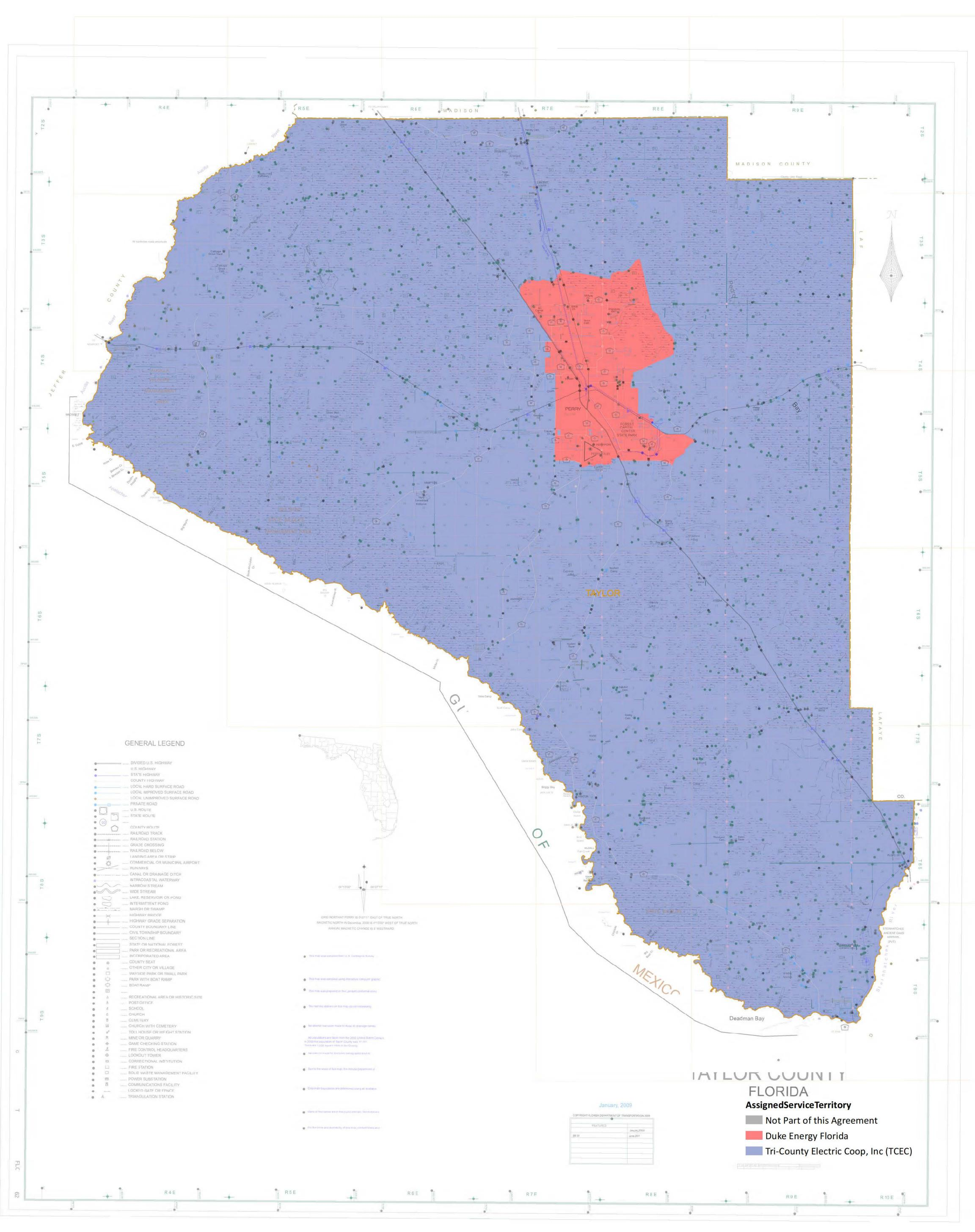
Page 37

Page 115 of 179



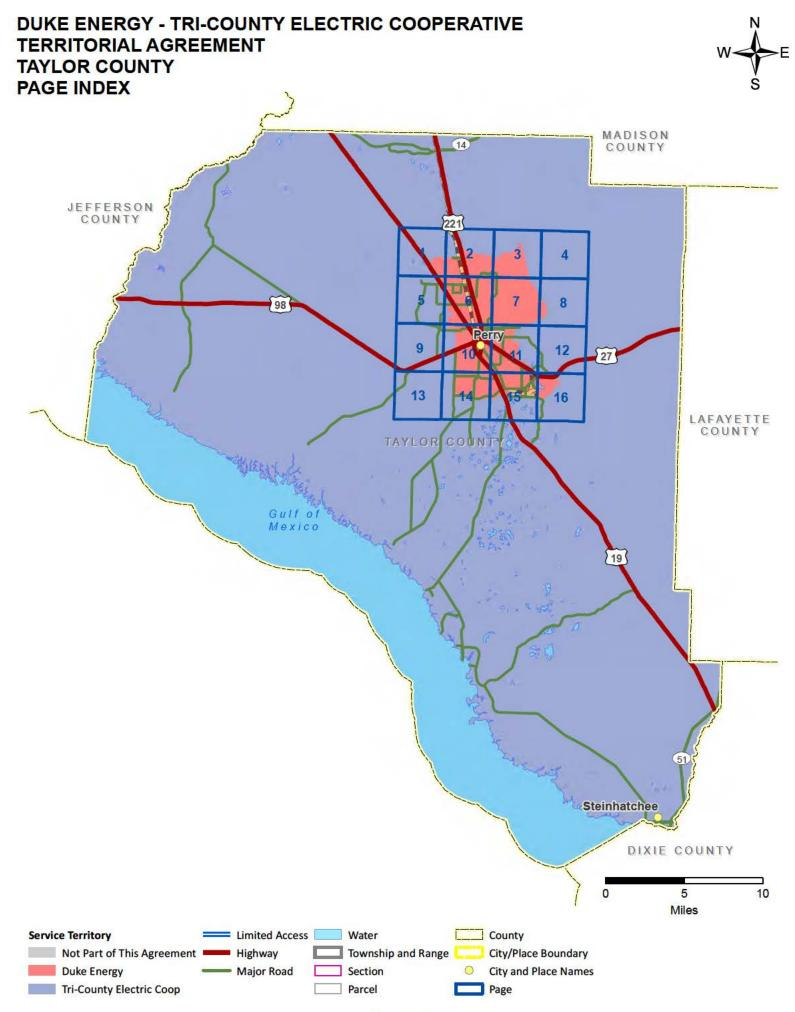




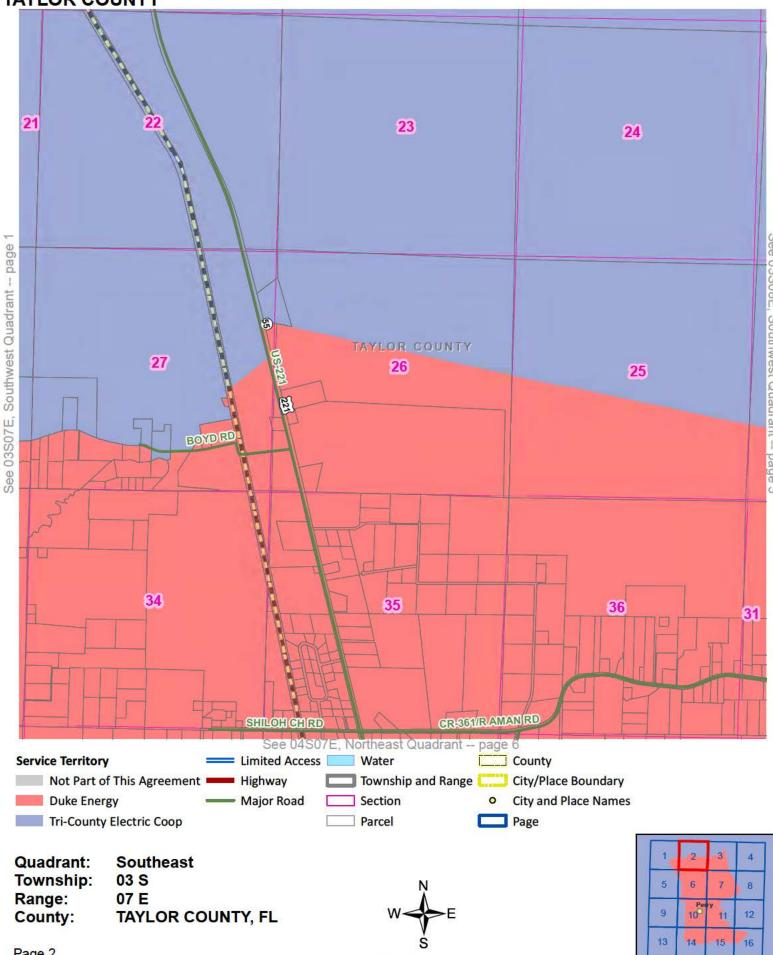


Page 117 of 180

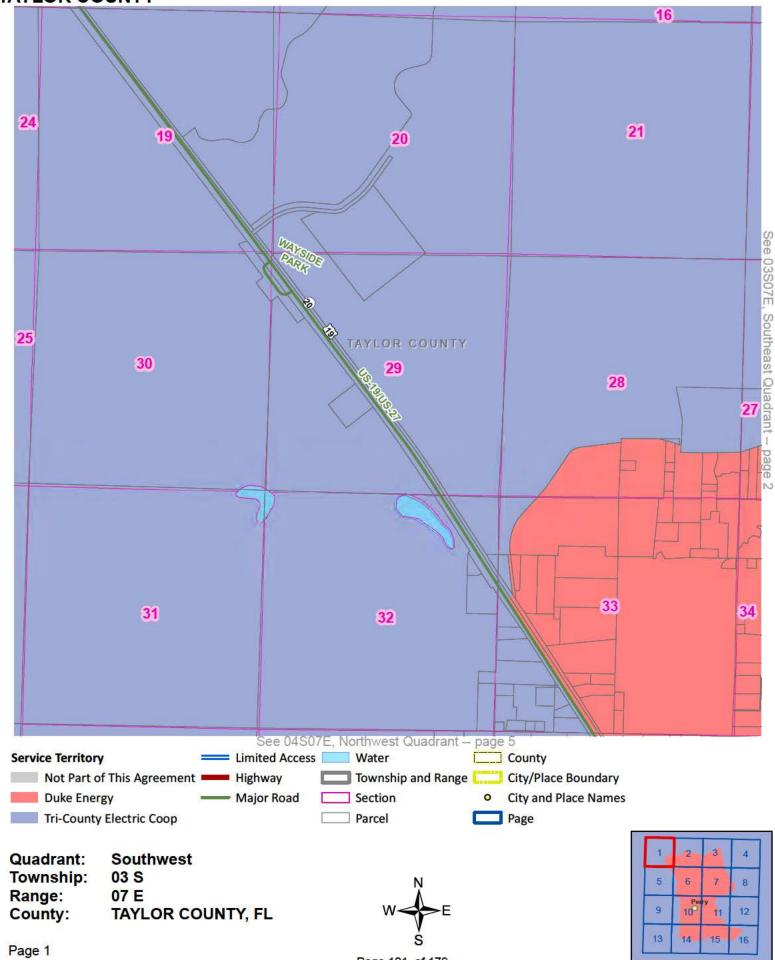
Page 118 of 179

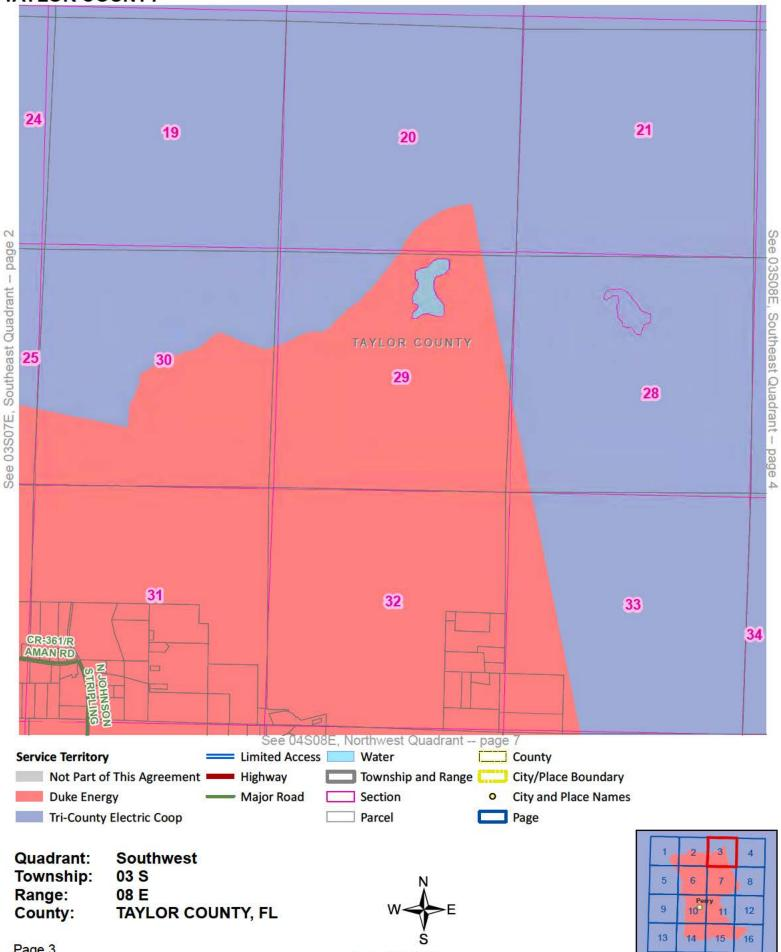


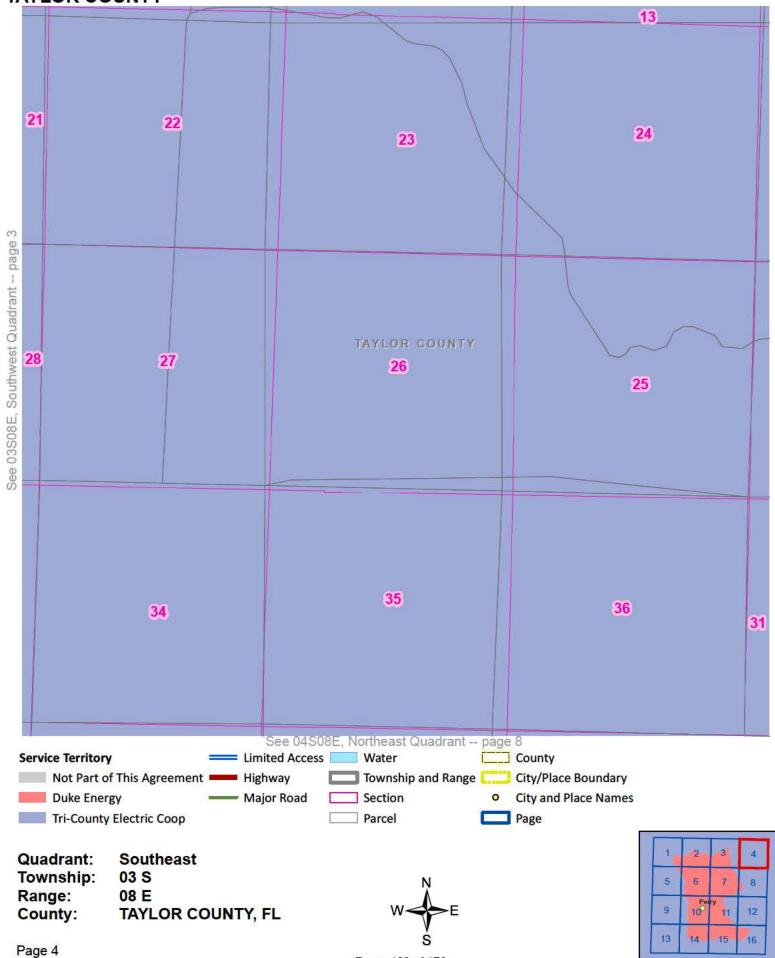
Page 119 of 179



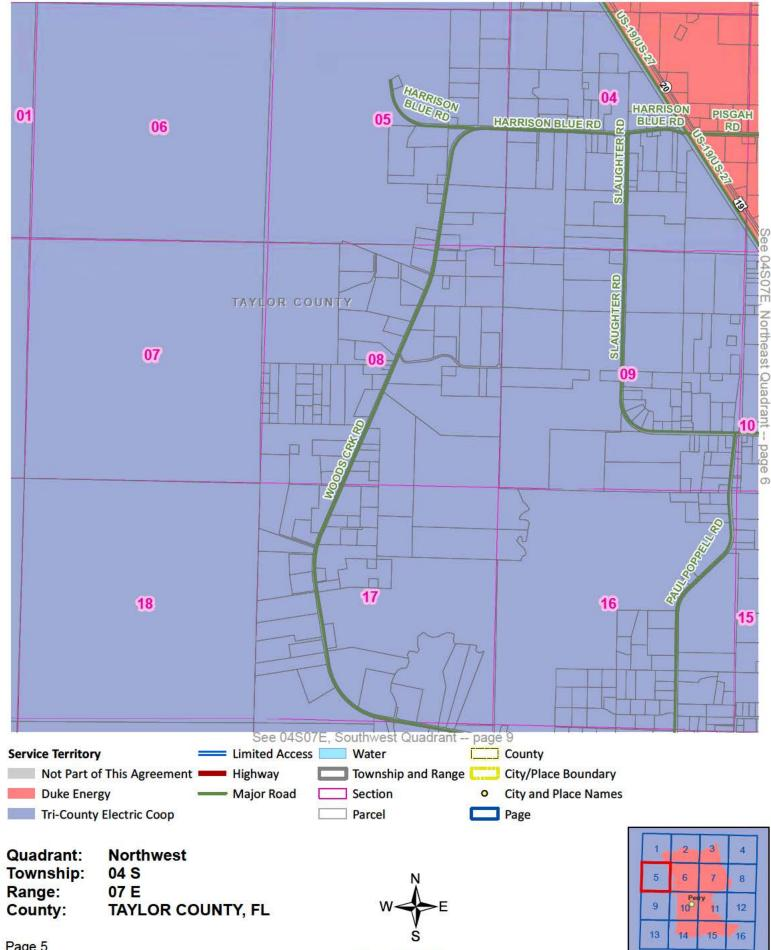
See 03S08E, Southwest Quadrant -- page 3





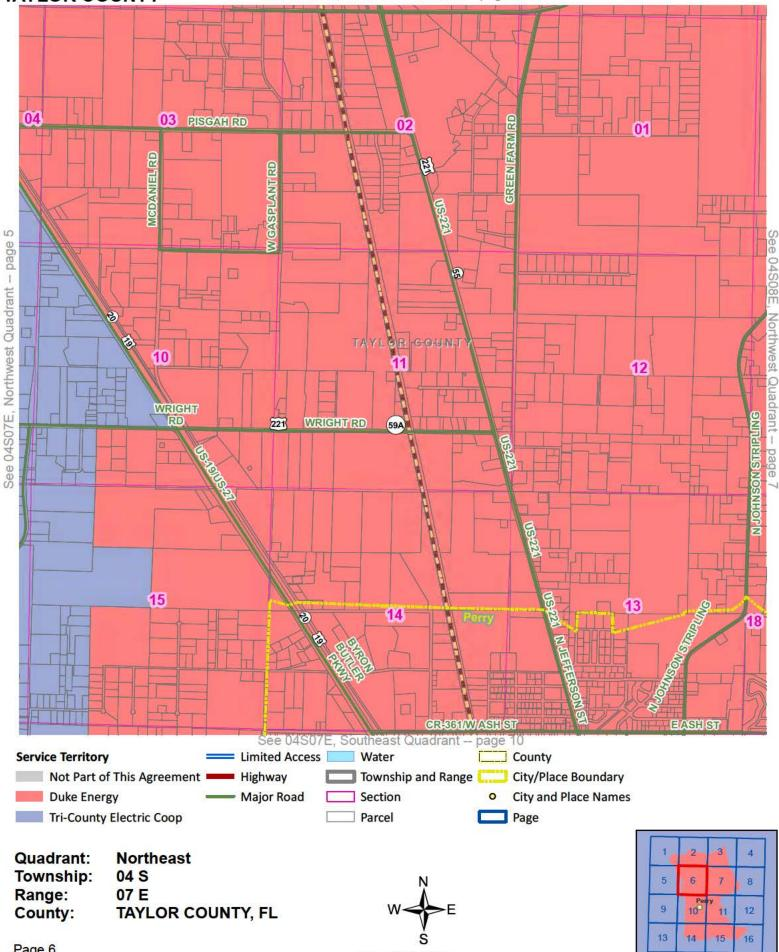


See 03S07E, Southwest Quadrant -- page 1

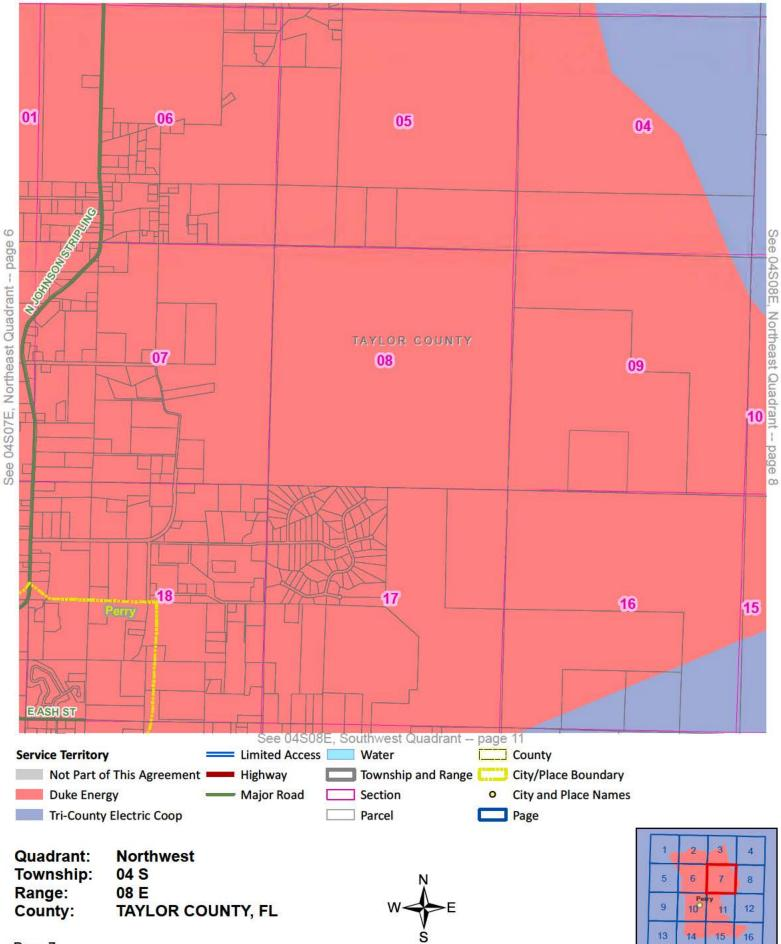


Page 124 of 179



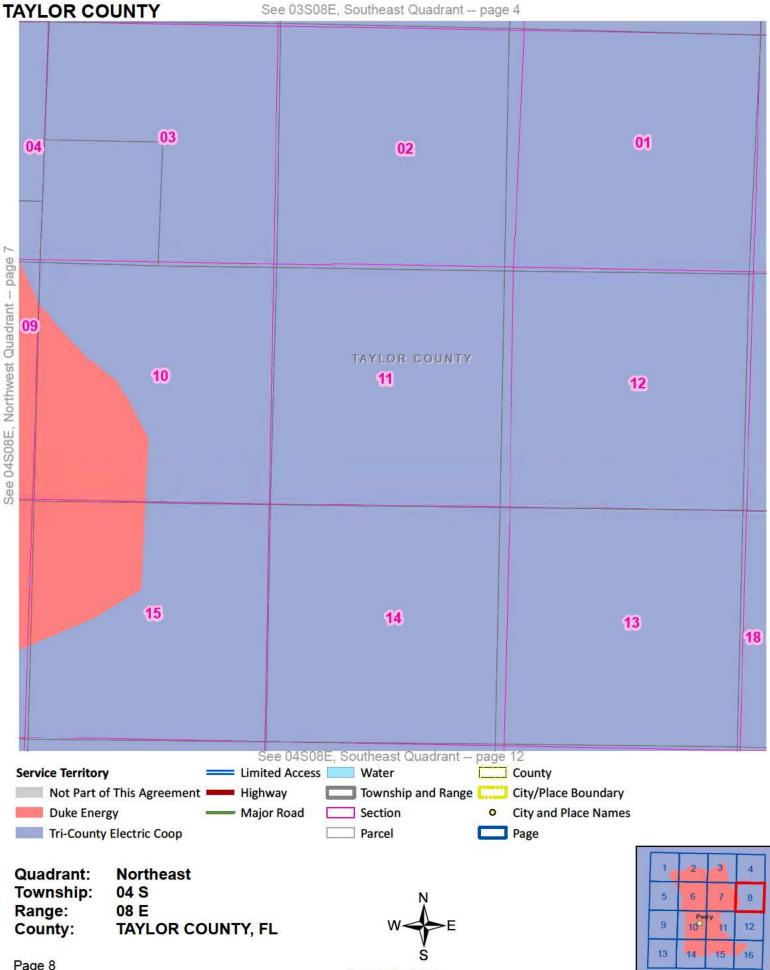


DUKE ENERGY - TRI COUNTY ELECTRIC CO-OP TERRITORIAL AGREEMENT TAYLOR COUNTY See 03S08E, Southwest Quadrant -- page 3

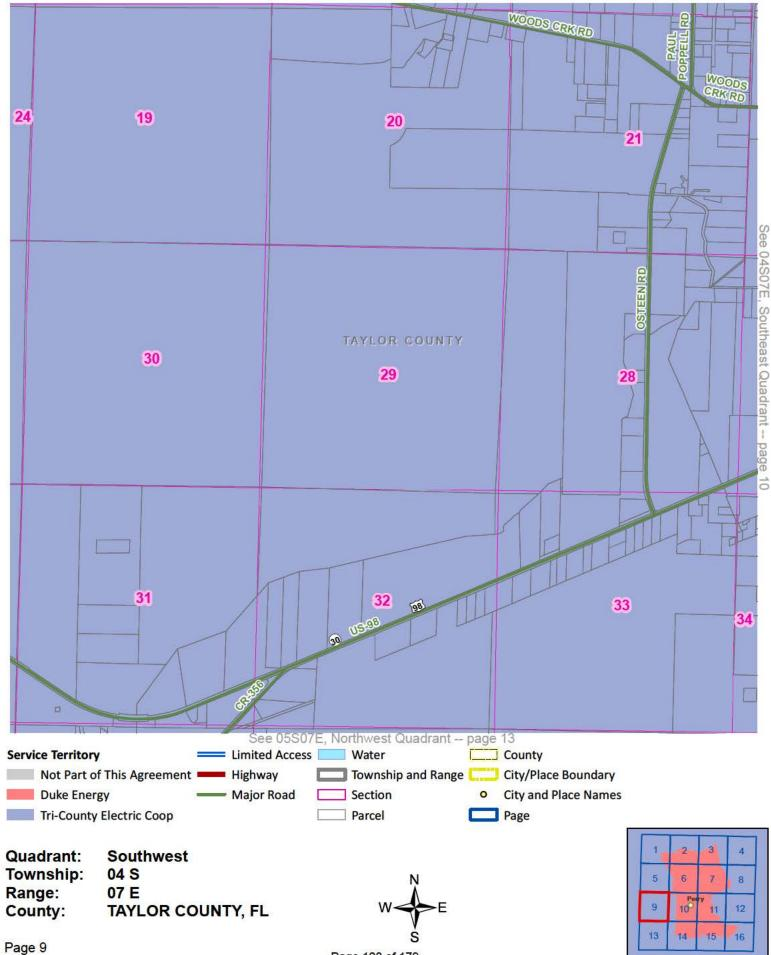


Page 126 of 179

See 03S08E, Southeast Quadrant -- page 4

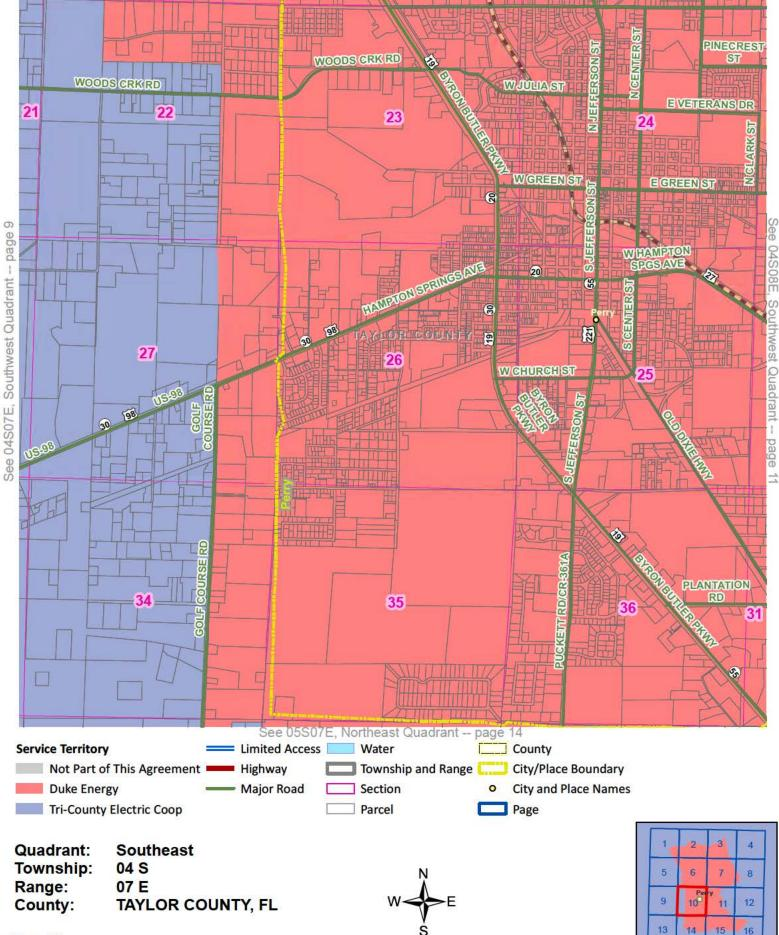






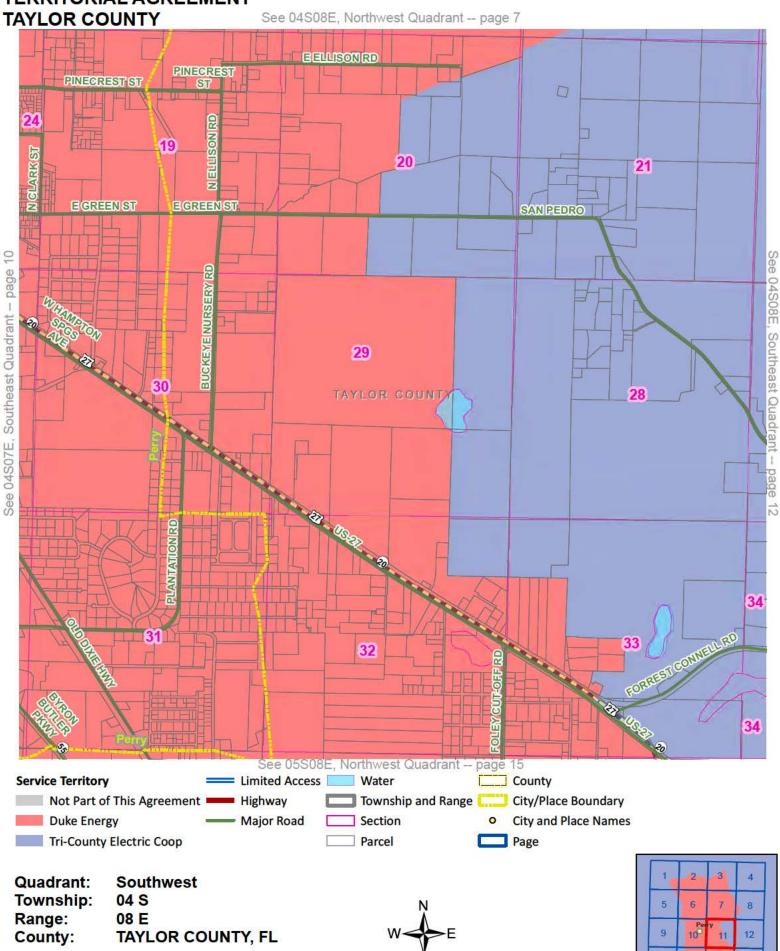
Page 128 of 179

DUKE ENERGY - TRI COUNTY ELECTRIC CO-OP TERRITORIAL AGREEMENT TAYLOR COUNTY See 04S07E, Northeast Quadrant -- page 6



-

Page 129 of 179



Page 11

Page 130 of 179

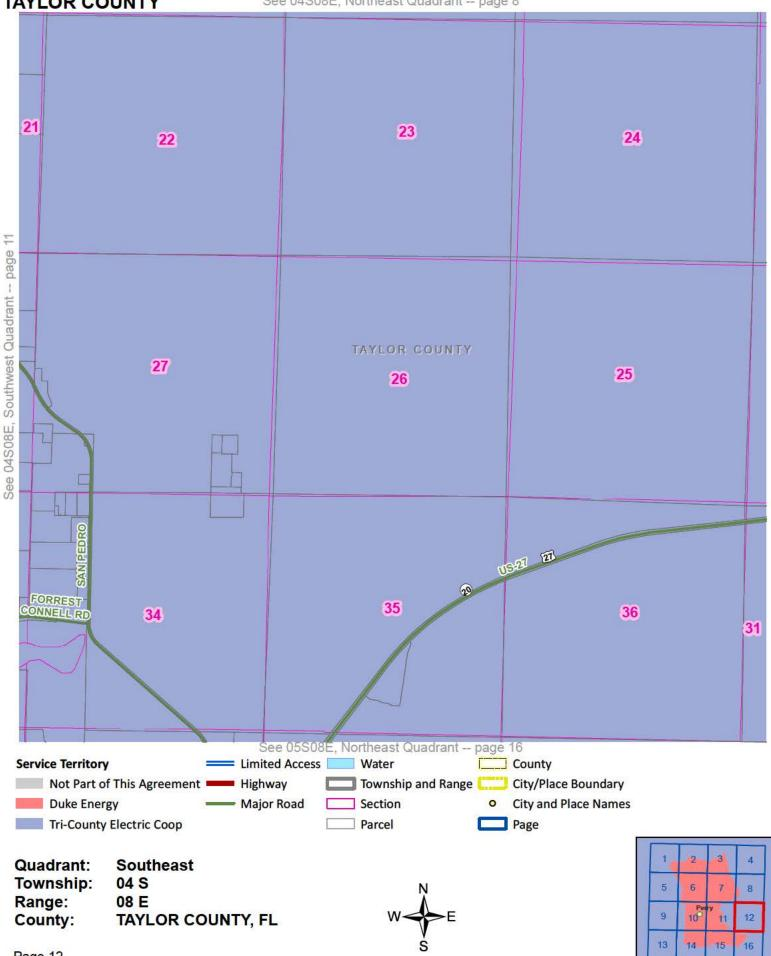
13

14

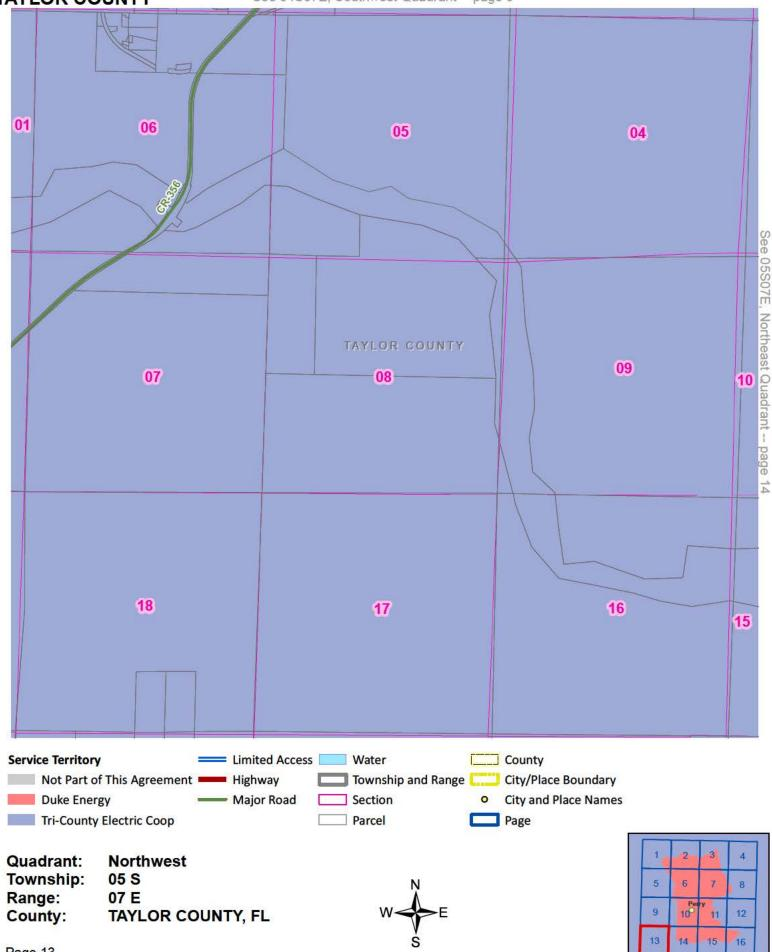
15

16

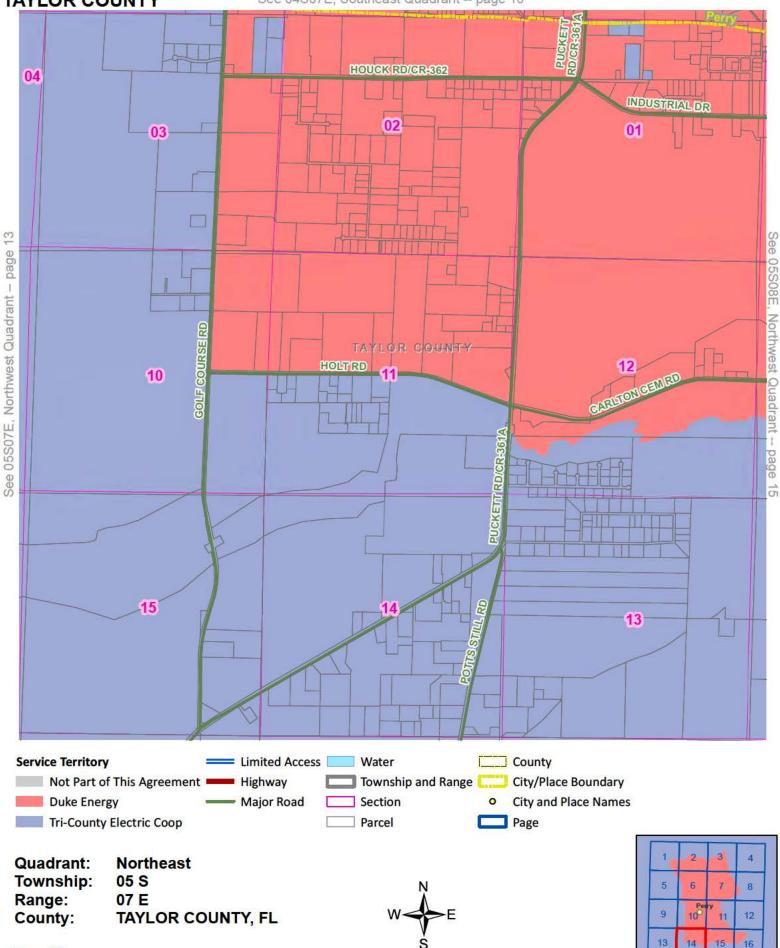
See 04S08E, Northeast Quadrant -- page 8



DUKE ENERGY - TRI COUNTY ELECTRIC CO-OP TERRITORIAL AGREEMENT TAYLOR COUNTY See 04S07E, Southwest Quadrant -- page 9



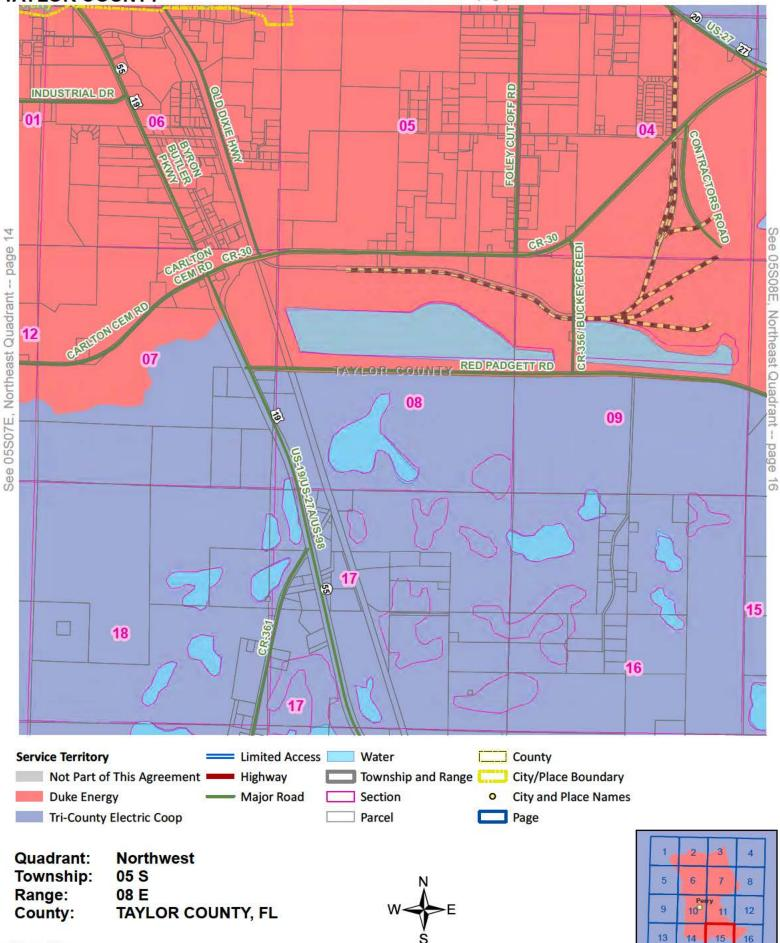




Page 14

Page 133 of 179

DUKE ENERGY - TRI COUNTY ELECTRIC CO-OP TERRITORIAL AGREEMENT TAYLOR COUNTY See 04S08E, Southwest Quadrant -- page 11





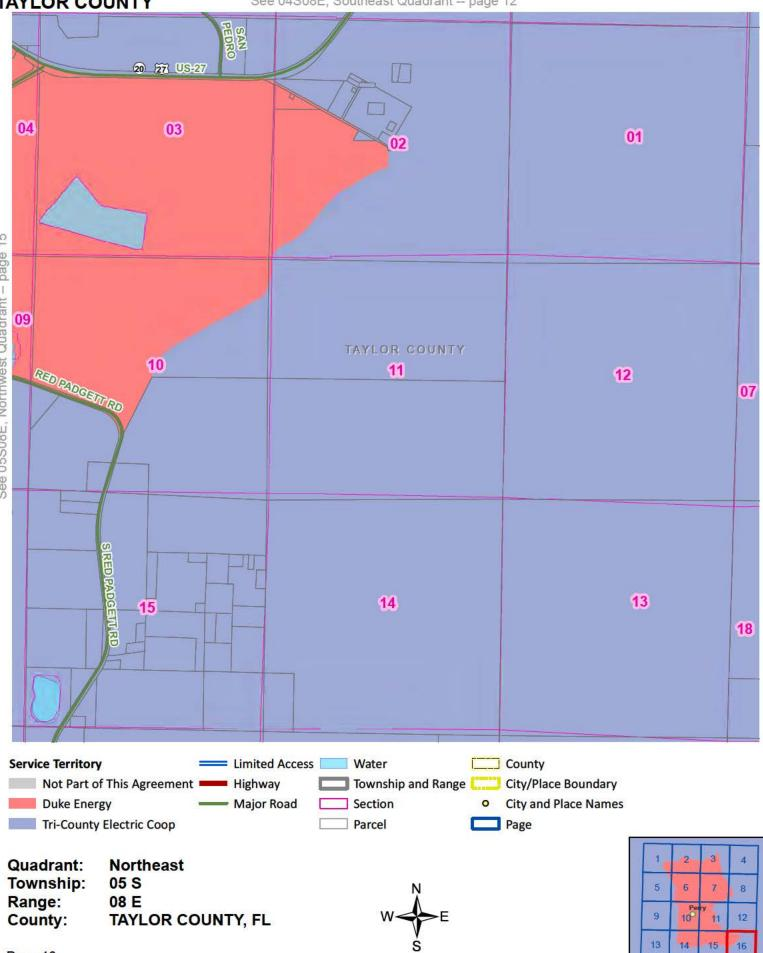


EXHIBIT B

EXTRA-TERRITORIAL CUSTOMERS SERVED BY DUKE ENERGY FLORIDA AND SUBJECT TO TRANSFER TO TRI-COUNTY ELECTRIC COOPERATIVE

EXTRA-TERRITORIAL CUSTOMERS SERVED BY DUKE ENERGY AND SUBJECT TO TRANSFER TO TRI-COUNTY

No.	Premise Address	Customer Type	County	Premise
				No.
1	2830 BOYD RD, PERRY, FL 32347	Residential	TAYLOR	645620818
2	3140 BOYD RD, PERRY, FL 32347	Residential	TAYLOR	931656019
3	3150 BOYD RD, PERRY, FL 32347	Residential	TAYLOR	099340991
4	3266 BOYD RD, PERRY, FL 32347	Residential	TAYLOR	720260790
5	3959 BOYD RD, PERRY, FL 32347	Commercial	TAYLOR	219868342
6	1978 CARY STEPHENS RD, PERRY, FL 32348	Residential	TAYLOR	466460571
7	1978 CARY STEPHENS RD, PERRY, FL 32348	Residential	TAYLOR	164987035
8	0 DICE LN, REA PERRY, FL 32347	Commercial	TAYLOR	658389275
9	1808 DICE RD PERRY, FL 32348	Residential	TAYLOR	366996345
10	1930 DICE RD PERRY, FL 32348	Residential	TAYLOR	366997351
11	0 W HAMPTON SPRINGS AVE, PERRY, FL 32347	Residential	TAYLOR	649731136
12	0 W HAMPTON SPRINGS AVE, PERRY, FL 32347	Residential	TAYLOR	366993327
13	0 W HAMPTON SPRINGS AVE, PERRY, FL 32347	Residential	TAYLOR	366981255
14	0 W HAMPTON SPRINGS AVE, PERRY, FL 32347	Residential	TAYLOR	822662121
15	2296 W HAMPTON SPRINGS AVE, PERRY, FL 32347	Residential	TAYLOR	366998357
16	2372 W HAMPTON SPRINGS AVE, PERRY, FL 32347	Residential	TAYLOR	610191815
17	2490 W HAMPTON SPRINGS AVE, PERRY, FL 32347	Residential	TAYLOR	530430602
18	2500 W HAMPTON SPRINGS AVE, PERRY, FL 32347	Residential	TAYLOR	366977734
19	2521 W HAMPTON SPRINGS AVE, PERRY, FL 32347	Residential	TAYLOR	366978237
20	2645 W HAMPTON SPRINGS AVE, PERRY, FL 32347	Residential	TAYLOR	366991818
21	3111 W HAMPTON SPRINGS AVE, PERRY, FL 32347	Residential	TAYLOR	366986788
22	3340 HARRISON BLUE RD, PERRY, FL 32347	Residential	TAYLOR	707242144
23	1731 HOLT RD, PERRY, FL 32347	Residential	TAYLOR	346223614
24	1899 HOLT RD, PERRY, FL 32347	Residential	TAYLOR	466462080
25	1953 HOLT RD, PERRY, FL 32347	Residential	TAYLOR	466461577
26	1996 KINSEY RD, PERRY, FL 32347	Residential	TAYLOR	366988800
27	2028 KINSEY RD, PERRY, FL 32347	Residential	TAYLOR	366989303
28	2030 KINSEY RD, PERRY, FL 32347	Residential	TAYLOR	902450216
29	2120 SHELTON EDWARDS RD, PERRY, FL 32348	Residential	TAYLOR	366988297
30	2120 SHELTON EDWARDS RD, PERRY, FL 32348	Residential	TAYLOR	984013717
31	2460 SLAUGHTER RD, PERRY, FL 32347	Commercial	TAYLOR	696784541
32	2275 US HIGHWAY 19 N, PERRY, FL 32347	Commercial	TAYLOR	219870354
33	2230 W US HIGHWAY 98 PERRY, FL 32347	Residential	TAYLOR	184140047
34	2324 W US HIGHWAY 98 PERRY, FL 32347	Residential	TAYLOR	366975722
35	2324 W US HIGHWAY 98 PERRY, FL 32347	Residential	TAYLOR	843601148
36	2404 W US HIGHWAY 98 PERRY, FL 32347	Residential	TAYLOR	366976225
37	2430 W US HIGHWAY 98, PERRY, FL 32347	Residential	TAYLOR	366976728
38	2470 W US HIGHWAY 98, PERRY, FL 32347	Residential	TAYLOR	326135733
39	2510 W US HIGHWAY 98 PERRY, FL 32347	Residential	TAYLOR	628459769

40	2531 W US HIGHWAY 98 PERRY, FL 32347	Residential	TAYLOR	366993830
40	2571 W US HIGHWAY 98, PERRY, FL 32347	Commercial	TAYLOR	366994836
42	2571 W US HIGHWAY 98, PERRY, FL 32347	Commercial	TAYLOR	564894150
43	2590 W US HIGHWAY 98, PERRY, FL 32347	Residential	TAYLOR	572693305
44	2595 W US HIGHWAY 98 PERRY, FL 32347	Residential	TAYLOR	366992824
45	2670 W US HIGHWAY 98, PERRY, FL 32347	Commercial	TAYLOR	607996405
46	2780 W US HIGHWAY 98, PERRY, FL 32347	Residential	TAYLOR	580251753
47	2870 W US HIGHWAY 98 PERRY, FL 32347	Residential	TAYLOR	366979746
48	3215 W US HIGHWAY 98 PERRY, FL 32347	Residential	TAYLOR	366986285
49	3215 W US HIGHWAY 98, PERRY, FL 32347	Residential	TAYLOR	214113111
50	1157 NE OLD BLUE SPRINGS ROAD, LEE, FL 32059	Residential	MADISON	656876754
51	1516 NE FERN AVE, PINETTA, FL 32350	Residential	MADISON	659278076
52	1516 NE FERN AVE PINETTA, FL 32350	Residential	MADISON	659277573
53	1831 NE FERN AVE, PINETTA FL 32350	Residential	MADISON	97542440
54	2693 NE PERSIMMON DRIVE, PINETTA, FL 32350	Residential	MADISON	99288176
55	2368 NE PERSIMMON DRIVE, PINETTA, FL 32350	Residential	MADISON	99287170
56	2378 NE PERSIMMON DRIVE, PINETTA, FL 32350	Residential	MADISON	99286667
57	644 NE CELOSIA DRIVE, MADISON, FL 32340	Residential	MADISON	196005519
58	672 NE CELOSIA DRIVE, MADISON, FL 32340	Residential	MADISON	196006022
59	604 NE CELOSIA DRIVE, MADISON, FL 32340	Residential	MADISON	196005016
60	150 NE CHEROKEE ROSE WAY, MADISON, FL 32340	Residential	MADISON	753047336
61	851 NE ASPEN STREET, MADISON, FL 32340	Residential	MADISON	99229325
62	328 NE ASTER STREET, MADISON, FL 32340	Residential	MADISON	99300248
63	328 NE ASTER STREET, MADISON, FL 32340	Commercial	MADISON	99299745
64	1660 AUCILLA ROAD, MONTICELLO, FL 32344	Residential	JEFFERSON	466367516
65	00 BASSET DAIRY ROAD, MONTICELLO, FL 32344	Commercial	JEFFERSON	244187889
<mark>66</mark>	2361 BASSET DAIRY ROAD, MONTICELLO, FL 32344	Commercial	JEFFERSON	765795871
67	40 BIG JOE ROAD, MONTICELLO, FL 32344	Residential	JEFFERSON	244170284
<mark>68</mark>	249 CLAYTON ROAD, LLOYD, FL 32337	Residential	JEFFERSON	366895745
69	249 CLAYTON ROAD, LLOYD, FL 32337	Residential	JEFFERSON	801657947
70	255 CLAYTON ROAD, LLOYD, FL 32337	Residential	JEFFERSON	366896248
71	349 CLAYTON ROAD, LLOYD, FL 32337	Commercial	JEFFERSON	366896751
72	349 CLAYTON ROAD, LLOYD, FL 32337	Residential	JEFFERSON	606717594
73	12 DAVIS RD WACISSA, FL 32361	Residential	JEFFERSON	951074456
74	116 DAVIS RD, MONTICELLO, FL 32344	Residential	JEFFERSON	489715267
75	116 DAVIS RD, BOX 103-R MONTICELLO, FL 32344	Residential	JEFFERSON	508889124
76	175 DAVIS RD, MONTICELLO, FL 32344	Residential	JEFFERSON	769561129
77	0 FANLEW RD (162 NATURAL BRIDGE), WACISSA, FL 32361	Residential	JEFFERSON	564563176
78	10 FANLEW RD, WACISSA, FL 32361	Residential	JEFFERSON	489714261
79	20 FANLEW RD, WACISSA, FL 32361	Residential	JEFFERSON	489720297
80	103 FANLEW RD MONTICELLO, FL 32344	Residential	JEFFERSON	444181355
81	667 FANLEW RD MONTICELLO, FL 32344	Residential	JEFFERSON	759046114
82	780 FANLEW RD MONTICELLO, FL 32344	Residential	JEFFERSON	625869822
83	1382 FANLEW RD MONTICELLO, FL 32344	Residential	JEFFERSON	092817712
84	1382 FANLEW RD MONTICELLO, FL 32344	Residential	JEFFERSON	489719291

85	1382 FANLEW RD MONTICELLO, FL 32344	Residential	JEFFERSON	489719794
86	1505 FANLEW RD, MONTICELLO, FL 32344	Commercial	JEFFERSON	134370348
87	1559 FANLEW RD WACISSA, FL 32361	Residential	JEFFERSON	489721806
88	1599 FANLEW RD MONTICELLO, FL 32344	Residential	JEFFERSON	489722309
89	1674 FANLEW RD MONTICELLO, FL 32344	Residential	JEFFERSON	489722812
90	1674 FANLEW RD MONTICELLO, FL 32344	Residential	JEFFERSON	489723315
91	1683 FANLEW RD, MONTICELLO, FL 32344	Residential	JEFFERSON	061837505
92	1683 FANLEW RD, MONTICELLO, FL 32344	Residential	JEFFERSON	895506947
93	1841 FANLEW RD MONTICELLO, FL 32344	Residential	JEFFERSON	489723818
94	2988 FANLEW RD MONTICELLO, FL 32344	Residential	JEFFERSON	224656544
95	2990 FANLEW RD, WACISSA, FL 32361	Commercial	JEFFERSON	871766130
96	2990 FANLEW RD, WACISSA, FL 32361	Commercial	JEFFERSON	848698939
97	2990 FANLEW RD, WACISSA, FL 32361	Commercial	JEFFERSON	079172311
98	2990 FANLEW RD, WACISSA, FL 32361	Commercial	JEFFERSON	553305400
99	435 FRANK LACY ROAD, MONTICELLO, FL 32344	Residential	JEFFERSON	824137415
100	2551 FREEMAN ROAD, LAMONT, FL 32336	Residential	JEFFERSON	668204817
101	3611 GAMBLE RD, LLOYD, FL 32337	Residential	JEFFERSON	366893733
102	3778 GAMBLE RD, MONTICELLO, FL 32344	Residential	JEFFERSON	366894236
103	22035 GAMBLE RD, MONTICELLO, FL 32344	Commercial	JEFFERSON	275929510
104	22288 GAMBLE RD, WACISSA, FL 32361	Commercial	JEFFERSON	596790042
105	6000 GAMBLE RD, LLOYD, FL 32337	Residential	JEFFERSON	366897254
106	103 HIDDEN ACRES, MONTICELLO, FL 32344	Residential	JEFFERSON	475400947
107	144 HIDDEN ACRES, MONTICELLO, FL 32344	Residential	JEFFERSON	191841921
108	190 HIDDEN ACRES, MONTICELLO, FL 32344	Commercial	JEFFERSON	013900630
109	236 HIDDEN ACRES, MONTICELLO, FL 32344	Residential	JEFFERSON	426407329
110	260 HIDDEN ACRES, MONTICELLO, FL 32344	Residential	JEFFERSON	489717782
111	375 HIDDEN ACRES MONTICELLO, FL 32344	Residential	JEFFERSON	489716273
112	376 HIDDEN ACRES MONTICELLO, FL 32344	Residential	JEFFERSON	615775115
113	390 HIDDEN ACRES, MONTICELLO, FL 32344	Residential	JEFFERSON	489716776
114	528 HIDDEN ACRES MONTICELLO, FL 32344	Residential	JEFFERSON	004146815
115	528 HIDDEN ACRES, MONTICELLO, FL 32344	Residential	JEFFERSON	240395335
116	629 HIDDEN ACRES MONTICELLO, FL 32344	Residential	JEFFERSON	557119279
117	753 HIDDEN ACRES, MONTICELLO, FL 32344	Residential	JEFFERSON	576561148
118	791 HIDDEN ACRES, MONTICELLO, FL 32344	Residential	JEFFERSON	253066858
119	947 HIDDEN ACRES MONTICELLO, FL 32344	Residential	JEFFERSON	382792343
120	947 HIDDEN ACRES, MONTICELLO, FL 32344	Residential	JEFFERSON	934687042
121	157 KINSEY CEMETARY ROAD, MONTICELLO, FL 32344	Residential	JEFFERSON	244173805
122	157 KINSEY CEMETARY ROAD, MONTICELLO, FL 32344	Commercial	JEFFERSON	244174811
123	34 L&B LANE, MONTICELLO, FL 32344	Residential	JEFFERSON	366910332
124	63 L&B LANE, MONTICELLO, FL 32344	Residential	JEFFERSON	975437638
125	1850 MONTICELLO, HWY 90, MONTICELLO, FL 32344	Residential	JEFFERSON	571019181
126	1950 MONTICELLO, HWY 27, MONTICELLO, FL 32344	Commercial	JEFFERSON	366913350
127	2050 MONTICELLO, HWY 57, MONTICELLO, FL 32344	Residential	JEFFERSON	489715770
128	145 NATURAL BRIDGE RD MONTICELLO, FL 32344	Residential	JEFFERSON	367637116
129	145 NATURAL BRIDGE RD, MONTICELLO, FL 32344	Residential	JEFFERSON	831873257
130	209 NATURAL BRIDGE RD, MONTICELLO, FL 32344	Residential	JEFFERSON	873871225
131	209 NATURAL BRIDGE RD, MONTICELLO, FL 32344	Residential	JEFFERSON	489711746

4.0.0			IEEEEDCON	272400226
133	789 NATURAL BRIDGE RD MONTICELLO, FL 32344	Residential	JEFFERSON	372109336
134	1251 NATURAL BRIDGE RD MONTICELLO, FL 32344	Residential	JEFFERSON	630743892
135	2689 NORTH SALT ROAD, MONTICELLO, FL 32344	Residential	JEFFERSON	881822523
136	2689 NORTH SALT ROAD, MONTICELLO, FL 32344	Commercial	JEFFERSON	639727975
137	234 W NUTALL HWY MONTICELLO, FL 32344	Commercial	JEFFERSON	700500143
138	234 W NUTALL HWY, MONTICELLO, FL 32344	Commercial	JEFFERSON	319863951
139	74 PASO FINO RD MONTICELLO, FL 32344	Residential	JEFFERSON	489720800
140	74 PASO FINO RD, MONTICELLO, FL 32344	Residential	JEFFERSON	236639511
141	133 PASO FINO RD, MONTICELLO, FL 32344	Residential	JEFFERSON	067412100
142	242 PASO FINO RD, MONTICELLO, FL 32344	Residential	JEFFERSON	569209890
143	342 PASO FINO RD, MONTICELLO, FL 32344	Residential	JEFFERSON	540572591
144	350 PASO FINO RD, MONTICELLO, FL 32344	Residential	JEFFERSON	489721303
145	8 PHILLIPS ROAD, WAUKEENAH, FL 32344	Commercial	JEFFERSON	366909326
146	73 PHILLIPS ROAD, WAUKEENAH, FL 32344	Residential	JEFFERSON	366907817
147	124 PHILLIPS ROAD, WAUKEENAH, FL 32344	Residential	JEFFERSON	366908320
148	124 SHANNON RD, MONTICELLO, FL 32344	Residential	JEFFERSON	489713255
149	188 SHANNON RD, MONTICELLO, FL 32344	Residential	JEFFERSON	489713758
150	190 SHANNON RD, MONTICELLO, FL 32344	Residential	JEFFERSON	669712308
151	220 SHANNON RD, MONTICELLO, FL 32344	Residential	JEFFERSON	590764441
152	0 STATE ROAD 59, MONTICELLO, FL 32344	Residential	JEFFERSON	489717279
153	0 STATE ROAD 59, WACISSA, FL 32361	Residential	JEFFERSON	489724824
154	07 STATE ROAD 59, LLOYD, FL 32337	Residential	JEFFERSON	366898763
155	08 STATE ROAD 59, LLOYD, FL 32337	Commercial	JEFFERSON	366899769
156	09 STATE ROAD 59, LLOYD, FL 32337	Commercial	JEFFERSON	366912847
157	119 STATE ROAD 59, LLOYD, FL 32337	Residential	JEFFERSON	366899266
158	1082 TRAM RD, WACISSA, FL 32361	Residential	JEFFERSON	366940512
159	1502 TRAM RD, MONTICELLO, FL 32344	Residential	JEFFERSON	719412732
160	1612 TRAM RD, MONTICELLO, FL 32344	Residential	JEFFERSON	366942021
161	1862 TRAM RD, MONTICELLO, FL 32344	Residential	JEFFERSON	366942524
162	1920 TRAM RD, WACISSA, FL 32361	Residential	JEFFERSON	019525305
163	2074 TRAM RD, WACISSA, FL 32361	Residential	JEFFERSON	051575157
164	2108 TRAM RD, WACISSA, FL 32361	Residential	JEFFERSON	366943027
165	4187 EAST WASHINGTON HWY, MONTICELLO, FL 32344	Residential	JEFFERSON	244167769
166	4725 EAST WASHINGTON HWY, MONTICELLO, FL 32344	Residential	JEFFERSON	244169278
167	5118 EAST WASHINGTON HWY, MONTICELLO, FL 32344	Residential	JEFFERSON	244171793
168	5907 EAST WASHINGTON HWY, MONTICELLO, FL 32344	Residential	JEFFERSON	244174308
169	6018 EAST WASHINGTON HWY, MONTICELLO, FL 32344	Residential	JEFFERSON	657733363
170	6018 EAST WASHINGTON HWY, MONTICELLO, FL 32344	Residential	JEFFERSON	686434543
171	6259 EAST WASHINGTON HWY, MONTICELLO, FL 32344	Residential	JEFFERSON	715053734
172	6484 EAST WASHINGTON HWY, MONTICELLO, FL 32344	Residential	JEFFERSON	539976033
173	6502 EAST WASHINGTON HWY, MONTICELLO, FL 32344	Residential	JEFFERSON	608998699
174	7242 EAST WASHINGTON HWY, MONTICELLO, FL 32344	Residential	JEFFERSON	244184368
175	7261 EAST WASHINGTON HWY, MONTICELLO, FL 32344	Commercial	JEFFERSON	244183362
176	7261 EAST WASHINGTON HWY, MONTICELLO, FL 32344	Commercial	JEFFERSON	244183865
177	3984 WEST CAPPS ROAD, MONTICELLO, FL 32344	Residential	JEFFERSON	775607389
178	4957 WEST CAPPS ROAD, MONTICELLO, FL 32344	Residential	JEFFERSON	366910835
179	4955 WEST CAPPS ROAD, MONTICELLO, FL 32344	Residential	JEFFERSON	366911841
180	6199 WEST CAPPS ROAD, MONTICELLO, FL 32344	Residential	JEFFERSON	366902284
100	UIJJ WEJI CAFFJ NOAD, WONTICELLO, FE 32344	NESIUEIILIAI		500502204

181	0 US HIGHWAY 19 S MONTICELLO, FL 32344	Commercial	JEFFERSON	815046039
182	190 STARRY FIELD RD, LAMONT, FL 32336	Residential	JEFFERSON	952934056
183	296 STARRY FIELD RD, LAMONT, FL 32336	Residential	JEFFERSON	122540860
184	398 STARRY FIELD RD LAMONT, FL 32336	Residential	JEFFERSON	122541363
185	398 STARRY FIELD RD, LAMONT, FL 32336	Residential	JEFFERSON	378868123
186	3354 ASHVILLE HWY, MONTICELLO, FL 32344	Residential	JEFFERSON	244188392
187	3679 OLD LLOYD RD, MONTICELLO, FL 32344	Commercial	JEFFERSON	697464059
188	1051 OLD LLOYD RD MONTICELLO FL 32344	Residential	JEFFERSON	292386858
189	1167 OLD LLOYD RD, MONTICELLO, FL 32344	Residential	JEFFERSON	292413517
190	33 LESLIE RD, MONTICELLO, FL 32344	Residential	JEFFERSON	292415529
191	54 LESLIE RD, MONTICELLO, FL 32344	Residential	JEFFERSON	762893254
192	65 LESLIE RD, MONTICELLO, FL 32344	Residential	JEFFERSON	292416535
193	72 LESLIE RD, MONTICELLO, FL 32344	Residential	JEFFERSON	676794437
194	73 LESLIE RD, MONTICELLO, FL 32344	Residential	JEFFERSON	292417038
195	1399 OLD LLOYD RD, MONTICELLO, FL 32344	Residential	JEFFERSON	324091030
196	13 HONEY BEE LANE, MONTICELLO, FL 32344	Residential	JEFFERSON	292426595
197	1732 PINEY WOODS RD, MONTICELLO, FL 32344	Commercial	JEFFERSON	292426595
198	1947 OLD LLOYD RD, MONTICELLO, FL 32344	Residential	JEFFERSON	292438667
199	305 BENTLEY STREET, MONTICELLO, FL 32344	Residential	JEFFERSON	292436655
200	305 BENTLEY STREET, MONTICELLO, FL 32344	Commercial	JEFFERSON	292437158
201	2101 OLD LLOYD RD, MONTICELLO, FL 32344	Residential	JEFFERSON	292439170
202	2219 OLD LLOYD RD, MONTICELLO, FL 32344	Residential	JEFFERSON	667133427
203	4179 OLD LLOYD RD, MONTICELLO, FL 32344	Residential	JEFFERSON	292451242
204	258 PINEYWOOD RD, MONTICELLO, FL 32344	Residential	JEFFERSON	219817539
205	550 PINEYWOOD RD, MONTICELLO, FL 32344	Residential	JEFFERSON	219819551
206	703 PINEYWOOD RD, MONTICELLO, FL 32344	Residential	JEFFERSON	219820557
207	705 PINEYWOOD RD, MONTICELLO, FL 32344	Residential	JEFFERSON	219821060
208	731 PINEYWOOD RD, MONTICELLO, FL 32344	Residential	JEFFERSON	219821563
209	733 PINEYWOOD RD, MONTICELLO, FL 32344	Residential	JEFFERSON	219823072
210	753 PINEYWOOD RD, MONTICELLO, FL 32344	Residential	JEFFERSON	219823575
211	795 PINEYWOOD RD, MONTICELLO, FL 32344	Residential	JEFFERSON	219824078
212	871 PINEYWOOD RD, MONTICELLO, FL 32344	Residential	JEFFERSON	219826090
213	91 E GLENN RD, MONTICELLO, FL 32344	Residential	JEFFERSON	219829108
214	246 BEN RD, MONTICELLO, FL 32344	Residential	JEFFERSON	219827599
215	2878 WAUKEENAH HWY, MONTICELLO, FL 32344	Commercial	JEFFERSON	219832126
216	2878 WAUKEENAH HWY, MONTICELLO, FL 32344	Residential	JEFFERSON	219833132
217	2852 WAUKEENAH HWY, MONTICELLO, FL 32344	Commercial	JEFFERSON	219831120
218	4034 WAUKEENAH HWY, MONTICELLO, FL 32344	Residential	JEFFERSON	219840677
219	2665 AUCILLA RD, MONTICELLO, FL 32344	Residential	JEFFERSON	795476652
220	2665 AUCILLA RD, MONTICELLO, FL 32344	Residential	JEFFERSON	926978514
221	3260 GAMBLE RD, MONTICELLO, FL 32344	Commercial	JEFFERSON	728569701
222	3260 GAMBLE RD, MONTICELLO, FL 32344	Commercial	JEFFERSON	231863508
223	54 MILLER RD, LLOYD, FL 32337	Residential	JEFFERSON	416801393
224	76 MILLER RD, LLOYD, FL 32337	Residential	JEFFERSON	416800387
225	68 MILLER RD, LLOYD, FL 32337	Residential	JEFFERSON	416799884

Ехнівіт С

EXTRA-TERRITORIAL CUSTOMERS SERVED BY TRI-COUNTY ELECTRIC COOPERATIVE AND SUBJECT TO TRANSFER TO DUKE ENERGY FLORIDA

EXTRA-TERRITORIAL CUSTOMERS SERVED BY TRI-COUNTY AND SUBJECT TO TRANSFER TO DUKE ENERGY

No.	Premise Address	Customer Type	County
1	192 SE ABERNATHY WAY, MADISON, FL 32340	Residential	MADISON
2	192 SE ABERNATHY WAY, MADISON, FL 32340	Residential	MADISON
3	204 SE ABERNATHY WAY, MADISON, FL 32340	Residential	MADISON
4	219 SW ABERNATHY WAY, MADISON, FL 32340	Residential	MADISON
5	152 SE ARNETT AVENUE, MADISON, FL 32340	Residential	MADISON
6	280 SE ARNETT AVENUE, MADISON, FL 32340	Residential	MADISON
7	373 SE ARNETT AVENUE, MADISON, FL 32340	Residential	MADISON
8	141 NE BAHIA TRAIL, MADISON, FL 32340	Residential	MADISON
9	141 NE BAHIA TRAIL, MADISON, FL 32340	Residential	MADISON
10	141 NE BAHIA TRAIL, MADISON, FL 32340	Residential	MADISON
11	360 BETHUNE TRAIL, MADISON, FL 32340	Residential	MADISON
12	SW BRIAN EARNHART ROAD, MADISON, FL 32340	Residential	MADISON
13	1546 SW BRIAN EARNHART ROAD, MADISON, FL 32340	Residential	MADISON
14	1546 SW BRIAN EARNHART ROAD, MADISON, FL 32340	Residential	MADISON
15	284 NE CALADIUM WAY, MADISON, FL 32340	Residential	MADISON
16	3224 NE COLIN KELLY HWY, MADISON, FL 32340	Residential	MADISON
17	3224 NE COLIN KELLY HWY, MADISON, FL 32340	Residential	MADISON
18	3224 NE COLIN KELLY HWY, MADISON, FL 32340	Residential	MADISON
19	5444 NE COLIN KELLY HWY, MADISON, FL 32340	Residential	MADISON
20	5444 NE COLIN KELLY HWY, MADISON, FL 32340	Residential	MADISON
21	8542 NE COLIN KELLY HWY, PINETTA, FL 32350	Residential	MADISON
22	8801 NE COLIN KELLY HWY, PINETTA, FL 32350	Residential	MADISON
23	9314 NE COLIN KELLY HWY, PINETTA, FL 32350	Residential	MADISON
24	380 SE CORINTH CHURCH ROAD, LEE, FL 32059	Commercial	MADISON
25	408 SE CORINTH CHURCH ROAD, LEE, FL 32059	Residential	MADISON
26	1297 NE COUNTY ROAD 255, LEE, FL 32059	Residential	MADISON
27	1297 NE COUNTY ROAD 255, LEE, FL 32059	Residential	MADISON
28	4972 SW COUNTY ROAD 14, MADISON, FL 32340	Residential	MADISON
29	4972 SW COUNTY ROAD 14, MADISON, FL 32340	Residential	MADISON
30	4972 SW COUNTY ROAD 14, MADISON, FL 32340	Residential	MADISON
31	4972 SW COUNTY ROAD 14, MADISON, FL 32340	Residential	MADISON
32	5594 SW COUNTY ROAD 14, MADISON, FL 32340	Residential	MADISON
33	6472 SW COUNTY ROAD 14, MADISON, FL 32340	Residential	MADISON
34	6431 SW COUNTY ROAD 14, MADISON, FL 32340	Residential	MADISON
35	6431 SW COUNTY ROAD 14, MADISON, FL 32340	Residential	MADISON
36	6552 SW COUNTY ROAD 14, MADISON, FL 32340	Residential	MADISON
37	SE DONALDSON GRADE ROAD, LEE, FL 32059	Commercial	MADISON
38	515 NE ELDERBERRY STREET, PINETTA, FL 32350	Residential	MADISON
39	515 NE ELDERBERRY STREET, PINETTA, FL 32350	Residential	MADISON

40	679 SE FARM ROAD, MADISON, FL 32340	Residential	MADISON
41	721 SE FARM ROAD, MADISON, FL 32340	Residential	MADISON
42	1432 NE GOOSEBERRY STREET, LEE, FL 32059	Residential	MADISON
43	316 NW LITTLE CAT ROAD, MADISON, FL 32340	Residential	MADISON
44	463 NW LITTLE CAT ROAD, MADISON, FL 32340	Residential	MADISON
45	946 NE OLD BLUE SPRINGS ROAD, LEE, FL 32059	Residential	MADISON
46	1065 NE OLD BLUE SPRINGS ROAD, LEE, FL 32059	Residential	MADISON
47	SE OLD COUNTY CAMP ROAD, MADISON, FL 32340	Residential	MADISON
48	SE OLD COUNTY CAMP ROAD, MADISON, FL 32340	Residential	MADISON
49	SE OLD COUNTY CAMP ROAD, MADISON, FL 32340	Residential	MADISON
50	134 SE OLD COUNTY CAMP ROAD, MADISON, FL 32340	Residential	MADISON
51	296 SE OLD COUNTY CAMP ROAD, MADISON, FL 32340	Residential	MADISON
52	293 SE OLD COUNTY CAMP ROAD, MADISON, FL 32340	Residential	MADISON
53	495 SE OLD COUNTY CAMP ROAD, MADISON, FL 32340	Residential	MADISON
54	538 SE OLD COUNTY CAMP ROAD, MADISON, FL 32340	Residential	MADISON
55	550 SE OLD COUNTY CAMP ROAD, MADISON, FL 32340	Residential	MADISON
56	608 SE OLD COUNTY CAMP ROAD, MADISON, FL 32340	Residential	MADISON
57	724 SE OLD COUNTY CAMP ROAD, MADISON, FL 32340	Residential	MADISON
58	736 SE OLD COUNTY CAMP ROAD, MADISON, FL 32340	Residential	MADISON
59	760 SE OLD COUNTY CAMP ROAD, MADISON, FL 32340	Residential	MADISON
60	1125 SE OLD COUNTY CAMP ROAD, MADISON, FL 32340	Residential	MADISON
61	1199 SE OLD COUNTY CAMP ROAD, MADISON, FL 32340	Residential	MADISON
62	1199 SE OLD COUNTY CAMP ROAD, MADISON, FL 32340	Residential	MADISON
63	1232 SE OLD COUNTY CAMP ROAD, MADISON, FL 32340	Residential	MADISON
64	1218 SE OLD COUNTY CAMP ROAD, MADISON, FL 32340	Residential	MADISON
65	1233 SE OLD COUNTY CAMP ROAD, MADISON, FL 32340	Residential	MADISON
66	1251 SE OLD COUNTY CAMP ROAD, MADISON, FL 32340	Residential	MADISON
67	1252 SE OLD COUNTY CAMP ROAD, MADISON, FL 32340	Residential	MADISON
68	130 NE RUTHERFORD ROAD, LEE, FL 32059	Residential	MADISON
69	351 NE RUTHERFORD ROAD, LEE, FL 32059	Residential	MADISON
70	351 NE RUTHERFORD ROAD, LEE, FL 32059	Residential	MADISON
71	403 NE RUTHERFORD ROAD, LEE, FL 32059	Residential	MADISON
72	457 NE RUTHERFORD ROAD, LEE, FL 32059	Residential	MADISON
73	130 NE RUTHERFORD TRAIL PARKWAY, MADISON, FL 32340	Residential	MADISON
74	415 SW SAMPALA LAKE ROAD, MADISON, FL 32340	Residential	MADISON
75	1938 S STATE ROAD 53, MADISON, FL 32340	Residential	MADISON
76	1952 S STATE ROAD 53, MADISON, FL 32340	Residential	MADISON
77	1954 S STATE ROAD 53, MADISON, FL 32340	Residential	MADISON
78	1956 S STATE ROAD 53, MADISON, FL 32340	Residential	MADISON
79	1968 S STATE ROAD 53, MADISON, FL 32340	Residential	MADISON
80	4061 N STATE ROAD 53, MADISON, FL 32340	Residential	MADISON
81	149 NE VIRGINIA TRAIL, MADISON, FL 32340	Residential	MADISON

82	470 NE YELLOW PINE AVENUE, MADISON, FL 32340	Residential	MADISON
83	490 NE YELLOW PINE AVENUE, MADISON, FL 32340	Residential	MADISON
84	846 NE YELLOW PINE AVENUE, MADISON, FL 32340	Residential	MADISON
85	872 NE YELLOW PINE AVENUE, , MADISON, FL 32340	Residential	MADISON
86	ASHVILLE HWY, MONTICELLO, FL 32344	Residential	JEFFERSON
87	2349 ASHVILLE HWY, MONTICELLO, FL 32344	Commercial	JEFFERSON
88	546 ASHVILLE HWY, MONTICELLO, FL 32344	Residential	JEFFERSON
89	1049 ASHVILLE HWY, MONTICELLO, FL 32344	Residential	JEFFERSON
90	1271 ASHVILLE HWY, MONTICELLO, FL 32344	Residential	JEFFERSON
91	1570 ASHVILLE ROAD, MONTICELLO, FL 32344	Residential	JEFFERSON
92	1769 ASHVILLE HWY, MONTICELLO, FL 32344	Residential	JEFFERSON
93	1799 ASHVILLE HWY, MONTICELLO, FL 32344	Residential	JEFFERSON
94	570 N BARBER HILL ROAD, LAMONT, FL 32336	Residential	JEFFERSON
95	570 N BARBER HILL ROAD, LAMONT, FL 32336	Residential	JEFFERSON
96	570 N BARBER HILL ROAD, LAMONT, FL 32336	Residential	JEFFERSON
97	733 BARNES ROAD, MONTICELLO, FL 32344	Residential	JEFFERSON
98	949 BARNES ROAD, MONTICELLO, FL 32344	Residential	JEFFERSON
99	317 BOLAND CEMETERY ROAD, LAMONT, FL 32336	Residential	JEFFERSON
100	336 BOLAND CEMETERY ROAD, LAMONT, FL 32336	Residential	JEFFERSON
101	336 BOLAND CEMETERY ROAD, LAMONT, FL 32336	Residential	JEFFERSON
102	1315 BOSTON HWY, MONTICELLO, FL 32344	Residential	JEFFERSON
103	1315 BOSTON HWY, MONTICELLO, FL 32344	Residential	JEFFERSON
104	1902 BOSTON HWY, MONTICELLO, FL 32344	Residential	JEFFERSON
105	1902 BOSTON HWY, MONTICELLO, FL 32344	Residential	JEFFERSON
106	2112 BOSTON HWY, MONTICELLO, FL 32344	Residential	JEFFERSON
107	87 BROWN-ALEXANDER ROAD, LAMONT, FL 32336	Commercial	JEFFERSON
108	49 BROWN ROAD, LAMONT, FL 32336	Residential	JEFFERSON
109	125 BROWN ROAD, LAMONT, FL 32336	Residential	JEFFERSON
110	166 BROWN ROAD, LAMONT, FL 32336	Residential	JEFFERSON
111	166 BROWN ROAD, LAMONT, FL 32336	Residential	JEFFERSON
112	5473 E CAPPS HWY, LAMONT, FL 32336	Commercial	JEFFERSON
113	5919 E CAPPS ROAD, LAMONT, FL 32336	Residential	JEFFERSON
114	5987 E CAPPS ROAD, LAMONT, FL 32336	Residential	JEFFERSON
115	5989 E CAPPS HWY, LAMONT, FL 32336	Residential	JEFFERSON
116	962 COOK ROAD, LAMONT, FL 32336	Residential	JEFFERSON
117	1135 COOK ROAD, LAMONT, FL 32336	Residential	JEFFERSON
118	COOKSEY ROAD, MONTICELLO, FL 32344	Residential	JEFFERSON
119	146 DORAS LANE, MONTICELLO, FL 32344	Residential	JEFFERSON
120	146 DORAS LANE, MONTICELLO, FL 32344	Residential	JEFFERSON
121	155 DORAS LANE, MONTICELLO, FL 32344	Residential	JEFFERSON
122	178 DORAS LANE, MONTICELLO, FL 32344	Residential	JEFFERSON
123	192 DORAS LANE, MONTICELLO, FL 32344	Residential	JEFFERSON
124	220 DORAS LANE, MONTICELLO, FL 32344	Residential	JEFFERSON
125	304 DORAS LANE, MONTICELLO, FL 32344	Residential	JEFFERSON
126	399 GRIFFITH ROAD, LAMONT, FL 32336	Commercial	JEFFERSON
127	399 GRIFFITH ROAD, LAMONT, FL 32336	Commercial	JEFFERSON

128	399 GRIFFITH ROAD, LAMONT, FL 32336	Commercial	JEFFERSON
120	399 GRIFFITH ROAD, LAMONT, FL 32336	Commercial	JEFFERSON
129	399 GRIFFITH ROAD, LAMONT, FL 32336	Commercial	JEFFERSON
130	1960 GRIFFITH ROAD, LAMONT, FL 32336	Residential	JEFFERSON
131	1960 GRIFFITH ROAD, LAMONT, FL 32336	Residential	JEFFERSON
132	1800 GRIFFITH ROAD, LAMONT, FL 32336	Residential	JEFFERSON
133	214 HAMRICK ROAD, LAMONT, FL 32336	Residential	JEFFERSON
134	82 HICKS ROAD, LAMONT, FL 32336	Residential	JEFFERSON
135	126 HICKS ROAD, LAMONT, FL 32336	Residential	JEFFERSON
130	166 HICKS ROAD, LAMONT, FL 32336	Residential	JEFFERSON
137	· · ·		
-	81 JUBILEE DRIVE, LAMONT, FL 32336	Residential	JEFFERSON
139	85 JUBILEE DRIVE, LAMONT, FL 32336	Residential	JEFFERSON
140	718 LAKE LANE, MONTICELLO, FL 32344	Residential	JEFFERSON
141	762 LAKE LANE, MONTICELLO, FL 32344	Residential	JEFFERSON
142	1893 LAKE LANE, MONTICELLO, FL 32344	Residential	JEFFERSON
143	WEST LAKE ROAD, MONTICELLO, FL 32344	Residential	JEFFERSON
144	WEST LAKE ROAD, MONTICELLO, FL 32344	Residential	JEFFERSON
145	WEST LAKE ROAD, MONTICELLO, FL 32344	Residential	JEFFERSON
146	1443 WEST LAKE ROAD, MONTICELLO, FL 32344	Residential	JEFFERSON
147	1492 WEST LAKE ROAD, MONTICELLO, FL 32344	Residential	JEFFERSON
148	1289 NASH ROAD, MONTICELLO, FL 32344	Residential	JEFFERSON
149	1289 NASH ROAD, MONTICELLO, FL 32344	Residential	JEFFERSON
150	1289 NASH ROAD, MONTICELLO, FL 32344	Residential	JEFFERSON
151	1135 NASH ROAD, MONTICELLO, FL 32344	Residential	JEFFERSON
152	30 OLIVER LANE, MONTICELLO, FL 32344	Residential	JEFFERSON
153	120 OLIVER LANE, MONTICELLO, FL 32344	Residential	JEFFERSON
154	79 PINHOOK ROAD, WACISSA, FL 32361	Commercial	JEFFERSON
155	136 W PINHOOK ROAD, WACISSA, FL 32361	Residential	JEFFERSON
156	224 W PINHOOK ROAD, WACISSA, FL 32361	Residential	JEFFERSON
157	703 STILL ROAD, MONTICELLO, FL 32344	Residential	JEFFERSON
158	WAUKEENAH HWY & COOKSEY RD, MONTICELLO, FL 32344	Commercial	JEFFERSON
159	3961 WAUKEENAH HWY, MONTICELLO, FL 32344	Residential	JEFFERSON
160	3961 WAUKEENAH HWY, MONTICELLO, FL 32344	Residential	JEFFERSON
161	3961 WAUKEENAH HWY, MONTICELLO, FL 32344	Residential	JEFFERSON
162	6354 WAUKEENAH HWY, MONTICELLO, FL 32344	Residential	JEFFERSON
163	6354 WAUKEENAH HWY, MONTICELLO, FL 32344	Residential	JEFFERSON
164	6492 WAUKEENAH HWY, MONTICELLO, FL 32344	Residential	JEFFERSON
165	6492 WAUKEENAH HWY, MONTICELLO, FL 32344	Residential	JEFFERSON
166	3500 CASH ROAD, PERRY, FL 32347	Residential	TAYLOR
167	3731 CASH ROAD, PERRY, FL 32347	Residential	TAYLOR
168	1830 GOLF COURSE ROAD, PERRY, FL 32347	Residential	TAYLOR
169	1147 HOUCK ROAD, PERRY, FL 32347	Residential	TAYLOR

170	1780 KING ROAD, PERRY, FL 32347	Residential	TAYLOR
171	182 MCNEESE ROAD, PERRY, FL 32347	Residential	TAYLOR
172	4400 RUDOLPH PARKER, PERRY, FL 32347	Residential	TAYLOR
173	4400 RUDOLPH PARKER, PERRY, FL 32347	Residential	TAYLOR
174	4268 SUE PRIDGEON ROAD, PERRY, FL 32347	Residential	TAYLOR
175	WASH DAVIS ROAD, PERRY, FL 32347	Residential	TAYLOR
176	4005 WASH DAVIS ROAD, PERRY, FL 32347	Residential	TAYLOR
177	4008 WASH DAVIS ROAD, PERRY, FL 32347	Residential	TAYLOR
178	4084 WASH DAVIS ROAD, PERRY, FL 32347	Residential	TAYLOR
179	4100 WASH DAVIS ROAD, PERRY, FL 32347	Residential	TAYLOR
180	4286 WASH DAVIS ROAD, PERRY, FL 32347	Residential	TAYLOR
181	4450 WASH DAVIS ROAD, PERRY, FL 32347	Residential	TAYLOR
182	4496 WASH DAVIS ROAD, PERRY, FL 32347	Residential	TAYLOR
183	4531 WASH DAVIS ROAD, PERRY, FL 32347	Residential	TAYLOR
184	4531 WASH DAVIS ROAD, PERRY, FL 32347	Residential	TAYLOR
185	4718 WASH DAVIS ROAD, PERRY, FL 32347	Residential	TAYLOR
186	4720 WASH DAVIS ROAD, PERRY, FL 32347	Residential	TAYLOR
187	4851 WASH DAVIS ROAD, PERRY, FL 32347	Residential	TAYLOR
188	4881 WASH DAVIS ROAD, PERRY, FL 32347	Residential	TAYLOR
189	3345 WOODS ROAD, PERRY, FL 32347	Residential	TAYLOR
190	3399 WOODS ROAD, PERRY, FL 32347	Residential	TAYLOR
191	3407 WOODS ROAD, PERRY, FL 32347	Residential	TAYLOR
192	3465 WOODS ROAD, PERRY, FL 32347	Residential	TAYLOR
193	2216 WOODS CREEK ROAD, PERRY, FL 32347	Residential	TAYLOR

Ехнівіт D

WRITTEN DESCRIPTIONS OF THE TERRITORIAL AREAS SERVED IN JEFFERSON, MADISON AND TAYLOR COUNTIES

Jefferson County – Written Description of the Territorial Boundary Lines*

Map Page	Township/Range	Section(s)	Description/Notes
1	T03N, R04E	16, 17, 18, 19, 20, 21	The entire section is served by TCEC. No areas are served by DEF. This is an irregular section.
1	T03N, R04E	142, 143, 144	The entire section is served by TCEC. No areas are served by DEF. This is an irregular section.
2	T03N, R04E	13	The entire section is served by DEF. No areas are served by TCEC. This is an irregular section.
2	T03N, R04E	14, 15	The entire section is served by TCEC. No areas are served by DEF. This is an irregular section.
2	T03N, R04E	19	The entire section is served by DEF except for two partial parcels that are served by TCEC from section 20. This is an irregular section.
2	T03N, R04E	22, 23	The entire section is served by TCEC. No areas are served by DEF. This is an irregular section.
2	T03N, R04E	24, 25	The entire section is served by DEF. No areas are served by TCEC. This is an irregular section.
2	T03N, R04E	26, 27	The entire section is served by TCEC. No areas are served by DEF. This is an irregular section.
2	T03N, R04E	30	The entire section is served by DEF. No areas are served by TCEC. This is an irregular section.
3	T03N, R05E	148	The entire section is served by DEF. No areas are served by TCEC. This is an irregular section.
3	T03N, R05E	149	DEF serves the one large parcel and one small parcel adjacent to the western section line and North Gilley Road on the east. TCEC serves the remainder of the section.
3	T03N, R05E	150, 151	The entire section is served by TCEC. No areas are served by DEF. This is an irregular section.
3	T03N, R05E	172, 173	The entire section is served by TCEC. No areas are served by DEF. This is an irregular section.
3	T03N, R05E	174	The entire section is served by TCEC except for one parcel adjacent to the western section line that is served by DEF. This is an irregular section.
3	T03N, R05E	175	The entire section is served by DEF. No areas are served by TCEC. This is an irregular section.

T03N, R05E

T03N, R05E

T03N, R05E

T03N, R05E

T03N, R05E

3

3

3

4

4

Written Descriptio	EXHIBIT D	
19	DEF serves the western half of the section as well as the western half of t serves the eastern half of the section except where DEF serves.	he eastern half of the section. TCEC
20, 21, 22, 27, 28, 29	The entire section is served by TCEC. No areas are served by DEF. This is an i	rregular section.
25, 30	The entire section is served by DEF. No areas are served by TCEC. This is an i	rregular section.
22, 23, 24, 25, 26, 27	The entire section is served by TCEC. No areas are served by DEF.	
152, 153, 154, 169, 170, 171	The entire section is served by TCEC. No areas are served by DEF. This is an in	rregular section.
19, 20, 21, 28, 29, 30, 31, 32, 33, 34	The entire section is served by TCEC. No areas are served by DEF.	
22, 23	The entire section is served by TCEC. No areas are served by DEF.	
24	The entire section is served by DEF. No areas are served by TCEC.	

	,	171	
5	T03N, R04E	19, 20, 21, 28, 29, 30, 31, 32, 33, 34	The entire section is served by TCEC. No areas are served by DEF.
6	T03N, R04E	22, 23	The entire section is served by TCEC. No areas are served by DEF.
6	T03N, R04E	24	The entire section is served by DEF. No areas are served by TCEC.
6	T03N, R04E	25	The entire section is served by DEF except for the parcel that is part of the parcel in section 26 which is served by TCEC.
6	T03N, R04E	26,	The entire section is served by TCEC except for the area adjacent to the southeastern section line that is served by DEF.
6	T03N, R04E	27, 34, 35	The entire section is served by TCEC. No areas are served by DEF.
6	T03N, R04E	35	The entire section is served by TCEC except for the area adjacent to the northeastern section line that is served by DEF.
6	T03N, R04E	36	The entire section is served by DEF except for the parcel that is part of the parcel in section 35 which is served by TCEC.
7	T03N, R05E	19	DEF serves the western half of the section as well as the western half of the northwestern quarter of the section. TCEC serves the eastern half of the section except for the western half of the northwestern quarter of the section which is served by DEF.

tion is served by TCEC. No areas are served by DEF. tion is served by DEF. No areas are served by TCEC. tion is served by TCEC. No areas are served by DEF. on on map page 3. tion is served by TCEC. No areas are served by DEF.
ction is served by TCEC. No areas are served by DEF. on on map page 3. ction is served by TCEC. No areas are served by DEF.
on on map page 3. In on map page 3.
tion is served by TCEC. No areas are served by DEF.
tion is served by TCEC. No areas are served by DEF. This is an irregular section.
ction is served by TCEC. No areas are served by DEF. Part of section 2 is in Leon county and is not reement.
Leon county and is not part of this agreement.
Leon county and is not part of this agreement.
tion is served by TCEC. No areas are served by DEF. Part of section 11 and 14 are in Leon county t of this agreement.
tion is served by TCEC. No areas are served by DEF.
tion is served by TCEC. No areas are served by DEF.
e entire section except for the parcels west of Lake Road and adjacent to the southwestern section served by TCEC.

11	T02N, R04E	10, 11	The entire section is served by TCEC. No areas are served by DEF.
11	T02N, R04E	12, 13	The entire section is served by DEF. No areas are served by TCEC.
11	T02N, R04E	14	TCEC serves the western half of the section. DEF serves the eastern half of the section.
11	T02N, R04E	15	The entire section is served by TCEC. No areas are served by DEF.
12	T02N, R05E	4, 5	The entire section is served by TCEC. No areas are served by DEF.
12	T02N, R05E	6	The entire section is served by DEF. No areas are served by TCEC.
12	T02N, R05E	7	The entire section is served by DEF except for one parcel in the northeastern quarter that is served by TCEC.
12	T02N, R05E	8	TCEC serves the northern half of the section, including the parcels west of Boston Highway in the northwestern quarter of the section. TCEC also serves three parcels east of Boston Highway in the southwestern quarter of the section. DEF serves the southern half of the section except for the three parcels served by TCEC in the southwestern quarter of the section.
12	T02N, R05E	9	TCEC serves the entire section except for the three parcels along the southern section line in the southwestern quarter and the two parcels along the southern section line in the southeastern quarter that are served by DEF.
12	T02N, R05E	16, 17, 18	The entire section is served by DEF except for one parcel in the northeastern corner which is served by TCEC in Section 16.
13	T02N, R05E	1, 2, 3	The entire section is served by TCEC. No areas are served by DEF.
13	T02N, R05E	10, 11, 12, 13, 14	The entire section is served by TCEC. No areas are served by DEF.
13	T02N, R05E	15	DEF serves the western half of the section except for the one parcel in the northwestern quarter that is served by TCEC. TCEC serves the eastern half of the section and the one parcel in the northwestern quarter.
14	T02N, R06E	4, 5, 6, 7, 8, 9, 16, 17, 18	The entire section is served by TCEC. No areas are served by DEF.

15	T02N, R03E	22, 23, 24, 25, 26, 27	This area is in Leon county and is not part of this agreement.
15	T02N, R03E	34, 35, 36	DEF serves the entire section that is Part of This Agreement. No areas are served by TCEC.
16	T02N, R04E	20, 21	The entire section is served by TCEC. No areas are served by DEF.
16	T02N, R04E	28, 29, 30, 31, 32, 33	The entire section is served by DEF. No areas are served by TCEC.
17	T02N, R04E	22	The entire section is served by TCEC. No areas are served by DEF.
17	T02N, R04E	23	TCEC serves west of New Monticello Road. DEF serves east of New Monticello Road.
17	T02N, R04E	24, 25, 26, 27	The entire section is served by DEF. No areas are served by TCEC.
17	T02N, R04E	34	DEF serves west of Old Lloyd Road. TCEC serves east of Old Lloyd Road.
16	T02N, R04E	35	TCEC serves the western half of the western half of the section. DEF serves the remainder of the section.
16	T02N, R04E	36	The entire section is served by DEF. No areas are served by TCEC.
18	T02N, R05E	19, 20, 21, 28, 29, 30, 31, 32, 33	The entire section is served by DEF. No areas are served by TCEC.
19	T02N, R05E	22	DEF serves the western half of the section, except for the two parcels on the south side of Bassett Dairy Road which are served by TCEC. TCEC serves the eastern half of the section, including the two parcels on the south side of Bassett Dairy Road.
19	T02N, R05E	23, 24, 25, 26	The entire section is served by TCEC. No areas are served by DEF.
19	T02N, R05E	27	DEF serves the western half of the section. TCEC serves the eastern half of the section.
19	10211, 8056	27	Der serves the western han of the section. The serves the eastern han of the section.

19	T02N, R05E	34	DEF serves the western half of the section. TCEC serves the eastern half of the section.
19	T02N, R05E	35, 36	The entire section is served by TCEC. No areas are served by DEF.
20	T02N, R06E	19, 20, 21, 28, 29, 30, 31, 32, 33	The entire section is served by TCEC. No areas are served by DEF.
21	T01N, R03E	4	DEF serves the entire section that is Part of This Agreement. No areas are served by TCEC.
21	T01N, R03E	5, 6, 7, 8	This area is in Leon county and is Not Part of This Agreement.
21	T01N, R03E	9, 16	The entire section is served by DEF. No areas are served by TCEC.
21	T01N, R03E	17, 18	This area is in Leon county and is Not Part of This Agreement.
22	T01N, R03E	1, 2, 3, 10, 11	The entire section is served by DEF. No areas are served by TCEC.
22	T01N, R03E	12	DEF serves the entire section north of Old Lloyd Road. TCEC serves the entire section south of Old Lloyd Road.
22	T01N, R03E	13	DEF serves the section north of Interstate 10, west of Old Lloyd Road. TCEC serves the entire section south of Interstate 10 and east of Old Lloyd Road.
22	T01N, R03E	14	DEF serves the section north of Interstate 10. TCEC serves the entire section south of Interstate 10.
22	T01N, R03E	15	DEF serves the section north of Interstate 10. DEF also serves the western half of the western half of the section, including the parcels adjacent to Gamble Road. TCEC serves the remainder of the section.
23	T01N, R04E	4, 5	DEF serves the parcels north of Old Lloyd Road. TCEC serves the parcels south of Old Lloyd Road.
23	T01N, R04E	6	The entire section is served by DEF. No areas are served by TCEC.
23	T01N, R04E	7	DEF serves the parcels north of Old Lloyd Road. TCEC serves the parcels south of Old Lloyd Road.

23	T01N, R04E	8, 9	The entire section is served by TCEC. No areas are served by DEF.
23	T01N, R04E	16, 17, 18	The entire section is served by TCEC. No areas are served by DEF.
24	T01N, R04E	1	The entire section is served by DEF. No areas are served by TCEC.
24	T01N, R04E	2	TCEC serves all parcels in the section west of the railroad. TCEC also serves the parcels that are east of the railroad, north of Waukeenah Highway, west of Ridge Road, and south of the parcels in the northern half of the northern half of the section that are served by DEF. DEF serves the parcels in the northern half of the northern half of the section, as well as the parcels east of Ridge Road, and the parcels south of the railroad line. DEF also serves the parcels west of the railroad line and east of Waukeenah Highway along the southern section line.
24	T01N, R04E	3	The entire section is served by TCEC except for two parcels in the northwest corner, west of Old Lloyd Road that are served by DEF.
24	T01N, R04E	10	TCEC serves the entire section north and south of Rabon Road, except for the part of the section in the southeastern quarter, south of Waukeenah Highway that is served by DEF.
24	T01N, R04E	11, 12, 13, 14	The entire section is served by DEF. No areas are served by TCEC.
24	T01N, R04E	15	TCEC serves the section west of Waukeenah Highway. DEF serves the section east of Waukeenah Highway.
25	T01N, R05E	4, 5, 6, 7, 8	The entire section is served by DEF. No areas are served by TCEC.
25	T01N, R05E	9	The entire section is served by TCEC except for the partial parcel from section 8 that is served by DEF.
25	T01N, R05E	16	The entire section is served by TCEC. No areas are served by DEF.
25	T01N, R05E	17	TCEC serves the entire section south of Aucilla Highway. DEF serves the parcels north of Aucilla Highway.
25	T01N, R05E	18	DEF serves the five parcels adjacent to the western section line and one additional parcel adjacent to the south side of the railroad in the western half of the section. DEF also serves the parcels adjacent to Aucilla Highway in the northeastern corner of the section. TCEC serves three parcels adjacent to the southern section line in the eastern half of the section and the eastern half of the section. TCEC also serves the parcels in between the railroad line that dissects the section and the railroad line that dissects the section and the railroad line that section.

26	T01N, R05E	1, 2, 3, 10, 11, 12, 13, 14, 15	The entire section is served by TCEC. No areas are served by DEF.
27	T01N, R05E	4, 5, 6, 7, 8, 9, 16, 17, 18	The entire section is served by TCEC. No areas are served by DEF.
28	T01N, R03E	19, 20	DEF serves the entire section that is Part of This Agreement. No areas are served by TCEC.
28	T01N, R03E	21	DEF serves the parcels north of the railroad tracks. TCEC serves the entire section south of the railroad track.
28	T01N, R03E	28	The entire section is served by TCEC. No areas are served by DEF.
28	T01N, R03E	29	TCEC serves the entire section that is Part of This Agreement. No areas are served by DEF.
28	T01N, R03E	30	This area is in Leon county and is Not Part of This Agreement.
28	T01N, R03E	31	TCEC serves the entire section that is Part of This Agreement. No areas are served by DEF.
28	T01N, R03E	32, 33	The entire section is served by TCEC. No areas are served by DEF.
29	T01N, R03E	22, 23, 24, 25, 26, 27, 34, 35, 36	The entire section is served by TCEC. No areas are served by DEF.
30	T01N, R04E	19, 20	The entire section is served by TCEC. No areas are served by DEF.
30	T01N, R04E	21	The entire section is served by DEF except for the two parcels the northeastern quarter of the section that are served by TCEC.
30	T01N, R04E	28	DEF serves the northern half of the section, as well as all parcels west of Waukeenah Highway. DEF also serves the parcels adjacent to the eastern side of Waukeenah Highway except for the parcels along the southern and eastern section line that are served by TCEC. TCEC serves twelve parcels adjacent to Freeman Road/southern section line. TCEC also serves eight parcels in the eastern half of the eastern half of the section.

32	T01N, R05E	20, 21, 28 29, 30, 31, 32, 33 22, 23, 24, 25, 26, 27,	The entire section is served by TCEC. No areas are served by TCEC. The entire section is served by TCEC. No areas are served by TCEC.
32	T01N, R05E	19 20, 21, 28	TCEC serves the parcels north of Interstate 10 except for the partial parcel that is part of S24, T1N, R4E that is served by DEF. DEF serves the remainder of the section south of Interstate 10. The entire section is served by TCEC. No areas are served by DEF.
31	T01N, R04E	27 34, 35, 36	The entire section is served by DEF except for the eight parcels in the southwestern half of the section, which includes two parcels in the western half of the southeastern half of the section that are served by TCEC. The entire section is served by DEF. No areas are served by TCEC.
31	T01N, R04E	22, 23, 24, 25, 26	The entire section is served by DEF except in section 22 where TCEC serves one large parcel in the northwestern corner, west of Waukeenah Highway.
30	T01N, R04E	33	TCEC serves the parcels in the northwestern quarter of the section. TCEC also serves eleven parcels in the western quarter of the northeastern half of the section, including Grands Lane and Serenity Lane. DEF serves the remainder of the section, including the parcels adjacent to Tyson Road.
30	T01N, R04E	32	The entire section is served by DEF except for the eight parcels north of and adjacent to Watermill Road that are served by TCEC. TCEC serves the eight parcels north of and adjacent to Watermill Road.
30	T01N, R04E	30, 31	The entire section is served by TCEC. No areas are served by DEF.
30	T01N, R04E	29	TCEC serves the northern half of the section except for one parcel adjacent to the eastern section line that is served by DEF. DEF serves the southern half of the section. DEF also serves one parcel adjacent to the eastern section line in the northeastern quarter of the section.

37	T01S, R04E	4, 5	The entire section is served by DEF. No areas are served by TCEC.
37	T01S, R04E	6	TCEC serves the western half of the section. TCEC also serves the two parcels adjacent to the northern section line in the northeastern quarter. DEF serves the eastern half of the section except for the two parcels in the northern half of the northern half that are served by TCEC.
37	T01S, R04E	7	TCEC serves one parcel on the north side of US 27/Capps Highway, as well as two parcels adjacent to the northern section line in the northwestern quarter of the section. DEF serves the remainder of the section, both north and south of US 27/Capps Highway.
37	T01S, R04E	8, 9, 16, 17	The entire section is served by DEF. No areas are served by TCEC.
37	T01S, R04E	18	DEF serves the entire section except for the two parcels west of Lake Catherine and adjacent to the western section line that are served by TCEC.
38	T01S, R04E	1, 2, 3, 10, 11, 12, 13, 14, 15	The entire section is served by DEF. No areas are served by TCEC.
39	T01S, R05E	4, 5, 6, 7, 8, 9, 16, 17, 18	The entire section is served by DEF. No areas are served by TCEC.
40	T01S, R05E	1, 2, 3, 10, 11, 12, 13, 14	The entire section is served by TCEC. No areas are served by DEF.
40	T01S, R05E	15	DEF serves the section west of South Salt Road except for two parcels in the northeastern quarter that are served by TCEC. DEF also serves one parcel adjacent to the southern section line and adjacent to the east side of South Salt Road. TCEC serves the section east of South Salt Road except for the one parcel on the southern section line and adjacent to the east side of South Salt Road that is served by DEF. TCEC also serves two parcels adjacent to and west of South Salt Road in the northeastern quarter of the section.
41	T01S, R06E	4, 5, 6, 7, 8, 9, 16, 17, 18	The entire section is served by TCEC. No areas are served by DEF.
42	T01S, R03E	19, 20, 21, 28, 29, 30, 31, 32, 33	The entire section is served by TCEC. No areas are served by DEF.
43	T01S, R03E	22, 23, 24	The entire section is served by TCEC. No areas are served by DEF.

43	T01S, R03E	25	TCEC serves the entire section except for three parcels in the southeastern corner that are served by DEF.
43	T01S, R03E	26	TCEC serves the entire section except for five parcels in the southwest quarter that are served by DEF.
43	T01S, R03E	27, 34	The entire section is served by TCEC. No areas are served by DEF.
43	T01S, R03E	35, 36	The entire section is served by DEF. No areas are served by TCEC.
44	T01S, R04E	19, 20	The entire section is served by DEF. No areas are served by TCEC.
44	T01S, R04E	21	The entire section is served by TCEC. No areas are served by DEF.
44	T01S, R04E	28	DEF serves the parcels west of Peter Brown Lane. TCEC serves the entire section east of Peter Brown Lane.
44	T01S, R04E	29, 30	The entire section is served by DEF. No areas are served by TCEC.
44	T01S, R04E	31	DEF serves the parcels in the northwest quarter, west of Waukeenah Highway. DEF also serves the four parcels between Thomas City Walker Springs Road and Chancy Road. DEF also serves the parcels in the western quarter of the southwestern half of the section including the parcels adjacent to Tin Top Road and Manning Road. DEF also serves the four parcels adjacent to Abbies Road. TCEC serves all parcels east of Tin Top Road, east of Abbie Road, and south of Chancy Road except for the parcels that are served by DEF. TCEC serves all parcels north of Thomas City Walker Springs Road. TCEC also serves the parcels north of Chancy Road except for the served by DEF.
44	T01S, R04E	32, 33	The entire section is served by TCEC. No areas are served by DEF.
45	T01S, R04E	22, 23, 24, 25, 26, 27, 34, 35, 36	The entire section is served by TCEC. No areas are served by DEF.
46	T01S, R05E	19, 20, 21, 28, 29	The entire section is served by DEF. No areas are served by TCEC.
46	T01S, R05E	30	This is an irregular section. The northwest quarter is served by TCEC and the southeast quarter is served by DEF.

46	T01S, R05E	31	The entire section is served by TCEC. No areas are served by DEF. This is an irregular section.
46	T01S, R05E	32, 33, 38	The entire section is served by TCEC. No areas are served by DEF.
47	T01S, R05E	22	The entire section is served by DEF except for the three parcels in the northeast quarter of the section that are served by TCEC. TCEC serves three parcels in the northeast quarter of the section, including Dixson Road.
47	T01S, R05E	23, 24, 25	The entire section is served by TCEC. No areas are served by DEF. Parts of these sections are in Madison county.
47	T01S, R05E	26, 27	DEF serves the parcel that is within Jefferson county. TCEC serves the part of this section that is in Madison county.
47	T01S, R05E	34	The entire section is served by TCEC. No areas are served by DEF.
47	T01S, R05E	35, 36	The entire section is served by TCEC. No areas are served by DEF. This is Madison county.
48	T02S, R03E	4, 5, 6, 7, 8, 9, 16, 17, 18	The entire section is served by TCEC. No areas are served by DEF.
49	T02S, R03E	1	The entire section is served by DEF. No areas are served by TCEC.
49	T02S, R03E	2	TCEC serves two parcels in the northwest corner of the section, north of Gamble Road. DEF serves the remainder of the section south of Gamble Road.
49	T02S, R03E	3, 10, 11, 12, 13, 14, 15	The entire section is served by TCEC. No areas are served by DEF.
50	T02S, R04E	4, 5, 6, 7, 8, 9, 16, 17, 18	The entire section is served by TCEC. No areas are served by DEF.
51	T02S, R03E	19, 20, 21, 28, 29, 30, 31, 32, 33	The entire section is served by TCEC. No areas are served by DEF.
52	T03S, R03E	4, 5, 6, 7, 8, 9, 16, 17, 18	The entire section is served by TCEC. No areas are served by DEF.
53	T03S, R03E	19, 20, 21, 28, 29, 30, 31, 32, 33	The entire section is served by TCEC. No areas are served by DEF.

Map Page	Township/Range	Section(s)	Description/Notes
1	T03N, R09E	4, 5, 6, 28, 29, 30, 31, 32, 33	The entire section is served by TCEC. No areas are served by DEF.
2	T03N, R09E	1, 2, 3, 27, 34, 35, 36	The entire section is served by TCEC. No areas are served by DEF.
3	T02N, R010E	4, 5, 6	See descriptions on map page 7.
3	T03N, R010E	31	TCEC serves the northern half of the section. DEF serves the southern half of the section.
3	T03N, R010E	32, 33	The entire section is served by TCEC. No areas are served by DEF.
4	T03N, R010E	34, 35, 36	The entire section is served by TCEC. No areas are served by DEF.
4	T02N, R010E	1, 2, 3, 10, 11, 12	The entire section is served by TCEC. No areas are served by DEF.
5	T02N, R09E	4, 5, 6, 7, 8, 9, 16, 17, 18	The entire section is served by TCEC. No areas are served by DEF.
6	T02N, R09E	1, 2, 3, 10, 11, 12, 13, 14, 15	The entire section is served by TCEC. No areas are served by DEF.
7	T02N, R10E	4	TCEC serves the entire section except for the two parcels in the southwestern quarter adjacent to the southern section line/NE Rudebeckia Street that are served by DEF.
7	T02N, R10E	5	TCEC serves the northeastern quarter of the section. TCEC also serves three parcels north of NE Colin Kelly Highway, adjacent to the northern section line. DEF serves the remainder of the section except for the northeastern quarter of the section and the three parcels north of NE Colin Kelly Highway, adjacent to the northern section line that are served by TCEC.
7	T02N, R10E	6	DEF serves the entire section except for the one parcel adjacent to the western section line that is served by TCEC.
7	T02N, R10E	7	DEF serves the entire section except for the one parcel north of NE Captain Buie Road and adjacent to the western section line that is served by TCEC.
7	T02N, R10E	8	The entire section is served by DEF. No areas are served by TCEC.

7	T02N, R10E	9	DEF serves the western half of the western half of the section. DEF also serves the southern half of the southern half of the section except for the two parcels adjacent to the southeastern section line that are served by TCEC. TCEC serves the eastern half of the western half of the section, as well as the eastern half of the section. TCEC also serves the two parcels adjacent to the southeastern section line.
7	T02N, R10E	16	The entire section is served by TCEC. No areas are served by DEF.
7	T02N, R10E	17	DEF serves the northern half of the section except for the one parcel in the northeastern corner of the northeastern quarter of the section that is served by TCEC. TCEC serves one parcel in the northeastern corner of the northeastern quarter of the section. TCEC also serves the southern half of the section.
7	T02N, R10E	18	The entire section is served by DEF. No areas are served by TCEC.
8	T02N, R10E	1, 2, 3, 10, 11, 12, 13, 14, 15	The entire section is served by TCEC. No areas are served by DEF.
9	T02N, R09E	19, 20, 21, 28, 29, 30, 31, 32	The entire section is served by TCEC. No areas are served by DEF.
9	T02N, R09E	33	TCEC serves the northern half of the section. TCEC also serves four large parcels in the southern half of the section. TCEC also serves the parcels adjacent to the south side of NE Rocky Spring Church Road and north of NE Begonia Trail. DEF serves five parcels adjacent to the southern section line, west of SR 53. DEF also serves the two parcels adjacent to the southern and eastern section lines in the southern half of the section, east of SR 53.
10	T02N, R09E	22, 23	The entire section is served by TCEC. No areas are served by DEF.
10	T02N, R09E	24	The entire section is served by TCEC except for the six parcels adjacent to the eastern section line that are served by DEF. DEF serves six parcels adjacent to the eastern section line, west of NE Colin Kelly Highway.
10	T02N, R09E	25	TCEC serves the western half of the section, including one large parcel that is part of the eastern half of the section. DEF serves the eastern half of the section, except for the one large parcel that is part of the eastern half that is served by TCEC.
10	T02N, R09E	26, 27, 34, 35	The entire section is served by TCEC. No areas are served by DEF.

10	T02N, R09E	36	TCEC serves the western half of the section, including two large parcels that are part of the eastern half of the section. DEF serves the eastern half of the section, west of Colin Kelly Highway.
11	T02N, R10E	19	DEF serves the western half of the section. TCEC serves the eastern half of the section.
11	T02N, R10E	20, 21, 28, 29	The entire section is served by TCEC. No areas are served by DEF.
11	T02N, R10E	30	DEF serves the western half of the section, except for the four parcels in the eastern half of the western half of the section that are served by TCEC. This section is intersected by NE Delphinium Drive. TCEC serves the eastern half of the section.
11	T02N, R10E	31	DEF serves the parcels west and east of NE Delphinium Drive. DEF also serves the parcels on the western section line east of NE Colin Kelly Highway. DEF also serves one large parcel adjacent to the southern section line in the southern half of the section. TCEC serves the parcels adjacent to the east side of NE Date Palm Way. TCEC also serves the parcels adjacent to the south side of NE Dill Street along the northern section line. TCEC also serves all the parcels in the eastern half of the eastern half of the section.
11	T02N, R10E	32, 33	The entire section is served by TCEC. No areas are served by DEF.
12	T02N, R10E	22, 23, 24, 25, 26, 27, 34, 35, 36	The entire section is served by TCEC. No areas are served by DEF.
13	T01N, R08E	1, 2, 3, 10, 11, 12, 13, 14, 15	The entire section is served by TCEC. No areas are served by DEF.
14	T01N, R09E	4	TCEC serves all of the parcels adjacent to the western section line. TCEC also serves the parcels on the northwest and west side of Cobb Pond in the northwest quarter of the section. TCEC also serves two east to west parcels in the southwestern corner of the section, southwest of Cobb Pond. DEF serves the remainder of the section, including the parcels on the northeast and east side of Cobb Pond, as well as the parcels west and east of SR 53.
14	T01N, R09E	5, 6, 7, 8	The entire section is served by TCEC. No areas are served by DEF.
14	T01N, R09E	9	The entire section is served by DEF except for one parcel in the southwest corner, south of Little Cat Road, that is served by TCEC.

14	T01N, R09E	16	TCEC serves four parcels adjacent to the northern section line in the western half of the section. TCEC also serves the parcels adjacent to NW Angelfish Trail, NW Pickle Lane, NW Anaconda Trail, and NW Abalone Trail. DEF serves the remainder of the section, including two parcels adjacent to NW Pickle Lane in the southwestern corner of the southern section, as well as the parcels west and east of SR 53.
14	T01N, R09E	17, 18	The entire section is served by TCEC. No areas are served by DEF.
15	T01N, R09E	1	TCEC serves all parcels adjacent to the west and east side of NE Almond Avenue. DEF serves the parcels adjacent to the west and east side of NE Colin Kelley Highway.
15	T01N, R09E	2	The entire section is served by TCEC. No areas are served by DEF.
15	T01N, R09E	3	DEF serves the large parcel adjacent to the western section line. DEF also serves two parcels adjacent to the northern section line in the northwestern half of the section. TCEC serves the two parcels adjacent to the eastern section line in the northeastern half of the section. TCEC also serves two parcels adjacent to the western section line.
15	T01N, R09E	10	TCEC serves the entire section except for the two parcels adjacent to the northwestern section line that is served by DEF.
15	T01N, R09E	11	TCEC serves seven parcels west of CR 591/NE Rocky Ford Road in the northwestern quarter of the section. TCEC also serves the parcels adjacent to the east side of CR 591/NE Rocky Ford Road. DEF serves the parcels adjacent to the eastern section line as well as two parcels adjacent to the southern section line in the eastern half of the section.
15	T01N, R09E	12	DEF serves the western half of the section. DEF also serves parcels on the north side of NE Nixon Loop as well as the parcels north of NE Cane Trail. TCEC serves the parcels south of NE Cane Trail. TCEC also serves the parcels south of NE Nixon Loop, as well as the parcels adjacent to NE Nixon Way. TCEC also serves three parcels on the north side of NE Nixon Loop.
15	T01N, R09E	13	DEF serves west of NE Country Kitchen Road except for the parcels served by TCEC adjacent to and west of NE Coffee Way and NE Celosia Drive. DEF also serves one parcel adjacent to the southwestern side of NE Country Kitchen Road along the southern section line. TCEC serves east of NE Country Kitchen Road except for the one parcel adjacent to the southwestern side of NE Country Kitchen Road along the southers section line that is served by DEF. TCEC also serves the parcels in the northwestern half of the western half of the section, adjacent to NE Coffee Way and NE Celosia Drive.

15	T01N, R09E	14, 15	The entire section is served by DEF. No areas are served by TCEC.
16	T01N, R10E	4, 5	The entire section is served by TCEC. No areas are served by DEF.
16	T01N, R10E	6	TCEC serves the entire section except for the parcels in the northwestern quarter of the section that are served by DEF.
16	T01N, R10E	7, 8, 9, 16, 17, 18	The entire section is served by TCEC. No areas are served by DEF.
17	T01N, R10E	1, 2, 3, 10, 11, 12, 13, 14, 15	The entire section is served by TCEC. No areas are served by DEF.
18	T01N, R08E	22, 23, 24, 25, 26, 27, 34, 35, 36	The entire section is served by TCEC. No areas are served by DEF.
19	T01N, R09E	19, 20	The entire section is served by TCEC. No areas are served by DEF.
19	T01N, R09E	21	TCEC serves the parcels south of W US 90/West Base Street and north of SW Captain Brown Road. TCEC also serves one large parcel adjacent to the western section line, south of SW Captain Brown Road. TCEC also serves the parcels adjacent to SW Arbour Circle, as well as two parcels east of SW Arbour Circle. DEF serves the remainder of the section.
19	T01N, R09E	28	DEF serves the entire section except for the two parcels in the northwestern corner of the section that are served by TCEC.
19	T01N, R09E	29	TCEC serves the northern half of the section except for one parcel north of SW Lake Rachel Road and 360A that is served by DEF. DEF serves one parcel north of SW Lake Rachel Road and 360A, as well as the southern half of the section.
19	T01N, R09E	30	The entire section is served by TCEC. No areas are served by DEF.
19	T01N, R09E	31	TCEC serves one large parcel that is adjacent to the northern and western section lines, as well as two parcels in the western half of the southern half of the southern half of the section. DEF serves the parcels adjacent to the eastern section line as well as the parcels adjacent to SW Hutto Pond Trail.
19	T01N, R09E	32, 33	The entire section is served by DEF. No areas are served by TCEC.

20

20

20

20

20

T01N, R09E

T01N, R09E

T01N, R09E

T01N, R09E

T01N, R09E

22

23

24

25

26

ſ	
	The entire section is served by DEF. No areas are served by TCEC.
	The entire section is served by DEF except for the five parcels east of NE Colin Kelley Highway that are served by TCEC.
	TCEC serves the parcels adjacent to NE Caraway Loop and NE Pineridge Ranch Road in the northeastern corner of the section, as well as one parcel south of NE Pineridge Ranch Road. DEF serves the remainder of the section, including the parcels north and south of US 90 East and NE SR 6.
	DEF serves the parcels adjacent to SE Luther Drive and SE Robinwood Drive along the western section line. TCEC serves the remainder of the section.
	TCEC serves the parcels adjacent to the eastern section line. DEF serves the remainder of the section.

20	T01N, R09E	27	The entire section is served by DEF. No areas are served by TCEC.
20	T01N, R09E	34	DEF serves the western half of the section. DEF also serves the parcels adjacent to the northern section line. DEF also serves the parcels north of SR 53. TCEC serves the eastern half of the section except for the parcels adjacent to the northern section line and the parcels north of SR 53 that are served by DEF.
20	T01N, R09E	35	DEF serves the parcels adjacent to the eastern side of SR 53 in the northwestern section. DEF also serves the parcels adjacent to the northern section line except for the parcel adjacent to the northeastern quarter of the section which is served by TCEC. TCEC serves the remainder of the section including the parcels adjacent to Harvey Greene Road and SE Battle Drive.
20	T01N, R09E	36	The entire section is served by TCEC. No areas are served by DEF.
21	T01N, R10E	19	TCEC serves the entire section except for one parcel adjacent to the south side of NE SR 6 and five parcels adjacent to the north side of NE SR 6 which are served by DEF.
21	T01N, R10E	20, 21, 28	The entire section is served by TCEC. No areas are served by DEF.
21	T01N, R10E	29	TCEC serves the entire section except for the parcels adjacent to the western and southern section lines that are served by DEF.
21	T01N, R10E	30	DEF serves the entire section except for the parcel along the southwestern section line that is served by TCEC.

21	T01N, R10E	31	TCEC serves the entire section except for the two parcels in the northeastern quarter of the section that are served by DEF.
21	T01N, R10E	32	TCEC serves three parcels along the western section line. TCEC also serves four parcels adjacent to SE Arrowhead Drive. DEF serves the remainder of the section, including the parcels both north and south of US 90 East.
21	T01N, R10E	33	TCEC serves the northern half of the section. DEF serves the southern half of the section.
22	T01N, R10E	22, 23, 24, 25, 26, 27	The entire section is served by TCEC. No areas are served by DEF.
22	T01N, R10E	34	TCEC serves the northern half of the section. DEF serves the southern half of the section.
22	T01N, R10E	35, 36	The entire section is served by TCEC. No areas are served by DEF.
23	T01N, R11E	19	The entire section is served by TCEC. No areas are served by DEF.
23	T01N, R11E	20, 21, 28	TCEC serves the entire section this is Part of This Agreement. No areas are served by DEF.
23	T01N, R11E	29, 30, 31, 32	The entire section is served by TCEC. No areas are served by DEF.
23	T01N, R11E	33	TCEC serves the entire section this is Part of This Agreement. No areas are served by DEF.
24	T01S, R08E	4, 5, 6, 7, 8, 9, 16, 17, 18	The entire section is served by TCEC. No areas are served by DEF.
25	T01S, R08E	1, 2, 3, 10, 11	The entire section is served by TCEC. No areas are served by DEF.
25	T01S, R08E	12	TCEC serves the western half of the section. DEF serves the eastern half of the section except for part of a parcel that extends from the western half of the section that is served by TCEC.
25	T01S, R08E	13	The entire section is served by DEF. No areas are served by TCEC.

25	T01S, R08E	14, 15	TCEC serves the northern half of the section, as well as the northern half of the southern half of the section. TCEC also serves one parcel south of SW Sundown Creek Road in the southern half of the section. DEF serves the southern half of the southern half of the section.
26	T01S, R09E	4, 5	The entire section is served by DEF. No areas are served by TCEC.
26	T01S, R09E	6	TCEC serves three parcels north of and one parcel south of SW Sampala Lake Road/307 and south of Interstate 10 in the northwest quarter of the section. TCEC also serves one parcel in the northwestern corner along the western and northern section lines. DEF serves the remainder of the section.
26	T01S, R09E	7, 8	The entire section is served by DEF. No areas are served by TCEC.
26	T01S, R09E	9	DEF serves the western half of the western half of the section, including the parcels adjacent to SW Gall Street. TCEC serves the eastern half of the western half of the section, as well as the eastern half of the section.
26	T01S, R9E	16	TCEC serves the entire section except for one parcel in the northwestern quarter of the section that is served by DEF.
26	T01S, R09E	17	DEF serves the entire section except for five parcels in the southeastern quarter of the section that are served by TCEC.
26	T01S, R09E	18	The entire section is served by DEF. No areas are served by TCEC.
27	T01S, R09E	1, 2	The entire section is served by TCEC. No areas are served by DEF.
27	T01S, R09E	3	DEF serves the parcels adjacent to the western section line. TCEC serves the remainder of the section.
27	T01S, R09E	10, 11, 12, 13, 14, 15	The entire section is served by TCEC. No areas are served by DEF.
28	T01S, R10E	4	DEF serves the parcels north of SE Alamo Lane. DEF also serves one parcel adjacent to SE Alamo Lane and SE Marshall Way. DEF also serves the parcels adjacent to SE Remington Drive. DEF also serves the parcels adjacent to the northern and eastern section lines, except for one parcel in the southeastern quarter, north of SE Farms Road, that is served by TCEC. DEF also serves one in the southeastern quarter of the section, south of SE Farms Road. TCEC serves the parcels adjacent to SE Shalimar Trail, SE Mandarin Way, SE Reading Way and SE Scarsdale Way. TCEC also serves the parcels adjacent to SE Baldwin Drive and the parcels

			adjacent to the western section line. TCEC serves al parcels south of SE Alamo Lane and west of Teford Way in the northwest section.
28	T01S, R10E	5, 6, 7, 8	The entire section is served by TCEC. No areas are served by DEF.
28	T01S, R10E	9	TCEC serves the western half of the section. TCEC also serves one large parcel adjacent to the eastern section line. DEF serves the eastern half of the section, except where TCEC serves. DEF also serves seven parcels in the eastern half of the western half of the section.
28	T01S, R10E	16	TCEC serves the entire section except for one parcel in the northeastern quarter of the section adjacent to the northern section line that is served by DEF.
28	T01S, R10E	17, 18	The entire section is served by TCEC. No areas are served by DEF.
29	T01S, R10E	1	The entire section is served by TCEC. No areas are served by DEF.
29	T01S, R10E	2, 3, 10	The entire section is served by DEF. No areas are served by TCEC.
29	T01S, R10E	11	The entire section is served by DEF except for one parcel south of Hwy 90 and adjacent to the eastern section line that is served by TCEC.
29	T01S, R10E	12	TCEC serves north of US 90. DEF serves south of US 90.
29	T01S, R10E	13	TCEC serves the entire section except for three parcels in the northwestern quarter of the section that are served by DEF.
29	T01S, R10E	14	TCEC serves the entire section except for three parcels in the northeastern quarter of the section that are served by DEF.
29	T01S, R10E	15	DEF serves the northern half of the northern half of the section. TCEC serves the southern half of the northern half of the section, as well as the southern half of the section.
30	T01S, R11E	4	TCEC serves the entire section this is Part of This Agreement. No areas are served by DEF.
30	T01S, R11E	5, 6	The entire section is served by TCEC. No areas are served by DEF.

30	T01S, R11E	7, 8	TCEC serves north of US 90. DEF serves south of US 90.
30	T01S, R11E	9	The entire section is served by TCEC. No areas are served by DEF.
30	T01S, R11E	16	TCEC serves north of the US 90. DEF serves south of US 90.
30	T01S, R11E	17	TCEC serves the entire section except for eight parcels adjacent to the northern section line that are served by DEF.
30	T01S, R11E	18	TCEC serves the entire section except for two parcels adjacent to the northern section line that are served by DEF.
31	T01S, R11E	1, 2, 3	These sections are Not Part of This Agreement.
31	T01S, R11E	10, 11	TCEC serves the entire section this is Part of This Agreement. No areas are served by DEF.
31	T01S, R11E	12	TCEC serves north of NE Myrrh Street. DEF serves south of NE Myrrh Street. Part of this section is in Hamilton County and is Not Part of This Agreement.
31	T01S, R11E	13	DEF serves the entire section this is Part of This Agreement. No areas are served by TCEC.
31	T01S, R11E	14, 15	TCEC serves north of NE Myrrh Street. DEF serves south of NE Myrrh Street.
32	T01S, R08E	19, 20, 21, 28, 29, 30, 31, 32, 33	The entire section is served by TCEC. No areas are served by DEF.
33	T01S, R08E	22, 23, 24	The entire section is served by DEF. No areas are served by TCEC.
33	T01S, R08E	25, 26, 27, 34, 35, 36	The entire section is served by TCEC. No areas are served by DEF.
34	T01S, R09E	19, 20	The entire section is served by DEF. No areas are served by TCEC.
34	T01S, R09E	21, 28	The entire section is served by TCEC. No areas are served by DEF.

34	T01S, R09E	29, 30	TCEC serves the entire section except for one parcel adjacent to the northern section line that is served by DEF.
34	T01S, R09E	31, 32, 33	The entire section is served by TCEC. No areas are served by DEF.
35	T01S, R09E	22, 23, 24, 25, 26, 27, 34, 35, 36	The entire section is served by TCEC. No areas are served by DEF.
36	T01S, R10E	19, 20, 21, 28, 29, 30, 31, 32, 33	The entire section is served by TCEC. No areas are served by DEF.
37	T01S, R10E	22, 23, 24,25, 26, 27, 34, 35, 36	The entire section is served by TCEC. No areas are served by DEF.
38	T01S, R11E	19, 20, 21, 28, 29, 30, 31, 32, 33	The entire section is served by TCEC. No areas are served by DEF.
39	T01S, R11E	22	The entire section is served by TCEC. No areas are served by DEF.
39	T01S, R11E	23,	The entire section is served by DEF. No areas are served by TCEC.
39	T01S, R11E	24	DEF serves the entire section that is Part of This Agreement. No areas are served by TCEC.
39	T01S, R11E	25	The entire section is served by DEF. No areas are served by TCEC.
39	T01S, R11E	26	TCEC serves the part of the section that is in Madison County. DEF serves the part of the section in Suwannee County that is Not Part of This Agreement.
39	T01S, R11E	27	The entire section is served by TCEC. No areas are served by DEF.
39	T01S, R11E	34	TCEC serves the entire section that is Part of This Agreement. No areas are served by DEF.
39	T01S, R11E	35	TCEC serves the part of the section that is in Madison County. DEF serves the part of the section that is in Suwannee County Part of this section is Not Part of This Agreement.
39	T01S, R11E	36	DEF serves the part of the section that is in Suwannee County Part of this section is Not Part of This Agreement. No areas are served by TCEC.

Taylor County – Written Description of the Territorial Boundary Lines*

EXHIBIT D	
-----------	--

Map Page	Township/Range	Section(s)	Description/Notes
1	T03S, R07E	19, 20, 21	The entire section is served by TCEC. No areas are served by DEF.
1	T03S, R07E	28	DEF serves the parcels south of Boyd Road. TCEC serves the remainder of the section.
1	T03S, R07E	29, 30, 31, 32	The entire section is served by TCEC. No areas are served by DEF.
1	T03S, R07E	33	TCEC serves the parcel north of Boyd Road. TCEC also serves the parcels south of Highway 19 North. DEF serves the remainder of the section.
2	T03S, R07E	22, 23, 24	The entire section is served by TCEC. No areas are served by DEF.
2	T03S, R07E	25, 26, 27	TCEC serves the northern half of the section. DEF serves the southern half of the section.
2	T03S, R07E	34, 35, 36	The entire section is served by DEF. No areas are served by TCEC.
3	T03S, R08E	19	The entire section is served by TCEC. No areas are served by DEF.
3	T03S, R08E	20	TCEC serves the entire section except for one partial parcel that extends from section 29 that is served by DEF.
3	T03S, R08E	21	The entire section is served by TCEC. No areas are served by DEF.
3	T03S, R08E	28	TCEC serves the entire section except for one partial parcel that extends from section 33 that are served by DEF.
3	T03S, R08E	29	DEF serves the entire section except for two partial parcels that extend from section 20 that are served by TCEC.
3	T03S, R08E	30	TCEC serves the northern half of the section. DEF serves the southern half of the section.
3	T03S, R08E	31, 32	The entire section is served by DEF. No areas are served by TCEC.
3	T03S, R08E	33	DEF serves the parcels in the western half of the western half of the section. TCEC serves the eastern half of the western half of the section. TCEC also serves the eastern half of the section.

T03S, R08E	22, 23, 24, 25, 26, 27, 34, 35, 36	The entire section is served by TCEC. No areas are served by DEF.
T04S, R07E	4	TCEC serves the entire section west of US 19/27. DEF serves east of US 19/27.
T04S, R07E	5, 6, 7, 8, 9, 16, 17, 18	The entire section is served by TCEC. No areas are served by DEF.
T04S, R07E	1, 2	The entire section is served by DEF. No areas are served by TCEC.
T04S, R07E	3	DEF serves the entire section except for the parcel south of US 19/27 that is served by TCEC.
T04S, R07E	10	TCEC serves the entire section west of US 19/27. DEF serves east of US 19/27.
T04S, R07E	11, 12, 13, 14	The entire section is served by DEF. No areas are served by TCEC.
TO4S, RO7E	15	TCEC serves the parcels in the western half of the western half of the section. DEF serves the parcels in the eastern half of the western half of the section, as well as the eastern half of the section.
T04S, R08E	4	DEF serves the western half of the section. TCEC serves the eastern half of the section.
T04S, R08E	5, 6, 7, 8	The entire section is served by DEF. No areas are served by TCEC.
T04S, R08E	9	DEF serves the entire section except for the parcel in the northeast corner of the section that is served by TCEC.
T04S, R08E	16	DEF serves the entire section except for the four parcels adjacent to the southern section line that are served by TCEC.
T04S, R08E	17, 18	The entire section is served by DEF. No areas are served by TCEC.
T04S, R08E	1, 2, 3	The entire section is served by TCEC. No areas are served by DEF.
T04S, R08E	10	TCEC serves the entire section except for the parcel on the western section line that is served by DEF.
	T04S, R07E T04S, R08E T04S, R08E T04S, R08E T04S, R08E T04S, R08E T04S, R08E T04S, R08E	34, 35, 36 T04S, R07E 4 T04S, R07E 5, 6, 7, 8, 9, 16, 17, 18 T04S, R07E 1, 2 T04S, R07E 1, 2 T04S, R07E 3 T04S, R07E 10 T04S, R07E 11, 12, 13, 14 T04S, R07E 15 T04S, R07E 15 T04S, R08E 4 T04S, R08E 5, 6, 7, 8 T04S, R08E 9 T04S, R08E 16 T04S, R08E 17, 18 T04S, R08E 1, 2, 3

8	T04S, R08E	11, 12, 13, 14	The entire section is served by TCEC. No areas are served by DEF.
8	T04S, R08E	15	TCEC serves the entire section except for the parcel on the western section line that is served by DEF.
9	T04S, R07E	19, 20, 21, 28, 29, 30, 31, 32, 33	The entire section is served by TCEC. No areas are served by DEF.
10	T04S, R07E	22	TCEC serves the entire section except for the northern half of the northeastern half of the section and the northwestern half of the northern half of the section that is served by DEF.
10	T04S, R07E	23, 24, 25, 26	The entire section is served by DEF. No areas are served by TCEC.
10	T04S, R07E	27	TCEC serves the western half of the section. TCEC also serves the western half of the eastern half of the section. DEF serves the eastern half of the eastern half of the section.
10	T04S, R07E	34	TCEC serves the western half of the section. TCEC also serves the western half of the eastern half of the section. DEF serves the eastern half of the eastern half of the section.
10	T04S, R07E	35, 36	The entire section is served by DEF. No areas are served by TCEC.
11	T04S, R08E	19	The entire section is served by DEF. No areas are served by TCEC.
11	T04S, R08E	20	DEF serves the western half of the section. DEF also serves the northern half of the northern half of the section, including the parcels adjacent to East Ellison Road. TCEC serves the eastern half of the section.
11	T04S, R08E	21, 28	The entire section is served by TCEC. No areas are served by DEF.
11	T04S, R08E	29	DEF serves the entire section except for the two parcels adjacent to the eastern section line that are served by TCEC.
11	T04S, R08E	30, 31	The entire section is served by DEF. No areas are served by TCEC.
11	T04S, R08E	32	DEF serves the entire section except for the one parcel adjacent to the northeastern section line that is served by TCEC.
11	T04S, R08E	33	DEF serves south of US 27. DEF also serves eight parcels adjacent to the north side of US 27, as well as the parcels adjacent to Weldon Poppell Road. TCEC serves the remainder of the section, including the parcels adjacent to Connell Road.

12	T04S, R08E	22, 23, 24, 25, 25, 27, 34, 35, 36	The entire section is served by TCEC. No areas are served by DEF.
13	T05S, R07E	4, 5, 6, 7, 8, 9, 16, 17, 18	The entire section is served by TCEC. No areas are served by DEF.
14	T05S, R07E	1	DEF serves the entire section except for four parcels north of Industrial Drive that are served by TCEC.
14	T05S, R07E	2	The entire section is served by DEF. No areas are served by TCEC.
14	T05S, R07E	3	TCEC serves west of Golf Course Road. TCEC also serves one parcel adjacent to the northeastern section line. DEF serves east of Golf Course Road.
14	T05S, R07E	10	TCEC serves the entire section except for three parcels in the northeast quarter, east of Golf Course Road that are served by DEF.
14	T05S, R07E	11	DEF serves north of Holt Road. TCEC serves south of Holt Road.
14	T05S, R07E	12	DEF serves north of Carlton Cemetery Road. DEF also serves the parcels/Fenholloway River adjacent to the south side of Carlton Cemetery Road. TCEC serves the southern half of the southern half of the section, including the parcels adjacent to Bradshaw Boulevard.
14	T05S, R07E	13, 14, 15	The entire section is served by TCEC. No areas are served by DEF.
15	T05S, R08E	4	DEF serves the entire section except for the area north of US 27 that is served by TCEC.
15	T05S, R08E	5, 6	The entire section is served by DEF. No areas are served by TCEC.
15	T05S, R08E	7	DEF serves north of Carlton Cemetery Road. DEF also serves the parcels adjacent to the south side of Carlton Cemetery Road. DEF also serves north of South Red Padgett Road. TCEC serves south of Carlton Cemetery Road. TCEC also serves east of US 19/27/98.
15	T05S, R08E	8, 9	DEF serves north of Red Padgett Road. TCEC serves south of Red Padgett Road.
15	T05S, R08E	16, 17, 18	The entire section is served by TCEC. No areas are served by DEF.

16	T05S, R08E	1	The entire section is served by TCEC. No areas are served by DEF.
16	T05S, R08E	2	TCEC serves the entire section except for the area south of Fenholloway Road and north of Old Connell Road that is served by DEF.
16	T05S, R08E	3	TCEC serves north of US 27. DEF serves south of US 27.
16	T05S, R08E	10	DEF serves one parcel north of Red Padgett Road in the northern half. TCEC serves south of Red Padgett Road. TCEC also serves north and south of Cooks Hammond Road.
16	T05S, R08E	11, 12, 13, 14, 15	The entire section is served by TCEC. No areas are served by DEF.

Ехнівіт Е

SAMPLE COPY OF LETTERS PROVIDING NOTIFICATION OF THE TERRITORIAL AGREEMENT TO CUSTOMERS SUBJECT TO TRANSFER



_____, 2020

2830 Boyd Road Perry, FL 32347 RE: Duke Energy Account No. 01001 0212

Dear Customer:

To ensure that electric utilities in Florida, such as Duke Energy Florida (DEF), are able to provide reliable and economical electric service to their customers, utilities enter into agreements with one another establishing the geographical areas in which each utility is the exclusive provider of electric service. Utilities enter into these territorial agreements in an effort to avoid the unnecessary and uneconomic construction of duplicate electrical distribution lines and other facilities to serve their customers.

In an effort to efficiently serve the customers in your area, we will soon enter into a territorial agreement with Tri-County Electric Cooperative that will revise some of the service area boundaries between the utilities and enable each utility to serve its customers more reliably and economically. The new agreement must be approved by the Florida Public Service Commission (FPSC) before it can become effective and you will have the opportunity prior to that approval to provide your comments to the Commission. If you wish, we will provide the pertinent contact information for the FPSC when the territorial agreement has been filed and docketed.

If approved by the FPSC, the terms of the amended territorial agreement call on Tri-County Electric Cooperative to provide electric service in your area and your account would be transferred to Tri-County Electric Cooperative. You will not need to do anything to initiate this transfer as DEF and Tri-County Electric Cooperative will handle all of the arrangements on your behalf. If you have a deposit with DEF, your deposit will be applied to your last electric bill and any surplus will be refunded directly to you. You should not experience any disruption of service during the transfer and you will be notified in the unlikely event that a minimal interruption of service is required.

To provide you a rate comparison, in February 2020, the residential rate of Duke for 1,000 Kilowatt Hours (KWH) was \$123.99. For the same month, the residential rate of Tri-County Electric Cooperative for 1,000 KWH was \$131.28.

The rates of both utilities are subject to periodic change and may be raised or lowered in the future.

While we regret losing the opportunity to serve you in the future, the Tri-County Electric Cooperative is an excellent utility and I am confident you will find their service to be satisfactory.

Please contact me if you have any questions or concerns about the proposed transfer of your service to the Tricounty Electric Cooperative, or if you would like information about contacting the FPSC. You can reach me by phone at 727-820-5846.

Sincerely,

Luisa Walsh Territorial Program Manager Duke Energy



Member Name 2830 Boyd Road Perry, FL 32347 RE: Tri-County Electric Cooperative, Inc. Account No. XXXXXXX

Dear Member:

To ensure that electric utilities in Florida, such as Tri-County Electric Cooperative Inc. (TCEC), are able to provide safe, reliable and economical electric service to their customers, electric utilities maintain territory boundary agreements that establishes the geographical areas in which each utility becomes the exclusive provider of electric service. Utilities enter into these territorial agreements in an effort to minimize duplication of electric distribution lines and other facilities to serve their customers.

In an effort to efficiently serve the customers in your area, we will soon enter into an updated territorial agreement with Duke Energy Florida (DEF) that will revise some of the service area boundaries between the utilities. The new agreement must be approved by the Florida Public Service Commission (FPSC) before it can become effective, and you will have the opportunity prior to that approval to provide your comments to the Commission. If you wish, we will provide the pertinent contact information for the FPSC when the territorial agreement has been filed and docketed.

If approved by the FPSC, the terms of the amended territorial agreement require DEF to provide electric service in your area, and your account would be transferred to DEF. You will not need to do anything to initiate this transfer as DEF and TCEC will handle all of the arrangements on your behalf. If you have a deposit with TCEC, your deposit will be applied to your last electric bill and any surplus will be refunded directly to you. You will experience a brief disruption of service while the power lines are reconfigured to meet the new changes. You will be contacted prior to the transfer of service.

While we regret losing the opportunity to serve you in the near future, Duke Energy Florida is an excellent utility, and we are confident you will find their service to be satisfactory. Please contact us if you have any questions or concerns about the proposed transfer of your service to Duke Energy Florida, or if you would like information about contacting the FPSC, you can reach one of our member service representatives by calling 850-973-2285 or 800-999-2285.

Sincerely,

H. Julius Hackett CEO Tri-County Electric Cooperative, Inc.