#### ATTORNEYS AT LAW

H. ADAM AIRTH, JR., LL.M. ALISON C. ANDERSON MARGARET M. ATKINS TIMOTHY F. CAMPBELLI3 MATTHEW R. CLARK RONALD L. CLARKI CONNIE C. DURRENCE<sup>2</sup>

BERNARD H. GENTRY

CRAIG B. HILL

500 SOUTH FLORIDA AVENUE, SUITE 800 LAKELAND, FLORIDA 33801

> TELEPHONE: (863) 647-5337 FACSIMILE: (863) 647-5012

WWW.CCMATTORNEYS.COM

AMANDA PERALTA JARRET ANDREW J. KIEHLE, LL.M. JOHN J. LANCASTER, LL.M.45 WILLIAM T. LINK, JR. JOSEPH P. MAWHINNEY LAURA L. NEWLIN NATASHA S. W. RIEGER JENNIFER A. RUMPH NATALIE R. WILSON MICHAEL E. WORKMAN1

BOARD CERTIFIED REAL ESTATE ATTORNEY BOARD CERTIFIED ELDER LAW ATTORNEY

BOARD CERTIFIED CITY, COUNTY AND LOCAL GOVERNMENT ATTORNEY

ALSO ADMITTED TO PRACTICE IN TENNESSEE

- BOARD CERTIFIED TAX ATTORNEY
- ALSO ADMITTED TO PRACTICE IN GEORGIA
- BOARD CERTIFIED BUSINESS LITIGATION ATTORNEY

Check received with filing and forwarded to Fiscal for deposit. Fiscal to forward deposit information to Records.

initials of person who forwarded check:

Litigation Department Fax Number (863) 904-1293

July 30, 2007

270548 -WS

VIA FEDERAL EXPRESS

Office of the Commission Clerk Florida Public Service Commission 2540 Shumard Oak Boulevard Tailahassee, Florida 32399-0850

2540	) Shumar	d Oak Boulevard		9 8
Taila	ahassee. I	Florida 32399-0850		
	RE:	Information Package - Cer	ntury - Fairfield Village, Ltd.	L31 PH 4: 2
Dear	r Sir or M	ladam:		PH 4: 35 PH 4: 35 PH 4: 35
	With	regard to the above-referenc	eed entity, enclosed are the following items:	: 25
CMP COM CTR ECR	1. —2. 3. 4.	The original and five copic One copy of each territory Two copies of the propose Our check in the amount of	ed tariffs; and	ned exhibits;
GCL	Please	e file the application.	,	
OPC 1	Thank	you for your attention to th	nis matter. If you have any questions, pleas	e do not hesitate to
RCA call.	,			
SCR			Sincerely,	
SGA SEC OTH	_ 		Bell 2	WY 18 INF 20
	G:cac losures Client	(with application)		BO HOLLICIATOLO

#### FLORIDA PUBLIC SERVICE COMMISSION



INSTRUCTIONS FOR COMPLETING
INFORMATION PACKAGE TO COMPLY WITH
RULE 25-30.034, FLORIDA ADMINISTRATIVE CODE
FOR A UTILITY IN EXISTENCE AND CHARGING RATES

070548. WS

(Section 367.045, Florida Statutes)

#### General Information

The attached form has been prepared by the Florida Public Service Commission to aid utilities under its jurisdiction to file information required by Chapter 367, Florida Statutes, and Chapter 25-30, Florida Administrative Code. Any questions regarding this form should be directed to the Division of Economic Regulation, Bureau of Certification, Economics and Tariffs (850) 413-6900.

#### Instructions

- 1. Fill out the attached application form completely and accurately.
- 2. Complete all the items that apply to your utility. If an item is not applicable, mark it "N.A." Do not leave any items blank.
- 3. Notarize the completed application form.
- 4. Remit the proper filing fee pursuant to Rule 25-30.020, Florida Administrative Code, with the application.
- 5. The original and five copies of the completed application and attached exhibits; one copy of each territory and system map; the original and two copies of proposed tariff(s); and the proper filing fee should be mailed to:

Office of Commission Clerk
Florida Public Service Commission
2540 Shumard Oak Boulevard
Tallahassee, Florida 32399-0850

DOCUMENT NUMBER-DATE

06542 JUL31 5

# INFORMATION PACKAGE TO COMPLY WITH RULE 25-30.034, FLORIDA ADMINISTRATIVE CODE FOR A UTILITY IN EXISTENCE AND CHARGING RATES (Pursuant to Section 367.045, Florida Statutes)

To: Office of Commission Clerk Florida Public Service Commission 2540 Shumard Oak Boulevard Tallahassee, Florida 32399-0850 The undersigned hereby wishes to comply with Rule 25-30.034, Florida Administrative Code for original certificate(s) to operate a water  $\underline{\hspace{1cm} X}$  and/or wastewater  $\underline{\hspace{1cm} X}$  utility in  $\underline{\hspace{1cm} MARION}$ County, Florida, and submits the following information: PART I APPLICANT INFORMATION The full name (as it appears on the certificate), address and telephone number of the applicant: CENTURY - FAIRFIELD VILLAGE, LTD. Name of utility 647-3992 647-1581 863 863 Phone No. 500 SOUTH FLORIDA AVENUE, SUITE 700 Office street address LAKELAND **FLORIDA** 33801 City State Zip Code POST OFFICE BOX 5252, LAKELAND, FLORIDA 33807 Mailing address if different from street address Internet address if applicable The name, address and telephone number of the person to B) contact concerning this application: LEN TABOR, ENVIRO-MASTERS WATER & WASTE WATER 351-1338 352 Phone No. Name 2609 SOUTHWEST 33RD STREET, SUITE 102 Street address 34474 **OCALA** FLORIDA State Zip Code City

PSC/ECR 016-R (Rev. 2/91)

C)	Indicate the organizational character of the applicant: (circle one)		
	Corporation Partnership Sole Proprietorship		
	Other(Specify)		
D)	If the applicant is a corporation, list names, titles and addresses of corporate officers, directors. (Use additional sheet if necessary.)  NOT APPLICABLE.		
E)	If the applicant <u>is not</u> a corporation, list names and addresses of all persons or entities owning an interest in the organization. (Use additional sheet if necessary.)  PLEASE SEE EXHIBIT "A".		
PART II	SYSTEM INFORMATION		
A)	WATER		
21,	(1) Exhibit "B" - A statement describing the proposed types(s) of water service to be provided (i.e., potable, non-potable or both).		
	(2) Exhibit A schedule showing the number of customers currently being served by class and meter size, as well as the number of customers projected to be served when the requested service territory is fully occupied.		
	(3) Indicate permit numbers and dates of approval of water treatment facilities by the Department of Environmental Protection (DEP) or the agency designated by the DEP to issue permits:  PLEASE SEE EXHIBIT "D".		
	(4) Indicate when the water utility system was		

established. 1988 (5) Exhibit \_\_\_\_\_\_ - Evidence that the utility owns the land where the water facilities are located. If the utility does not own the land, a copy of the agreement which provides for the long term continuous use of the land, such as a 99-year lease. The Commission may consider a written easement or other cost-effective alternative. WASTEWATER Exhibit \_\_\_\_\_\_ - A schedule showing the number (1)of customers by class and meter size, as well as the number of customers projected to be served when the requested service territory is fully occupied. (2) Indicate permit numbers and dates of approval of wastewater treatment facilities by the Department of Environmental Protection (DEP) or the agency designated by DEP to issue permits: PLEASE SEE EXHIBIT "G".

(3) Indicate when the wastewater utility system was established.

1988

B)

#### PART III FINANCIAL AND TECHNICAL INFORMATION

A) Exhibit \_\_\_\_\_ - A statement regarding the financial and technical ability of the applicant to continue to provide service.

	B)	Exhibit A statement explaining how and why the applicant began providing water and/or wastewater service prior to obtaining a PSC certificate.
PART	IV	RATES AND TARIFFS
	A)	Exhibit A statement specifying on what date and under what authority the current rates and charges were established.
	B)	Exhibit The original and two copies of water and/or wastewater tariff(s) containing all rates, classifications, charges, rules and regulations. Sample tariffs are enclosed with the application package.
PART	v	TERRITORY DESCRIPTION AND MAPS
	A)	TERRITORY DESCRIPTION
		Exhibit An accurate description, using township, range and section references as specified in Rule 25-30.030(2), Florida Administrative Code, of the territory the utility is currently serving. If the water and wastewater service territories are different, provide separate descriptions.
		Exhibit If the applicant is requesting territory not serviced at the time of the application provide the following:
		(1) A statement showing the need for service in the proposed area;
		(2) A statement that, to the best of the applicant's knowledge, the provision of service in this territory will be consistent with the water and wastewater sections of the local comprehensive plan as approved by the Department of Community Affairs at the time the application is filed. Or, if not consistent, a statement demonstrating why granting the territory would be in the public interest.
	B)	TERRITORY MAPS
		Exhibit One copy of an official county tax

assessment map or other map showing township, range and section with a scale such as 1"=200' or 1"=400' on which the proposed territory is plotted by use of metes and bounds or quarter sections and with a defined reference point of beginning. If the water and wastewater service territories are different, provide separate maps.

#### C) SYSTEM MAPS

Exhibit \_\_\_\_\_\_\_\_ - One copy of detailed map(s) showing existing lines, facilities and the territory being served. Additionally, any requested territory not served at the time of application shall be specifically identified. Map(s) should be of sufficient scale and detail to enable correlation with a description of the territory to be served. Provide separate maps for water and wastewater systems.

#### PART VI NOTICE OF ACTUAL APPLICATION

- A) Exhibit \_\_\_\_\_ An affidavit that the notice of actual application was given in accordance with Section 367.045(1)(a), Florida Statutes, and Rule 25-30.030, Florida Administrative Code, by regular mail to the following:
  - (1) the governing body of the municipality, county or counties in which the system or the territory proposed to be served is located;
  - (2) the privately owned water and wastewater utilities that hold a certificate granted by the Public Service Commission and that are located within the county in which the utility or the territory proposed to be served is located;
  - (3) if any portion of the proposed territory is within one mile of a county boundary, the utility shall notice the privately owned utilities located in the bordering counties and holding a certificate granted by the Commission;
  - (4) the regional planning council;
  - (5) the Office of Public Counsel;

- (6) the Public Service Commission's Office of Commission Clerk;
- (7) the appropriate regional office of the Department of Environmental Protection; and
- (8) the appropriate water management district.

- B) Exhibit \_\_\_\_\_\_ An affidavit that the notice of actual application was given in accordance with Rule 25-30.030, Florida Administrative Code, by regular mail or personal delivery to each customer of the system. A copy of the notice shall accompany the affidavit. THIS MAY BE A LATE-FILED EXHIBIT.
- C) Exhibit \_\_\_\_\_\_ Immediately upon completion of publication, an affidavit that the notice of actual application was published once in a newspaper of general circulation in the territory in accordance with Rule 25-30.030, Florida Administrative Code. A copy of the proof of publication shall accompany the affidavit. THIS MAY BE A LATE-FILED EXHIBIT.

#### PART VII FILING FEE

Indicate the filing fee enclosed with the application:  $\frac{750.00}{\$}$  (for water) and/or  $\frac{\$}{\$}$  (for water).

<u>Note</u>: Pursuant to Rule 25-30.020, Florida Administrative Code, the amount of the filing fee is as follows:

- (1) For applications in which the utility has the capacity to serve up to 500 ERCs, the filing fee shall be \$750.
- (2) For applications in which the utility has the capacity to serve from 501 to 2,000 ERCs the filing fee shall be \$1,500.

- (3) For applications in which the utility has the capacity to serve from 2,001 to 4,000 ERCs the filing fee shall be \$2,250.
- (4) For applications in which the utility has the capacity to serve more than 4,000 ERCs the filing fee shall be \$3,000.

#### PART VIII AFFIDAVIT

I RONALD BAXLEY	(applicant) do solemnly
swear or affirm that the facts	stated in the forgoing application
	eto are true and correct and that
said statements of fact thereto	o constitutes a complete statement
of the matter to which it relat	
BY: _	* MANTE OF
	Applicant's Signature
R	ONALD BAXLEY
	Applicant's Name (Typed)
Ĺ	Applicant's Title *
	Applicant's Title *
Subscribed and sworn to before	me this day
of <u>JULY</u> , 20 <u>07</u>	by RONALD BAXLEY
	or produced identification
Type of Identification Produced	<u>.</u>
_	Many E. Mackod Notary Public's Signature
Notary Public State of Florida	Notary Public's Signature
Mary E MacLeod My Commission DD591088	MARY E. MACLEOD
<b>1 1 2 3 3 3 3 3 3 3 3 3 3</b>	rint, Type or Stamp Commissioned
	Name of Notary Public

\* If applicant is a corporation, the affidavit must be made by the president or other officer authorized by the by-laws of the corporation to act for it. If applicant is a partnership or association, a member of the organization authorized to make such affidavit shall execute same.

#### PART I SECTION E

#### **EXHIBIT A**

Century - Fairfield Village, Ltd.

General Partner -- CRF Management Co., Inc. 500 South Florida Avenue Suite 700 Lakeland, Florida 33801

T & A Family Partnership, Ltd. 500 South Florida Avenue Suite 700 Lakeland, Florida 33801

John C. & Margaret Maxwell 500 South Florida Avenue Suite 700 Lakeland, Florida 33801

Frank M. Foster, Trustee 500 South Florida Avenue Suite 700 Lakeland, Florida 33801

#### PART II SECTION A(1)

#### **EXHIBIT B**

Century - Fairfield Village, Ltd. serves potable water to its residents. Century - Fairfield Village, Ltd. uses one (1) six foot (6') well to draw potable water from the Florida aquifer. One (1) additional future six foot (6') well will be drilled within the next year. On-site back-up power is provided to supply water in case of emergency electrical power outage. The water system currently meets all relevant state regulations and standards.

# PART II SECTION A(2)

## EXHIBIT C

Century - Fairfield Village, Ltd. serves two hundred ninety-six (296) residential customers. The mobile home park is built to capacity and fully occupied. The meter size is the standard 5/8" house type meter that reads in gallons used.

## PART II SECTION A(3)

## EXHIBIT D

The permit number for the well for the public water system is #6424704. The date of approval for the water treatment facilities by the Department of Environmental Protection (DEP) is 1988.

# PART II SECTION A(5)

# EXHIBIT E

(Copy of deed to the property)

10<sup>50</sup> 20650° DAVID R. ELLSPERMANN. CLERK OF COURT MARION COUNTY
DATE: 01/08/2002 02:06:19 PM
FILE NUM 2002001868 OR BK/PG 03087/0276
RECORDING FEES 10:50

DAY!

This Instrument Prepared By: Ronald L. Clark, Esquire Clark, Campbell & Mawhinney, P.A. Post Office Box 6559 Lakeland, Florida 33807 DEED DOC TAX 20,650.00

#### SPECIAL WARRANTY DEED

THIS SPECIAL WARRANTY DEED made effective the 3 day of January, 2002, made by and between FAIRFIELD VILLAGE OF OCALA, INC., a Florida corporation, whose address is 5986 Southwest 59th Street, Ocala, Florida 34474, hereinafter called the Grantor, to CENTURY-FAIRFIELD VILLAGE, LTD., a Florida limited partnership, whose address is 500 South Florida Avenue, Suite 700, Lakeland, Florida 33801, hereinafter called the Grantee:

WITNESSETH: That the Grantor, for and in consideration of the sum of Ten and no/100 Dollars (\$10.00) and other valuable consideration, receipt whereof is hereby acknowledged, hereby grants, bargains, sells, aliens, remises, releases, conveys and conforms unto the Grantee, all that certain land situate in Marion County, Florida, viz:

Parcel Identification Number: R35369-027-03

Commence at the West 1/4 corner of Section 4, Township 16 South, Range 21 East, Marion County, Florida; thence North 89°56'18" East 50.00 feet to the Easterly right of way line of Southwest 60<sup>th</sup> Avenue (100 feet wide) for the Point of Beginning; thence North 00°16'09" East along the said Easterly right of way 1.41 feet; thence North 00°17'45" East continuing along said Easterly right of way 1318.59 feet to the North boundary line of South ½ of the NW1/4 of aforesaid Section 4; thence North 89°56'18" East along the said North boundary line 1276.58 feet; thence South 00°15'45" West 1979.61 feet more or less to the SE corner of the North ½ of the NW 1/4 of the SW 1/4 of said Section 4; thence South 89°56'25" West along South boundary line of the said North ½, 1277.42 feet to the aforesaid Easterly right of way line of Southwest 60<sup>th</sup> Avenue; thence North 00°16'09" East along the said Easterly right of way 659.57 feet to the Point of Beginning.

This Conveyance is subject to the following:

- 1. Zoning and other governmental regulations.
- 2. Taxes and assessments for 2002 and subsequent years.
- 3. Easement in favor of Sumter Electric Cooperative, Inc., contained in instrument recorded April 6, 1984, in Official Records Book 1212, Page 910, public records of Marion County, Florida.

Page 1 of 2

- 4. Easement in favor of United Telephone Company of Florida, contained in instrument recorded August 14, 1983, in Official Records Book 1596, Page 1310, public records of Marion County, Florida.
- 5. Existing unrecorded leases and all rights thereunder of the lessees and of any persons claiming by, through, or under the leases.
- 6. Title to personal property is not insured herein, including but not limited to any mobile homes which may be located on land insured by this policy.
- 7. Excroachment of wood frame planter on east side of subject property as depicted on survey prepared by Best Surveying, Inc. dated November 28, 2001.

The Grantor covenants that during Grantor's ownership of the property, Grantor has not encumbered the property or created any liens thereon, except as stated above, that lawful seisin of and good right to convey the property to the best of Grantor's knowledge are vested in the Grantor.

IN WITNESS WHEREOF, the said grantor has signed and sealed these presents the day and year first above written.

in the presence of: FAIRFIELD VILLAGE OF OCALA, INC., a Florida corporation Print Name: Gocaldine Castiotta Witness as to James II. Crews Print Name: Frances A. Brown Witness as to James H. Crews STATE OF FLORIDA COUNTY OF BAY The foregoing instrument was acknowledged before me this 3 day of January, 2002 by James H. Crews, as President of Fairfield Village of Ocala, Inc., a Florida corporation X as identification who is personally known to me or X who has produced and who did not take an oath. Notary Public, State of Florida Printed name: FEANCES H. My commission expires: 3/ My commission no.: bh 60.561 (SEAL)

Signed, sealed, and delivered

## PART II SECTION B(1)

## EXHIBIT F

Century - Fairfield Village, Ltd. serves 296 residential customers that are not currently metered. The wastewater is currently included in the lot rent. The mobile home park is built to capacity and fully occupied.

# PART II SECTION B(2)

## EXHIBIT G

The permit number for the waste water system is FLA012706. The date of approval for the wastewater treatment facilities by the Department of Environmental Protection (DEP) is 1988.



10<sup>50</sup> 20650° DAVID R. ELLSPERMANN. CLERK OF COURT MARION COUNTY
DATE: 01/08/2002 02:06:19 PM
FILE NUM 2002001888 OR BK/PG 63087/0276
RECORDING FEES 10.50

DAN'S CE

This Instrument Prepared By: Ronald L. Clark, Esquire Clark, Campbell & Mawhinney, P.A. Post Office Box 6559 Lakeland, Florida 33807 DEED DOC TAX 20,650.00

Dallies

#### SPECIAL WARRANTY DEED

THIS SPECIAL WARRANTY DEED made effective the <u>3</u> day of January, 2002, made by and between FAIRFIELD VILLAGE OF OCALA, INC., a Florida corporation, whose address is 5986 Southwest 59th Street, Ocala, Florida 34474, hereinafter called the Grantor, to CENTURY-FAIRFIELD VILLAGE, LTD., a Florida limited partnership, whose address is 500 South Florida Avenue, Suite 700, Lakeland, Florida 33801, hereinafter called the Grantee:

WITNESSETH: That the Grantor, for and in consideration of the sum of Ten and no/100 Dollars (\$10.00) and other valuable consideration, receipt whereof is hereby acknowledged, hereby grants, bargains, sells, aliens, remises, releases, conveys and conforms unto the Grantee, all that certain land situate in Marion County, Florida, viz:

Parcel Identification Number: R35369-027-03

Commence at the West 1/4 corner of Section 4, Township 16 South, Range 21 East, Marion County, Florida; thence North 89°56'18" East 50.00 feet to the Easterly right of way line of Southwest 60<sup>th</sup> Avenue (100 feet wide) for the Point of Beginning; thence North 00°16'09" East along the said Easterly right of way 1.41 feet; thence North 00°17'45" East continuing along said Easterly right of way 1318.59 feet to the North boundary line of South ½ of the NW1/4 of aforesaid Section 4; thence North 89°56'18" East along the said North boundary line 1276.58 feet; thence South 00°15'45" West 1979.61 feet more or less to the SE corner of the North ½ of the NW 1/4 of the SW 1/4 of said Section 4; thence South 89°56'25" West along South boundary line of the said North ½, 1277.42 feet to the aforesaid Easterly right of way line of Southwest 60<sup>th</sup> Avenue; thence North 00°16'09" East along the said Easterly right of way 659.57 feet to the Point of Beginning.

This Conveyance is subject to the following:

- 1. Zoning and other governmental regulations.
- 2. Taxes and assessments for 2002 and subsequent years.
- 3. Easement in favor of Sumter Electric Cooperative, Inc., contained in instrument recorded April 6, 1984, in Official Records Book 1212, Page 910, public records of Marion County, Florida.



- 4. Easement in favor of United Telephone Company of Florida, contained in instrument recorded August 14, 1983, in Official Records Book 1596, Page 1310, public records of Marion County, Florida.
- 5. Existing unrecorded leases and all rights thereunder of the lessees and of any persons claiming by, through, or under the leases.
- 6. Title to personal property is not insured herein, including but not limited to any mobile homes which may be located on land insured by this policy.
- 7. Excroachment of wood frame planter on east side of subject property as depicted on survey prepared by Best Surveying, Inc. dated November 28, 2001.

The Grantor covenants that during Grantor's ownership of the property, Grantor has not encumbered the property or created any liens thereon, except as stated above, that lawful seisin of and good right to convey the property to the best of Grantor's knowledge are vested in the Grantor.

IN WITNESS WHEREOF, the said grantor has signed and sealed these presents the day and year first above written.

a Florida corporation

FAIRFIELD VILLAGE OF OCALA, INC.,

Page 2 of 2

Signed, sealed, and delivered

in the presence of:

Gradene Cathatta	By: Samuel A Louis
Print Name: Geraldine Cashiolia Witness as to James II. Crews	JAMOS H. CREWS, its President
Turas C. Policer	JAMES II. CREWS, its Hesidelik
Print Name: France, A. Brown	
Witness as to James H. Crews	
STATE OF FLORIDA	
COUNTY OF BAY	_
The foregoing instrum 2002 by James H. Crews, as President who is personally known to me or X	nent was acknowledged before me this 3 day of January, t of Fairfield Village of Ocala, Inc., a Florida corporation x who has produced as identification
The foregoing instrum 2002 by James H. Crews, as President	t of Fairfield Village of Ocala, Inc., a Florida corporation 🗶
The foregoing instrum 2002 by James H. Crews, as President who is personally known to me or X and who did not take an oath.	t of Fairfield Village of Ocala, Inc., a Florida corporation 🗶
The foregoing instrum 2002 by James H. Crews, as President who is personally known to me or X	who has produced as identification as identification as identification
The foregoing instrum 2002 by James H. Crews, as President who is personally known to me or X and who did not take an oath.	t of Fairfield Village of Ocala, Inc., a Florida corporation 🗶
The foregoing instrum 2002 by James H. Crews, as President who is personally known to me or X and who did not take an oath.	who has produced as identification who has produced as identification Notary Public, State of Florida Printed name: Fearces A. Leows My commission expires: 31/05
The foregoing instrum 2002 by James H. Crews, as President who is personally known to me or X and who did not take an oath.	who has produced as identification who has produced as identification And range Notary Public, State of Florida Printed name: Fearces H, Reway

J:\CENTURY\Fairfield Village\Closing Docs\SPECIAL WARR DEED

# PART II SECTION B(4)

# EXHIBIT H

(Copy of deed to the property)

## PART III SECTION A

## EXHIBIT I

The facility is being operated by duly licensed operating utility personal. A confidential financial statement of the operating entity will be provided under separate cover.

#### PART III SECTION B

#### EXHIBIT J

The applicant began providing water and wastewater service as part of its service to the residents of the park. In 2006, it came to the applicant's attention through the Southwest Florida Water Management District (SWFWMD) that it was greatly exceeding the amount of water that it was allowed to draw under its permit. As a result, SWFWMD directed that the applicant take any and all steps necessary to decrease the water usage, including start charging conservation rates to tenants to curb excess water usage. The applicant installed individual water meters and tracked usage to determine the usage by the tenants in the park. As a result of the report and SWFWMD's mandate, applicant felt it necessary to charge conservation rates in order to discourage excess water usage as mandated by SWFWMD.

#### PART IV SECTION A

#### **EXHIBIT K**

The applicant began providing water and wastewater service as part of its service to the residents of the park. In 2006, it came to the applicant's attention through the Southwest Florida Water Management District (SWFWMD) that it was greatly exceeding the amount of water that it was allowed to draw under its permit. As a result, SWFWMD directed that the applicant take any and all steps necessary to decrease the water usage, including start charging conservation rates to tenants to curb excess water usage. The applicant installed individual water meters and tracked usage to determine the usage by the tenants in the park. As a result of the report and SWFWMD's mandate, applicant felt it necessary to charge conservation rates in order to discourage excess water usage as mandated by SWFWMD.

#### PART IV SECTION B

#### EXHIBIT L

The rates that were charged were for excess water usage and are:

#### Water Rates

\$0.00 per gallons from 0 gallons to 7,000 gallons \$3.00 per thousand gallons from 7,000 gallons to 12,000 gallons \$5.00 per thousand gallons about 12,000 gallons

## Sewage Rates

No rates are currently charged to treat the sewage. The applicant proposes to charge as follows:

\$4.00 per thousand gallons after 12,000 gallons of water use



10<sup>50</sup> 20650.00 DAVID R. ELLSPERMANN. CLERK OF COURT MARION COUNTY

DATE: 01/08/2002 02:06:19 PM

FILE NUM 2002001999 OR BK/PG 03097/0276

RECORDING FEES 10.50

DAY!

This Instrument Prepared By: Ronald L. Clark, Esquire Clark, Campbell & Mawhinney, P.A. Post Office Box 6559 Lakeland, Florida 33807 DEED DOC TAX 20,650.00

#### SPECIAL WARRANTY DEED

THIS SPECIAL WARRANTY DEED made effective the 3 day of January, 2002, made by and between FAIRFIELD VILLAGE OF OCALA, INC., a Florida corporation, whose address is 5986 Southwest 59th Street, Ocala, Florida 34474, hereinafter called the Grantor, to CENTURY-FAIRFIELD VILLAGE, LTD., a Florida limited partnership, whose address is 500 South Florida Avenue, Suite 700, Lakeland, Florida 33801, hereinafter called the Grantee:

WITNESSETH: That the Grantor, for and in consideration of the sum of Ten and no/100 Dollars (\$10.00) and other valuable consideration, receipt whereof is hereby acknowledged, hereby grants, bargains, sells, aliens, remises, releases, conveys and conforms unto the Grantee, all that certain land situate in Marion County, Florida, viz:

Parcel Identification Number: R35369-027-03

Commence at the West 1/4 corner of Section 4, Township 16 South, Range 21 East, Marion County, Florida; thence North 89°56'18" East 50.00 feet to the Easterly right of way line of Southwest 60th Avenue (100 feet wide) for the Point of Beginning; thence North 00°16'09" East along the said Easterly right of way 1.41 feet; thence North 00°17'45" East continuing along said Easterly right of way 1318.59 feet to the North boundary line of South ½ of the NW1/4 of aforesaid Section 4; thence North 89°56'18" East along the said North boundary line 1276.58 feet; thence South 00°15'45" West 1979.61 feet more or less to the SE corner of the North ½ of the NW 1/4 of the SW 1/4 of said Section 4; thence South 89°56'25" West along South boundary line of the said North ½, 1277.42 feet to the aforesaid Easterly right of way line of Southwest 60th Avenue; thence North 00°16'09" East along the said Easterly right of way 659.57 feet to the Point of Beginning.

This Conveyance is subject to the following:

- 1. Zoning and other governmental regulations.
- 2. Taxes and assessments for 2002 and subsequent years.
- 3. Easement in favor of Sumter Electric Cooperative, Inc., contained in instrument recorded April 6, 1984, in Official Records Book 1212, Page 910, public records of Marion County, Florida.



- 4. Easement in favor of United Telephone Company of Florida, contained in instrument recorded August 14, 1983, in Official Records Book 1596, Page 1310, public records of Marion County, Florida.
- 5. Existing unrecorded leases and all rights thereunder of the lessees and of any persons claiming by, through, or under the leases.
- 6. Title to personal property is not insured herein, including but not limited to any mobile homes which may be located on land insured by this policy.
- 7. Excroachment of wood frame planter on east side of subject property as depicted on survey prepared by Best Surveying, Inc. dated November 28, 2001.

The Grantor covenants that during Grantor's ownership of the property, Grantor has not encumbered the property or created any liens thereon, except as stated above, that lawful seisin of and good right to convey the property to the best of Grantor's knowledge are vested in the Grantor.

IN WITNESS WHEREOF, the said grantor has signed and sealed these presents the day and year first above written.

Signed, sealed, and delivered in the presence of:  Leading Catholic Print Name: Georgians II. Crews  Vitness as to James II. Crews  Print Name: France A. Brown  Witness as to James H. Crews	FAIRFIELD VILLAGE OF OCALA, INC., a Florida corporation  By:  JAMES H. CREWS, its President
	ement was acknowledged before me this 3 day of January, ent of Fairfield Village of Ocala, Inc., a Florida corporation X who has produced as identification
and who did not take an oath.	+ (10
and the second	****** X 4.3 ** ** ** ** ** ** ** **
A E DWN	Notary Dublic State of Florida
DAN AMERICAN	Notary Public, State of Florida  Printed name: FEANCES A. LEOWN  My commission expires: 31/05

# PART V SECTION A

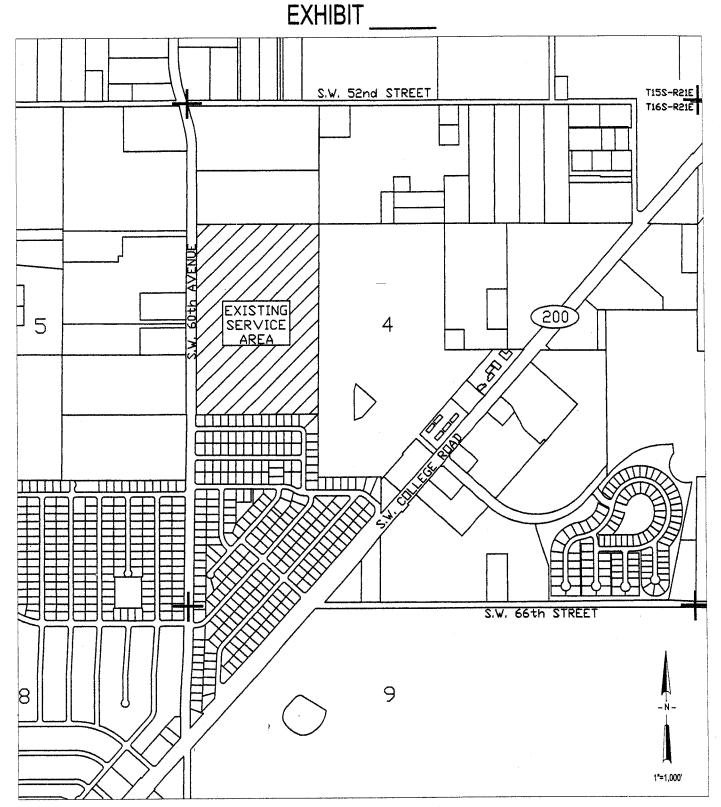
# EXHIBIT M

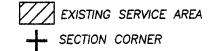
Attached

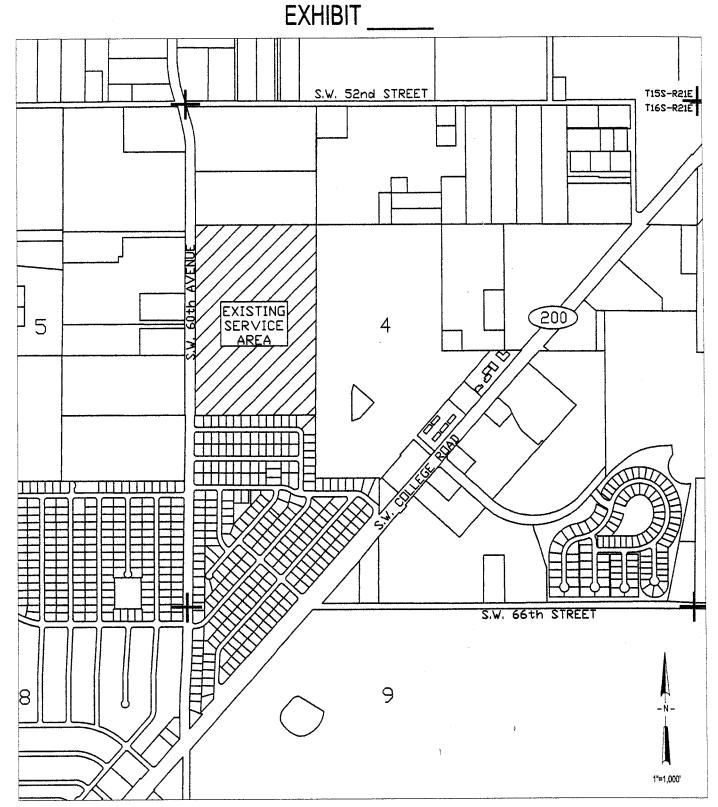
## PART V SECTION B

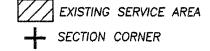
# EXHIBIT N

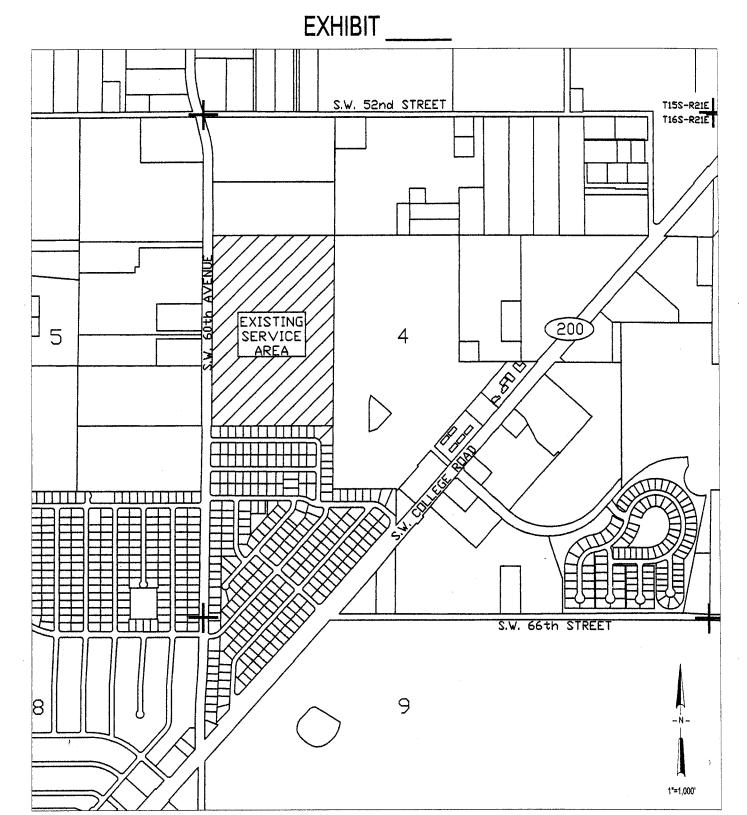
Attached

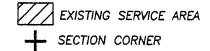


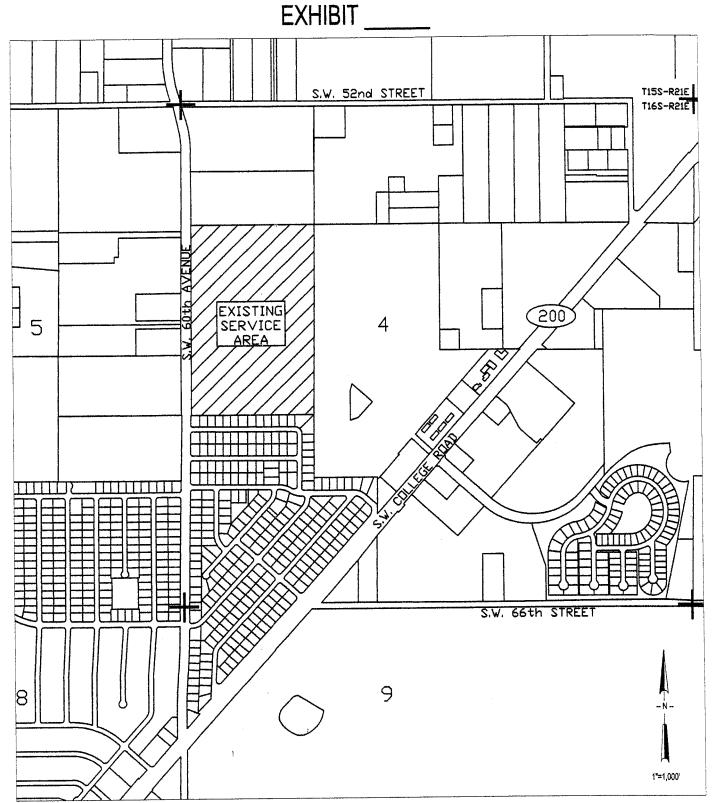


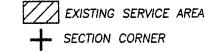












PART V SECTION C

EXHIBIT O

Attached

# PART VI SECTION A

# EXHIBIT P

To be provided.

# PART VI SECTION B

# EXHIBIT Q

To be provided

# PART VI SECTION C

# EXHIBIT R

To be provided