#### **Ruth Nettles**

From:

Trina Collins [TCollins@RSBattorneys.com]

Sent:

Monday, October 05, 2009 1:04 PM

To:

Filings@psc.state.fl.us

Cc:

jphoy@uiwater.com; keweeks@uiwater.com; pcflynn@uiwater.com; Martin Friedman; Christian W. Marcelli;

Trina Collins

Subject:

Filing in Docket No. 090349-WS; Cypress Lake Utilities, Inc.'s Application for a Limited Proceeding Water and

Wastewater Rate Increase in Polk County, Florida

Importance: High

Attachments: PSC Clerk 02 (2nd RAI).ltr.pdf

Martin S. Friedman, Esq.
 Christian W. Marcelli, Esq.
 Rose, Sundstrom & Bentley, LLP
 Sanlando Center

2180 W. State Road 434, Suite 2118

Longwood, FL 32779 Phone: (407) 830-6331 Fax: (407) 830-8522

Email: cmarcelli@rsbattorneys.com

- b. Docket No. 090349-WS; Cypress Lakes Utilities, Inc.'s Application for a Limited Proceeding Water and Wastewater Rate Increase in Polk County, Florida Filing the Utility's response to the Commission Staff's second data request dated September 14, 2009, in order to complete its analysis in the above referenced docket.
- c. Cypress Lake Utilities, Inc.
- d. 95 Pages.
- e. Letter to Commission Clerk 3 pages; response attachments 92 pages.

DOCUMENT NUMBER-DATE

Law Offices

# Rose, Sundstrom & Bentley, LLP

2548 Blairstone Pines Drive Tallahassee, Florida 32301

Frederick L. Aschauer, Jr. Chris H. Bentley, P.A.
Robert C. Brannan
F. Marshall Deterding
John R. Jenkins, P.A.
Kyle L. Kemper
Steven T. Mindlin, P.A.
Chasity H. O'Steen
William E. Sundstrom, P.A.
Diane D. Tremor, P.A.
John L. Wharton

ROBERT M. C. Rose (1924-2006)

(850) 877-6555 Fax (850) 656-4029 www.rsbattorneys.com

REPLY TO CENTRAL FLORIDA OFFICE

CENTRAL FLORIDA OFFICE SANLANDO CENTER 2180 W. STATE ROAD 434, SUITE 2118 LONGWOOD, FLORIDA 32779 (407) 830-6331 FAX (407) 830-8522

MARTIN S. FRIEDMAN, P.A. BRIDGET M. GRIMSLEY CHRISTIAN W. MARCELLI BRIAN J. STREET

October 5, 2009

# E-FILING

Ann Cole, Commission Clerk Office of Commission Clerk Florida Public Service Commission 2540 Shumard Oak Boulevard Tallahassee, FL 32399

Re: Docket No. 090349-WS; Cypress Lake Utilities, Inc.'s Application for a Limited Proceeding Water and Wastewater Rate Increase in Polk County, Florida Our File No. 30057.182

Dear Ms. Cole:

Enclosed for filing in the above-referenced docket is the response of Cypress Lake Utilities, Inc.'s (the "Company") to Staff's second data request dated September 14, 2009. Staff has requested the following information in order to complete its analysis in the above-referenced docket.

1. Please provide the utility's current Water Use Permit issued by the Southwest Florida Water Management District, including any and all attachments and exhibits to the permit.

<u>RESPONSE</u>: Please see the attached Water Use Permit, dated June 7, 2007, issued by the Southwest Management District and related documents.

2. Please provide any and all correspondence between the utility and the Southwest Florida Water Management District for the period January 1, 2004 through present.

**RESPONSE:** Please see the attached correspondence between the Utility and Southwest Florida Water Management District.

DOCUMENT NUMBER-DATE

FPSC-CCMMISSION CLERK

Ann Cole, Commission Clerk Office of Commission Clerk Florida Public Service Commission October 5, 2009 Page 2

3. Please provide, for each month during the period January 2004 through December 2008, water system data regarding the number of bills rendered and the number of gallons sold. This information should be provided, by customer class, meter size and usage block, for each month during the period requested. Please provide the information in the format shown below. To the extent the gallons sold in a particular customer class are not associated with an inclining-block rate charge, please list the gallons under the Block 1 column.

RESPONSE: Please see the attached document titled, "Item 3 - Monthly Water Data."

4. Please provide water system data regarding the names, physical addresses and billing data for each customer who received irrigation service during the test period. Please provide the information, by customer class and meter size, in the format shown below.

RESPONSE: Please see the attached document titled, "Item 4 – Irrigation Customers," for the data regarding the names, physical addresses and billing data for each customer who received irrigation service during the test period. Unfortunately, our new billing system does not differentiate between a customer receiving water service and a customer receiving irrigation service because they are on the same rate structure. The data prior to the conversion has been provided in response to Item 3. After May of 2008, however, the data is combined into the appropriate meter size category.

5. Please provide, for each month during the period January 2004 through December 2008, wastewater system data regarding the number of bills rendered and the number of gallons sold. The residential wastewater gallons sold should represent <u>capped</u> volume sold. This information should be provided, by <u>customer class and meter size</u>, for each month during the period requested. Please provide the information in the format shown below.

<u>RESPONSE</u>: Please see the attached document titled, "Item 5 – Wastewater System Data."

Ann Cole, Commission Clerk Office of Commission Clerk Florida Public Service Commission October 5, 2009 Page 3

Should you or the Staff have any questions regarding this filing, please do not hesitate to give me a call.

Very truly yours,

CHRISTIAN W. MARCELLI

For the Firm

CWM/tlc Enclosures

cc: John Hoy, Chief Regulatory Officer (via e-mail) (w/enclosures)
Ms. Kirsten Weeks (via e-mail) (w/enclosures)
Patrick C. Flynn, Regional Director (via e-mail) (w/enclosures)

M:\1 ALTAMONTE\UTILITIES INC\CYPRESS LAKES\(.182) 2009 RATE CASE\RESPONSE to Staff's Socoad Data Request\PSC Clerk 01.kr. (Filing Response to Staff's Socoad Data Request\.doc



Southwest Florida Water Management District

Bartow Service Office 170 Century Boulevard Bartow, Florida 33830-7700 (863) 534-1448 or 1:800-492-7882 (FL only)

SUNCOM 572-6200

June 7, 2007

Lecente Service Office Suite 228 3600 West Sovereign Path Lecento, Florida 34461-6070 (352) 527-8131 2379 Broad Street, Brooksville, Florida 34604-6899 (352) 796-7211 or 1-800-423-1476 (FL only) SUNCOM 628-4150 TDD only 1-800-231-6103 (FL only) On the internet et: WaterMatters.org

Sarasota Service Office 6750 Fruitville Road Sarasota, Florida 34240.9711 (941) 377.3722 or 1.800.320.3503 (FL only) SUNCOM.531.6909

Tamon Service Office 7501 Highway 301 North Tempa, Florida 33637-6759 (813) 955-7461 or 1-600 836-0797 (FL only) 697-004-5766040

JUN 1 1 ZUM/

UTILITIES, INC.

Thirmsdge G. "Jerry" Rice Chair, Pasco

> Judith C. Whitehead Vice Chair, Hernando

> > **Nell Combes** Secretary, Polk

JoanNor E. Classbay Treasurer, Hillsborough

Thomas Q. Dabney Sarasota

Heldi III. McCree Hilsborough

Sattle Parks

Pinellas

Maritza Rovira-Forino Hillsborough

Patsy C. Symona DeSoto

Devid L. Moore Executive Director William S. Bilenky General Counsel Patrick C. Flynn Cypress Lakes Utilities, Inc. 200 Weathersfield Avenue Altamonte Springs, FL 32714

Subject:

Final Agency Action Transmittal Letter
General Water Use Permit No. 20013043.000

Dear Mr. Flynn:

Your Water Use Permit has been approved. Final approval is contingent upon no objection to the District's action being received by the District within the time frames described below.

You or any person whose substantial interests are affected by the District's action regarding a permit may request an administrative hearing in accordance with Sections 120,569 and 120,57, Florida Statutes, (F.S.), and Chapter 28-106, Florida Administrative Code, (F.A.C.), of the Uniform Rules of Procedure. A request for hearing must (1) explain how the substantial interests of each person requesting the hearing will be affected by the District's action, or proposed action; (2) state all material facts disputed by the person requesting the hearing or state that there are no disputed facts; and (3) otherwise comply with Chapter 28-106, F.A.C. Copies of Sections 28-106.201 and 28-106.301, F.A.C., are enclosed for your reference. A request for hearing must be filed with (received by) the Agency Clerk of the District at the District's Brooksville address within 21 days of receipt of this notice. Receipt is deemed to be the fifth day after the date on which this notice is deposited in the United States mail. Failure to file a request for hearing within this time period shall constitute a waiver of any right you or such person may have to request a hearing under Sections 120,569 and 120,57, F.S. Mediation pursuant to Section 120,573 F.S. to settle an administrative dispute regarding the District's action in this matter is not available prior to the filing of a request for hearing.

Enclosed is a 'Noticing Packet' that provides information regarding District Rule, 40D-1.1010, F.A.C. which addresses the notification of persons having substantial interests that may be affected by the District's action in this matter. The packet contains guidelines on how to provide notice of the District's action, and a notice that you may use.

Please be advised that the Governing Board has formulated a water shortage plan as referenced in Condition 4 of the Standard Water Use Permit Conditions (Exhibit A), and will implement such a plan during periods of water shortage. You will be notified during a declared water shortage of any change in the conditions of your Permit or any suspension of your Permit, or of any restriction on your use of water for the duration of any declared water shortage. Please further note that water conservation is a condition of your Permit and should be practiced at all times.

DOCUMENT HUMBER-DATE

The ID tags for your withdrawals shall be installed by a District representative. This representative will attempt to contact you within 30 days to discuss placement of your tags. If you have any questions or concerns regarding your tags, please contact Mark M. Alford at extension 6110, in the Bartow Regulation Department. If you have any questions or concerns regarding your permit or any other information, please contact this office at extension 4360.

Sincerely,

Paul W. O'Neil, Jr., P.E., Director

Regulation Performance Management Department

PWO:jim

Enclosures: Approved Permit, Rules 28-106:201 and 28-106:301, F.A.C., and Noticing Packet

cc: File of Record

George J. McDonald, P.E., McDonald Group International, Inc.

# SOUTHWEST FLORIDA WATER MANAGEMENT DISTRICT WATER USE GENERAL PERMIT NO. 20013043.000

**EXPIRATION DATE: June 7, 2017** 

PERMIT ISSUE DATE: June 7, 2007

The Permittee is responsible for submitting an application to renew this permit no sooner than one year prior to the expiration date, and no later than the end of the last business day before the expiration date, whether or not the Permittee receives prior notification by mail. Failure to submit a renewal application prior to the expiration date and continuing to withdraw water after the expiration date is a violation of Chapter 373, Florida Statutes, and Chapter 40D-2, Florida Administrative Code, and may result in a monetary penalty and/or loss of the right to use the water. Issuance of a renewal of this permit is contingent upon District approval.

TYPE OF APPLICATION:

New

**GRANTED TO:** 

Cypress Lakes Utilities, Inc. 200 Weathersfield Avenue Alternonte Springs, FL 32714

PROJECT NAME:

Not Specified

**WATER USE CAUTION AREA:** 

N/A

# TOTAL QUANTITIES AUTHORIZED UNDER THIS PERMIT (in gpd)

ANNUAL AVERAGE

331,200 gpd

PEAK MONTH

447,100 gpd

PROPERTY LOCATION: 0.1695 owned and 227 serviced acres in Polk County, approximately 9 miles north of the city of Lakeland and 1 mile south of the intersection of U.S. Highway 98 and Ridge Road.

ABSTRACT: This is a renewal of an expired permit (WUP No.20011531.002) for public supply in northwest Polk County outside of the Southern Water Use Caution Area for a mobile home community. There is a decrease in quantities due to the use of reclaimed water for landscape irrigation, the quantities for two golf course clubhouses and a maintenance building moved to another water use permit and a reduced per capita.

# WATER USE TABLE (in gallons per day)

Use Annual Average Peak Month

Public Supply: 331,200

447,100

# **SERVICE AREA NAME**

Cypress Lakes Utilities, Inc.

**USE TYPE** 

POPULATION SERVED

**PER CAPITA RATE** 

Residential Mobile Home Other Metered Uses

Total Public Supply:

2.184

Gross 118 apd/person

# **WITHDRAWAL POINT QUANTITY TABLE**

Water use from these withdrawal points are restricted to the quantities given below:

PERMITTEE/	DIAM.	TTL./CSD.FT.		GALLONS	PER DAY
DISTRICT	<u>(IN.)</u>	(feet bis)	USE	AVERAGE	PEAK MONTH
1/3	12	563 / 105	В	331,200	447,100
2/6	10	550 / 105	В	331,200	447,100 Wellfield Flexibility

B = Public Supply

District I.D. No. 3 and 6 formerly District I.D. No. 3 and 6 on Water Use Permit No. 20011531,002.

# **WITHDRAWAL POINT LOCATION TABLE**

LATITUDE/LONGITUDE	SECTION/TOWNSHIP/RANGI				
281020.27/815926.42	34/26/23				
281019.80/815927.35	34/26/23				
	281020.27/815926.42				

# SPECIAL CONDITIONS:

All conditions referring to approval by the Regulation Department Director, Resource Regulation, shall refer to the Director, Bartow Regulation Department, Resource Regulation.

 All reports required by the permit shall be submitted to the District on or before the tenth day of the month following data collection and shall be addressed to:

Permit Data Section, Regulation Performance Management Department Southwest Florida Water Management District 2379 Broad Street Brooksville, Florida 34604-6899

Unless otherwise indicated, three copies of each plan or report, with the exception of pumpage, rainfall, evapotranspiration, water level or water quality data which require one copy, are required by the permit.

 The Permittee shall investigate the feasibility of using reclaimed water as a water source and submit a report describing the feasibility to the Permit Data Section, Regulation Performance Management Department, by April 1, 2012. The report shall contain an analysis of reclaimed water sources for the area, including the relative location of these sources to the Permittee's property, the quantity of reclaimed water available, the projected date of availability, costs associated with obtaining the reclaimed water, and an implementation schedule for reuse, if feasible. Infeasibility shall be supported with a detailed explanation.

3. The Permittee shall meter withdrawals from surface waters and/or the ground water resources, and meter readings from each withdrawal facility shall be recorded on a monthly basis within the last week of the month. The meter readings shall be reported to the Data Management Section, Regulation Performance Management Department on or before the tenth day of the following month. District-supplied scanning forms shall be used to submit the meter readings unless another arrangement for submission of this data has been approved by the District. The following withdrawal facilities shall be metered:

Existing permitted withdrawal facilities shall continue to be metered with non-resettable, totalizing flow meters or other flow measuring devices as approved by the Regulation Department Director, District ID Nos. 3 and 6, Permittee ID Nos.1 and 2.

The meters shall adhere to the following descriptions and shall be installed or maintained as follows:

- A. The meters shall be non-resettable, totalizing flow meters that have a totalizer of sufficient magnitude to retain total gallon data for a minimum of the three highest consecutive months permitted quantities. If other measuring devices are proposed, prior to installation, approval shall be obtained in writing from the Regulation Department Director.
- B. The Permittee shall report non-use on all metered standby withdrawal facilities on the scanning form or approved alternative reporting method.
- C. If a metered withdrawal facility is not used during any given month, the meter report shall be submitted to the District indicating the same meter reading as was submitted the previous month.
- D. The flow meters or other approved devices shall have and maintain an accuracy within five parcent of the actual flow as installed.
- E. Accuracy testing requirements:
  - For newly metered withdrawal points, the flow meter installation shall be designed for inline field access for meter accuracy testing.
  - 2. The meter shall be tested for accuracy on-site, as installed, every five years beginning from the date of its installation for new meters or from the date of initial issuance of this permit containing the metering condition with an accuracy test requirement for existing meters.
  - The testing frequency will be decreased if the Permittee demonstrates to the satisfaction of the District that a longer period of time for testing is warranted.
  - 4. The test will be accepted by the District only if performed by a person knowledgeable in the testing equipment used.
  - 5. If the actual flow is found to be greater than 5% different from the measured flow, within 30 days, the Permittee shall have the meter re-calibrated, repaired, or replaced, whichever is necessary. Documentation of the test and a certificate of re-calibration, if applicable, shall be submitted within 30 days of each test or re-calibration.
- F. The meter shall be installed according to the manufacturer's instructions for achieving accurate flow to the specifications above, or it shall be installed in a straight length of pipe where there is at least an upstream length equal to ten (10) times the outside pipe diameter and a downstream length equal to two (2) times the outside pipe diameter. Where there is not at least a length of ten diameters upstream available, flow straightening vanes shall be used in the upstream line.
- G. Broken or malfunctioning meter:
  - If the meter or other flow measuring device malfunctions or breaks, the Permittee shall notify the District within 15 days of discovering the malfunction or breakage.

- The meter must be replaced with a repaired or new meter, subject to the same specifications given above, within 30 days of the discovery.
- 3. If the meter is removed from the withdrawal point for any other reason, it shall be replaced with another meter having the same specifications given above, or the meter shall be reinstalled within 30 days of its removal from the withdrawal. In either event, a fully functioning meter shall not be off the withdrawal point for more than 60 consecutive days.
- H. While the meter is not functioning correctly, the Permittee shall keep track of the total amount of time the withdrawal point was used for each month and multiply those minutes times the pump capacity (in gallons per minute) for total gallons. The estimate of the number of gallons used each month during that period shall be submitted on District scanning forms and noted as estimated per instructions on the form. If the data is submitted by another approved method, the fact that it is estimated must be indicated. The reason for the necessity to estimate pumpage shall be reported with the estimate.
- In the event a new meter is installed to replace a broken meter, it and its installation shall meet the specifications of this condition. The permittee shall notify the District of the replacement with the first submittal of meter readings from the new meter.
- Any wells not in use, and in which pumping equipment is not installed shall be capped or valved in a water tight manner in accordance with Subsection 62-532.500(3)(a)(4), F.A.C.
- 5. The average day, peak monthly, and maximum daily, if applicable, quantities for District 1D Nos.3 and 6. Permittee ID Nos. 1 and 2, shown above in the production withdrawal table are estimates based on historic and/or projected distribution of pumpage, and are for water use inventory and impact analysis purposes. The quantities listed in the table for these Individual sources are not intended to dictate the distribution of pumpage from permitted sources. The Permittee may make adjustments in pumpage distribution as necessary up to 331,200 gallons per day on an average basis, up to 447,100 gallons per day on a peak monthly basis, so long as adverse environmental impacts do not result and other conditions of this Permit are complied with. In all cases, the total average annual daily withdrawal, the total peak monthly daily withdrawal, and the total crop protection daily withdrawal are limited to the quantities set forth above.

#### 6. The Permittee shall:

- A. Incorporate best water management practices, specifically including but not limited to irrigation practices, as recommended for the permitted activities in reports and publications by the IFAS.
- B. Limit daytime irrigation to the greatest extent practicable to reduce losses from evaporation. Daytime irrigation for purposes of system maintenance, control of heat stress, crop protection, plant establishment, or for other reasons which require daytime irrigation are permissible; but should be limited to the minimum amount necessary as indicated by best management practices.
- C. Implement a leak detection and repair program as an element of an ongoing system maintenance program. This program shall include a system-wide inspection at least once per year.
- D. Evaluate the feasibility of improving the efficiency of the current irrigation system or converting to a more efficient system. This condition includes implementation of the improvements or conversion when determined to be operationally and economically feasible.
- Compliance with the allocated standard annual average quantity and drought annual average quantities is based on a rolling 12-month calculation where the current pumpage is added to the pumpage for the previous 11 months, and the total is then divided by the number of days in those 12 months for gallons per day. If the Permittee exceeds the allocated standard annual average quantity or drought annual average quantities during any month, within 30 days the Permittee must submit a report to the District that includes reasons why the allocated quantities were exceeded, efforts already

taken to attempt meeting the allocated quantities, and a plan to bring the permit into compliance, Reports for Permittees not achieving the allocated quantities are subject to District approval. Justification for exceeding the allocated quantities does not constitute a waiver of the District's authority to enforce the terms and conditions of the permit.

- By August 1, 2008, the Permittee shall adopt a water conservation oriented rate structure. The Permittee shall submit a report describing the rate structure and its estimated effectiveness within one year following adoption.
- 9. The Permittee shall read each customer's meter and bill the customer no less frequently than bi-monthly (every other month), and the customer's billing period usage shall be indicated on each bill. In addition, the Permittee shall provide the following information to all water customers at least once each calendar year:
  - A. Rate structure information describing applicable fixed and variable charges rates, minimum quantity charges, block size and pricing, seasonal rates, and applicable months. If billing units are not in gallons, a means to convert the billing units to gallons must be described to the customer with this information.
  - Historical billing period usage averaged over the three previous years for the applicable customer class.
- The Permittee shall adhere to the adjusted gross per capita (AGPC) requirements below:
  - A. The AGPC daily water use rate shall be no greater than 150 gallons per day (gpd) per person. The Permittee shall calculate the AGPC rate as described in the Annual Report Condition on this permit and shall submit the calculations with the Annual Report by April 1 of each year.
  - B. If the AGPC rate is greater than 150 gpd per person, the Permittee shall submit a report that documents why this rate was exceeded, measures previously or currently taken to reduce their AGPC rate, and a plan that describes additional measures and implementation dates for those measures to bring their AGPC rate to or below 150 gpd per person. This report shall be submitted with the Annual Report by April 1 for each year the AGPC rate exceeds 150 gpd per person.

Reports for Permittees not achieving the required adjusted gross per capita rate are subject to District approval. Justification for exceeding the adjusted gross per capita rate does not constitute a waiver of the District's authority to enforce the terms and conditions of the permit.

### STANDARD CONDITIONS:

The Permittee shall comply with the Standard Conditions attached hereto, incorporated herein by reference as Exhibit "A" and made a part hereof.

Authorized Signature

SOUTHWEST FLORIDA WATER MANAGEMENT DISTRICT

This permit, issued under the provision of Chapter 373, Florida Statutes and Florida Administrative Code 40D-2, authorizes the Permittee to withdraw the quantities outlined above, and may require various activities to be performed by the Permittee as described in the permit, including the Special Conditions. This permit does not convey to the Permittee any property rights or privileges other than those specified herein, nor relieve the Permittee from complying with any applicable local government, state, or federal law, rule, or ordinance.

# 400-2 Exhibit "A" WATER USE PERMIT CONDITIONS

#### **STANDARD CONDITIONS**

- If any of the statements in the application and in the supporting data are found to be untrue and inaccurate, or if the Permittee falls to comply with all of the provisions of Chapter 373, F.S., Chapter 40D, or the conditions set forth herein, the Governing Board shall revoke this permit in accordance with Rule 40D-2.341, following notice and hearing.
- This permit is issued based on information provided by the Permittee demonstrating that the use of water is reasonable and beneficial, consistent with the public interest, and will not interfere with any existing legal use of water. If, during the term of the permit, it is determined by the District that the use is not reasonable and beneficial, in the public interest, or does impact an existing legal use of water, the Governing Board shall modify this permit or shall revoke this permit following notice and hearing.
- The Permittee shall not deviate from any of the terms or conditions of this permit without written approval by the District.
- In the event the District declares that a Water Shortage exists pursuant to Chapter 40D-21, the
  District shall alter, modify, or declare inactive all or parts of this permit as necessary to address
  the water shortage.
- The District shall collect water samples from any withdrawal point listed in the permit or shall require the Permittee to submit water samples when the District determines there is a potential for adverse impacts to water quality.
- The Permittee shall provide access to an authorized District representative to enter the property at any reasonable time to inspect the facility and make environmental or hydrologic assessments. The Permittee shall either accompany District staff onto the property or make provision for access onto the property.
- Issuance of this permit does not exempt the Permittee from any other District permitting requirements.
- 8. The Permittee shall cease or reduce surface water withdrawal as directed by the District if water levels in lakes fall below applicable minimum water level established in Chapter 40D-8 or rates of flow in streams fall below the minimum levels established in Chapter 40D-8.
- The Permittee shall cease or reduce withdrawal as directed by the District if water levels in aquifers fall below the minimum levels established by the Governing Board.
- 10. The Permittee shall practice water conservation to increase the efficiency of transport, application, and use, as well as to decrease waste and to minimize runoff from the property. At such time as the Governing Board adopts specific conservation requirements for the Permittee's water use classification, this permit shall be subject to those requirements upon notice and after a reasonable period for compliance.
- 11. The District may establish special regulations for Water Use Caution Areas. At such time as the Governing Board adopts such provisions, this permit shall be subject to them upon notice and after a reasonable period for compliance.

- 12. The Permittee shall mitigate any adverse impact to existing legal uses caused by withdrawals. When adverse impacts occur or are imminent, the District shall require the Permittee to mitigate the impacts. Adverse impacts include:
  - A. A reduction in water levels which impairs the ability of the well to produce water;
  - Significant reduction in levels or flows in water bodies such as lakes, impoundments, watlands, springs, streams or other watercourses; or
  - C. Significant inducement of natural or manmade contaminants into a water supply or into a usable portion of any aquifer water body.
- 13. The Permittee shall mitigate any adverse impact to environmental features or offsite land uses as a result of withdrawals. When adverse impacts occur or are imminent, the District shall require the Permittee to mitigate the impacts. Adverse impacts include:
  - A. Significant reduction in levels or flows in water bodies such as lakes, impoundments, wetlands, springs, streams or other watercourses;
  - B. Sinkholes or subsidence caused by reduction in water levels:
  - C. Damage to crops and other vegetation causing financial harm to the owner; and
  - D. Damage to the habitat of endangered or threatened species.
- 14. When necessary to analyze impacts to the water resource or existing users, the District shall require the Permittee to install flow metering or other measuring devices to record withdrawal quantities and submit the data to the District.
- 15. A District identification tag shall be prominently displayed at each withdrawal point by permanently affixing the tag to the withdrawal facility.
- 16. The Permittee shall notify the District within 30 days of the sale or conveyance of permitted water withdrawal facilities or the land on which the facilities are located.
- All permits issued pursuant to these Rules are contingent upon continued ownership or legal control of all property on which pumps, wells, diversions or other water withdrawal facilities are located.
- 18. The annual average daily withdrawal quantity is determined by calculating the total quantity of water to be withdrawn over a 1-year period, divided by 365 days, which results in a gallons per day (gpd) quantity pursuant to Basis of Review, Section 3.2, Permitted Withdrawal Quantities. This is a running 12-month average, whereby each month the annual average daily quantity is recalculated based on the previous 12-month pumpage.

R. 09/26/2002



# GENERAL WATER USE PERMIT APPLICATION

SOUTHWEST FLORIDA WATER MANAGEMENT DISTRICT

2379 BROAD STREET • BROOKSVILLE, FL 34609-6899 • (352) 796-7211 or FLORIDA WATS 1 (800) 423-1476 (SEE LAST PAGE OF THIS FORM FOR YOUR LOCAL PERMITTING OFFICE)

# USE FOR QUANTITIES OF 100,000 TO 499,999 GALLONS PER DAY

THIS FORM MUST BE COMPLETED FOR ALL APPLICANTS REQUESTING ANNUAL AVERAGE QUANTITIES BETWEEN 100,000 GALLONS PER DAY AND 499,999 GPD. OTHER APPLICANTS MUST COMPLETE THE APPLICATION FORM APPROPRIATE FOR THE PROPOSED WITHDRAWALS. THIS INFORMATION IS REQUESTED IN ACCORDANCE WITH RULES 40D-2.101 AND 40D-2.301, FLORIDA ADMINISTRATIVE CODE.

\*AN ASTERISK IDENTIFIES ITEMS TO BE INDICATED ON SITE MAP; YOU MAY USE THE MAP REQUESTED IN ITEM IV, SECTION B OF THE WUP APPLICATION.

PLEASE SUBMIT TWO COPIES OF THIS APPLICATION ALONG WITH TWO COPIES OF THE APPROPRIATE SUPPLEMENTAL FROM (IF REQUIRED), DRAWINGS, CALCULATIONS, ETC. I. GENERAL INFORMATION 1. Type of Application (Check One): ☐ New ☑ Renewal Modification 2011531.001 2. Water Use Permit Number (If application is for renewal or modification): NOTE: "Applicant" is the name under which the permit will be issued (examples: Robert Jones; Baker Groves, Inc., Acme. Industries, City of Sundale.) All correspondence will be addressed to the applicant unless an alternate contact is requested. NAME TELEPHONE (407) Cypress Lakes Utilities, Inc. 869-1919 **ADDRESS** 200 Weathersfield Avenue COUNTY Polk Altamonte Springs, FL 32714 CITY, STATE, ZIP and a self-control of the control of George McDonald, P.E. NAME COMPANY: McDonald Group International, Inc. 9030 S Brittany Path 637-1652 TELEPHONE ( 352 **ADDRESS** Inverness, FL 34452 CITY, STATE, ZIP geognalagy is contact and a large and a Same as Applicant NAME TELEPHONE ( **ADDRESS** CITY, STATE, ZIP **II. PROPERTY CONTROL** 1. Provide a legal description of the property served by this application. 

Attached 2. This property is: 🖼 Owned by the applicant 🚨 Leased by the applicant 🗖 Applicant has other legal control 3. Leased property: Provide a copy of either (check type of document that is attached): Copy of lease Letter signed by the property owner describing the lease arrangement and the duration of the lease NOTE: Permits will not be issued for a duration longer than the lease, unless the lease is renewable. If renewable, the applicant may be required by Permit Condition to provide a copy of the renewed lease at the appropriate time. The property owner and the lessee must sign this application in Section VII. 4. Other Legal Control: If the applicant has legal control over the property other than a lease agreement, please provide a description on an attached sheet. 

Attached N/A

						III. CEAS	SIFICATION	<b>Y</b>	
<b>SE</b> 1.	An ten	years hei	age quantity nce, or for th	ne remainder	of permit dura	ition, if the ap	plication is fo	or a modification:	mount needed six years and
	6 y	ears:	395,500	(gpd)	10 years:	673,000	(gpd)	Other:	(gpd)
2.		icate the r antity.							for an explanation of this
	6 y	ears:	395,500	(gpd)	10 years:	673,000	(gpd)	Other:	(gpd)
SE	CTIC	ON B - W	ater Use						
3.				er (If applica	tion is for renev	wal or modific	ation):		
4.		olanations	of the use c	lassification	<b>S</b> .				of the <i>Basis of Review</i> for
								Agricultur	e
		ţ	<b>∟</b> Industria	l or Comme	cial 🔲 N	lining or Dew	atering		
5.	Ind	licate the	date on whi	ich the use	of water was in	nitiated or is	proposed fo	r initiation (montl	n/day/year):n/a
6.					any reuse wat Source <u>Cy</u>			reatment Plant	
•					IV. SIT	E/WITHDRA	WAL INFOR	RMATION	
-	-								
		ON A - Ac	_	_1		0		227	
1.	Nui	mber of a	cres Owned	:	; Leased:		_; Serviced		
2.	Des Sec	scribe the	location of th	he property o Township _	contained in thi 26S	s application _, Range	by Section, 1 23E	Fownship, Range _, 1/4 Section	, 1/4 Section: SE
SE	CTIC	)N B - <i>Lo</i>	cation Map	os					
3.	1" = bou the larg	= 2,000'; (o indaries in nearest p je-scale m	c) landmarks n feet; (e) wi roperty bour naps in addit	s such as roa ithdrawal poi ndaries in fed ion to a large	eds and politica nt locations - la et, *(If the witho	al boundaries; abel withdraw drawal points nich includes	(d) property al points, ind are located o all parcels);	y boundaries - inc licate the distance on non-contiguous (f) the area servic	ld have a minimum scale of lude approximate lengths of e from the withdrawal points to s parcels, provide separate ced or irrigated, *(If the area
	* M	ay require	e separate or	r additional n	naps.				
4.	Use	eaMap (ı	not necessa	rily an aerial	) or a sketch of	f the applicant	t's property a	and surrounding a	rea to indicate:
	a.		ells, etc. with						igation wells, public water tions at a greater distance may
	b.	Location	of monitorin	g wells, inclu	iding reference	numbers.			
	C.	Substant	ial off-site dr	rawdown imp		iire additional	aerial covera		m 5, below. cants requirements differ, and
SE	CTIC	N C - Aa	ljacent Pro <sub>l</sub>	perty Owne	ers				
5.	on '	the quanti	ty to be with	drawn and ti	ne table provid	ed below. Yo	u may choos	se a distance fron	nined in this application, based neither your property boundary as to be submitted.
								Contin	n C. Itam E continued on Page 1

Section C, Item 5 continued from Page 2 TABLE 1 - FOR WELL OR MINE PIT WITHDRAWALS OF: Average GPD on OR Maximum GPD During Provide Information on the Following: an Annual Basis Any Single Day More than 99,999 More than 1,000,000 All property owners within 660' of the well, or within 100' but less than but not more than of the property boundary 500,000 gpd 5,000,000 gpd More than 5,000,000 All property owners within 1,320' of the well, or within 200' but not more than of your property boundary 10,000,000 gpd More than 10,000,000 All property owners within 2,640' of the well, or within 400' of your property boundary TABLE 2 - FOR SURFACE WATER WITHDRAWALS: If your withdrawal is from a lake with a surface area of 80 acres or less, list below all riparian owners on the lake or impoundment. If your withdrawal is from a lake larger than 80 acres, list below all riparian owners in either direction 660' from point where applicant's property intersects the shoreline. If your withdrawal is from a stream and if the maximum daily average pumpage is less than 5,000,000 gpd, list below all riparian owners 660' upstream and 1,320' downstream from your property boundaries at the shoreline. If your withdrawal is from a stream and if the maximum daily average pumpage is greater than or equal to 5,000,000 gpd, list below all riparian owners 1,320' upstream and 2,640' downstream from your property boundaries at the shoreline. Mailing Address Cypress Lakes Assoc. Ltd. PO BOX 22550. St Petersburg FL 33716 **SECTION D - Withdrawal Points** Groundwater Withdrawals. Include all wells on property greater than 2 inches in diameter, whether active or inactive, and whether existing or proposed, in the table on the following page: SWFWMD I.D. No. - the withdrawal number assigned by the District, if existing. TABLE LEGEND: Owner I.D. No. - the owner's I.D. number. Construction Date - the approximate date that withdrawal point became operable. Average Withdrawal Rate - the total quantity of water to be withdrawn in one year divided by 365, in gpd. Peak Monthly Withdrawal Rate - the maximum quantity to be withdrawn in a single month, in gpd. Maximum Daily Withdrawal Rate - the maximum quantity to be withdrawn in any single day, in gpd. Standby - refers to status of wells that would not be used unless another well becomes inoperable. Cap - the well is capped.

Meter - refers to whether a flow meter is installed: if several withdrawals are connected to the same meter. (ganged), indicate by placing a letter character (a,,b, etc.) instead of a check mark, linking those interconnected withdrawals by like pharacters.

nected withdrawals by like characters.

**Monitor** - refers to water level or water quality monitors. Indicate the type of monitor by placing an L (Level), Q (Quality), or both in the space provided. The absence of checkmarks or letters indicates active status.

**Mainline Diameter** - refers to the outside diameter of the main discharge pipe. **Proposed** - check if the withdrawal point is proposed rather than existing.

Section D, continued on Page 4

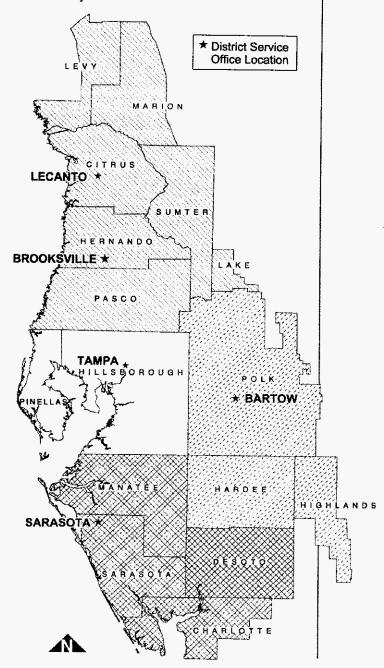
1	, continued from						T 1927				<u></u>				
I.D. No. SWFWMD	I.D. No. Owner	Casing Diameter	Total Depth	Depth Cased	Constr Date	Pump Capacity (gpm)	Average Annual	wal Rate Peak Month	Max Daily		Stdby	т		Pro- posed	Mainline Diameter
3	1	12	563	105	1987	660	395500	673000		<del>                                     </del>			1	<b> </b>	8 in
6	2	10	550	105	1990	700	395500	673000	T	<b>†</b>	1		1		6 in
										$\vdash$				ļ .——	
,															
n/a	Indicate the future				itor wells lis	sted above:									
9.	Surface Water W he name of a lake					drawal sec	tion above	e for expl	anatio	n of	most	tern	ns.	Sourc	e name
15 N-	LD No	Source		Loka	Intoles	Pump [	Withdraw	al Rate	Max	Ste	atus (	_ chec	k)	D	Malakas
I.D. No. SWFWMD	I.D. No. Owner	Sourc Name		Lake Acreage	Intake Diameter		Average Annual	Peak Month	Daily			7		Pro-	Mainline Diameter
	n/a					(Spirit)	Ailluai	MOHU				<b>†</b>			
	,								-		AF				-, ., t=
			·	!				***							
	Other Sources. t annual average					ditional sou		s, treated	wast	e wa	iter e	fflue	nt, e	etc.	
					V. 1141(T)	4013							_		
	e you aware of an ter resources, or	environmen	ital featu			a detailed e	xplanatior	of the in	npact a	and ;					
	Non	e Anticipat	ed 🕢			Ē	xplanatio	1 Attache	d [_]	l					
				٧	I. HYDRO	GEOLOGY									

VII. APP	LICANT CERTIFICATION	
I hereby certify that the information contained herein	is true and accurate and that I have	egal authority to undertake the
activities described herein and execute this application	on.	
	Applicant Signature	Date
I hereby certify that the applicant has sufficient legal	control of the property described in th	ils application.
	Property Owner (if other than app	olicant) Date
APPLICANT CHECK LIST:		
Attachments requested in support of	this application:	
	Atta	nched N/A
1. (Section II-1) Copy of Legal De		
<ol> <li>(Section II-2) Copy of Current L</li> <li>(Section II-3) Description of Oth</li> </ol>		
4. (Section IV-3) Aerial Map		
5. (Section IV-4) Site Map		
<ol> <li>(Section IV-5) Adjacent Propert</li> <li>(Section VI) Hydrologic Informa</li> </ol>	Production of the Contract of	
Appropriate Supplemental Form	The state of the s	ā

# Southwest Florida Water Management District

# **Regulation Service Regions**

District applications for water use, well construction, and environmental resource permits may be submitted to any District Service Office. Permitting evaluation and field services for projects within the designated regions will be conducted by the appropriate service office. In Manatee and Sarasota Counties, well construction permits are issued locally.



Full Permitting Services Available:

BROOKSVILLE SERVICE OFFICE 2379 Broad Street Brooksville, Florida 34604-6899 ADA Representative: Charlotte Booth Phone (352) 796-7211 Toll Free 1-800-423-1476\* Suncom 628-4150

TAMPA SERVICE OFFICE
7601 U.S. Hwy. 301 N.
Tampa, Florida 33637-6759
ADA Representative: Patty McLeod
Phone (813) 985-7481
Toll Free 1-800-836-0797\*
Suncom 578-2070

BARTOW SERVICE OFFICE
170 Century Blvd.
Bartow, Florida 33830-7700
ADA Representative: Sandra McDonald
Phone (863) 534-1448
Toll Free 1-800-492-7862\*
Suncom 572-6200

SARASOTA SERVICE OFFICE
6750 Fruitville Road
Sarasota, Florida 34240-9711
ADA Representative: Bonnie Kasper
Phone (941) 377-3722
Toll Free 1-800-320-3503\*
Suncom 531-6900

Service Office Only: LECANTO SERVICE OFFICE 3600 W. Sovereign Path – Suite 226 Lecanto, Florida 34461-8070 Phone (352) 527-8131 Suncom 667-3271

The District does not discriminate based on disability. Anyone requiring reasonable accommodation as provided for in the ADA should contact the Records and Data Department (352) 796-7211 or 1-800-423-1476 \*; TDD only: 1-800-231-6103.\*



# WATER USE PERMIT APPLICATION SUPPLEMENTAL FORM

SOUTHWEST FLORIDA WATER MANAGEMENT DISTRICT

2379 BROAD STREET • BROOKSVILLE, FL 34609-6899 • (352) 796-7211 or FLORIDA WATS 1 (800) 423-1476

# **PUBLIC SUPPLY**

ANSWER ALL QUESTIONS. IF A QUESTION IS NOT APPLICABLE, ENTER N/A. IF MORE SPACE IS NEEDED, ATTACH ADDITIONAL SHEETS AND REFER TO THE APPLICATION QUESTION NUMBER. PROVIDE DOCUMENTATION AND REFERENCES WHERE APPROPRIATE. IF THERE ARE OTHER USES, COMPLETE THE APPROPRIATE SUPPLEMENTAL FORM (S). THIS INFORMATION IS REQUESTED IN ACCORDANCE WITH RULES 40D-2.101 AND 40D-2.301, FLORIDA ADMINISTRATIVE CODE.

\*AN ASTERISK INDENTIFIES ITEMS TO BE INDICATED ON SITE MAP; YOU MAY USE THE MAP REQUESTED IN ITEM IV, SECTION B OF THE WUP APPLICATION.

PLEASE SUBMIT <u>THREE COPIES</u> OF THIS SUPPLEMENTAL FORM A DRAWINGS, CALCULATIONS, ETC.	LONG WITH YOUR APPLICATION,
I. GENERAL INFORMATIO	N
APPLICANT: Cypress Lakes Utilities, Inc. (Same as shown on WUP application)	WUP No. (If Existing): 2011531.001
II. SITE / FACILITY INFORMA	ATION
SECTION A - Wastewater Treatment  1. Describe existing and proposed wastewater treatment plants and major treat serviced; include DEP rated capacity, potential capacity, disposal area, and me  Wastewater Treatment Plant . 0.240 MGD capacity, FLA013123, reclaimed water	ed effluent transmission lines within the area thod of treatment.
SECTION B - Fire Flow  2. Describe fire flow and standby capacity.  Fire flow capacity is provided by the two operating supply wells.	
SECTION C - Wellfield Operation Schedule 3. Describe the typical wellfield operation schedule. Include in the description th (peaking), stand - by and the well rotation schedule, if any.	
Both wells alternate duty per last permit modification	
SECTION D - Surface Water Management  4. Is a surface water management system proposed? Yes  No  ; Existing it "yes" provide an evaluation of the impact of the proposed withdrawal on the impact of the surface water management system on the withdrawal and water submitted.  Attached  N/A	surface water system, and conversely, the

ECTION A - Annual Average Quantities in gallons p	er aay (gpa)			
	Pre 162.0		Projected 6 Year 6,250	Projected 10 Year 316,250
Residential Single Family Residential Multi-Family			0,230	310,230
Other Metered Uses Other Uses (gpd)	62,12	1 79	,250	79,250
TOTAL AVERAGE WATER USE (GPD)	286,3	35 474	4,750	474,750
ECTION B - Other Uses (Itemized)				
ou must complete this section if the Other Use quantity nees for each component identified below. If the other complete this section but may do so, at your option.	in Section A excee use quantity in Sect	ds 15%. Please <sub>l</sub> ion A is 15% or le	provide calcuess, you are	ulations and refe not required to
Commercial/Industrial non-pocess Commercial/Industrial process	6,0	00	6,000	6,000
Recreation Irrigation Fire Fighting (testing, etc.)	33,	700	33,700	33,700
D. Water Utility Use				
Treatment Losses     Unaccounted Use	22,4	121	39,550	39,550
3. TOTAL OTHER USES (Enter on Line 4, above)				
4. If any of the projected water use will be for irrigation and landscaping), respond to items a through c below you must fill out the Recreational Supplemental Inform a. Type(s) of vegetation to be irrigated general lands b. Area in acres which will be irrigated, for each type c. Type of Irrigation System(s) spray irrigation	<ul> <li>If these quantitie nation form.</li> <li>scaping</li> </ul>	s are greater thar		
I. If any of the projected water use will be for irrigation and landscaping), respond to items a through c below you must fill out the Recreational Supplemental Inform a. Type(s) of vegetation to be irrigatedgeneral lands b. Area in acres which will be irrigated, for each type c. Type of Irrigation System(s)spray irrigation  ECTION D -Seasonal Fluctuations  5. If a significant seasonal and/or tourist population is each	<ul> <li>If these quantitie nation form.</li> <li>scaping of vegetation (inclu</li> </ul>	s are greater thar ide on map) <u>15</u>	100,000 gp	d average annu
4. If any of the projected water use will be for irrigation and landscaping), respond to items a through c below you must fill out the Recreational Supplemental Inform a. Type(s) of vegetation to be irrigatedgeneral lands b. Area in acres which will be irrigated, for each type c. Type of Irrigation System(s)spray irrigation  ECTION D -Seasonal Fluctuations  5. If a significant seasonal and/or tourist population is each	<ul> <li>If these quantitie nation form.</li> <li>scaping of vegetation (inclu</li> </ul>	s are greater thar ide on map) <u>15</u>	100,000 gp	d average annu
4. If any of the projected water use will be for irrigation and landscaping), respond to items a through c below you must fill out the Recreational Supplemental Inform a. Type(s) of vegetation to be irrigatedgeneral lands b. Area in acres which will be irrigated, for each type c. Type of Irrigation System(s)spray irrigation  ECTION D -Seasonal Fluctuations  5. If a significant seasonal and/or tourist population is each seasonal seaso	<ul> <li>If these quantitie nation form.</li> <li>scaping of vegetation (inclu</li> </ul>	s are greater thar ide on map) <u>15</u>	100,000 gp	d average annu
4. If any of the projected water use will be for irrigation and landscaping), respond to items a through c below you must fill out the Recreational Supplemental Inform a. Type(s) of vegetation to be irrigatedgeneral lands b. Area in acres which will be irrigated, for each type c. Type of Irrigation System(s)spray irrigation  ECTION D -Seasonal Fluctuations  5. If a significant seasonal and/or tourist population is each	<ul> <li>If these quantitie nation form.</li> <li>scaping of vegetation (inclu</li> </ul>	s are greater thar ide on map) <u>15</u>	100,000 gp	d average annu
4. If any of the projected water use will be for irrigation and landscaping), respond to items a through c below you must fill out the Recreational Supplemental Informa. Type(s) of vegetation to be irrigated general lands b. Area in acres which will be irrigated, for each type	<ul> <li>If these quantitie nation form.</li> <li>scaping of vegetation (inclu</li> </ul>	s are greater thar ide on map) <u>15</u>	100,000 gp	d average annu
4. If any of the projected water use will be for irrigation and landscaping), respond to items a through c below you must fill out the Recreational Supplemental Inform a. Type(s) of vegetation to be irrigatedgeneral lands b. Area in acres which will be irrigated, for each type c. Type of Irrigation System(s)spray irrigation  ECTION D -Seasonal Fluctuations  5. If a significant seasonal and/or tourist population is e	<ul> <li>If these quantitie nation form.</li> <li>scaping of vegetation (inclu</li> </ul>	s are greater thar ide on map) <u>15</u>	100,000 gp	d average annu
4. If any of the projected water use will be for irrigation and landscaping), respond to items a through c below you must fill out the Recreational Supplemental Inform a. Type(s) of vegetation to be irrigatedgeneral lands b. Area in acres which will be irrigated, for each type c. Type of Irrigation System(s)spray irrigation  ECTION D -Seasonal Fluctuations  5. If a significant seasonal and/or tourist population is e See enclosed report	<ul> <li>If these quantitie nation form.</li> <li>scaping of vegetation (inclu</li> </ul>	s are greater thar ide on map) <u>15</u>	100,000 gp	d average annu
4. If any of the projected water use will be for irrigation and landscaping), respond to items a through c below you must fill out the Recreational Supplemental Inform a. Type(s) of vegetation to be irrigatedgeneral lands b. Area in acres which will be irrigated, for each type c. Type of Irrigation System(s)spray irrigation  ECTION D -Seasonal Fluctuations  5. If a significant seasonal and/or tourist population is e See enclosed report	<ul> <li>If these quantitie nation form.</li> <li>scaping of vegetation (inclu</li> </ul>	s are greater thar ide on map) <u>15</u>	100,000 gp	d average annu
4. If any of the projected water use will be for irrigation and landscaping), respond to items a through c below you must fill out the Recreational Supplemental Inform a. Type(s) of vegetation to be irrigatedgeneral lands b. Area in acres which will be irrigated, for each type c. Type of Irrigation System(s)spray irrigation  ECTION D -Seasonal Fluctuations  5. If a significant seasonal and/or tourist population is e	r. If these quantitie nation form. scaping of vegetation (inclux) of vegetation (inclux) of vegetation described in the control of the contro	s are greater than the ide on map) _15	100,000 gp	pita water use.

IV. DESALINATION/A	AQUIFER STORAGE OR	RECOVERY	
SECTION A - Desalination			
1. If your system includes desalination, indicate the folia. Withdrawal capacity	gpdgpdgpdgpdgpd uter to reject): th thr R.O. permeate: or chlorides that can be eff	ficiently and economic	cally treated using the
SECTION B - Aquifer Storage Recovery			
If Aquifer Storage Recovery is used, describe the op-     n/a	• •	•	• ,
V. LEGAL - INS	STITUTIONAL INFORMA	TION	
If regulated by the Public Service Commission, indicate certificate, provide a copy of the description of the certificate No. PSC-98-0993-FOF-WS Description Description of the certificate No. PSC-98-0993-FOF-WS Description Description 1.	ertificated service area an iption/map attached  psed well or wellfield sites.	d provide a map of th  N/A    If "yes", provide	e certificated area.
	VI. SERVICE		
SECTION A - Wholesale Users:  1. List all wholesale customers served by this applicato the quantity that is supplied by this application.  Customer name and mailing address:	n, and specify the percent	% Quanti	er's total demand and ties (gpd) g. Peak Month
N/A		395500 395500	673000 673000
SECTION B - Distribution, Wholesale and Retail::  2. Population Served 3. Per-capita use (gpd/person) 4. Finished Water Storage Capacity (gallons) 5. Acreage Serviced - Retail 6. Acreage Serviced - Wholesale	Present wholesale N/A	Projected 6 Year	Projected 10 Year
			****

SECTION C - Maps Pertaining to Service (You may use the map requested in Item IV, Section B of the application form, if appropriate)
<ul> <li>7. Provide a map or maps of the area supplied including outlines of the current Service Area(s), Wholesale Area(s), and pro jected Service Area(s) and Wholesale Area(s) for a minimum time equal to the duration of the permit. Indicate locations of the following items on the map(s), as applicable: <ul> <li>a. water withdrawal sites;</li> <li>b. water level and water quality monitoring sites;</li> <li>c. raw water treatment facilities and wastewater disposal or discharge sites;</li> <li>d. major water transmission mains, including existing, planned, and potential intersystem connections;</li> <li>e. wastewater treatment sites and treated wastewater transmission facilities (including major transmission lines and interconnections);</li> <li>f. any proposed construction associated with measures referenced in the required water conservation plan for public supply systems of 500,000 average gpd or greater;</li> <li>g. water storage facilities;</li> <li>h. major landmarks, such as roads, rivers, and lakes.</li> </ul> </li> <li>All maps must include a north arrow and have the scale indicated. A legend must be provided to define any symbols not otherwise identified. If any of the required information is located beyond the limits of the service area map(s), provide additional maps as needed to locate the remaining items. Include a separate map if the withdrawal locations are not contiguous with the area served, or if the well parcels are not on contiguous owned/controlled property. All maps should be of a scale of 1" = 2000' or larger, however other scales may be accepted.</li> </ul>
8. Provide written agreements from all wholesale water purchasers stating that they will abide by the terms and conditions of the permit.  Attached  N/A
9. Provide a letter indicating that the local government has adopted provisions for the enforcement of the Water Conservation Act, Section 553.14, F.S.   Attached   N/A
VII. WATER CONSERVATION
Attach a description of water conservation practices currently employed or planned. If planned, include an estimated time-frame for implementation.  Attached  N/A
WUP-7 Form 46.20-007 (12/89) PAGE 4 OF



Southwest Florida Water Management District

**Bartow Service Office** 170 Century Boulevard Bartow, Florida 33830-7700 (863) 534-1448 or 1-800-492-7862 (FL only)

SUNCOM 572-6200 March 16, 2007

George McDonald, P.E.

THE STATE OF THE S Lecanto Service Office Suite 226

3600 West Sovereign Path Lecanto, Florida 34461-8070 (352) 527-8131 2379 Broad Street, Brooksville, Florida 34604-6899 (352) 796-7211 or 1-800-423-1476 (FL only) SUNCOM 628-4150 TDD only 1-800-231-6103 (FL only)

On the Internet at: WaterMatters.org

Sarasota Service Office 6750 Fruitville Road Sarasota, Florida 34240-9711 (941) 377-3722 or 1-800-320-3503 (FL only) SUNCOM 531-6900

Tampa Service Office 7601 Highway 301 North Tampa, Florida 33637-6759 (813) 985-7481 or 1-800-836-0797 (FL only) SUNCOM 578-2070

Talmadge G. "Jerry" Rice Chair, Pasco

> Judith C. Whitebood Vice Chair, Hernando

> > **Nell Combas** Secretary, Polk

Jennifer E. Closskey Treasurer, Hillsborough

Thomas G. Dabney Sarasota

Heidi B. McCree

Hillsborough Saljie Parks Pineflas

**Todd Pressman** Pinellas

itza Rovira-Forino Hillsborough

Patsy C. Symons DeSoto

David I Moore **Executive Director** 

William S. Blienky General Counsel McDonald Group International, Inc. 9030 South Brittany Path Inverness, FL 34452

Subject: ...

Request for Additional Information

Water Use Permit Application No.: 20013043.000

Project Name:

Not Specified

County:

Polk

Reference:

Chapters 40D-1 and 40D-2, Florida Administrative Code

Dear Mr. McDonald:

The water use permit application you submitted is being reviewed. The additional information listed below is necessary before we can complete our review.

- 1. A permit renewal application was not timely submitted prior to the expiration of Water Use Permit No. 20011531,002 that expired on February 5, 2007. Consequently, a new permit application is necessary for this project, and with requested quantities greater than 100,000 gallons per day (gpd), requires a processing fee of \$250.00. An additional \$65.00 is needed to complete the processing fee. This application will remain incomplete until the District receives the appropriate fee. [40D-2.091, 40D-2.101, and 40D-2.301, Florida Administrative Code (F.A.C.).}
- 2. Please verify the signatory for this permit application. Who signed the application form? Is the individual authorized to sign for Cypress Lakes Utilities? Provide documentation for the individual's authorization to sign on the water use permit application. [40D-2.091, 40D-2.101, and 40D-2.301, F.A.C.I
- 3. Please provide a list of names and complete mailing addresses of all current owners of adjacent properties within 660 feet of the withdrawal points or within 100 feet of the property boundary. [40D-2.091, F.A.C.; 40D-2.101, F.A.C.; 40D-2.301, F.A.C.; 4.1, Basis of Review.1
- 4. Please explain the relationship between Cypress Lakes Utilities, Inc., Cypress Lakes Associates, Ltd., and Cypress Lakes Venture. Cypress Lakes Associates and Cypress Lakes Venture are no longer listed as active corporate entities in the State of Florida. Is there a homeowners association representing the mobile homes or is there a Florida-licensed corporation having ownership of the 227 acre service area? [40D-2.091, F.A.C., 40D-2.101, F.A.C.; 40D-2.301, F.A.C.; 41, Basis of Review]
- 5. Withdrawal quantities are based on documentation supporting a reasonable demand and beneficial use. The per capita daily water use is calculated by adding the quantities for residential use, other metered uses and other uses, then divided by the adjusted population of the service area. The monthly pumpage records and total buildout projections does not support the requested quantities. Please revise the supporting calculations accordingly and also incorporate and verify seasonal population estimates. [40D-2.091, F.A.C., 40D-2.101, F.A.C.; 40D-2.301, F.A.C.; 41, Basis of Review.]

- Please reevaluate the peak month coefficient of 1.7 as it does not correspond with the historical data. Based on the past 5 years of pumpage data the District calculated a 1.35 coefficient. [40D-2.091, F.A.C., 40D-2.101, F.A.C.; 40D-2.301, F.A.C.; 41, Basis of Review]
- Please outline on an aerial map the lawn and landscape areas irrigated by the Utilities. Based on Part III, Section C of the Public Supply Supplemental Form, there are 15 acres of landscaping irrigated by the water supply wells. [40D-2.091, F.A.C., 40D-2.101, F.A.C.; 40D-2.301, F.A.C.; 41, Basis of Review]
- 8. Ground water models were not submitted with the application. Modeling is needed to provide reasonable assurance that the proposed ground-water withdrawals will not cause adverse impacts to existing legal users and adjacent wetland systems. The District recommends using the District Wide Regional Model (DWRM). Each model simulation must be signed and sealed by a Florida licensed professional geologist or professional engineer, and include a hard copy and a CD of the RPT and .GWV files created for each modeling simulation (if the DWRM is used) submitted in support of this application. A narrative explaining the results of each modeling simulation shall be provided which includes a discussion for the surficial aquifer and Upper Floridan aquifer system with respect to any proposed impacts.

Please provide a digital ortho map, for each aquifer simulated, with drawdown contours overlaid for each modeling simulation that includes the location of all the features mentioned above. For the surficial aquifer contours, please begin at 0.1-foot drawdown contour and show 0.1-foot incremental increases. [40D-2.091, F.A.C., 40D-2.101, F.A.C., 40D-2.301, F.A.C.; 41, Basis of Review]

Please ensure that your response is received within 30 days from the date of this letter. The information requested must be delivered to the Bartow Service Office to be considered received within that time-frame. The response must reference the permit application number and include three copies of all requested information. Failure to provide the requested information within 30 days will delay the application's processing and will result in the application being processed for denial.

If the additional information cannot be provided within the stated time period, you may make a written request for a time extension, provided that an acceptable justification for the time extension accompanies the request. The time extension request should be received within 30 days from the date of this letter.

Please contact me at the Bartow Service Office, extension 6102, if you have questions concerning the information requested or the District's procedures.

Sincerely,

Judith A. Richtar, P.G.

Bartow Regulation Department

JAR:kmh

201

File of Record 20013043.000

Patrick C Flynn, Regional Manager, Cypress Lakes Utilities, Inc.

Cashier, Finance Department

M. Balser

GEORGE J. MCDONALD, P.E. 90
WATER, WASTEWATER & ENVIRONMENTAL ENGINEERING

9030 S. BRITTANY PATH INVERNESS FLORIDA 34452 IG TOLL FREE NATIONWIDE: (877) 593-2364 FAX (352)637-3679 VOICE (352) 637-1652 E-MAIL: gmcdonald@mcdonaldgroup.com WEB SITE: www.mcdonaldgroup.com

April 11, 2007

Judy A. Richtar, P.G. Water Use Permitting Southwest Florida Water Management District 2379 Broad Street Brooksville FL 34609-6899

Subject Cypress Lakes Utilities Inc, Water Use Permit Renewal

Dear Ms. Richtar,

In reply to your recent request for additional information, and after discussion and receipt of information from the permittee, the following comments are offered:

1) Permit Application Fee:

Enclosed, please see a check for \$65 additional payment for the application fee.

2) Signatory for the Permit Application

Patrick Flynn signed the application. He is delegated by the Board of Directors of the permittee to sign for the applicant. See enclosed letter of authorization.

3) Adjacent Property Owners

Enclosed, please see a print out from a map from the Polk County Property Appraiser's Office showing the property owned by Cypress Lakes Utilities where the wells are located and also the parcel identifications for the adjacent properties. Attached to this response letter is a list of the apparent property owner's with their addresses as obtained from the property appraiser's office.

Relationship Between Entities

Cypress Lakes Utilities Inc. is the entity that owns the parcel on which the wells are located and is the water supply utility.

You indicated that Cypress Lakes Associates Ltd is not at present an active Florida corporation. Nonetheless, this is the entity, who, according to the Polk County Property Appraiser's office, owns the property surrounding the parcel owned by Cypress Lakes Utilities in the service area. We have no further information regarding the active or inactive status of this corporation.

Cypress Lakes Venture appears to have been the original recipient of the WUP in 1986, We have no further information on this entity except that your letter states it is no longer listed as an active corporation in Florida.

5) and 6) Seasonal Adjustments to Population Estimates, Gallons Per Capita and Maximum Month Projected Demand

Reviewing the last water use permit renewal package, it appears that the year round population was estimated based on assuming 35% year round occupancy, and assuming the seasonal population was there 6 months out of the year.

In 2006, there were 1280 homes served by the utility. We have assumed a population of 2.25 persons per home for a total of 2880 persons. Using the assumption of 35% year round occupancy there are 1008 year round residents. The weighted monthly average of these figures yields an adjusted annualized population of 2448 persons. [(12 mos x 1008 residents + 6 mos x 2880 residents)/12 mos].

For build out, there are expected to be 1,667 homes. Using 2.25 persons per home there could be 3751 persons but continuing with the assumption of 35% year round occupancy there would be 1313 year round residents. The weighted monthly average of these figures yields an adjusted annualized future population of 3,118 persons.

Making the same seasonal adjustment for all years between 2001 and 2006, it can be seen that the adjusted per capita usage varies from 36 to 72 GPCD. For making future projections, a value of 70 GPCD is judged reasonable.

With respect to maximum month to annual average ratios, the data used in the report came from MOR data from the Florida Department of Environmental Protection. On page 8 of the supplemental report there was a detailed table indicating the maximum month demand and the annual average demand for each year going back to 1999. The years with high maximum month to annual average days were 1999 (3.06), 2000 (1.83), and 2002 (1.67). The value you mentioned in your letter of 1.35 appears to mostly closely come from the last three years of data.

#### The Basis of Review Manual states:

The Peak Month Quantity is determined by identifying average monthly use (in gpd) from pumpage records for each calendar month for a period **not to exceed the preceding 5 years**. The 31 consecutive days or the month with the greatest pumpage in each year is determined and identified as the peak month quantity (in gpd). The peak month quantity is then divided by the recorded annual average daily withdrawal quantity for that year. This division results in the peak month coefficient. The most appropriate peak month coefficient, based on the years reviewed, is then used as a multiplier to determine proposed peak month withdrawal.

Based therefore on the FDEP MOR data, and using the data 2001 to 2006, it appears to me that 1.67 is the appropriate peak month factor to use.

After making all of these adjustments, I have redone the calculation table provided in the report, and have attached a copy.

Future projected requirements are 0.223 MGD annual average and 0.373 MGD maximum month.

April 12, 2007 Cypress Lakes Page Three

7) Location of 15 acres of Landscape Irrigation

The permittee will provide under separate cover an aerial map showing the location of the 15 acres that is irrigated.

8) Groundwater Model

The permittee takes exception to your request for the permittee to provide a groundwater model for the following reasons:

- No increase in permitted capacity is requested over the previous permit; with no increase in permitted demand, there would be no increase in previously permitted impact; and
- b) It appears from the public record of the last permit renewal, the District had a model performed, I can't tell if it was done by the water management district or by others. The title indicates that it was the Jacob-Hantush Steady State Ground Water Flow Model, Robert G. Perry, Water Use Permitting, Brooksville Permitting Department.

I trust this information will be sufficient, please contact me if any questions.

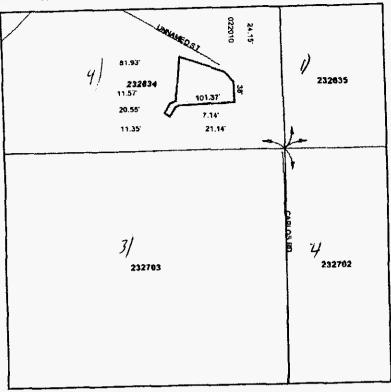
Sincerely, McDONALD GROUP INTERNATIONAL, INC...

George J. McDonald, P.E.

Cc Mike Wilson

# **Polk County Property Appraiser**

Internet Mapping



DISCLAIMER: All maps are worksheets used for illustrative purposes only. They are not surveys. The information is provided "as is."

## Parcel Info

Parcel ID: 232634000000022010

Owner 1: CYPRESS LAKES

UTILITIES INC

Legal WATER TREATMENT Desc: FACILITY DESC AS

COMM AT SE COR

OF

SEC 34 RUN W 208.28 FT N 62.58 FT TO POB N 55 DEG 35' 25" W 11.35 FT N 30 DEG 08' 37" E

20.55 FT N

68 DEG 53' 05" E 11.57 FT N 04 DEG 48' 35" E 81.93 FT S 70 DEG 40' 59" E 87.15 FT S 41 DEG

58' 43" E

24.15 FT S 01 DEG 32' 04" E 38 FT S 87

DEG 41' 13" W 101.37 FT S 70

DEG 00' 08" W 7.14 FT S 34 DEG

02' 09" W 21.14 FT

TO POB

Property (DOR)

9670 (Sewage/Borrow

Pits/Spray Fields)

Use Code:

Acreage: 0.17 Acres

#### **Value Summary**

Value Name	Price
Building Value	\$0
Extra Feature Value	\$0
Land Value (Market)	\$100
Just Market Value	\$100
Assessed Value	\$100
Exempt Value	\$0

# **Adjacent Property Owners**

According to Polk County Property Appraiser's Maps:

1) North East of Property Owner by Cypress Lakes Utilities Inc.

PRIME HOMES AT THE ESTATES OF PORTOFINO 21218 SAINT ANDREWS BLVD BOCA RATON FL33433-2449

2) South East of Property Owned by Cypress Lakes Utilities, Inc.

PRIME HOMES AT THE ESTATES OF PORTOFINO 21218 SAINT ANDREWS BLVD BOCA RATON FL 33433-2449

3) South and West of the Property Owned by Cypress Lakes Utilities, Inc.

CASH JUDITH H 9215 MAX CASH RD LAKELAND, FL 33810-1480

4) To West, North and Surrounding Property Owned by Cypress Lakes Utilities;

CYPRESS LAKES ASSOC LTD 10000 US HIGHWAY 98 LAKELAND, FL 33810

										35% year	Annual	
	Annual	Max	Ratio	•		Unaccounted	Residential	Number of		Round	Adjusted	Demand/Pers
Year	Average	Month	MM/ADF	Commercial	Irrigation	@ 10%	Use	Homes	Population	Population	Population	on
1999	251336	768000	3.06	6000	33700	25134	186503	936	2106	737	1790	104
2000	120209	220258	1.83	6000	33700	12021	68488	984	2214	<i>7</i> 75	1882	36
2001	201191	246100	1.22	6000	33700	20119	141372	1032	2322	813	1974	72
2002	201077	335000	1.67	6000	33700	20108	141269	1081	2432	851	2067	68
2003	165977	211000	1.27	6000	33700	16598	109680	1128	2538	888	2157	51
2004	183587	225000	1.23	6000	33700	18359	125529	1177	2648	927	2251	56
2005	177676	225000	1.27	6000	33700	17768	120208	1225	2756	965	2343	51
2006	224215	293667	1.31	6000	33700	22421	162093	1280	2880	1008	2448	66
2007	178723	244851	1.37	6000	33700	17872	121151	1335	3004	1051	2553	70
2008	186220	268157	1.44	6000	33700	18622	127898	1391	3130	1095	2660	70
2009	193583	289407	1.50	6000	33700	19358	134525	1446	3254	1139	2765	70
2010	200946	311467	1.55	6000	33700	20095	141152	1501	3377	1182	2871	70
2011	208443	348100	1.67	6000	33700	20844	147899	1557	3503	1226	2978	70
2012	215940	360620	1.67	6000	33700	21594	154646	1613	3629	1270	3085	70
2013	223170	372693	1.67	6000	33700	22317	161153	1667	3751	1313	3188	70
2014	223170	372693	1.67	6000	33700	22317	161153	1667	3751	1313	3188	70
2015	223170	372693	1.67	6000	33700	22317	161153	1667	3 <b>75</b> i	1313	3188	70
2016	223170	372693	1.67	6000	33700	22317	161153	1667	3751	1313	3188	70
2017	223170	372693	1.67	6000	33700	22317	161153	1667	3751	1313	3188	70
2018	223170	372693	1.67	6000	33700	22317	161153	1667	3751	1313	3188	70
2019	223170	372693	1.67	6000	33700	22317	161153	1667	3751	1313	3188	70
2020	223170	372693	1.67	6000	33700	22317	161153	1667	3751	1313	3188	<b>7</b> 0
2021	223170	372693	1.67	6000	33700	22317	161153	1667	3751	1313	3188	70

#### DELEGATION OF AUTHORITY

# Cypress Lakes Utilities, Inc.

Pursuant to the Articles of Incorporation of the Company, the undersigned Chairman and Chief Executive Officer of the Company hereby delegates to Patrick Flynn (*Delegate*) the right, power and authority to perform the following actions on behalf of the Company:

- 1. To apply for and negotiate with any governmental regulatory agency with regard to certificates of authority, permits, licenses and other matters regulated by such agency relating to the business and operations of the Company (*Regulated Matters*);
- 2. To execute and deliver, in the form acceptable to the Delegate, any application or agreements relating to the Regulated Matters;
- 3.. Any and all other documents and instruments necessary to complete the foregoing transactions.

This Delegation will automatically terminate on the earlier to occur of the election of the Delegate as an officer of the Company, or the termination of the employment of the Delegate.

Signed this 1st day of July, 2003.

James Camaren, Chairman and

Chief Executive Officer

# Water Use Permit Application

Supplemental Engineering Report Cypress Lakes Utilities, Inc. Water Use Permit 2011531.001

JANUARY 2007
PREPARED FOR CYPRESS LAKES UTILITIES INC. BY



McDonald Group International, Inc.

C.A.-0007580

# **Table of Contents**

Introduction	
Gener	al
Autho	rization 1
Inform	nation Sources Used
Locat	ion Map
USGS	Map 3
Servio	e Area Map
Servi	e Area and Facility History5
Existi	ng Vegetative Cover
Aquif	er5
Historical Wa	tter Usage and Per Capita Consumption
	Total Historical Demand
	Non Residential Water Uses
	Population and Per Capita Usage
Projected Wa	ter Demand9
Existing Wate	er Supply and Wastewater Treatment Systems
	Water Plant
	Wellfield
	Wastewater Plant
	Water Conservation Plan
	Goals and Evaluation Criteria
	Institutional Limitations
	Metering
	Reuse
	Conservation Activities
	Consumer Information
	Timetable for Implementation
Apper	ndix
	Water Use Raw Data

# Introduction

# General

The purpose of this report is to provide supplemental engineering data in support of the Cypress Lakes Utilities, Inc. application to renew its current water use permit, which expires February 5, 2007...

The scope of this report includes:

- a review of the existing service area
- an analysis of current usage and per capita consumption
- reviews information pertaining to the existing water supply and wastewater treatment facilities
- Project future demands based on historic per capita usage

Cypress Lakes Utilities, Inc. is located west of US 98 in Polk County, and approximately five miles north of Lakeland.

A location map (street and USGS) is shown on the following page.

The current permit provides an allocation of 395,000 gallons per day annual average and 673,000 gallons per day in the peak month. Water is supplied from two wells which alternate duty.

The current permit also provides irrigation of 15 acres at 30.2 inches per year.

Cypress Lakes Utilities owns 0.17 acres for the water supply facility, but does not own the 227 acre service area.

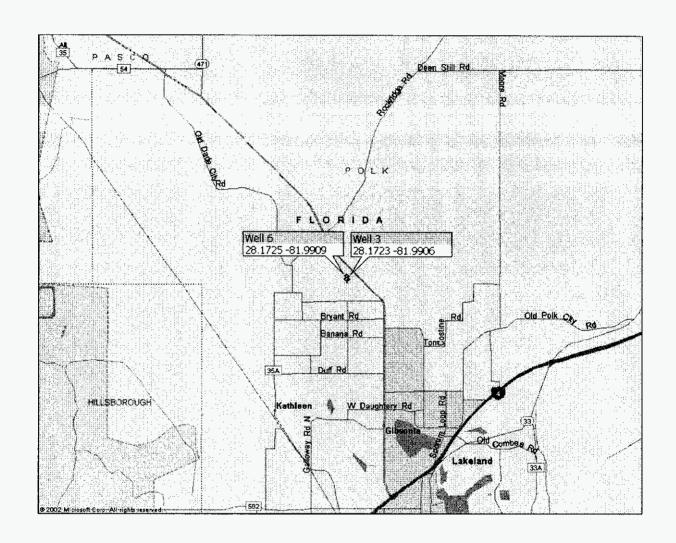
# Authorization

This report has been prepared by McDonald Group International, Inc., George J. McDonald, P.E., as authorized by Cypress Lakes Utilities, Inc.

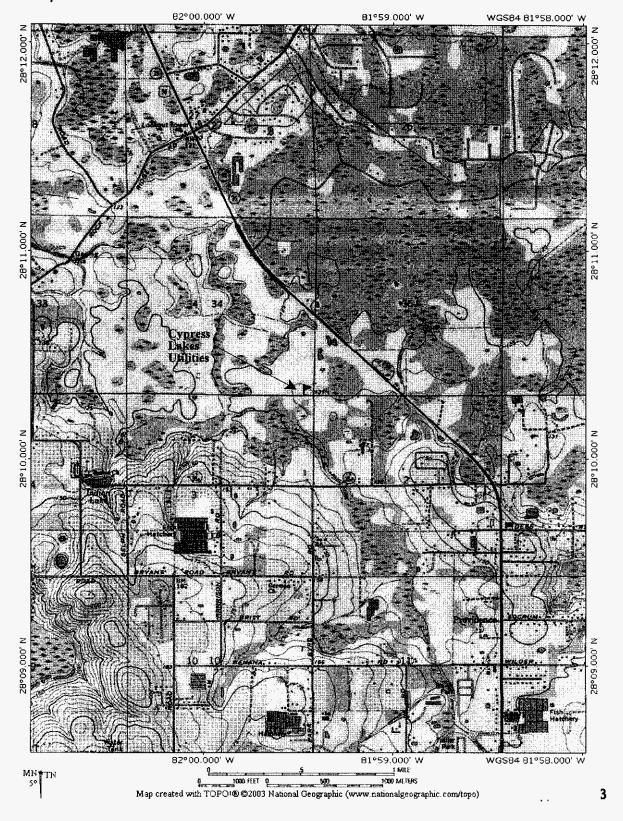
# Information Sources Used

This report has been compiled from information provided by representatives of Cypress Lakes Utilities Inc. and as found in public records. The accuracy of the information and conclusions contained in this report relies on these sources.

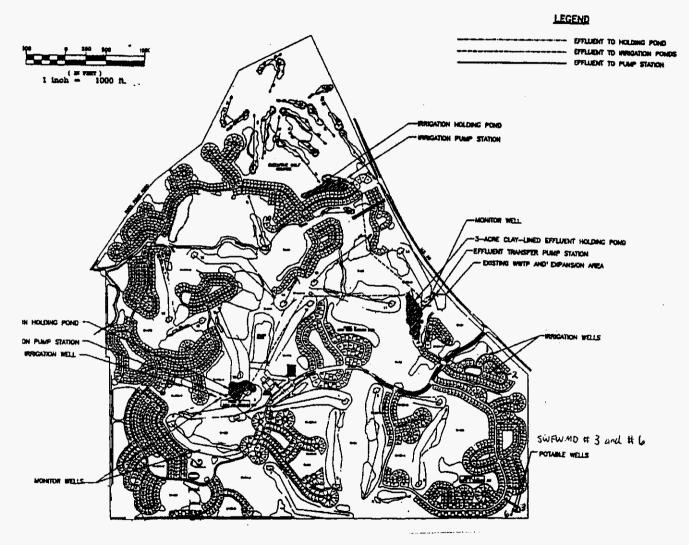
# Location Map



# **USGS Map**



# Service Area Map



Water Use Permit Application 4

### **Service Area and Facility History**

Cypress Lakes is a mobile home community located to the north of Lakeland just west of US 98. Cypress Lakes Utilities Inc. serves this development. There are approximately 1280 mobile homes served by the utility at present. At buildout, the community will have 1,667 mobile homes.

There are four known water supply wells associated with the Cypress Lakes community. Two wells are irrigation only and are 4" diameter. They are not owned by the permittee nor are they part of this water use permit renewal application. The other two water supply wells are larger diameter, are owned and operated by Cypress Lakes Utilities, and are part of this application.

Cypress Lakes Utilities also operates a wastewater treatment plant which produces reclaimed water for use on the golf course at Cypress Lakes.

Water uses requested under this application include public supply of drinking water for residential demand, some incidental landscaping irrigation, and other uses.

#### **Existing Vegetative Cover**

The development of the community has long since altered the vegetative characteristics of the land. There are developed resort areas, single family home sites, roadways, utilities, all within the boundaries of the community.

#### Aquifer

The project utilizes water from the Floridan aguifer system.

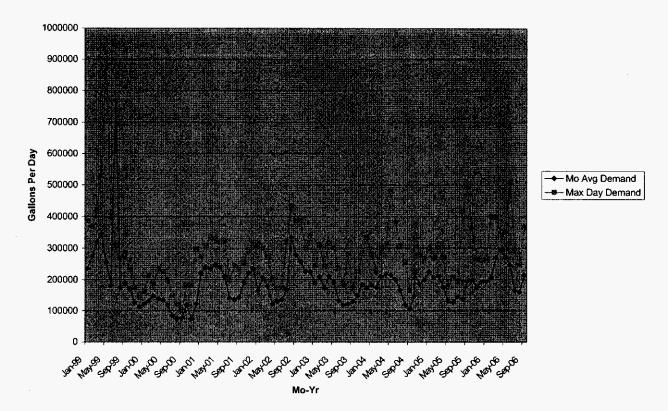
# **Historical Water Usage and Per Capita Consumption**

#### **Total Historical Demand**

Historical water usage information was obtained from the monthly operating reports filed with the Florida Department of Environmental Protection. These are equal to the amount of water pumped out of the ground as the only treatment is by chlorination.

The average daily consumption for each month from 1999 to the present was tracked. The historical record is shown in the figure below:

#### Historical Water Demand



As can be seen there is some seasonal variation in consumption during the course of each year.

Viewed by year, the historical demand has been as follows:

### 900000 800000 700000 600000 **Gallons Per Day** 500000 Max Month Annual Average 400000 300000 200000 100000 0 2004 2005 2006 2000 2001 2002 2003 1999

#### **Annual Demand**

#### Non Residential Water Uses

Non residential water use falls in three main categories: commercial use, irrigation, and unaccounted for use.

Year

Based on a review of prior year data, the commercial use is associated with the operation of the community sales offices and appears to be 6000 gallons per day on average.

Incidental aesthetic landscape irrigation uses account for 33,700 gallons per day. This is based on information found in the SWFWMD's files for this permit indicating a maximum of 15 acres irrigated at 30.2 inches per year.

Unaccounted for use is assumed to be 10% of the total water produced.

The only treatment provided by the existing water plant is chlorination. There is no filtration or other process that generates a waste stream. As a consequence, in plant water usage is negligible

### **Population and Per Capita Usage**

In 1999, there were 936 homes served by the utility. In 2006, there were reported 1280 homes served. There is a maximum of 1667 homes at build-out.

Occupancy of each unit has been assumed, based on a review of documentation found in the water management district's files, of 2.25 persons per mobile home unit.

Per capita usage is considered residential usage divided by the estimated population.

Residential usage is taken as total water produced less non residential usage as described above.

Based on this, the historical record indicates per capita usage has been as follows:

	Annual	Max	Ratio			Unaccounted	Residential	Number of		Demand/Pers
Year	Average	Month	MM/ADF	Commercial	Irrigation	@ 10%	Use	Homes	Population	on
1999	251336	768000	3.06	6000	33700	25134	186503	936	2106	89
2000	120209	220258	1.83	6000	33700	12021	68488	984	2213	31
2001	201191	246100	1.22	6000	33700	20119	141372	1032	2322	61
2002	201077	335000	1.67	6000	33700	20108	141269	1081	2431	58
2003	165977	211000	1.27	6000	33700	16598	109680	1128	2538	43
2004	183587	225000	1.23	6000	33700	18359	125529	1177	2647	47
2005	177676	225000	1.27	6000	33700	17768	120208	1225	2756	44
2006	224215	293667	1.31	6000	33700	22421	162093	1280	2880	56

## **Projected Water Demand**

The current permit provides an allocation of 395,000 gallons per day annual average and 673,000 gallons per day in the peak month.

No change in this allocation is proposed.

The ratio of the peak month to the annual average has varied from 1.22 to 3.06 since 1999. Maintaining the current allocation results in a ratio of 1.7

The per capita usage has varied from 43 gallons per day per capita to 89 gallons per day per capita.

At buildout there would be 1667 mobile homes, or a total of an 3,571 persons.

Future residential demand would be the total allocation (395,500 gpd) less commercial usage (6000 gpd), less aesthetic irrigation use (33,700 gpd) less unaccounted for usage (39,550 gpd). Residential demand would thus be 316,250 gpd.

Per capita usage would therefore be 84 gallons per day, which is both a reasonable figure as well as a figure that is close to the historical high for the period reviewed.

It is assumed that buildout will be reached within six years.

Looking therefore at both past as well as future demand, the following is seen:

	Annual	Max	Ratio			Unaccounted	Residential	Number of		Demand/Pers
Year	Average	Month	MM/ADF	Commercial	Irrigation	@ 10%	Use	Homes	Population	on
1999	251336	768000	3.06	6000	33700	25134	186503	936	2106	89
2000	120209	220258	1.83	6000	33700	12021	68488	984	2214	31
2001	201191	246100	1.22	6000	33700	20119	141372	1032	2322	61
2002	201077	335000	1.67	6000	33700	20108	141269	1081	2432	58
2003	165977	211000	1.27	6000	33700	16598	109680	1128	2538	43
2004	183587	225000	1.23	6000	33700	18359	125529	1177	2648	47
2005	177676	225000	1.27	6000	33700	17768	120208	1225	2756	44
2006	224215	293667	1.31	6000	33700	22421	162093	1280	2880	56
2007	252477	345893	1.37	6000	33700	25248	187529	1335	3004	62
2008	276076	397549	1.44	6000	33700	27608	208768	1391	3130	67
2009	300032	446421	1.49	6000	33700	30003	230329	1446	3254	71
2010	323989	497589	1.54	6000	33700	32399	251890	1501	3377	75
2011	347587	500526	1.44	6000	33700	34759	273129	1557	3503	78
2012	371544	583629	1.57	6000	33700	37154	294689	1613	3629	81
2013	395500	673000	1.70	6000	33700	39550	316250	1667	3751	84
2014	395500	673000	1.70	6000	33700	39550	316250	1667	3751	84
2015	395500	673000	1.70	6000	33700	39550	316250	1667	3751	84
2016	395500	673000	1.70	6000	33700	39550	316250	1667	3751	84
2017	395500	673000	1.70	6000	33700	39550	316250	1667	3751	84
2018	395500	673000	1.70	6000	33700	39550	316250	1667	3751	84
2019	395500	673000	1.70	6000	33700	39550	316250	1667	3751	84
2020	395500	673000	1.70	6000	33700	39550	316250	1667	3751	84
2021	395500	673000	1.70	6000	33700	39550	316250	1667	3751	84

# **Existing Water Supply and Wastewater Treatment Systems**

#### **Water Plant**

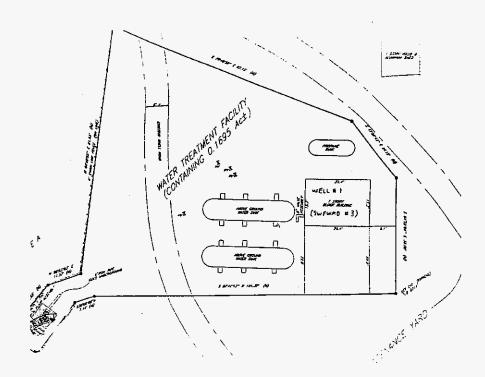
The existing water supply system consists of two wells which pump to a pair of hydropneumatic tanks. These tanks maintain system pressure when the pumps are not operating. The only treatment provided is chlorination. A sketch of the well site appears below.

#### Wellfield

There are presently two wells. These are fairly deep wells, one 12", and one 10" pulling from the Floridan aquifer. The wells are respectively 563 feet deep and 550 feet deep.

An aerial photo map shows the resort area and well field and accompanies this application

The two wells in the wellfield are intended to be operated in a lead and lag mode, with each well alternating lead duty.



#### **Wastewater Plant**

Cypress Lakes Utilities, Inc. owns a wastewater treatment plant at Cypress Lakes and which provides treatment of sewage from Cypress Lakes..

This facility is considered a Class I reliable treatment plant, providing disinfection, secondary treatment and filtration.

Reclaimed water is reused on the golf course at Cypress Lakes.

#### Water Conservation Plan

This water conservation statement is submitted in accordance with Water Use Permit application information requirements in support of this water use permit renewal application. A more detailed conservation plan accompanies this report.

What follows is a general outline of the plan.

Cypress Lakes Utilities Inc. proposes the following policies and practices as their an-going water conservation program:

#### Goals and Evaluation Criteria

It will be the goal of the Cypress Lakes Utilities to keep per capita consumption of finished drinking water used for domestic consumption below 100 gpd

In addition, it will be a goal to keep leakage/unaccounted for losses within the system to less than 10%.

#### Institutional Limitations

Cypress Lakes Utilites Inc is a utility regulated by the Public Services Commission (PSC).

Cypress Lakes Utilites will stay current with regulations promulgated by the SFWMD related to water use and water conservation

#### Metering

Meters have been installed throughout the service area and users are charged based on usage. Meters are periodically checked for accuracy.

#### Reuse

Reclaimed water from the wastewater treatment plant will continue to reused on the golf course.

#### **Conservation Activities**

The measurable criteria that were considered in selecting which activities were deemed most suitable for developing a conservation plan are current usage and per capita consumption. Suitable activities to work towards those goals include distribution of information to staff and consumers, leak detetection, and implementation of applicable regulatory requirements.

#### Consumer Information

Consumer Information distribution is a relatively low cost method that the Utility will use to maintain low per capita water consumption.

Messages and memoranda will periodically be printed to advise staff and consumers of activities they can do to conserve water. Examples are:

- Report leaks
- use landscaping with minimal irrigation requirements (xeriscaping).

- replace fixtures as appropriate with low flow devices
- comply with all regulatory directives concerning lawn watering restrictions, car washing, etc.

#### **Leak Detection and Maintenance**

Cypress Lakes Utilities Inc. has an on-going program to annually inspect and repair leaks.

The permittee will continue to repair system leaks on an as-needed basis.

### Timetable for Implementation

Leak detection, maintenance, and staff/consumer education are on going activities.

# Appendix

Water Us	se Rav	พ Da	ta
Mo-Y	r N	1onth	Ave

	Month Average	Max Day
Jan-99	234903	387000
Feb-99	273429	371000
Mar-99	318903	420000
Apr-99	344500	531000
May-99	255677	923000
Jun-99	182467	400000
Jul-99	768000	310000
Aug-99	174710	268000
Sep-99	187433	288000
Oct-99	169761	233000
Nov-99	125267	176000
Dec-99	111000	144000
Jan-00	121323	163000
Feb-00	131172	215000
Mar-00	147355	187000
Арг-00	137733	235000
May-00	134968	227000

Mo-Yr	Month Average	Max Da
Jun-00	117833	197000
Jul-00	85742	148000
Aug-00	74677	122000
Sep-00	76333	102000
Oct-00	118839	183000
Nov-00	75066	180000
Dec-00	121419	299000
Jan-01	220258	276000
Feb-01	239571	309000
Mar-01	234161	334000
Арт-01	246100	331000
May-01	237677	321000
Jun-01	209166	325000
Jul-01	140550	197000
Aug-01	135000	245000
Sep-01	142000	234000
Oct-01	192000	254000

Mo-Yr	Month Average	Max Da
Nov-01	220000	296000
Dec-01	234000	311000
Jan-02	165000	313000
Feb-02	206000	300000
Mar-02	179000	273000
Apr-02	121000	204000
May-02	130000	173000
Jun-02	136000	177000
Jul-02	168000	321000
Aug-02	335000	435000
Sep-02	279000	387000
Oct-02	257000	389000
Nov-02	226000	301000
Dec-02	224000	342000
Jan-03	188000	246000
Feb-03	209000	312000
Mar-03	172000	243000

Mo-Yr	Month Average	Max Da
Apr-03	211000	317000
May-03	189633	302000
Jun-03	132700	236000
Jul-03	117774	186000
Aug-03	121000	284000
Sep-03	129000	174000
Oct-03	149000	227000
Nov-03	183600	285000
Dec-03	173000	336000
Jan-04	182000	281000
Feb-04	174844	228000
Mar-04	209000	301000
Apr-04	218000	316000
May-04	215000	482000
Jun-04	200000	380000
Jul-04	166000	310000
Aug-04	119000	258000

Mo-Yr	Month Average	Max Day
Sep-04	106000	165000
Oct-04	147600	228000
Oct-04	222000	375000
Nov-04	186000	279000
Dec-04	198193	269000
Jan-05	225000	300000
Feb-05	207000	270000
Mar-05	211333	303000
Apr-05	175129	274000
May-05	131400	176000
Jun-05	126935	205500
Jul-05	144970	196000
Aug-05	137166	417000
Sep-05	194000	492000
Oct-05	197400	363000
Nov-05	175000	266000
Dec-05	192226	264000

Mo-Yr	Month Average	Max Day
Jan-06	192226	264000
Feb-06	206250	400000
Mar-06	268774	399000
Apr-06	293667	344000
May-06	271016	351000
Jun-06	247000	509000
Jul-06	164000	292000
Aug-06	160000	248000
Sep-06	215000	369000

#### Item II - 1

#### Legal Description of Property

#### Parcel 1: Water Treatment Facility

A parcel of land lying in Section 34, Township 26 South, Range 23 East, Polk County, Florida being more particularly described as follows:

Commence at the Southeast corner of said Section 34, thence South 89 deg. 22'28" West, along the South line of said Section 34, for 208.28 feet; thence North 00 deg. 37'32" West, leaving the South line of said Section 34, for 62.58 feet to the Point of Beginning; thence North 55 deg. 35'25" West, for 11.35 feet; thence North 30 deg. 08'37" East for 20.55 feet; thence North 68 deg. 53'05" East, for 11.57 feet; thence North 04 deg. 48'35" East, for 81.93 feet; thence South 70 deg. 40'59" East, for 87.15 feet; thence South 41 deg. 58'43" East, for 24.15 feet; thence South 01 deg. 32'04" East for 38.00 feet; thence South 87 deg. 41'13" West for 101.37 feet; thence South 70 deg. 00'08" West for 7.14 feet; thence South 34 deg. 02'09" West for 21.14 feet to the Point of Beginning.

ISTR # 98169268
OR BK 04130 PG 0287
REDIRORD 11/13/98 07:13 PM
RILLIAND N. MEISS CLERK OF COURT
POLK CHINTY
DEC TAX PD(F.S. 201.02)
DEPUTY CLERK S Netzel

PREPARED BY AND RETURN TO: ROGER A. LARSON, ESQUIRE JOHNSON, BLAKELY, POPE, BOKOR, RUPPEL & BURNS, P.A. 911 CHESTNUT STREET CLEARWATER, FL 33756

STATUTORY WARRANTY DEED

THIS INDENTURE, is made on an aday of the partnership, whose address is 11300 4th Street North, Suite 200, St. Petersburg, Florida 33716 ("Grantor"), and CYPRESS LAKES UTILITIES, INC., a Florida corporation, whose address is 200 Weathersfield Avenue, Altamonte Springs, Florida 32714 ("Grantee").

#### WITNESSETH:

Grantor, for and in consideration of Ten Dollars (\$10.00) and other good and valuable consideration to Grantor in hand paid by Grantee, the receipt and sufficiency of which are hereby acknowledged, has granted, bargained and sold to Grantee, and Grantee's heirs, successors and assigns forever, the following described land, situated in Polk County, Florida:

LEGAL DESCRIPTION - SEE EXHIBIT "A" ATTACHED HERETO AND INCORPORATED HEREIN.

THIS CONVEYANCE IS SUBJECT TO THE EXCEPTIONS TO TITLE SET FORTH ON **EXHIBIT "B"** ATTACHED HERETO AND INCORPORATED HEREIN.

SUBJECT to applicable land use and zoning restrictions and to easements, reservations and restrictions of record, if any, which are specifically not reimposed or extended hereby, and to taxes for the year 1998 and subsequent years.

Grantor does hereby fully warrant the title to said land and will defend the same against the lawful claims of all persons whomsoever

JOHNSON BLAKELY BOPE RUPPELL BURNS ROGER A LARSON ESQUIRE 911 CHESTNUT ST P () BOX 1368

CLEARWATER, EL 33757-1368

POL A BK 04130 PG 0288



The tax parcel number for the aforedescribed property is as to Parcel 1: 342623-000000-01202; and as to Parcel 2: 342623-000000-014010, tax identification number for the Grantee is 59-3530354.

IN WITNESS WHEREOF, Grantor has hereunto set Grantor's hand and seal the day and year first above written.

Name:

Signed, sealed and delivered in the presence of:

CYPRESS LAKES ASSOCIATES, LTD., a Florida limited partnership

By: Community Investment Corporation General Partner

STEVEN SEMBLER

Abriction D. Rugal
Print pame

Print name

(Corporate Seal)

V. نب President

STATE OF FLORIDA )
COUNTY OF Line )

The foregoing instrument was acknowledged before me this 7 day of 1998, by M. Struck Scooks, as President of Community Investment Corporation, General Partner of CYPRESS LAKES ASSOCIATES\_LID., a Florida limited partnership, on behalf of the partnership. (He) [She] [is personally known to me] [has produced \_\_\_\_\_\_\_\_\_ as identification].


09/29/98 10:14 AM d-1

#0164077.01/mme

Notary Public

Print name Loura L. Raigoza

My commission expires:



`, `

#### EXHIBIT "A"



#### Parcel 1: Water Treatment Facility

A parcel of land lying in Section 34, Township 26 South, Range 23 East, Polk County, Florida being more particularly described as follows:

Commonce at the Southeast corner of said Section 34, thence south 89 deg. 22'28" West, along the South line of said Section 34, for 208.28 feet; thence North 00 deg. 37'32" West, leaving the South line of said Section 34, for 62.58 feet to the Point of Beginning; thence North 55 deg. 35'25" West, for 11.35 feet; thence North 30 deg. 08'37" East for 20.55 feet; thence North 68 deg. 53'05" East, for 11.57 feet; thence North 04 deg. 48'35" East, for 81.93 feet; thence South 70 deg. 40'59" East, for 87.15 feet; thence South 41 deg. 58'43" East, for 24.15 feet; thence South 01 deg. 32'04" East for 38.00 feet; thence South 87 deg. 41'13" West for 101.37 feet; thence South 70 deg. 00'08" West for 7.14 feet; thence South 34 deg. 02'09" West for 21.14 feet to the Point of Beginning.

#### Parcel 2: Sewage Treatment Facility

A tract of land lying in Section 34, Township 26 South, Range 23 East, Polk County, Florida, being more particularly described as follows:

Commence at the southeast corner of Section 34, Township 26 South, Range 23 East, Polk County, Florida; thence North 00 deg. 48'46" West, along the Easterly line of said Section 34, a distance of 2270.65 feet to the Southerly right of way of State Road #700 and #35, also known as U.S. Highway 98 (160 feet wide); thence North 47 deg. 17'40" West, along the Southerly right of way of said U.S. Highway 98 a distance of 1297.31 feet to a point on a curve to the right of which the radius point lies North 42 deg. 42'05" East, a radial distance of 5824.26 feet; thence along the arc in a Northwesterly direction, passing through a central angle of 06 deg. 26'52", an arc length of 655.45 feet to a point along said curve; thence South 49 deg. 08'58" West, a distance of 57.61 feet to the Point of Beginning of the Sewage Treatment Facility; thence South 10 deg. 18'32" East, a distance of 237.43 feet; thence South 02 deg. 07'38" East, a distance of 59.01 feet; thence South 53 deg. 02'17" West, a distance of 66.47 feet; thence North 43 deg. 24'57" West, a distance of 73.58 feet; thence North 36 deg. 27'45" West, a distance of 199.36 feet; thence North 74 deg. 43'47" East, a distance of 70.39 feet; thence North 27 deg. 01'16" West, a distance of 12.48 feet; thence North 52 deg. 17'35" East, a distance of 145.67 feet to the Point of Beginning.

#### Parcel 3

The benefits, appurtenant to Parcel 2, derived from right of way easement recorded in OR Book 3668, page 1198, Public Records of Polk County, Florida.

OR BK 04130 PG 0290

#### EXHIBIT "B"

#### **EXCEPTIONS**

- 1. Covenants, conditions, restrictions and easements as recorded in O.R. Book 3668, Page 1174, together with such additions and amendments as from time to time may be made, and any possible charges and/or assessments, Public Records of Polk County, Florida, but deleting any covenant, condition or restriction indicating a preference, limitation or discrimination based on race, color, religion, sex, handicap, familial status, or national origin to the extent such covenants, conditions or restrictions violate 42 USC 3604(c).
- 2. Terms and conditions of Right of Way Easement recorded in O.R. Book 3668, Page 1198, Public Records of Polk County, Florida.
- 3. Covenants, conditions, restrictions and easements as recorded in O.R. Book 2922, Page 1436, as amended by O.R. Book 4004, page 484, together with such additions and amendments as from time to time may be made, and any possible charges and/or assessments. Public Records of Polk County, Florida, but deleting any covenant, condition or restriction indicating a preference, limitation or discrimination based on race, color, religion, sex. handicap, familial status, or national origin to the extent such covenants, conditions or restrictions violate 42 USC 3604(c).
- 4. Developers Rights contained therein Assigned by O.R. Book 3668, page 1200, and Notice recorded in O.R. Book 3612, page 1322, Public Records of Polk County, Florida.
- 5. Subject to easement recorded in Deed Book 660, Page 455, Public Records of Polk County, Florida.
- 6. Reservation of drainage easement recorded in O.R. Book 1520, Page 1124, Public Records of Polk County, Florida.
- 7. Subject to easement recorded in O.R. Book 2613, Page 2019, Public Records of Polk County, Florida.
- 8. Subject to easement recorded in O.R. Book 2613, Page 2021, Public Records of Polk County, Florida.
- 9. Subject to easement recorded in O.R. Book 2628, Page 1962, Public Records of Polk County, Florida.
- 10. Private Access Easement recorded in O.R. Book 2908, Page 995, Public Records of Polk County, Florida.
- 11. Subject to easement recorded in O.R. Book 3546, Page 1687, Public Records of Polk County, Florida.
- 12. Subject to easement recorded in O.R. Book 3548, Page 1692, Public Records of Polk County, Florida.

0167798.01/mme

#### GENERAL

WATER CONSERVATION PLAN

by

CYPRESS LAKES UTILITIES, INC.

#### TABLE OF CONTENTS

I.	PURPOSE	
II.	WATER CONSERVATION PROGRAM AND	
	IMPLEMENTATION SCHEDULE	1
III.	UNACCOUNTED FOR WATER REDUCTION PLAN	5
IV.	SELECTION OF CORRECTIVE MEASURES	6
٧.	WATER CONSERVATION BEST MANAGEMENT PRACTICES	7
VI.	CUSTOMER CONSERVATION PROGRAMS	9
VII.	PUBLIC EDUCATION/EMPLOYEE AWARENESS	10
VIII.	WATER CONSERVATION PLAN IMPLEMENTATION SCHEDULE APPENDIX "A"	11
	FLUSHING RECORD	15
	WATER LOSS RECORD	16
	METER REPLACEMENTS	17
	FIRE DEPARTMENT WATER LOSS USE	18

#### I. PURPOSE

The purpose of this document is to produce a water conservation plan for all of our systems operated within the Southwest Florida Water Management District. This plan will address the features of a water conservation plan which will be employed in all of our systems and will propose a timetable for implementing the various activities required to increase accountability for water consumption.

The ultimate goal of this plan is to help focus water conservation efforts by determination of system efficiencies and identification of water loss sources. Corrective action will be taken to attain a minimum discrepancy of 10 percent between water pumped and water used.

#### II. WATER CONSERVATION PROGRAM AND IMPLEMENTATION SCHEDULE

#### A. EXISTING WATER CONSERVATION ACTIVITIES

Cypress Lakes Utilities, Inc. presently practices several activities to reduce the amount of unaccounted for water. Reduction of unaccounted for water reduces withdrawal quantities and thus enhances conservation of one of Florida's most precious natural resources.

Water distribution maps are updated whenever new construction occurs in our service area. Files are maintained of the distribution systems and Monthly Operating Reports (MORs) updated on an annual basis to keep the system files current.

The billing and accounting system is computerized and records are produced every month based on the quantity of water read at the meters. Meter readings at the plant are read daily and recorded on a log.

Meter records are computerized and can be summarized based on the size of meter and customer number. This data can be used to quickly verify recorded flows and pinpoint any areas where inaccurate recordings may be prevalent.

Construction activity within our service areas oftentimes requires usage of water for various activities. To prevent excessive consumption of water, each contractor is required to obtain a meter prior to commencing water usage. All water used in the construction activity is metered and the quantity recorded at the end of the job. This activity is performed on an as-needed basis and enable us to reduce quantities of unaccounted for water consumption.

Meters not in use are locked. This activity is performed on a daily basis within our service area~' when an account becomes delinquent or inactive. Meters are removed when excessive tampering with the locks occurs or when a service becomes permanently disconnected. This activity prevents tampering with the meters and reduces quantities of unauthorized and unrecorded water consumption.

System operators monitor flow rates on a daily basis to record the water pumped into the system. Excessive pumpage is indicative of a leak and prompts a system investigation to determine whether any visible signs of leakage are evident. Customer calls to the Customer Service Representatives concerning system leakage are investigated promptly to determine whether the leakage is from our distribution and transmission system.

System pressures are monitored on a daily basis to verify that sufficient pressure is maintained in the distribution system. Low pressures signify the possibility of a leak and prompt the system operator to investigate whenever a leak has occurred. Customer calls concerning low pressure are referred by the Customer Service Representative to the operator in charge of the system. The operator proceeds to investigate the low pressure complaint to determine whether the cause is due to a system leak or blockage. Corrective action is taken as required to correct the deficiency.

Water treatment system components are cleaned as required by manufacturers recommendations for the equipment utilized. Customer complaints to the Customer Service Representative concerning excessive consumption are handled by asking specific questions concerning unusual circumstances which would increase water usage such as company, landscaping, filling of a swimming pool or other non-regular occurrences. If the cause of excessive consumption cannot be isolated then a system operator is sent to the customer to investigate.

The system operator seeks further information from the customer and investigates any obvious signs of water consumption such as new sod, evidence of leaks or other contributing factors which might lead to an increased amount of consumption. If no evidence is found, the customer is given the opportunity to have the meter field checked to verify its accuracy. On occasion, the meter is removed and sent to an independent lab for a flow check. Inaccurate meters are replaced when significant errors are detected. Water plant equipment is replaced on an as needed basis when it becomes

obsolete, treatment upgrade is required or when repair is not cost-effective.

Leaks in the production facility, transmission lines and distribution system are repaired when they are discovered by Operations personnel. Every effort is made to minimize lost water due to the main break by shutting off applicable valves to minimize water loss until the leak can be repaired. The repaired leak is checked under normal system operation parameters to verify that leakage has been eliminated before the main or item of equipment is placed back into service.

Customer complaints concerning excessive consumption result in a check of their meters by operations personnel and a check for system leaks. If a system leak is responsible then repairs are promptly executed. A customer is responsible for any repairs to their plumbing.

#### Water Use Efficiency Assessment

Water use is assessed on a yearly basis for each system. Data for the year is included as a MOR summary with each individual system's water audit. Distribution system maps are updated as changes to the system occur. Information on the distribution system pipe sizes, quantities and lengths can be obtained by consulting the annual reports prepared for the Public Service Commission.

Most systems are self-contained and no interconnections occur with other suppliers. Water sold is produced from the system wells. These are deep wells and pump through the treatment plant into hydropneumatic tanks prior to entering the distribution system. The number of wells varies by system. No surface water sources are used to supplement water supplies in any of our systems.

All water flow from the wells to the distribution system is metered. Meter accuracy varies by the type of meter used but falls within the limits listed in the table below:

#### ACCURACY LIMITS IN PERCENT MAYIMIMINTERMENTATE

	IMMINIONETINE	EKMEDIAIA	
R TYPE	<u>RATE</u>	RATE	RE
lacement	98.5-101.5	98.5-101.5	95-101.5
ont	97_102	97_103	95103

	1.11 11 11 11 11 11 11 11			
METER TYPE	<u>RATE</u>	RATE	RE	PAIREb~
Displacement	98.5-101.5	98.5-101.5	95-101.5	90-101.5
current	97-103	97—103	95-103	90-103
compound*	97-103	97—103	97-103	90-103

· The minimum required accuracy for compound meters at any rate within the "changeover" range of flows shall be 85%.

Meter log books and totalizer records are recorded on a monthly basis. Customer meters are tested in the field by system operators and replaced when accuracy limits exceed the tolerance listed above. Field test meters are currently in use to increase the efficiency and frequency of meter testing.

Presently water loss due to inaccurate meters is not adjusted unless accuracy exceeds the limits in the table above. Adjustments to the customers are made on their next bill. The amount of adjustments has historically been small and does not seem to have a significant impact on unaccounted for water quantities.

The predominant users in our systems are residential with a small percentage of commercial users. Meters at these commercial facilities are replaced when calibration data indicates the meter is outside the accuracy tolerance limits. Testing meters have been purchased in order to implement a testing program.

Residential water sales and other uses are metered in each system. Meter readings are accomplished monthly and data logged into the computer. Water usage complaints are handled by the customer service representative and relayed to the Area Manager. These customer complaints for excessive usage are tested for leaks and adjustments made to the customers bills as required. Residential water consumption for each system is shown on the MOR summary sheets for each service area.

Billing procedures are reviewed as needed and adjustments made if conditions warrant. Leaks are detected and repaired if they are within our distribution system. Customer leaks are determined and the customer informed. The customer is responsible for repairing leakage within their structure.

Unaccounted for water is defined as the difference between the quantity of water pumped and the quantity of water sold. Areas where the discrepancy between water pumped and water sold exceeds 10 percent will incorporate the elements of the Unaccounted for Water Procedure included as part of the general water conservation plan.

#### III. UNACCOUNTED FOR WATER REDUCTION PLAN

Unaccounted for water (UFW) is the difference between the amount of water a utility produces and the amount of water that it can account for in sales and other known uses for a given period. Unaccounted for water can result from:

- (a) inaccurate or incomplete record-keeping
- (b) meter error, stuck meters
- (c) leaks, breaks
- (d) unmetered uses, such as fire fighting, line flushing, irrigation, plant use, lift station use, and
- (e) water theft or unauthorized use.

UFW should be reduced to a minimal level to reduce production and maintenance costs associated with water loss and to increase the Company's earning potential. The Florida Public Service Commission allows up to 10 per cent unaccounted for water. If our UFW percentage is over the allowable 10 percent, the Commission deducts operating expenses for the gallons not accounted for.

It is the responsibility of the Area Manager to assure that:

- 1. accurate and complete records are maintained
- 2. problems associated with UFW are corrected immediately
- 3. the forms are accurately completed
- 4. the forms are attached to the MORs and forwarded to the Regional Operations Manager in Altamonte Springs
- 5. problems are researched and documented and corrective action is taken as quickly as possible.

Accurate and detailed record-keeping is the basis for accounting for the Utility's water. Record-keeping includes three components:

- 1. the utility's billing system and metered uses
- estimates and records of unmetered water used to fill tank trucks, fire department use, cleaning flushing, draining tanks, washdowns
- 3. leaks, breaks and meter change records.

The following procedure will allow for accurate and time1~' determinations to be made regarding water uses and losses.

Flushing Record is to be used whenever lines, hydrants, tanks, etc. are flushed.

Water Loss Record is to be used whenever there are line/main/service breaks and whenever a meter is changed out.

A sample of these forms is included to illustrate its use. Sample forms are in Appendix "A" of this report. All applicable sections should be filled in on a daily basis for each occurrence of the aforementioned items.

Fire Department Water Form Use is to be forwarded to the fire departments that use water produced by our facilities. A sample of this form is included. It will be forwarded to the fire departments along with a letter requesting that the form be used and forwarded to the Area Manager by the 15th day of the following month.

The forms outlined above must be filled out by all applicable

personnel, attached to the monthly MORs and forwarded to the Regional Operations Manager by the 20th of the month following completion of the MORs.

The Customer Service Representative will provide a water sold report to the Operations Assistant as the systems are billed. The Operations Assistant will coordinate sold gallons to water produced and calculate UFW gallons and percentages using the MORs, other use information provided the field personnel and the reports received from the Customer Service Representative.

Any system that reflects a significant fluctuation or a negative percentage and/or a percentage over 10 must be analyzed and investigated. The Operations Assistant will forward a copy of the problem system's data to the Vice President or Regional Operations Manager who will determine the UFW problem. If the field personnel need assistance in determining the cause, they will request help from the Area Manager, Regional Operations Manager and/or Vice President. When the problem has been determined, the cause and corrective action will be documented and forwarded to the Regional Operations Manager. When possible, the information will be corrected and updated data will be distributed.

#### IV. SELECTION OF CORRECTIVE MEASURES

The Frequency of Activity table in the Water Conservation Plan is presented on the following page of this plan in order to graphically illustrate those items which have been implemented and which will be implemented. This plan is to be utilized for all systems within the Southwest Florida Water Management District. Items marked with a "P" in this table are explained and an implementation timetable is given. Items marked with "I" have already been implemented.

### FREQUENCY OF ACTIVITY TABLE

### ACTIVITY

FREQUENCY OF ACTIVITY						ACTIVITY
				Not	Not	ACTUAL .
Weekly	Monthly	Yearly	Other	Feasible	Applicable	
_					х	Update utility master plan
		1		<u> </u>		Update water distribution maps
		P	·	· .		Repeat water use efficiency assessment
	<u>I</u>					Computerize billing & accounting system
		P				Inspect and recalibrate all master meters
	I		·			Computerize records for each meter by type, size, serial # usage, repair history, etc.
		P				Establish use logs with fire departments
					х	Install fire line use meters in buildings
					x	Recalibrate all domestic meters prior to overhaul
				х		Telemeter system controls
			P			Install taps for in-line testing of meters over 3"
					х	Cover all finished water reservoirs
					х	Provide convenient source of water for const. contractors
			1			Require contractors to use portable meters
				х		Increase frequency of meter reading
. I						Lock or remove meters not in use
	I	-				Monitor flow rates for leak and clog detection system wide
	1					Monitor sys, pressures for leak and clog detection sys, wide
			1			Clean sys. components (seals, valves, filters, meters, etc.)
				Х		Check line pressure system-wide
			1			Repair leaks in production facility
			<u>I</u>			Repair leaks in transmission lines
			I			Repair leaks in distribution system
			I			Detect and repair customer site leaks
				Х		Establish a water main replacement program
						Other (please explain)

Repeat water use efficiency assessment. This item to the review of records to determine whether our water pumped and water billed limits fall within acceptable limits. Our goal is to achieve no more than a 10% discrepancy between these figures.

Inspect and recalibrate all master meters. This item refers to the totalizing flow meters presently used at our water plant sites. Presently, these meters are not calibrated on a regular basis and they may not be accurately measuring the amount of water actually pumped into the distribution system. Presently meters are inspected annually.

Establish use logs with fire departments. Logs have been prepared to distribute to fire departments. These will be mailed to each fire department in our service area with an explanatory letter defining its purpose. A copy of the proposed use log is shown in Appendix "A".

Install taps for in-line testing of meters over three inches. This item will be performed in conjunction with the recalibration of master meter program. Taps will be installed in the lines when the calibration of the meter occurs. It is anticipated that taps can be installed on all plant flow meters within a 7 year time frame.

#### V. WATER CONSERVATION BEST MANAGEMENT PRACTICES

#### A. Production Facility Process Water

Water treatment plants situated within the service areas covered by this water conservation plan contain the following basic elements: wells, disinfection using chlorine and a hydropneumatic tank. The predominant water usage within all of the plants is for chlorination. Water is drawn from the piping downstream from the meter and also injected downstream from the meter. There is no unaccounted for water in this process.

#### B. Water Use Monitoring

The raw water supply from the wells is monitored using a flow meter. Recent checks of the meter by SWFWMD indicated that the meter was recording high. Piping will need to be reconfigured or a different style of meter selected in order to increase accuracy.

#### VI. CUSTOMER CONSERVATION PROGRAMS

#### A. Water Audits

Water audits play an important role in developing increased customer awareness of water usage by various facilities in the home. We do not possess the manpower to perform these audits for our customers but are proposing to implement a program to assist the customer in determining their own usages.

Attached to this general water conservation plan for all systems is a copy of a form distributed by the Water Management District to assist the customer in estimating their water consumption. A copy of the form titled "Home Water Use" is presented in appendix A of this document. Initially, this document will be sent to those customers who call our office complaining of high water bills, with an explanation for the purpose of the literature. We anticipate that the increased awareness by the customer of where the water goes will lead to individual conservation efforts in order to reduce their monthly billing rate. We believe that initially targeting this group will result in the greatest benefit as these customers will be more inclined to reduce consumption.

Customer complaints concerning high consumption are presently investigated by our operations staff. Individual meters are equipped such that leakage can be ascertained by our staff. Leakage which is due to our distribution system is repaired immediately. The customer is kept informed of the results of our investigation and promptly notified if the leak is determined to be within their system. This notification enables the customer to arrange for their own repairs without unnecessary delay resulting in a decrease of wasted water.

#### B. Domestic Plumbing Retrofitting Programs

Presently we are preparing to distribute conservation kits to our customers as the need dictates. We have received literature from various companies which manufacture the devices and have investigated the items to be furnished and the ease of installation of each kit. Initially, these kits will be distributed to those customers complaining of excessive usage or have expressed an interest in conserving water. Although we do not have the personnel to install the kits for these customers, we believe that this type of customer would be most likely to install or arrange for installation of the devices.

# C. Non-Domestic Retrofitting Programs for Large Volume Users of Water

Systems served by our company are predominantly residential in scope. Non-domestic systems primarily consist of small businesses which are serviced by 2-inch or less meters. Large volume users in our system are primarily for irrigation and a retrofitting plan does not apply.

#### D. New Construction Programs

Utility systems owned and operated by our firm are predominantly built out. We generally acquire a system from the developer near the end of subdivision construction which does not give us the opportunity to provide construction water conservation incentives. Meters are provided to contractors for individual homesite construction and water usage recorded. This item is not applicable for our situation.

#### E. Outdoor Conservation Programs for Customers

Presently we provide xeriscaping information at our office for those customers interested in this type of landscaping. The literature that we provide is the Southwest Florida Water Management District Plant Guide. This booklet contains much useful information pertaining to drought tolerant plants such as shape, height, growth rate, salt tolerance, water requirements and other useful information required for a customer to make an appropriate plant selection to meet their landscaping requirements. This literature is provided upon request to our customers.

#### VII. PUBLIC EDUCATION / EMPLOYEE AWARENESS

#### A. Existing Activities

Within the Southwest Florida Water Management DL area the extent of our employees is limited which direct bearing on the types of programs we presently offer. Water bills are processed on a monthly basis and consist of post-cards which are mailed to our customers. Use of bill stuffers is not practical with the type of billing system that we currently utilize.

Our facilities are predominantly residential and most of them are built out. As a result of our system demographics, any public awareness and conservation efforts must be directed to current users to be most effective. Presently, we do not conduct any public education programs but we do plan to increase our efforts in this direction as circumstances permit. Upon request, we do conduct tours of our water and wastewater facilities for those individuals or groups interested in our facilities. Public tours help to increase the knowledge of those who participate in the event and, hopefully, lead to increased quality of relationships between us and our customers.

#### B. Proposed Activities

As mentioned in the previous section, we are increasing our efforts to increase customer awareness of water usage. Literature pertaining to water usage will be given to those customers who complain of high bills in order to help them become more aware of their usage habits and help them in their conservation efforts. This literature is the "Home Water Use" survey as published by the water management district. Because the largest majority of our users are residential, it is believed that this document would provide the most effect in reducing water consumption.

Many customers are not aware of the water use restrictions which govern their consumption of water. This is especially true for those people who are moving to this area from other states where restrictions are uncommon. We believe that it is beneficial to make these new citizens aware of the water restrictions imposed within their service area and will distribute a summary of these rules to each new customer when they obtain service.

#### VIII. WATER CONSERVATION PLAN IMPLEMENTATION SCHEDULE

#### A. General

This water conservation plan is proposed for all of our systems within the jurisdiction of the Southwest Florida Water Management District. Several water conserving efforts are already practiced by our firm and have been shown as implemented in previous sections of this document. The implementation schedule in this report covers those items which have identified as plan to implement (P) in previous sections of this plan summary of these items and their implementation is presented in part B of this section.

#### B. Implementation Schedule Summary

Repeat water use efficiency assessment .Water use records will be reviewed annually to determine whether the discrepancy between pumped and accounted for water exceeds 10%.

Inspect and Recalibrate all Master Meters .Master meters are defined as those meters which measure the quantity of water pumped from a well. Presently meters are inspected annually but are not calibrated. Broken meters are replaced when they are discovered.

Establish Use Logs with Fire Departments Presently our systems are situated outside of municipalities and the fire departments serving these areas vary. Water used within the service areas will be predominantly for testing of hydrants and occasionally for fire fighting. A use log as shown in Appendix A will be distributed to fire departments in order to achieve greater accountability for water used by this source. These logs and an explanation of their purpose will be distributed to various fire departments.

Establish Flushing and Water Loss Records Proposed forms to be used to quantify these quantities are presented in Appendix A of this report. Operators will provide estimates of the water used on a monthly. Quantities of water used for these purposes will be combined with quantity sold in order to better control the unaccounted for portion of water in each distribution system. These forms will provide a more accurate estimation of water used for these purposes which, we believe, constitutes the greatest portion of our unsold water.

Use Special Mailings to Provide Water Conservation Tips and Information to Our Customers .A copy of the form titled "Home Water Use" will be distributed to those customers complaining of high water bills. We anticipate that these customers will be most likely to use the form because they have expressed an interest in their water consumption and are financially motivated to reduce it

Distribute Plumbing Conservation Kits - We contacted various manufacturers of these kits and already have a kit for distribution. The kit to be distributed contains tablets for leak detection, a toilet tank bag to reduce the quantity of water used in each flush, shower head water savers and instructions for installation. These kits are being distributed to those customers complaining of excessive consumption or to those interested in water conservation.

Distribute Water Conservation Rules - A summary of the water management district conservation rules will be given to our new customers upon initiation of service. This literature will be most beneficial to them because many have relocated to our area from other states where conservation rules are non existent

# WATER CONSERVATION PLAN APPENDIX A

## FLUSHING RECORD

Include service lines, mains, hydrants, tanks, etc.

Plant	
Month/Year	

	PRESSURE	FLUSHING TIME	ESTIMATED	FLUSH POINT	TIME	TOTAL GALLONS	LOCATION OF FLUSHING
DATE	(PSI)	(MIN)	GPM	SIZE	FLUSHED	FLUSHED	POINT
						<b></b>	
		,					
			_				
							·
				_			
							<del></del>
						L	
						<u> </u>	
							<del>-</del>
						<u> </u>	
							<u> </u>
		·					
				<del></del>			

## WATER LOSS RECORD

Plant	<del></del>
Month/Year	

DATE	SERVICE LOCATION	SIZE	ESTIMATED LOSS	INITIA
<del></del>				
	<del></del>		<del></del>	
	<u></u>			
	<u> </u>			
			-	
			· · · · · · · · · · · · · · · · · · ·	<del></del>
		<del></del>		<del></del> -
	<del></del>	<del></del>		<del></del>
<b>]</b>				
		<del></del>	<del></del>	<del> </del>
		<del></del>		<del></del>
				<del></del>
	<del>- ,</del>			
				T
			<del></del>	<del></del>
	<del></del>	<del></del>	<del></del>	<del></del>
				<del></del>
	<del>_</del>			
		<del></del>		<del> </del>
		<del></del>		+
				<b>_</b>
	<del></del>			1

#### METER REPLACEMENTS

Plant	
Month/Year	

DATE	SERVICE LOCATION	OLD METER #	REASON REPLACED	INITIAL
	·			
				7
				<del></del>
				<del>                                     </del>
				<del> </del>
			·	<del></del>
		· <del></del>		
	· · · · · · · · · · · · · · · · · · ·			· <del> </del> -
	<del></del>	<del></del>		┪┈┈
<del></del>	<del></del>	<del></del>	<del></del>	<del> </del>
	· · · · · _ · _ · _ · · _ ·	<del></del>		<del>†</del>
<del></del>	<del></del>	<del></del>		
		<del></del>	<del></del>	<del></del>
<del></del>		<del></del>		<del> </del>
		<del></del>	<del></del>	<del> </del>
<del></del>	<del></del>			<del>                                     </del>
		<del>    .</del>		<del></del>
<del></del>		<del>-                                    </del>		<del></del>
<del></del>				<del></del>
		<del></del>		
				<del></del>
				<u> </u>
				. <del> </del>
	<u></u>		<del></del>	

## FIRE DEPARTMENT WATER USE

County	
Station Name	
Phone Number	

DATE USED	HYDRANT LOCATION	GALLONS USED	REASON
	· <u></u>		
		l	
<del></del>			
	<del></del>	<del></del>	
			····
··	<del></del>	<del></del>	
		<del></del>	

					ionthly Water Gallons So	ld
				Gals Sold Block 1	Gals Sold Block 2	Gals Sold Block 3
Month/Yr	Customer Class	Meter Size	No of Bills	(000's)	(000's)	(000's)
January 2004	Residential Residential	5/8** 5/8**	1175			
February 2004 March 2004	Residential	5/8"	1177 1187			
April 2004	Residential	5/8"	1196			
May 2004	Residential	5/8"	1183			
June 2004	Residential	5/8"	1189			
July 2004	Residential	5/8"	1183			
August 2004	Residential	5/8"	1190	2063	857	
September 2004	Residential	5/8"	1186	2014	515	78
October 2004	Residential	5/8"	1190	1998		
November 2004	Residential	5/8"	1189			
December 2004	Residential	5/8"	1194			
January 2005	Residential	5/8"	1228			
February 2005	Residential	5/8" 5/8"	1225			
March 2005 April 2005	Residential Residential	5/8"	1233 1242			
May 2005	Residential	5/8"	1262			
June 2005	Residential	5/8"	1262			
July 2005	Residential	5/8"	1258			
August 2005	Residential	5/8"	1265			
September 2005	Residential	5/8"	1259			
October 2005	Residential	5/8"	1265	2197	968	368
November 2005	Residential	5/8"	1287	2478	835	219
December 2005	Residential	5/8"	1284			
January 2006	Residential	5/8*	1309			
February 2006	Residential	5/8"	1295			
March 2006	Residential	5/8"	1305			
April 2006	Residential	5/8"	1351			
May 2006	Residential	5/8" 5/8"	1364			
June 2006 July 2006	Residential Residential	5/8"	1355 1367			
August 2006	Residential	5/8"	1363			
September 2006	Residential	5/8"	1368			
October 2006	Residential	5/8"	1373			
November 2006	Residential	5/8"	1378			
December 2006	Residential	5/8"	1381			
January 2007	Residential	5/8"	1385	2777	1835	403
February 2007	Residential	5/8"	1390	3000	2104	263
March 2007	Residential	5/8"	1390			
April 2007	Residential	5/8"	1397			
May 2007	Residential	5/8"	1405			
June 2007	Residential	5/8"	1396			
July 2007	Residential Residential	5/8" 5/8"	1397 1398			
August 2007 September 2007	Residential	5/8"	1401			
October 2007	Residential	5/8"	1400			
November 2007	Residential	5/8"	1411			
December 2007	Residential	5/8"	1421			
January 2008	Residential	5/8"	1412			
February 2008	Residential	5/8"	1408			
March 2008	Residential	5/8"	1406	3264	1341	129
April 2008	Residential	5/8"	1411	3340	1320	187
May 2008	Residential	5/8"	1416	3179	1473	200
June 2008	Residential	5/8"	1404			
July 2008	Residential	5/8"	1409			
August 2008	Residential	5/8"	1414			
September 2008	Residential Residential	5/8"	1416			
October 2008 November 2008	Residential Residential	5/8" 5/8"	1425 1417			
December 2008	Residential	5/8"	1426			
January 2004	General Service	5/8"	2		N/A	N/A
February 2004	General Service	5/8"	2		N/A	N/A
March 2004	General Service	5/8*	2		N/A	N/A
April 2004	General Service	5/8"	2		N/A	N/A
May 2004	General Service	5/8"	2		N/A	N/A
June 2004	General Service	5/8"	2		N/A	N/A
July 2004	General Service	5/8"	2	21	N/A	N/A

				Monthly Water Gallons Sold		
Month /V-	Cristian or Clini	M 0:	NT. ANIM	Gals Sold Block 1	Gals Sold Block 2	Gals Sold Block 3
Month/Yr August 2004	Customer Class	Meter Size	No of Bills	(000's)	(000's)	(000's)
August 2004 September 2004	General Service General Service	5/8" 5/8"		2 2	14 N/A 5 N/A	N/A N/A
October 2004	General Service	5/8"		2	5 N/A 4 N/A	N/A N/A
November 2004	General Service	5/8"		2	23 N/A	N/A
December 2004	General Service	5/8"		2	32 N/A	N/A
January 2005	General Service	5/8"		2	21 N/A	N/A
February 2005	General Service	5/8"		2	24 N/A	N/A
March 2005	General Service	5/8"		2	24 N/A	N/A
April 2005	General Service	5/8"		2	28 N/A	N/A
May 2005	General Service	5/8"		2	26 N/A	N/A
June 2005	General Service	5/8"		2	23 N/A	N/A
July 2005	General Service	5/8"		2	19 N/A	N/A
August 2005	General Service	5/8"		2	10 N/A	N/A
September 2005	General Service	5/8"		2	26 N/A	N/A
October 2005 November 2005	General Service	5/8" 5/8"		2	19 N/A	N/A
November 2005 December 2005	General Service General Service	5/8" 5/8*		2	20 N/A 24 N/A	N/A N/A
December 2005 January 2006	General Service General Service	5/8" 5/8"		2 2	24 N/A 20 N/A	N/A N/A
January 2006 February 2006	General Service General Service	5/8" 5/8"		2 2	20 N/A 21 N/A	N/A N/A
March 2006	General Service General Service	5/8" 5/8"		2	21 N/A 20 N/A	N/A N/A
April 2006	General Service	5/8"		2 2	20 N/A 22 N/A	N/A N/A
May 2006	General Service	5/8"		2 2	22 N/A 19 N/A	N/A N/A
June 2006	General Service	5/8"		2 2	16 N/A	N/A N/A
July 2006	General Service	5/8"		2 2	13 N/A	N/A N/A
August 2006	General Service	5/8"		2	6 N/A	N/A
September 2006	General Service	5/8"		2	11 N/A	N/A
October 2006	General Service	5/8"		2	8 N/A	N/A
November 2006	General Service	5/8"		2	19 N/A	N/A
December 2006	General Service	5/8"		4	66 N/A	N/A
January 2007	General Service	5/8"		4	41 N/A	N/A
February 2007	General Service	5/8"		4	45 N/A	N/A
March 2007	General Service	5/8"		4	29 N/A	N/A
April 2007	General Service	5/8"		4	68 N/A	N/A
May 2007	General Service	5/8"		4	58 N/A	N/A
June 2007	General Service	5/8"		4	49 N/A	N/A
July 2007	General Service	5/8"		4	28 N/A	N/A
August 2007	General Service	5/8"		4	30 N/A	N/A
September 2007	General Service	5/8"		4	23 N/A	N/A
October 2007	General Service	5/8"		4	10 N/A	N/A
November 2007	General Service	5/8"		4	37 N/A	N/A
December 2007	General Service	5/8"		4	27 N/A	N/A
January 2008	General Service	5/8"		4	26 N/A	N/A
February 2008	General Service	5/8" 5/8"		4	19 N/A	N/A N/A
March 2008	General Service	5/8" 5/8"		4	24 N/A	N/A N/A
April 2008 May 2008	General Service General Service	5/8" 5/8"		4	33 N/A 21 N/A	N/A N/A
May 2008 June 2008	General Service General Service	5/8" 5/8"		4 20	21 N/A 48 N/A	N/A N/A
July 2008	General Service	5/8" 5/8"		20	48 N/A 28 N/A	N/A N/A
August 2008	General Service	5/8"		20	28 N/A 17 N/A	N/A N/A
September 2008	General Service	5/8"		20	17 N/A 14 N/A	N/A N/A
October 2008	General Service	5/8"		20	15 N/A	N/A
November 2008	General Service	5/8"		20	20 N/A	N/A
December 2008	General Service	5/8"		20	26 N/A	N/A
January 2004	General Service	1"		1	65 N/A	N/A
February 2004	General Service	1"		1	57 N/A	N/A
March 2004	General Service	1"		1	60 N/A	N/A
April 2004	General Service	]"		1	65 N/A	N/A
May 2004	General Service	1"		1	46 N/A	N/A
June 2004	General Service	1" 1"		1	61 N/A	N/A N/A
July 2004	General Service	i"		1	92 N/A	N/A
August 2004 Sentember 2004	General Service	1" 1"		1	68 N/A 54 N/A	N/A N/A
September 2004 October 2004	General Service	3" 1"		1	54 N/A 71 N/A	N/A N/A
October 2004 November 2004	General Service	1" 1"		1	71 N/A 65 N/A	N/A N/A
November 2004 December 2004	General Service	f" I"		1	65 N/A 61 N/A	N/A N/A
January 2005	General Service General Service	!" !"			61 N/A 38 N/A	N/A N/A
February 2005	General Service	1"		1	38 N/A 52 N/A	N/A N/A
	Some at Service	•			( 11/1)	4.804.8

Month/Y					Monthly Water Gallons Sold			
March 2005   General Service   1"   1   33 N/A		1					Gals Sold Block 3	
Agril 2005   General Service   1"	Month/Yr	Customer Class		No of Bills			(000's)	
May 2005   General Service   1"					•			
June 2005   General Service   1"   1   37 N/A   N/A     August 2005   General Service   1"   1   39 N/A   N/A     August 2005   General Service   1"   1   39 N/A   N/A     August 2005   General Service   1"   1   39 N/A   N/A     August 2006   General Service   1"   1   39 N/A   N/A     August 2006   General Service   1"   1   31 N/A   N/A     August 2006   General Service   1"   1   31 N/A   N/A     December 2005   General Service   1"   1   31 N/A   N/A     December 2005   General Service   1"   1   34 N/A   N/A     February 2006   General Service   1"   1   32 N/A   N/A     March 2006   General Service   1"   1   32 N/A   N/A     May 2006   General Service   1"   1   39 N/A   N/A     May 2006   General Service   1"   1   39 N/A   N/A     May 2006   General Service   1"   1   39 N/A   N/A     May 2006   General Service   1"   1   39 N/A   N/A     May 2006   General Service   1"   1   41 N/A   N/A     May 2006   General Service   1"   1   41 N/A   N/A     May 2006   General Service   1"   1   41 N/A   N/A     May 2006   General Service   1"   1   41 N/A   N/A     May 2006   General Service   1"   1   41 N/A   N/A     May 2007   General Service   1"   1   47 N/A   N/A     May 2007   General Service   1"   1   47 N/A   N/A     Movember 2006   General Service   1"   1   47 N/A   N/A     Movember 2006   General Service   1"   1   47 N/A   N/A     Movember 2006   General Service   1"   1   47 N/A   N/A     Movember 2006   General Service   1"   1   47 N/A   N/A     Movember 2006   General Service   1"   1   47 N/A   N/A     Movember 2007   General Service   1"   1   47 N/A   N/A     Machanary 2007   General Service   1"   1   47 N/A   N/A     Machanary 2007   General Service   1"   1   47 N/A   N/A     Machanary 2007   General Service   1"   1   47 N/A   N/A     Machanary 2007   General Service   1"   1   47 N/A   N/A     Machanary 2007   General Service   1"   1   47 N/A   N/A     Machanary 2007   General Service   1"   1   47 N/A   N/A     Machanary 2007   General Service   1"   1   47 N/A   N/A     Machanary 2	•				*			
July 2005 General Service 1° 1 37 N/A N/A Spetember 2005 General Service 1° 1 39 N/A N/A Spetember 2005 General Service 1° 1 38 N/A	-				•			
August 2005   General Service   1°   1   39 N/A   N/					1			
September 2005   General Service   1"   1   38 N/A   N/A   November 2005   General Service   1"   1   34 N/A   N/A   November 2005   General Service   1"   1   34 N/A   N/A   N/A   November 2005   General Service   1"   1   34 N/A					1			
December 2005   General Service   1"   1   31 N/A   N/A     December 2005   General Service   1"   1   34 N/A   N/A     December 2005   General Service   1"   1   34 N/A   N/A     December 2005   General Service   1"   1   33 N/A   N/A     February 2006   General Service   1"   1   32 N/A   N/A     April 2006   General Service   1"   1   32 N/A   N/A     April 2006   General Service   1"   1   38 N/A   N/A     April 2006   General Service   1"   1   38 N/A   N/A     April 2006   General Service   1"   1   38 N/A   N/A     April 2006   General Service   1"   1   38 N/A   N/A     April 2006   General Service   1"   1   38 N/A   N/A     April 2006   General Service   1"   1   41 N/A   N/A     April 2006   General Service   1"   1   41 N/A   N/A     August 2006   General Service   1"   1   47 N/A   N/A     August 2006   General Service   1"   1   47 N/A   N/A     August 2006   General Service   1"   1   47 N/A   N/A     August 2006   General Service   1"   1   47 N/A   N/A     August 2006   General Service   1"   1   47 N/A   N/A     August 2006   General Service   1"   1   47 N/A   N/A     August 2007   General Service   1"   1   47 N/A   N/A     August 2007   General Service   1"   1   47 N/A   N/A     August 2007   General Service   1"   1   44 N/A   N/A     August 2007   General Service   1"   1   44 N/A   N/A     August 2007   General Service   1"   1   44 N/A   N/A     August 2007   General Service   1"   1   44 N/A   N/A     August 2007   General Service   1"   1   44 N/A   N/A     August 2007   General Service   1"   1   44 N/A   N/A     August 2007   General Service   1"   1   44 N/A   N/A     August 2007   General Service   1"   1   44 N/A   N/A     August 2007   General Service   1"   1   44 N/A   N/A     August 2007   General Service   1"   1   44 N/A   N/A     August 2007   General Service   1"   1   44 N/A   N/A     August 2007   General Service   1"   1   44 N/A   N/A     August 2007   General Service   1"   1   44 N/A   N/A     August 2007   General Service   1"   1   44 N/A   N/A     August 2008	-				•			
November 2005   General Service   1°   1   46 N/A   N/A   January 2006   General Service   1°   1   35 N/A   N/A   January 2006   General Service   1°   1   35 N/A   N/A   January 2006   General Service   1°   1   32 N/A   N/A   January 2006   General Service   1°   1   39 N/A   N/A   January 2006   General Service   1°   1   39 N/A   N/A   January 2006   General Service   1°   1   39 N/A   N/A   January 2006   General Service   1°   1   39 N/A   N/A   January 2006   General Service   1°   1   39 N/A   N/A   Jaly 2006   General Service   1°   1   41 N/A   N/A   Jaly 2006   General Service   1°   1   41 N/A   N/A   Jaly 2006   General Service   1°   1   41 N/A   N/A   Jaly 2006   General Service   1°   1   47 N/A   N/A   September 2006   General Service   1°   1   55 N/A   N/A   November 2006   General Service   1°   1   55 N/A   N/A   November 2006   General Service   1°   1   47 N/A   N/A   January 2007   General Service   1°   1   47 N/A   N/A   January 2007   General Service   1°   1   47 N/A   N/A   January 2007   General Service   1°   1   48 N/A   N/A   January 2007   General Service   1°   1   48 N/A   N/A   January 2007   General Service   1°   1   48 N/A   N/A   January 2007   General Service   1°   1   48 N/A   N/A   January 2007   General Service   1°   1   48 N/A   N/A   January 2007   General Service   1°   1   48 N/A   N/A   January 2007   General Service   1°   1   48 N/A   N/A   January 2008   General Service   1°   1   48 N/A   N/A   January 2008   General Service   1°   1   48 N/A   N/A   January 2008   General Service   1°   1   48 N/A   N/A   January 2008   General Service   1°   1   48 N/A   N/A   January 2008   General Service   1°   1   48 N/A   N/A   January 2008   General Service   1°   1   48 N/A   N/A   January 2008   General Service   1°   1   48 N/A   N/A   January 2008   General Service   1°   1   48 N/A   N/A   January 2008   General Service   1°   1   48 N/A   N/A   January 2008   General Service   1°   1   48 N/A   N/A   January 2008   General Service   1°   1   48 N/A   N/A   J	-				-			
December 2005   General Service   1º   1   34 N/A   N/A     February 2006   General Service   1º   1   32 N/A   N/A     April 2006   General Service   1º   1   32 N/A   N/A     April 2006   General Service   1º   1   38 N/A   N/A     April 2006   General Service   1º   1   38 N/A   N/A     April 2006   General Service   1º   1   38 N/A   N/A     April 2006   General Service   1º   1   38 N/A   N/A     June 2006   General Service   1º   1   38 N/A   N/A     June 2006   General Service   1º   1   47 N/A   N/A     August 2006   General Service   1º   1   47 N/A   N/A     August 2006   General Service   1º   1   47 N/A   N/A     August 2006   General Service   1º   1   55 N/A   N/A     August 2006   General Service   1º   1   52 N/A   N/A     August 2006   General Service   1º   1   52 N/A   N/A     August 2006   General Service   1º   1   52 N/A   N/A     August 2006   General Service   1º   1   52 N/A   N/A     August 2006   General Service   1º   1   47 N/A   N/A     December 2006   General Service   1º   1   47 N/A   N/A     December 2006   General Service   1º   1   47 N/A   N/A     Pébruary 2007   General Service   1º   1   43 N/A   N/A     April 2007   General Service   1º   1   43 N/A   N/A     April 2007   General Service   1º   1   44 N/A   N/A     April 2007   General Service   1º   1   44 N/A   N/A     April 2007   General Service   1º   1   44 N/A   N/A     August 2007   General Service   1º   1   44 N/A   N/A     August 2007   General Service   1º   1   44 N/A   N/A     August 2007   General Service   1º   1   44 N/A   N/A     August 2007   General Service   1º   1   44 N/A   N/A     August 2007   General Service   1º   1   44 N/A   N/A     August 2007   General Service   1º   1   44 N/A   N/A     August 2007   General Service   1º   1   44 N/A   N/A     August 2007   General Service   1º   1   44 N/A   N/A     August 2007   General Service   1º   1   44 N/A   N/A     August 2007   General Service   1º   1   44 N/A   N/A     August 2007   General Service   1º   1   44 N/A   N/A     August 2007   Gen					•			
January 2006   General Service   1º   1   35 N/A   N/A     Pebruary 2006   General Service   1º   1   19 N/A   N/A     March 2006   General Service   1º   1   19 N/A   N/A     May 2006   General Service   1º   1   38 N/A   N/A     May 2006   General Service   1º   1   38 N/A   N/A     May 2006   General Service   1º   1   39 N/A   N/A     May 2006   General Service   1º   1   38 N/A   N/A     May 2006   General Service   1º   1   38 N/A   N/A     July 2006   General Service   1º   1   41 N/A   N/A     May 2006   General Service   1º   1   41 N/A   N/A     May 2006   General Service   1º   1   47 N/A   N/A     September 2006   General Service   1º   1   55 N/A   N/A     November 2006   General Service   1º   1   55 N/A   N/A     November 2006   General Service   1º   1   47 N/A   N/A     November 2006   General Service   1º   1   47 N/A   N/A     November 2006   General Service   1º   1   47 N/A   N/A     November 2006   General Service   1º   1   47 N/A   N/A     January 2007   General Service   1º   1   45 N/A   N/A     March 2007   General Service   1º   1   45 N/A   N/A     March 2007   General Service   1º   1   44 N/A   N/A     May 2007   General Service   1º   1   44 N/A   N/A     May 2007   General Service   1º   1   44 N/A   N/A     May 2007   General Service   1º   1   44 N/A   N/A     May 2007   General Service   1º   1   44 N/A   N/A     May 2007   General Service   1º   1   44 N/A   N/A     May 2007   General Service   1º   1   44 N/A   N/A     May 2007   General Service   1º   1   44 N/A   N/A     May 2007   General Service   1º   1   44 N/A   N/A     May 2007   General Service   1º   1   44 N/A   N/A     May 2007   General Service   1º   1   44 N/A   N/A     May 2007   General Service   1º   1   44 N/A   N/A     May 2007   General Service   1º   1   44 N/A   N/A     May 2007   General Service   1º   1   44 N/A   N/A     May 2008   General Service   1º   1   44 N/A   N/A     May 2009   General Service   1º   1   44 N/A   N/A     May 2000   General Service   1º   1   44 N/A   N/A     May 2000   Ge					•			
February 2006   General Service   1"   1   32 N/A   N/A   April 2006   General Service   1"   1   38 N/A   N/A   April 2006   General Service   1"   1   38 N/A   N/A   April 2006   General Service   1"   1   38 N/A   N/A   June 2006   General Service   1"   1   38 N/A   N/A   June 2006   General Service   1"   1   38 N/A   N/A   June 2006   General Service   1"   1   47 N/A   N/A   August 2006   General Service   1"   1   47 N/A   N/A   August 2006   General Service   1"   1   47 N/A   N/A   August 2006   General Service   1"   1   55 N/A   N/A   August 2006   General Service   1"   1   52 N/A   N/A   December 2006   General Service   1"   1   47 N/A   N/A   December 2006   General Service   1"   1   47 N/A   N/A   December 2006   General Service   1"   1   43 N/A   N/A   December 2006   General Service   1"   1   43 N/A   N/A   Pébruary 2007   General Service   1"   1   43 N/A   N/A   April 2007   General Service   1"   1   43 N/A   N/A   April 2007   General Service   1"   1   44 N/A   N/A   April 2007   General Service   1"   1   44 N/A   N/A   April 2007   General Service   1"   1   44 N/A   N/A   Alugus 2007   General Service   1"   1   44 N/A   N/A   Alugus 2007   General Service   1"   1   44 N/A   N/A   Alugus 2007   General Service   1"   1   44 N/A   N/A   Alugus 2007   General Service   1"   1   44 N/A   N/A   Alugus 2007   General Service   1"   1   44 N/A   N/A   Alugus 2007   General Service   1"   1   44 N/A   N/A   Alugus 2007   General Service   1"   1   44 N/A   N/A   Alugus 2007   General Service   1"   1   44 N/A   N/A   Alugus 2007   General Service   1"   1   44 N/A   N/A   Alugus 2007   General Service   1"   1   44 N/A   N/A   Alugus 2007   General Service   1"   1   44 N/A   N/A   Alugus 2008   General Service   1"   1   44 N/A   N/A   Alugus 2008   General Service   1"   1   44 N/A   N/A   Alugus 2008   General Service   1"   1   44 N/A   N/A   Alugus 2008   General Service   1"   1   44 N/A   N/A   Alugus 2008   General Service   1"   1   44 N/A   N/A   Alugus 2008   General Service					•			
March 2006   General Service   1"					j			
April 2006   General Service   1"   1   38 N/A   N/A   N/A   June 2006   General Service   1"   1   38 N/A   N/A   June 2006   General Service   1"   1   38 N/A   N/A   N/A   August 2006   General Service   1"   1   41 N/A   N/A   August 2006   General Service   1"   1   47 N/A   N/A   N/A   August 2006   General Service   1"   1   47 N/A   N/A   N/A   August 2006   General Service   1"   1   55 N/A   N/A   N/A   Ortober 2006   General Service   1"   1   55 N/A	•		1"		1			
Jame 2006   General Service   1"   1   38 N/A   N/A   August 2006   General Service   1"   1   41 N/A   N/A   August 2006   General Service   1"   1   47 N/A   N/A   August 2006   General Service   1"   1   55 N/A   N/A   N/A   Octobe 2006   General Service   1"   1   55 N/A   N/	April 2006	General Service	1"		1			
July 2006   General Service   1"	May 2006	General Service	1"		1	39 N/A	N/A	
August 2006   General Service   1"	June 2006	General Service	1*		1	38 N/A	N/A	
September 2006   General Service   1"	July 2006	General Service	1"		1	41 N/A	N/A	
October 2006 General Service 1" 1 32 N/A N/A November 2006 General Service 1" 1 47 N/A N/A N/A November 2006 General Service 1" 1 38 N/A	August 2006	General Service			1	47 N/A	N/A	
November 2006   General Service   1º   1   38 N/A   N/A     January 2007   General Service   1º   1   38 N/A   N/A     January 2007   General Service   1º   1   45 N/A   N/A     January 2007   General Service   1º   1   37 N/A   N/A     April 2007   General Service   1º   1   37 N/A   N/A     April 2007   General Service   1º   1   44 N/A   N/A     April 2007   General Service   1º   1   44 N/A   N/A     June 2007   General Service   1º   1   44 N/A   N/A     June 2007   General Service   1º   1   44 N/A   N/A     June 2007   General Service   1º   1   44 N/A   N/A     June 2007   General Service   1º   1   44 N/A   N/A     June 2007   General Service   1º   1   44 N/A   N/A     July 2007   General Service   1º   1   44 N/A   N/A     July 2007   General Service   1º   1   49 N/A   N/A     August 2007   General Service   1º   1   49 N/A   N/A     August 2007   General Service   1º   1   49 N/A   N/A     December 2007   General Service   1º   1   49 N/A   N/A     December 2007   General Service   1º   1   49 N/A   N/A     December 2007   General Service   1º   1   49 N/A   N/A     December 2007   General Service   1º   1   49 N/A   N/A     December 2008   General Service   1º   1   33 N/A   N/A     January 2008   General Service   1º   1   33 N/A   N/A     January 2008   General Service   1º   1   33 N/A   N/A     May 2008   General Service   1º   1   48 N/A   N/A     May 2009   General Service   1º   1   48 N/A   N/A     May 2009   General Service   1º   1   48 N/A   N/A     May 2009   General Service   1º   1   48 N/A   N/A     May 2009   General Service   1º   1   48 N/A   N/A     May 2009   General Service   1º   1   48 N/A   N/A     May 2009   General Service   1º   1   48 N/A   N/A     May 2009   General Service   1º   1   1   1   1   1   1     May 2009   General Service   1º   1   1   1   1   1   1     May 2009   General Service   1º   1   1   1   1   1   1     May 2009   General Service   1º   1   1   1   1   1   1     May 2009   General Service   1º   1   1   1   1   1   1     May 2004   General Servic	•				1			
December 2006   General Service   1"					1			
January 2007   General Service   1"   1   45 M/A   N/A   N/A   March 2007   General Service   1"   1   33 N/A   N/A   April 2007   General Service   1"   1   43 N/A   N/A   April 2007   General Service   1"   1   44 N/A   N/A   N/A   May 2007   General Service   1"   1   44 N/A   N/A   N/A   May 2007   General Service   1"   1   44 N/A   N/A   N/A   May 2007   General Service   1"   1   44 N/A   N/A   May 2007   General Service   1"   1   44 N/A   N/A   May 2007   General Service   1"   1   44 N/A   N/A   May 2007   General Service   1"   1   44 N/A   N/A   May 2007   General Service   1"   1   44 N/A   N/A   May 2007   General Service   1"   1   42 N/A   N/A   May 2007   General Service   1"   1   42 N/A   N/A   N/A   May 2007   General Service   1"   1   43 N/A   N/A   N/A   May 2007   General Service   1"   1   43 N/A					1			
February 2007   General Service   1"   1   33 N/A   N/A   March 2007   General Service   1"   1   37 N/A   N/A   April 2007   General Service   1"   1   44 N/A   N/A   MyA   Mya 2007   General Service   1"   1   44 N/A   N/A   MyA   Mya 2007   General Service   1"   1   44 N/A   N/A   MyA   Mya 2007   General Service   1"   1   44 N/A   N/A   MyA   Mya 2007   General Service   1"   1   46 N/A   N/A   Mya   Mya 2007   General Service   1"   1   46 N/A   N/A   Mya   Mya 2007   General Service   1"   1   46 N/A   N/A   Mya   Mya 2007   General Service   1"   1   42 N/A   N/A   N/A   Mya 2005   General Service   1"   1   42 N/A   N/A   N/A   Mya 2005   General Service   1"   1   43 N/A   N/A   N/A   November 2007   General Service   1"   1   40 N/A   N/A   N/A   November 2007   General Service   1"   1   43 N/A					l			
March 2007         General Service         1"         1         37 N/A         N/A           April 2007         General Service         1"         1         44 N/A         N/A           June 2007         General Service         1"         1         44 N/A         N/A           July 2007         General Service         1"         1         44 N/A         N/A           July 2007         General Service         1"         1         44 N/A         N/A           July 2007         General Service         1"         1         41 N/A         N/A           August 2007         General Service         1"         1         42 N/A         N/A           October 2007         General Service         1"         1         43 N/A         N/A           October 2007         General Service         1"         1         40 N/A         N/A           December 2007         General Service         1"         1         33 N/A         N/A           Jamuary 2008         General Service         1"         1         31 N/A         N/A           February 2008         General Service         1"         1         36 N/A         N/A           April 2008         General Service <td>•</td> <td></td> <td></td> <td></td> <td>1</td> <td></td> <td></td>	•				1			
April 2007 General Service 1" 1 44 N/A N/A N/A May 2007 General Service 1" 1 44 N/A N/A N/A N/A May 2007 General Service 1" 1 44 N/A N/A N/A N/A July 2007 General Service 1" 1 46 N/A N/A N/A August 2007 General Service 1" 1 46 N/A N/A N/A N/A August 2007 General Service 1" 1 41 N/A N/A N/A N/A September 2007 General Service 1" 1 42 N/A N/A N/A N/A N/A N/A N/A September 2007 General Service 1" 1 43 N/A	•				1			
May 2007   General Service   1"					1			
June 2007   General Service   1"					1			
July 2007   General Service   1"   1   46 N/A   N/A   August 2007   General Service   1"   1   41 N/A   N/A   N/A   September 2007   General Service   1"   1   42 N/A					1			
August 2007 General Service I" I 41 N/A N/A September 2007 General Service I" I 42 N/A N/A October 2007 General Service I" I 43 N/A N/A October 2007 General Service I" I 43 N/A N/A November 2007 General Service I" I 43 N/A N/A November 2007 General Service I" I 33 N/A N/A N/A Damary 2008 General Service I" I 33 N/A N/A Damary 2008 General Service I" I 33 N/A N/A N/A Damary 2008 General Service I" I 33 N/A N/A N/A N/A Damary 2008 General Service I" I 33 N/A N/A N/A N/A N/A September 2007 General Service I" I 36 N/A N/A N/A N/A N/A Damary 2008 General Service I" I 36 N/A N/A N/A N/A Damary 2008 General Service I" I 36 N/A N/A N/A N/A DAM 2008 General Service I" I 36 N/A N/A N/A N/A N/A DAM 2008 General Service I" I 38 N/A					†			
September 2007   General Service   I"   1   42 N/A	•				i			
October 2007         General Service         1"         1         43 N/A         N/A           November 2007         General Service         1"         1         40 N/A         N/A           December 2007         General Service         1"         1         33 N/A         N/A           January 2008         General Service         1"         1         31 N/A         N/A           March 2008         General Service         1"         1         36 N/A         N/A           March 2008         General Service         1"         1         48 N/A         N/A           May 2008         General Service         1"         1         48 N/A         N/A           July 2008         General Service         1"         15         33 N/A         N/A           July 2008         General Service         1"         16         179 N/A         N/A           July 2008         General Service         1"         16         179 N/A         N/A           July 2008         General Service         1"         16         47 N/A         N/A           September 2008         General Service         1"         16         47 N/A         N/A           September 2008         General	_				i			
November 2007   General Service   1"   1   40 N/A   N/A   N/A   December 2007   General Service   1"   1   33 N/A   N/	-				i			
December 2007   General Service   1"   1   33 N/A   N/A     January 2008   General Service   1"   1   33 N/A   N/A     Arch 2008   General Service   1"   1   36 N/A   N/A     April 2008   General Service   1"   1   36 N/A   N/A     April 2008   General Service   1"   1   48 N/A   N/A     April 2008   General Service   1"   1   63 N/A   N/A     Ayay 2008   General Service   1"   1   63 N/A   N/A     June 2008   General Service   1"   1   63 N/A   N/A     June 2008   General Service   1"   15   33 N/A   N/A     July 2008   General Service   1"   16   179 N/A   N/A     August 2008   General Service   1"   16   179 N/A   N/A     August 2008   General Service   1"   16   47 N/A   N/A     August 2008   General Service   1"   16   47 N/A   N/A     Aveptember 2008   General Service   1"   16   49 N/A   N/A     November 2008   General Service   1"   16   49 N/A   N/A     November 2008   General Service   1"   16   49 N/A   N/A     November 2008   General Service   1"   16   49 N/A   N/A     November 2008   General Service   1"   17   18   19 N/A   N/A     November 2009   General Service   1.5"   2   2   38 N/A   N/A     Namary 2004   General Service   1.5"   2   2   75 N/A   N/A     April 2004   General Service   1.5"   2   2   75 N/A   N/A     April 2004   General Service   1.5"   2   2   119 N/A   N/A     June 2004   General Service   1.5"   2   2   119 N/A   N/A     June 2004   General Service   1.5"   2   2   114 N/A   N/A     June 2004   General Service   1.5"   2   2   2   38 N/A   N/A     July 2004   General Service   1.5"   2   2   38 N/A   N/A     July 2004   General Service   1.5"   2   2   38 N/A   N/A     July 2004   General Service   1.5"   2   2   38 N/A   N/A     July 2005   General Service   1.5"   2   2   38 N/A   N/A     November 2004   General Service   1.5"   2   2   38 N/A   N/A     November 2004   General Service   1.5"   2   2   38 N/A   N/A     November 2004   General Service   1.5"   2   2   38 N/A   N/A     November 2005   General Service   1.5"   2   2   38 N/A   N/A     November 2006   Gene			-		·			
January 2008   General Service   1"   1   33 N/A   N/A   February 2008   General Service   1"   1   31 N/A   N/A   N/A   April 2008   General Service   1"   1   36 N/A   N/A   April 2008   General Service   1"   1   48 N/A   N/A   April 2008   General Service   1"   1   63 N/A   N/A   N/A   April 2008   General Service   1"   1   63 N/A			I"		ı			
February 2008 General Service I" I 31 N/A N/A March 2008 General Service I" I 48 N/A N/A April 2008 General Service I" I 48 N/A N/A April 2008 General Service I" I 48 N/A N/A April 2008 General Service I" I 5 1 63 N/A N/A N/A May 2008 General Service I" I 66 N/A N/A N/A N/A N/A N/A N/A N/A N/A September 2008 General Service I" I 66 I 79 N/A			1"		1	33 N/A		
April 2008         General Service         1"         1         48 N/A         N/A           May 2008         General Service         1"         15         33 N/A         N/A           July 2008         General Service         1"         16         179 N/A         N/A           July 2008         General Service         1"         16         179 N/A         N/A           August 2008         General Service         1"         16         47 N/A         N/A           September 2008         General Service         1"         16         47 N/A         N/A           October 2008         General Service         1"         16         49 N/A         N/A           November 2008         General Service         1"         16         49 N/A         N/A           December 2008         General Service         1"         16         49 N/A         N/A           January 2004         General Service         1.5"         2         83 N/A         N/A           February 2004         General Service         1.5"         2         75 N/A         N/A           April 2004         General Service         1.5"         2         119 N/A         N/A           June 2004         <	-	General Service	1"		1	31 N/A	N/A	
May 2008         General Service         1"         1         63 N/A         N/A           June 2008         General Service         1"         15         33 N/A         N/A           July 2008         General Service         1"         16         179 N/A         N/A           August 2008         General Service         1"         16         57 N/A         N/A           September 2008         General Service         1"         16         47 N/A         N/A           November 2008         General Service         1"         16         49 N/A         N/A           November 2008         General Service         1"         16         49 N/A         N/A           December 2008         General Service         1"         16         49 N/A         N/A           December 2008         General Service         1."         16         49 N/A         N/A           January 2004         General Service         1.5"         2         83 N/A         N/A           January 2004         General Service         1.5"         2         75 N/A         N/A           April 2004         General Service         1.5"         2         119 N/A         N/A           April 2004	March 2008	General Service	1"		1	36 N/A	N/A	
June 2008   General Service   1"   15   33 N/A   N/A     July 2008   General Service   1"   16   179 N/A   N/A     August 2008   General Service   1"   16   57 N/A   N/A     September 2008   General Service   1"   16   47 N/A   N/A     September 2008   General Service   1"   16   49 N/A   N/A     November 2008   General Service   1"   16   49 N/A   N/A     December 2008   General Service   1"   16   49 N/A   N/A     December 2008   General Service   1"   16   49 N/A   N/A     December 2008   General Service   1.5"   16   49 N/A   N/A     December 2009   General Service   1.5"   2   33 N/A   N/A     N/A     December 2004   General Service   1.5"   2   75 N/A   N/A     March 2004   General Service   1.5"   2   76 N/A   N/A     March 2004   General Service   1.5"   2   119 N/A   N/A     May 2004   General Service   1.5"   2   119 N/A   N/A     May 2004   General Service   1.5"   2   199 N/A   N/A     June 2004   General Service   1.5"   2   2   32 N/A   N/A     June 2004   General Service   1.5"   2   2   32 N/A   N/A     June 2004   General Service   1.5"   2   2   32 N/A   N/A     August 2004   General Service   1.5"   2   2   32 N/A   N/A     September 2004   General Service   1.5"   2   2   32 N/A   N/A     September 2004   General Service   1.5"   2   2   32 N/A   N/A     November 2004   General Service   1.5"   2   2   32 N/A   N/A     December 2004   General Service   1.5"   2   115 N/A   N/A     December 2004   General Service   1.5"   2   115 N/A   N/A     December 2005   General Service   1.5"   2   149 N/A   N/A     November 2006   General Service   1.5"   2   18 N/A   N/A     November 2007   General Service   1.5"   2   18 N/A   N/A     November 2009   General Service   1.5"   2   18 N/A   N/A     November 2009   General Service   1.5"   2   18 N/A   N/A     April 2005   General Service   1.5"   2   18 N/A   N/A     April 2005   General Service   1.5"   2   18 N/A   N/A     April 2005   General Service   1.5"   2   18 N/A   N/A     April 2005   General Service   1.5"   2   18 N/A   N/A     April 2005	April 2008	General Service	1"		1	48 N/A	N/A	
July 2008         General Service         1"         16         179 N/A         N/A           August 2008         General Service         1"         16         57 N/A         N/A           September 2008         General Service         1"         16         47 N/A         N/A           October 2008         General Service         1"         16         49 N/A         N/A           November 2008         General Service         1"         16         49 N/A         N/A           December 2008         General Service         1."         16         49 N/A         N/A           January 2004         General Service         1.5"         2         83 N/A         N/A           January 2004         General Service         1.5"         2         75 N/A         N/A           April 2004         General Service         1.5"         2         76 N/A         N/A           April 2004         General Service         1.5"         2         119 N/A         N/A           May 2004         General Service         1.5"         2         99 N/A         N/A           July 2004         General Service         1.5"         2         114 N/A         N/A           August 2004	May 2008	General Service						
August 2008 General Service 1" 16 57 N/A N/A September 2008 General Service 1" 16 47 N/A N/A N/A N/A November 2008 General Service 1" 16 49 N/A N/A N/A N/A November 2008 General Service 1" 16 49 N/A N/A N/A N/A December 2008 General Service 1" 16 49 N/A N/A N/A N/A December 2008 General Service 1" 16 49 N/A N/A N/A N/A December 2008 General Service 1" 16 49 N/A N/A N/A N/A December 2008 General Service 1.5" 2 83 N/A N/A N/A N/A March 2004 General Service 1.5" 2 75 N/A N/A N/A March 2004 General Service 1.5" 2 76 N/A N/A N/A April 2004 General Service 1.5" 2 119 N/A	June 2008	General Service					N/A	
September 2008         General Service         1"         16         47 N/A         N/A           October 2008         General Service         1"         16         49 N/A         N/A           November 2008         General Service         1"         16         49 N/A         N/A           December 2008         General Service         1"         16         49 N/A         N/A           January 2004         General Service         1.5"         2         83 N/A         N/A           February 2004         General Service         1.5"         2         75 N/A         N/A           March 2004         General Service         1.5"         2         76 N/A         N/A           April 2004         General Service         1.5"         2         119 N/A         N/A           May 2004         General Service         1.5"         2         19 N/A         N/A           Mule 2004         General Service         1.5"         2         114 N/A         N/A           July 2004         General Service         1.5"         2         114 N/A         N/A           August 2004         General Service         1.5"         2         69 N/A         N/A           October 2004	•							
October 2008         General Service         1"         16         49 N/A         N/A           November 2008         General Service         1"         16         49 N/A         N/A           December 2008         General Service         1"         16         49 N/A         N/A           January 2004         General Service         1.5"         2         83 N/A         N/A           January 2004         General Service         1.5"         2         75 N/A         N/A           March 2004         General Service         1.5"         2         76 N/A         N/A           April 2004         General Service         1.5"         2         119 N/A         N/A           May 2004         General Service         1.5"         2         99 N/A         N/A           July 2004         General Service         1.5"         2         114 N/A         N/A           July 2004         General Service         1.5"         2         82 N/A         N/A           August 2004         General Service         1.5"         2         82 N/A         N/A           August 2004         General Service         1.5"         2         69 N/A         N/A           October 2004	•							
November 2008   General Service   1"   16   49 N/A   N/A	•							
December 2008         General Service         1"         16         49 N/A         N/A           January 2004         General Service         1.5"         2         83 N/A         N/A           February 2004         General Service         1.5"         2         75 N/A         N/A           March 2004         General Service         1.5"         2         119 N/A         N/A           April 2004         General Service         1.5"         2         199 N/A         N/A           May 2004         General Service         1.5"         2         99 N/A         N/A           Jule 2004         General Service         1.5"         2         114 N/A         N/A           July 2004         General Service         1.5"         2         82 N/A         N/A           August 2004         General Service         1.5"         2         82 N/A         N/A           August 2004         General Service         1.5"         2         69 N/A         N/A           N/A         October 2004         General Service         1.5"         2         128 N/A         N/A           November 2004         General Service         1.5"         2         115 N/A         N/A								
January 2004   General Service   1.5"   2   83 N/A   N/A     February 2004   General Service   1.5"   2   75 N/A   N/A     March 2004   General Service   1.5"   2   76 N/A   N/A     April 2004   General Service   1.5"   2   119 N/A   N/A     May 2004   General Service   1.5"   2   99 N/A   N/A     May 2004   General Service   1.5"   2   99 N/A   N/A     July 2004   General Service   1.5"   2   114 N/A   N/A     July 2004   General Service   1.5"   2   82 N/A   N/A     July 2004   General Service   1.5"   2   82 N/A   N/A     Neugast 2004   General Service   1.5"   2   76 N/A   N/A     September 2004   General Service   1.5"   2   69 N/A   N/A     November 2004   General Service   1.5"   2   128 N/A   N/A     November 2004   General Service   1.5"   2   115 N/A   N/A     November 2004   General Service   1.5"   2   147 N/A   N/A     January 2005   General Service   1.5"   2   149 N/A   N/A     February 2005   General Service   1.5"   2   188 N/A   N/A     March 2005   General Service   1.5"   2   184 N/A   N/A     March 2005   General Service   1.5"   2   184 N/A   N/A     May 2005   General Service   1.5"   2   184 N/A   N/A     July 2005   General Service   1.5"   2   83 N/A   N/A     June 2005   General Service   1.5"   2   83 N/A   N/A     June 2005   General Service   1.5"   2   83 N/A   N/A     June 2005   General Service   1.5"   2   66 N/A   N/A     July 2005   General Service   1.5"   2   66 N/A   N/A     July 2005   General Service   1.5"   2   66 N/A   N/A     July 2005   General Service   1.5"   2   66 N/A   N/A     July 2005   General Service   1.5"   2   66 N/A   N/A     July 2005   General Service   1.5"   2   66 N/A   N/A     July 2005   General Service   1.5"   2   70 N/A   N/A     July 2005   General Service   1.5"   2   70 N/A   N/A     July 2005   General Service   1.5"   2   70 N/A   N/A								
February 2004         General Service         1.5"         2         75 N/A         N/A           March 2004         General Service         1.5"         2         76 N/A         N/A           April 2004         General Service         1.5"         2         119 N/A         N/A           May 2004         General Service         1.5"         2         99 N/A         N/A           June 2004         General Service         1.5"         2         114 N/A         N/A           July 2004         General Service         1.5"         2         82 N/A         N/A           August 2004         General Service         1.5"         2         69 N/A         N/A           August 2004         General Service         1.5"         2         69 N/A         N/A           N/A         October 2004         General Service         1.5"         2         128 N/A         N/A           November 2004         General Service         1.5"         2         115 N/A         N/A           December 2004         General Service         1.5"         2         147 N/A         N/A           January 2005         General Service         1.5"         2         149 N/A         N/A	December 2008	General Service	L"		10	47 N/A	IN/A	
February 2004         General Service         1.5"         2         75 N/A         N/A           March 2004         General Service         1.5"         2         76 N/A         N/A           April 2004         General Service         1.5"         2         119 N/A         N/A           May 2004         General Service         1.5"         2         99 N/A         N/A           June 2004         General Service         1.5"         2         114 N/A         N/A           July 2004         General Service         1.5"         2         82 N/A         N/A           August 2004         General Service         1.5"         2         76 N/A         N/A           N/A         General Service         1.5"         2         69 N/A         N/A           November 2004         General Service         1.5"         2         128 N/A         N/A           November 2004         General Service         1.5"         2         115 N/A         N/A           December 2004         General Service         1.5"         2         147 N/A         N/A           January 2005         General Service         1.5"         2         149 N/A         N/A           February 2005	January 2004	General Service	1.5"		2	83 N/A	N/A	
March 2004         General Service         1.5"         2         76 N/A         N/A           April 2004         General Service         1.5"         2         119 N/A         N/A           May 2004         General Service         1.5"         2         99 N/A         N/A           June 2004         General Service         1.5"         2         114 N/A         N/A           July 2004         General Service         1.5"         2         82 N/A         N/A           August 2004         General Service         1.5"         2         69 N/A         N/A           August 2004         General Service         1.5"         2         69 N/A         N/A           October 2004         General Service         1.5"         2         128 N/A         N/A           November 2004         General Service         1.5"         2         115 N/A         N/A           November 2004         General Service         1.5"         2         147 N/A         N/A           January 2005         General Service         1.5"         2         147 N/A         N/A           February 2005         General Service         1.5"         2         88 N/A         N/A           March 2005 <td></td> <td></td> <td></td> <td></td> <td></td> <td></td> <td></td>								
April 2004         General Service         1.5"         2         119 N/A         N/A           May 2004         General Service         1.5"         2         99 N/A         N/A           June 2004         General Service         1.5"         2         114 N/A         N/A           July 2004         General Service         1.5"         2         82 N/A         N/A           August 2004         General Service         1.5"         2         76 N/A         N/A           September 2004         General Service         1.5"         2         69 N/A         N/A           November 2004         General Service         1.5"         2         128 N/A         N/A           November 2004         General Service         1.5"         2         115 N/A         N/A           November 2004         General Service         1.5"         2         147 N/A         N/A           January 2005         General Service         1.5"         2         147 N/A         N/A           February 2005         General Service         1.5"         2         88 N/A         N/A           March 2005         General Service         1.5"         2         2         184 N/A         N/A	•							
May 2004         General Service         1.5"         2         99 N/A         N/A           June 2004         General Service         1.5"         2         114 N/A         N/A           July 2004         General Service         1.5"         2         82 N/A         N/A           August 2004         General Service         1.5"         2         76 N/A         N/A           September 2004         General Service         1.5"         2         69 N/A         N/A           October 2004         General Service         1.5"         2         128 N/A         N/A           November 2004         General Service         1.5"         2         115 N/A         N/A           November 2004         General Service         1.5"         2         147 N/A         N/A           January 2005         General Service         1.5"         2         149 N/A         N/A           February 2005         General Service         1.5"         2         88 N/A         N/A           March 2005         General Service         1.5"         2         25 N/A         N/A           April 2005         General Service         1.5"         2         184 N/A         N/A           May 2005 <td></td> <td></td> <td></td> <td></td> <td>~</td> <td>110 2004</td> <td>2014</td>					~	110 2004	2014	
June 2004         General Service         1.5"         2         114 N/A         N/A           July 2004         General Service         1.5"         2         82 N/A         N/A           August 2004         General Service         1.5"         2         76 N/A         N/A           September 2004         General Service         1.5"         2         69 N/A         N/A           October 2004         General Service         1.5"         2         128 N/A         N/A           November 2004         General Service         1.5"         2         115 N/A         N/A           November 2004         General Service         1.5"         2         147 N/A         N/A           December 2004         General Service         1.5"         2         147 N/A         N/A           January 2005         General Service         1.5"         2         149 N/A         N/A           February 2005         General Service         1.5"         2         88 N/A         N/A           March 2005         General Service         1.5"         2         25 N/A         N/A           May 2005         General Service         1.5"         2         184 N/A         N/A           June 20								
July 2004         General Service         1.5"         2         82 N/A         N/A           August 2004         General Service         1.5"         2         76 N/A         N/A           September 2004         General Service         1.5"         2         69 N/A         N/A           October 2004         General Service         1.5"         2         128 N/A         N/A           November 2004         General Service         1.5"         2         115 N/A         N/A           December 2004         General Service         1.5"         2         147 N/A         N/A           January 2005         General Service         1.5"         2         149 N/A         N/A           February 2005         General Service         1.5"         2         88 N/A         N/A           March 2005         General Service         1.5"         2         2         25 N/A         N/A           April 2005         General Service         1.5"         2         184 N/A         N/A           May 2005         General Service         1.5"         2         83 N/A         N/A           June 2005         General Service         1.5"         2         66 N/A         N/A								
August 2004         General Service         1.5"         2         76 N/A         N/A           September 2004         General Service         1.5"         2         69 N/A         N/A           October 2004         General Service         1.5"         2         128 N/A         N/A           November 2004         General Service         1.5"         2         115 N/A         N/A           December 2004         General Service         1.5"         2         147 N/A         N/A           January 2005         General Service         1.5"         2         149 N/A         N/A           February 2005         General Service         1.5"         2         88 N/A         N/A           March 2005         General Service         1.5"         2         25 N/A         N/A           April 2005         General Service         1.5"         2         184 N/A         N/A           May 2005         General Service         1.5"         2         83 N/A         N/A           July 2005         General Service         1.5"         2         80 N/A         N/A           July 2005         General Service         1.5"         2         66 N/A         N/A           July 2005 <td></td> <td></td> <td></td> <td></td> <td></td> <td></td> <td></td>								
September 2004   General Service   1.5"   2   69 N/A   N/A								
November 2004         General Service         1.5"         2         115 N/A         N/A           December 2004         General Service         1.5"         2         147 N/A         N/A           January 2005         General Service         1.5"         2         149 N/A         N/A           February 2005         General Service         1.5"         2         88 N/A         N/A           March 2005         General Service         1.5"         2         184 N/A         N/A           April 2005         General Service         1.5"         2         184 N/A         N/A           May 2005         General Service         1.5"         2         83 N/A         N/A           June 2005         General Service         1.5"         2         66 N/A         N/A           July 2005         General Service         1.5"         2         70 N/A         N/A	_				2			
December 2004         General Service         1.5"         2         147 N/A         N/A           January 2005         General Service         1.5"         2         149 N/A         N/A           February 2005         General Service         1.5"         2         88 N/A         N/A           March 2005         General Service         1.5"         2         25 N/A         N/A           April 2005         General Service         1.5"         2         184 N/A         N/A           May 2005         General Service         1.5"         2         83 N/A         N/A           June 2005         General Service         1.5"         2         66 N/A         N/A           July 2005         General Service         1.5"         2         70 N/A         N/A								
Ianuary 2005         General Service         1.5"         2         149 N/A         N/A           February 2005         General Service         1.5"         2         88 N/A         N/A           March 2005         General Service         1.5"         2         25 N/A         N/A           April 2005         General Service         1.5"         2         184 N/A         N/A           May 2005         General Service         1.5"         2         83 N/A         N/A           Iune 2005         General Service         1.5"         2         66 N/A         N/A           Iuly 2005         General Service         1.5"         2         70 N/A         N/A								
February 2005         General Service         1.5"         2         88 N/A         N/A           March 2005         General Service         1.5"         2         25 N/A         N/A           April 2005         General Service         1.5"         2         184 N/A         N/A           May 2005         General Service         1.5"         2         83 N/A         N/A           June 2005         General Service         1.5"         2         66 N/A         N/A           July 2005         General Service         1.5"         2         70 N/A         N/A								
March 2005         General Service         1.5"         2         25 N/A         N/A           April 2005         General Service         1.5"         2         184 N/A         N/A           May 2005         General Service         1.5"         2         83 N/A         N/A           June 2005         General Service         1.5"         2         66 N/A         N/A           July 2005         General Service         1.5"         2         70 N/A         N/A	-							
April 2005         General Service         1.5"         2         184 N/A         N/A           May 2005         General Service         1.5"         2         83 N/A         N/A           June 2005         General Service         1.5"         2         66 N/A         N/A           July 2005         General Service         1.5"         2         70 N/A         N/A	-							
May 2005         General Service         1.5"         2         83 N/A         N/A           June 2005         General Service         1.5"         2         66 N/A         N/A           July 2005         General Service         1.5"         2         70 N/A         N/A								
June 2005         General Service         1.5"         2         66 N/A         N/A           July 2005         General Service         1.5"         2         70 N/A         N/A	•							
July 2005         General Service         1.5"         2         70 N/A         N/A								
August 2005 Congred Consists 1.5% 2 42.304								
August 2005 General Service 1.5" 2 62 N/A N/A Sentember 2005 General Service 1.5" 2 59 N/A N/A	•							
September 2005 General Service 1.5" 2 59 N/A N/A	acpiember 2003	General Service	1.3		2	39 IVA	DV A	

				W. W. W. G. W. O. H.			
	•			Gals Sold Block 1		onthly Water Gallon	
Month/Yr	Customer Class	Meter Size	No of Bills	(000,8)		Gals Sold Block 2 (000's)	Gals Sold Block 3 (000's)
October 2005	General Service	1.5"		2	58	N/A	N/A
November 2005	General Service	1.5"		2		N/A	N/A
December 2005	General Service	1.5"		2	68	N/A	N/A
January 2006	General Service	1.5"		3	150	N/A	N/A
February 2006	General Service	1.5"		2	97	N/A	N/A
March 2006	General Service	1.5"		2	106		N/A
April 2006	General Service	1.5"		2	114		N/A
May 2006	General Service	1.5"		1		N/A	N/A
June 2006	General Service	1.5"		1		N/A	N/A
July 2006	General Service	1.5"		1		N/A	N/A
August 2006 September 2006	General Service	1.5" 1.5"		1		N/A	N/A
October 2006	General Service General Service	1.5"		1		N/A N/A	N/A N/A
November 2006	General Service	1.5"		1		N/A	N/A
December 2006	General Service	1.5"		i		N/A	N/A
January 2007	General Service	1.5"		i		N/A	N/A
February 2007	General Service	1.5"		1		N/A	N/A
March 2007	General Service	1.5"		2		N/A	N/A
April 2007	General Service	1.5"			247		N/A
May 2007	General Service	1.5"		2		N/A	N/A
June 2007	General Service	1.5"		2		N/A	N/A
July 2007	General Service	1.5"		2		N/A	N/A
August 2007	General Service	1.5"		2		N/A	N/A
September 2007	General Service	1.5"		3	46	N/A	N/A
October 2007	General Service	1.5"		1	37	N/A	N/A
November 2007	General Service	1.5"		1	55	N/A	N/A
December 2007	General Service	1.5"		1	44	N/A	N/A
anuary 2008	General Service	1.5"		1	53	N/A	N/A
ebruary 2008	General Service	1.5"		1	60	N/A	N/A
March 2008	General Service	1.5"		1		N/A	N/A
April 2008	General Service	1.5"		1		N/A	N/A
May 2008	General Service	1.5"		1		N/A	N/A
une 2008	General Service	1.5"			248		N/A
luly 2008	General Service	1.5"		4		N/A	N/A
August 2008	General Service	1.5"			149		N/A
September 2008	General Service	1.5"		4	123		N/A
October 2008	General Service	1.5"	•	4	105		N/A
November 2008	General Service	1.5"		4		N/A	N/A
December 2008	General Service	1.5"		4	102	N/A	N/A
January 2004	General Service Irrigation	5/8"		15	24	N/A	N/A
February 2004	General Service Irrigation	5/8"		15	7	N/A	N/A
March 2004	General Service Irrigation	5/8"		15	4	N/A	N/A
April 2004	General Service Irrigation	5/8"		15	15	N/A	N/A
May 2004	General Service Irrigation	5/8"		15	25	N/A	N/A
une 2004	General Service Irrigation	5/8"		15	31	N/A	N/A
uly 2004	General Service Irrigation	5/8"		15	27	N/A	N/A
August 2004	General Service Irrigation	5/8"		15		N/A	N/A
September 2004	General Service Irrigation	5/8"		15		N/A	N/A
October 2004	General Service Irrigation	5/8"		15		N/A	N/A
November 2004	General Service Irrigation	5/8"		15		N/A	N/A
December 2004	General Service Irrigation	5/8"		15		N/A	N/A
anuary 2005	General Service Irrigation	5/8"		15		N/A	N/A
ebruary 2005	General Service Irrigation	5/8"		15		N/A N/A	N/A N/A
March 2005 April 2005	General Service Irrigation	5/8" 5/8"		15 15		N/A N/A	N/A
лрги 2005 Иау 2005	General Service Irrigation General Service Irrigation	5/8" 5/8"		15		N/A N/A	N/A N/A
une 2005	General Service Irrigation	5/8"		15		N/A	N/A
uly 2005	General Service Irrigation	5/8"		15		N/A	N/A
August 2005	General Service Irrigation	5/8"		15		N/A	N/A
September 2005	General Service Irrigation	5/8"		15		N/A	N/A
October 2005	General Service Irrigation	5/8"		16		N/A	N/A
November 2005	General Service Irrigation	5/8"		16		N/A	N/A
December 2005	General Service Irrigation	5/8"		16		N/A	N/A
anuary 2006	General Service Irrigation	5/8"		16		N/A	N/A
ebruary 2006	General Service Irrigation	5/8"		16		N/A	N/A
March 2006	General Service Irrigation	5/8"		16		N/A	N/A
Walti 2000	Constant Der vice minganom			10	,		14/21

					Monthly Water Gallons Sold		
				Gals Sold Block 1	Gals Sold Block		
1onth/Yr	Customer Class	Meter Size	No of Bills	(000's)	(000's)	(000's)	
fay 2006	General Service Irrigation	5/8"		16	42 N/A	N/A	
une 2006	General Service Irrigation	5/8"		16	37 N/A	N/A	
uly 2006	General Service Irrigation	5/8"		16	13 N/A	N/A	
ugust 2006	General Service Irrigation	5/8"		16	3 N/A	N/A	
eptember 2006	General Service Irrigation	5/8"		16	10 N/A	N/A	
ctober 2006	General Service Irrigation	5/8"		16	2 N/A	N/A	
ovember 2006	General Service Irrigation	5/8"		16	79 N/A	N/A	
ecember 2006	General Service Irrigation	5/8"		16	9 N/A	N/A	
muary 2007	General Service Irrigation	5/8"		16	11 N/A	N/A	
ebruary 2007	General Service Irrigation	5/8"		16	4 N/A	N/A	
larch 2007	General Service Irrigation	5/8"		16	12 N/A	N/A	
pril 2007	General Service Irrigation	5/8"		16	29 N/A	N/A	
lay 2007	General Service Irrigation	5/8"		16	25 N/A	N/A	
ine 2007	General Service Irrigation	5/8"		16	25 N/A	N/A	
ily 2007	General Service Irrigation	5/8"		16	3 N/A	N/A	
ugust 2007	General Service Irrigation	5/8"		16	5 N/A	N/A	
eptember 2007	General Service Irrigation	5/8"		16	7 N/A	N/A	
ctober 2007	General Service Irrigation	5/8"		16	5 N/A	N/A	
ovember 2007	General Service Irrigation	5/8"		16	1 N/A	N/A	
ecember 2007	General Service Irrigation	5/8"		16	6 N/A	N/A	
nuary 2008	General Service Irrigation	5/8"		16	6 N/A	N/A	
ebruary 2008	General Service Irrigation	5/8"		16	6 N/A	N/A	
larch 2008	General Service Irrigation	5/8"		16	3 N/A	N/A	
pril 2008	General Service Irrigation	5/8"		16	7 N/A	N/A	
ay 2008	General Service Irrigation	5/8"		16	7 N/A	N/A	
ine 2008	General Service Irrigation	5/8"		0	0 N/A	N/A	
ly 2008	General Service Irrigation	5/8"		0	0 N/A	N/A	
ugust 2008	General Service Irrigation	5/8"		0	0 N/A	N/A	
eptember 2008	General Service Irrigation	5/8"		0	0 N/A	N/A	
ctober 2008	General Service Irrigation	5/8"		0	0 N/A	N/A	
ovember 2008	General Service Irrigation	5/8"		0	0 N/A	N/A	
ecember 2008	General Service Irrigation	5/8"		0	0 N/A	N/A	
nuary 2004	General Service Irrigation	1"		14	0 N/A	N/A	
ebruary 2004	General Service Irrigation	1"		14	3 N/A	N/A	
arch 2004	General Service Irrigation	]"		14	1 N/A	N/A	
pril 2004	General Service Irrigation	1 1"		14	4 N/A	N/A	
prii 2004 lay 2004	General Service Irrigation	1 1"		14	4 N/A	N/A N/A	
nay 2004 nne 2004	General Service Irrigation	1"		14	8 N/A	N/A N/A	
ily 2004	General Service Irrigation	1"		14	4 N/A	N/A N/A	
ugust 2004	General Service Irrigation	1"		14	2 N/A	N/A	
_	_	1 1"		14	0 N/A	N/A N/A	
eptember 2004	General Service Irrigation	1"		14	0 N/A	N/A N/A	
ctober 2004	General Service Irrigation	, 1"		14	4 N/A	N/A	
ovember 2004 ecember 2004	General Service Irrigation General Service Irrigation	1"		14	4 N/A 5 N/A	N/A	
	•	1 ["		14	3 N/A 12 N/A	N/A N/A	
nuary 2005 ebruary 2005	General Service Irrigation	1 1"		14	12 N/A 11 N/A	N/A N/A	
arch 2005	General Service Irrigation General Service Irrigation	1 1*		14	11 N/A 12 N/A	N/A	
pril 2005	General Service Irrigation	1"		14	12 N/A 18 N/A	N/A	
prii 2003 lay 2005	General Service Irrigation	1"		14	10 N/A	N/A	
ay 2005 ne 2005	General Service Irrigation General Service Irrigation	l"		14	2 N/A	N/A N/A	
ly 2005	General Service Irrigation	1"		14	0 N/A	N/A	
ugust 2005	General Service Irrigation	1"		14	0 N/A	N/A	
eptember 2005	General Service Irrigation	1"		14	2 N/A	N/A N/A	
ctober 2005	General Service !rrigation	1"		14	8 N/A	N/A	
ovember 2005	General Service Irrigation	! !"		14	13 N/A	N/A	
ecember 2005	General Service Irrigation	1"		14	15 N/A	N/A	
nuary 2006	General Service Irrigation	i"		14	3 N/A	N/A	
bruary 2006	General Service Irrigation	i"		14	5 N/A	N/A	
arch 2006	General Service Irrigation	l"		14	17 N/A	N/A	
pril 2006	General Service Irrigation	1"		14	20 N/A	N/A	
ay 2006	General Service Irrigation	' !"		14	19 N/A	N/A	
ле 2006	General Service Irrigation	1"		14	19 N/A	N/A	
lly 2006	General Service Irrigation	i"		14	8 N/A	N/A	
ugust 2006	General Service Irrigation	i"		14	l N/A	N/A	
eptember 2006	General Service Irrigation	i"		14	0 N/A	N/A	
ctober 2006	General Service Irrigation	i"		14	1 N/A	N/A	

Month/Yr	Customer Class	Meter Size	Gais Sold Block 1 No of Bills (000's)	Monthly Water Gallons Sold Gals Sold Block 2 G (000's) ((	Sold Gals Sold Block 3 (000's)
December 2006	General Service Irrigation	1 1	<u></u>	3 N/A	N/A
February 2007	General Service Irrigation	<b>∵</b> -	14	O N/A	N/A
March 2007	General Service Irrigation	7	14	7 N/A	N/A
April 2007 May 2007	General Service Irrigation	; ;	2 4	6 N/A	N A
June 2007	General Service Irrigation	7 -	14	4 N/A	Z Z
uly 2007	General Service Irrigation	<u> </u>	14 14	2 N/A	Z Z
August 2007	General Service Imigation	7	14	0 N/A	N/A
September 2007	General Service Irrigation	٦,	14	1 N/A	N/A
October 2007	General Service Imigation	<u>.</u>	7 4	ONA	Z Z
November 2007 December 2007	General Service Irrigation		14	I N/A	Z Z
lanuary 2008	General Service Imigation		14	1 N/A	Z/A
February 2008	General Service Irrigation	<b>-</b>	15	45 N/A	N/A
March 2008	General Service Irrigation	٦,	15	49 N/A	N/A
April 2008	General Service Irrigation	·-	15	12 N/A	N/A
May 2008	General Service Irrigation	7	15	13 N/A	N/A
une 2008	General Service Irrigation	1"	0	0 N/A	N/A
July 2008	General Service Irrigation	7	•	0 N/A	N/A
August 2008	General Service Irrigation	-	•	0 N/A	Z Z
September 2008	General Service Imigation	i ¬	~ <b>~</b>	ONA	Z
October 2008	General Service Irrigation	: =	· •	0 N/A	Z Z
December 2008	General Service Irrigation	<u>-</u> -	0 4	0 N/A	N/A
anuary 2004	General Service Irrigation	1.5"	2	45 N/A	Z N
February 2004	General Service Irrigation	1.5**	2	15 N/A	N/A
March 2004	General Service Irrigation	1.5"	2	14 N/A	N/A
April 2004	General Service Irrigation	1.5	, io	36 N/A	X
hine 2004	General Service Irrigation	1.5	2 6	68 N/A	Z Z
uly 2004	General Service Irrigation	1.5	2	62 N/A	N/A
August 2004	General Service Irrigation	1.5"	. 2	37 N/A	N/A
September 2004	General Service Irrigation	1.5"	2	0 N/A	X X
Vovember 2004	General Service Irrigation	1.54	2	36 N/A	Z Z
December 2004	General Service Irrigation	1.5"	2	109 N/A	N/A
anuary 2005	General Service Irrigation	1.5"	2	41 N/A	N/A
February 2005	General Service Irrigation	1.5	2 (2	54 N/A	N/A
Anril 2005	General Service Imigation	1.5	- ^	43 N/A	Z
May 2005	General Service Irrigation	1.5	2	137 N/A	N/A
une 2005	General Service Irrigation	1.5*	2	78 N/A	N/A
July 2005	General Service Irrigation	<u>,</u> .,	<b>3</b> N	44 N/A	 
September 2005	General Service Irrigation	المِ الْ	2	28 N/A	N Z
October 2005	General Service Irrigation	1.5"	2	113 N/A	Z/A
November 2005	General Service Irrigation	1.5"	2	39 N/A	N/A
December 2005	General Service Irrigation	<u>,</u> :-	ນຸ	63 N/A	X X
February 2006	General Service Irrigation	ائي آ	2	36 N/A	Z 2
March 2006	General Service Irrigation	1.5"	2 1	22 N/A	N/A
April 2006	General Service Irrigation	1.5"	2	23 N/A	N/A
May 2006	General Service Irrigation	1.5	ນ ເພ	102 N/A	Z N
1106 2006 1106 2000	General Service Irrigation	1 5	ນ ເ	107 N/A	Z Z
August 2006	General Service Irrigation	1, 1	w w	144 N/A	ZZ
September 2006	General Service Irrigation	1.5*	ယ္	105 N/A	Z Z
October 2006	General Service Irrigation	1.5"	ω.	44 N/A	N/A
November 2006	General Service Irrigation	1.5"	3	100 N/A	N/A
December 2006	General Service Irrigation	1.5"	က လ	57 N/A	N/A
January 2007	General Service Irrigation	<u>ب</u> آب	با در	19 N/A	ZZ
March 2007	General Service Irrigation	1.5"	ىن د	139 N/A	Z S
April 2007	General Service Irrigation	1.5"	3	62 N/A	N/A
May 2007	General Service Irrigation	1.5	دري ،	50 N/A	Z/A
une 200/	General Service Irrigation	ن	ţ	96 N/A	Z/A

					Monthly Water Gallon	s Sold
Month/V-	Customer Class	Matur Fina	No -fp:n-	Gals Sold Block 1 (000's)	Gals Sold Block 2 (000's)	Gals Sold Block 3 (000's)
Month/Yr July 2007	Customer Class General Service Irrigation	Meter Size	No of Bills	3 3	54 N/A	N/A
August 2007	General Service Irrigation	1.5"		3	51 N/A	N/A
September 2007	General Service Irrigation	1.5**		3	59 N/A	N/A
October 2007	General Service Irrigation	1.5"		3	53 N/A	N/A
November 2007	General Service Irrigation	1.5"		3	23 N/A	N/A
December 2007	General Service Irrigation	1.5*		3	71 N/A	N/A
January 2008	General Service Irrigation	1.5"		3	81 N/A	N/A
February 2008 March 2008	General Service Irrigation General Service Irrigation	1.5" 1.5"		3	30 N/A 32 N/A	N/A N/A
April 2008	General Service Irrigation	1.5"		3	35 N/A	N/A
May 2008	General Service Irrigation	1.5"		3	94 N/A	N/A
June 2008	General Service Irrigation	1.5"		0	0 N/A	N/A
July 2008	General Service Irrigation	1.5"		0	0 N/A	N/A
August 2008	General Service Irrigation	1.5"		0	0 N/A	N/A
September 2008	General Service Irrigation	1.5"		0	0 N/A	N/A
October 2008	General Service Irrigation	1.5"		0	0 N/A	N/A
November 2008 December 2008	General Service Irrigation General Service Irrigation	1.5" 1.5"		0	0 N/A 0 N/A	N/A N/A
December 2000	Ocherar Service III gatton	1.5		v	UNIX	IN A
January 2004	General Service Irrigation	2"			127 N/A	N/A
February 2004 March 2004	General Service Irrigation General Service Irrigation	2" 2"		4 4	0 N/A 78 N/A	N/A N/A
April 2004	General Service Irrigation	2"			100 N/A	N/A N/A
May 2004	General Service Irrigation	2"			125 N/A	N/A
June 2004	General Service Irrigation	2"			411 N/A	N/A
July 2004	General Service Irrigation	2"			384 N/A	N/A
August 2004	General Service Irrigation	2"		4	183 N/A	N/A
September 2004	General Service Irrigation	2"		4	161 N/A	N/A
October 2004	General Service Irrigation	2"		4	57 N/A	N/A
November 2004	General Service !rrigation	2"			171 N/A	N/A
December 2004	General Service Irrigation	2"		4	423 N/A	N/A
January 2005 February 2005	General Service Irrigation General Service Irrigation	2" 2"		•	164 N/A 147 N/A	N/A N/A
March 2005	General Service Irrigation	2"			141 N/A	N/A
April 2005	General Service Irrigation	2"			380 N/A	N/A
May 2005	General Service Irrigation	2"			348 N/A	N/A
June 2005	General Service Irrigation	2"		4	232 N/A	N/A
July 2005	General Service Irrigation	2"			148 N/A	N/A
August 2005	General Service Irrigation	2"			209 N/A	N/A
September 2005	General Service Irrigation	2"		4	14 N/A	N/A
October 2005 November 2005	General Service Irrigation General Service Irrigation	2" 2"			247 N/A 122 N/A	N/A N/A
December 2005	General Service Irrigation	2"		•	172 N/A	N/A
January 2006	General Service Irrigation	2"			340 N/A	N/A
February 2006	General Service Irrigation	2"		4	149 N/A	N/A
March 2006	General Service Irrigation	2"		4	97 N/A	N/A
April 2006	General Service Irrigation	2"		4	188 N/A	N/A
May 2006	General Service Irrigation	2"			273 N/A	N/A
June 2006	General Service Irrigation	2" 2"			298 N/A	N/A
July 2006 August 2006	General Service Irrigation	2" 2"		4	442 N/A 122 N/A	N/A N/A
August 2006 September 2006	General Service Irrigation General Service Irrigation	2" 2"		4	122 N/A 236 N/A	N/A N/A
October 2006	General Service Irrigation	2"		4	93 N/A	N/A
November 2006	General Service Irrigation	2"			260 N/A	N/A
December 2006	General Service Irrigation	2"		4	173 N/A	N/A
January 2007	General Service Irrigation	2"		4	177 N/A	N/A
February 2007	General Service Irrigation	2"			202 N/A	N/A
March 2007 April 2007	General Service Irrigation General Service Irrigation	2" 2"		4	120 N/A 143 N/A	N/A N/A
May 2007	General Service Irrigation	2 2"			390 N/A	N/A N/A
June 2007	General Service Irrigation	2"			446 N/A	N/A
July 2007	General Service Irrigation	2"			226 N/A	N/A
August 2007	General Service Irrigation	2"			205 N/A	N/A
September 2007	General Service Irrigation	2"		4	299 N/A	N/A
October 2007	General Service Irrigation	2"			214 N/A	N/A
November 2007	General Service Irrigation	2"		4	153 N/A	N/A
December 2007	General Service Irrigation	2" 2"			200 N/A	N/A
January 2008	General Service Irrigation	2		4	184 N/A	N/A

Item 3: Water System Data

					Monthly Water Gallon	s Sold
Month/Yr	Customer Class	Meter Size	No of Bills	Gals Sold Block 1 (000's)	Gals Sold Block 2 (900's)	Gals Sold Block 3 (000's)
February 2008	General Service Irrigation	2"		4	132 N/A	N/A
March 2008	General Service Irrigation	2"		4	143 N/A	N/A
April 2008	General Service Irrigation	2"		4	156 N/A	N/A
May 2008	General Service Irrigation	2"		4	292 N/A	N/A
une 2008	General Service Irrigation	2"		4	699 N/A	N/A
uly 2008	General Service Irrigation	2"		4	310 N/A	N/A
August 2008	General Service Irrigation	2"		4	38 N/A	N/A
eptember 2008	General Service Irrigation	2"		4	33 N/A	N/A
October 2008	General Service Irrigation	2"		4	147 N/A	N/A
lovember 2008	General Service Irrigation	2**		4	181 N/A	N/A
December 2008	General Service Irrigation	2*		4	226 N/A	N/A

# Item 4 - Irrigation Customers

NAME	ADDRESS	START_DT END_DT	IRRG CUSTOMERS
CYPRESS LAKES IRRIG	ROBELLINI CT	3-Jun-99 NULL	IRRG
CYPRESS LAKES, POST OFC	CYPRESS LAKES DR	3-Jun-99 NULL	IRRG
CYPRESS LAKES ASSOCIATION	L/\$ #1 BIG CYPRESS BLVD	20-Apr-99 NULL	IRRG
CYPRESS LAKES, IRRIGATION	GOLFVIEW DR	14-Jun-99 NULL	IRRG
CYPRESS LAKES IRRG	MOORHEN DR	1-Jun-99 NULL	IRRG
CYPRESS LAKES, IRRIGATION	GREENVIEW CIR	3-Jun-99 NULL	IRRG
CYPRESS LAKES ASSOCIATION	CORNER OF PURPLE MARTIN DR	16-Jan-08 NULL	IRRG
CYPRESS LAKES, IRRIGATION	GOLFVIEW CIR	14-Jun-99 NULL	IRRG
CYPRESS LAKES ASSOCIATES	SAWGRASS IRRG	21-May-99 NULL	IRRG
CYPRESS LAKES, IRRIGATION	LAKE CIRCLE DR	26-May-99 NULL	IRRG
CYPRESS LAKES L/S #4	CYPRESS LAKES BLVD	13-May-99 NULL	IRRG
CYPRESS LAKES IRRG	MALLARD	19-Mar-99 NULL	IRRG
CYPRESS LAKES L/S #3	CYPRESS LAKES BLVD	27-Apr-99 NULL	IRRG
CYPRESS LAKES IRRG	SPATTERDOCK CT	27-May-99 NULL	IRRG
CYPRESS LAKES IRRG	LAKEVIEW TERR IRRG	2-Jun-99 NULL	IRRG
CYPRESS LAKES ASSOCIATION, CLUB HOUSE	CYPRESS LAKES BLVD	25-Mar-99 NULL	IRRG
CYPRESS LAKES SALES OFC, IRRIGATION	CYPRESS LAKES BLVD	29-Apr-99 NULL	IRRG
CYPRESS LAKES ASSOCIATION, CLUB HOUSE	CYPRESS LAKES BLVD	18-Mar-99 NULL	IRRG
CYPRESS LAKES ASSOC PHASE 7	CYPRESS LAKES BLVD	14-Dec-00 NULL	IRRG
CYPRESS LAKES ASSOCIATION, CLUB HOUSE	CYPRESS LAKES BLVD	18-Mar-99 NULL	IRRG
CYPRESS LAKES ASSOCIATES, ENTRANCE	CYPRESS LAKES BLVD	17-Oct-00 NULL	IRRG
CYPRESS LAKES ASSOCIATION	CYPRESS LAKES BLVD	23-Mar-99 NULL	IRRG
CYPRESS LAKES	IRRG BIG CYPRESS BLVD	8-Jan-99 NULL	IRRG
CYPRESS LAKES IRRG	SAND TRAP CIR	15-Jul-99 NULL	IRRG
CYPRESS LAKES IRRG	LITTLE CYPRESS DR	25-Feb-99 NULL	IRRG
CYPRESS LAKES ASSOC CULDASAC	SPIKERUSH CT	11-Jan-01 NULL	IRRG
CYPRESS LAKES ASSOC, CULDESAC	FOX BRANCH CT	14-Jul-05 NULL	IRRG
CYPRESS LAKES	IRRG BOGIE CIR	15-Jun-99 NULL	IRRG
CYPRESS LAKES ASSOCIATION, IRRIGATION	CYPRESS LAKES BLVD	13-Apr-99 NULL	IRRG
CYPRESS LAKES IRRIG	PRESWICK PASS	15-Jun-99 NULL	IRRG
CYPRESS LAKES, IRRIGATION	BIRDIE CIR	15-Jul-99 NULL	IRRG
CYPRESS LAKES	ENTRANCE IRRIGATION	8-Jan-99 NULL	IRRG
CYPRESS LAKES IRRG	PAR CIR	24-Jun-99 NULL	IRRG
CYPRESS LAKES IRRG	MOCKINGBIRD LN	22-Jun-99 NULL	IRRG
CYPRESS LAKES IRRG	SANDCRANE TRL	15-Jul-99 NULL	IRRG
CYPRESS LAKES, IRRIGATION	DUFFER CIR	13-Jul-99 NULL	IRRG
CYPRESS LAKES IRRG	MULLIGAN DR	15-Jul-99 NULL	IRRG
CYPRESS LAKES ASSOC IRRG	ULTRA DR	15-Jul-99 NULL	IRRG

ACCT	RATE	MTR
1338810000	248WGENS	1"
1738810000	248WGENS	1"
1918810000	248WGENS	1"
2448810000	248WGENS	1"
3138810000	248WGENS	1"
3538810000	248WGENS	1"
3762500000	248WGENS	1"
4248810000	248WGENS	1"
4628810000	248WGENS	1"
5928810000	248WGENS	1"
6228810000	248WGENS	1"
7808810000	248WGENS	1"
8028810000	248WGENS	1"
8728810000	248WGENS	1"
8838810000	248WGENS	1"
1218810000	248WGENS	1.5"
6428810000	248WGENS	1.5"
8018810000	248WGENS	1.5"
4578810000	248WGENS	2"
5518810000	248WGENS	2"
8378810000	248WGENS	2"
9318810000	248WGENS	2"
0408810000	248WGENS	5/8"
0758810000	248WGENS	5/8"
1708810000	248WGENS	5/8"
1778810000	248WGENS	5/8"
2248600000	248WGENS	5/8"
2648810000	248WGENS	5/8"
2718810000	248WGENS	5/8"
2848810000	248WGENS	5/8"
3458810000	248WGENS	5/8"
4508810000	248WGENS	5/8"
6158810000	248WGENS	5/8"
7948810000	•	5/8"
8068810000		5/8"
8258810000	248WGENS	5/8"
8558810000	248WGENS	5/8"
8858810000	248WGENS	5/8"

ı

Item 5: Wastewater System Data

Monthly	Wastewater	Gallons
Sold		

				Sold
Month/Yr	Customer Class	Meter Size	No of Bills	Gallons Sold
January 2004	Residential	5/8"	1175	4020
February 2004	Residential	5/8"	1177	3845
March 2004	Residential	5/8"	1187	3968
April 2004	Residential	5/8"	1196	4692
May 2004	Residential	5/8"	1183	4277
June 2004	Residential	5/8"	1189	4406
July 2004	Residential	5/8"	1183	3637
August 2004	Residential	5/8"	1190	2888
September 2004	Residential	5/8"	1186	
October 2004	Residential	5/8"	1190	
November 2004	Residential	5/8"	1189	
December 2004	Residential	5/8"	1194	
January 2005	Residential	5/8"	1228	4267
February 2005	Residential	5/8"	1225	4409
March 2005	Residential	5/8"	1233	5043
April 2005	Residential	5/8"	1242	
May 2005	Residential	5/8"	1262	4922
June 2005	Residential	5/8"	1262	
July 2005	Residential	5/8"	1258	
August 2005	Residential	5/8"	1265	2642
September 2005	Residential	5/8"	1259	
October 2005	Residential	5/8"	1265	3533
November 2005	Residential	5/8"	1287	3532
December 2005	Residential	5/8"	1284	
January 2006	Residential	5/8"	1309	
February 2006	Residential	5/8"	1295	4197
March 2006	Residential	5/8"	1305	4416
	Residential	5/8"	1351	5562
April 2006	Residential	5/8"	1364	
May 2006		5/8"		
June 2006	Residential	5/8"	1355 1367	
July 2006	Residential	5/8"		
August 2006	Residential		1363	
September 2006	Residential	5/8"	1368	
October 2006	Residential	5/8"	1373	3225
November 2006	Residential	5/8"	1378	
December 2006	Residential	5/8"	1381	4812
January 2007	Residential	5/8"	1385	
February 2007	Residential	5/8"	1390	
March 2007	Residential	5/8"	1390	4465
April 2007	Residential	5/8"	1397	
May 2007	Residential	5/8"	1405	
June 2007	Residential	5/8"	1396	
July 2007	Residential	5/8"	1397	
August 2007	Residential	5/8"	1398	
September 2007	Residential	5/8"	1401	3256
October 2007	Residential	5/8"	1400	
November 2007	Residential	5/8"	1411	3824
December 2007	Residential	5/8"	1421	4361
January 2008	Residential	5/8"	1412	4581

Item 5: Wastewater System Data

				Monthly Wastewater Gallons Sold
Month/Yr	Customer Class	Meter Size	No of Bills	Gallons Sold
February 2008	Residential	5/8"	1408	4433
March 2008	Residential	5/8"	1406	4428
April 2008	Residential	5/8"	1411	4528
May 2008	Residential	5/8"	1416	
June 2008	Residential	5/8"	1404	4465
July 2008	Residential	5/8"	1409	3909
August 2008	Residential	5/8"	1414	2771
September 2008	Residential	5/8"	1416	2916
October 2008	Residential	5/8"	1425	3637
November 2008	Residential	5/8"	1417	
December 2008	Residential	5/8 <sup>n</sup>	1426	4198
January 2004	Residential	3/4"	0	0
February 2004	Residential	3/4"	1	3
March 2004	Residential	3/4"	0	0
April 2004	Residential	3/4"	0	0
May 2004	Residential	3/4"	0	0
June 2004	Residential	3/4"	0	0
July 2004	Residential	3/4"	0	0
August 2004	Residential	3/4"	0	0
September 2004	Residential	3/4"	0	0
October 2004	Residential	3/4"	0	0
November 2004	Residential	3/4"	0	0
December 2004	Residential	3/4"	0	0
January 2005	Residential	3/4"	0	0
February 2005	Residential	3/4"	0	0
March 2005	Residential	3/4"	0	0
April 2005	Residential	3/4"	0	0
May 2005	Residential	3/4"	0	0
June 2005	Residential	3/4"	0	0
July 2005	Residential	3/4"	0	0
August 2005	Residential	3/4"	0	0
September 2005	Residential	3/4"	0	0
October 2005	Residential	3/4"	0	0
November 2005	Residential	3/4"	0	0
December 2005	Residential	3/4"	0	0
January 2006	Residential	3/4"	0	0
February 2006	Residential	3/4"	0	0
March 2006	Residential	3/4"	0	0
April 2006	Residential	3/4"	0	0
May 2006	Residential	3/4"	0	0
June 2006	Residential	3/4"	0	
July 2006	Residential	3/4"	0	0
August 2006	Residential	3/4"	0	0
September 2006	Residential	3/4"	0	0
October 2006	Residential	3/4"	0	
November 2006	Residential	3/4"	0	
December 2006	Residential	3/4"	0	
January 2007	Residential	3/4"	0	0

Item 5: Wastewater System Data

				Monthly Wastewate Sold	r Gallons
Month/Yr	Customer Class	Meter Size	No of Bills	Gallons Sold	
February 2007	Residential	3/4"	<u> </u>	0	0
March 2007	Residential	3/4"		0	0
April 2007	Residential	3/4"		0	0
May 2007	Residential	3/4"		0	ő
June 2007	Residential	3/4"		0	0
July 2007	Residential	3/4"		0	0
August 2007	Residential	3/4"		0	0
September 2007	Residential	3/4"		0	0
October 2007	Residential	3/4"		0	0
November 2007	Residential	3/4"		0	0
December 2007	Residential	3/4"		0	0
January 2008	Residential	3/4"		0	0
February 2008	Residential	3/4"		0	0
March 2008	Residential	3/4"		0	0
April 2008	Residential	3/4"		0	0
May 2008	Residential	3/4"		0	0
June 2008	Residential	3/4"		0	0
July 2008	Residential	3/4"		0	0
August 2008	Residential	3/4"		0	0
September 2008	Residential	3/4"		0	0
October 2008	Residential	3/4"		0	0
November 2008	Residential	3/4"		0	0
December 2008	Residential	3/4"		0	0
January 2004	General Service	5/8"		2	16
February 2004	General Service	5/8"		2	9
March 2004	General Service	5/8"		2	33
April 2004	General Service	5/8"		2	38
May 2004	General Service	5/8"		2	10
June 2004	General Service	5/8"		2	30
July 2004	General Service	5/8"		2	27
August 2004	General Service	5/8"		2	14
September 2004	General Service	5/8"		2	5
October 2004	General Service	5/8"		2	4
November 2004	General Service	5/8"		2	23
December 2004	General Service	5/8"		2	32
January 2005	General Service	5/8"		2	21
February 2005	General Service	5/8"		2	24
March 2005	General Service	5/8"		2	24
April 2005	General Service	5/8"		2	28
May 2005	General Service	5/8"		2	26
June 2005	General Service	5/8"		2	23
July 2005	General Service	5/8"		2	19
August 2005	General Service	5/8"		2	10
September 2005	General Service	5/8"		2	26
October 2005	General Service	5/8"		2	19
November 2005	General Service	5/8"		2	20
December 2005	General Service	5/8"		2	24
January 2006	General Service	5/8"		2	20

Item 5: Wastewater System Data

				Monthly Wastewate Sold	er Gallons
Month/Yr	Customer Class	Meter Size	No of Bills	Gallons Sold	
February 2006	General Service	5/8"		2	21
March 2006	General Service	5/8"		2	20
April 2006	General Service	5/8"		2	22
May 2006	General Service	5/8"		2	19
June 2006	General Service	5/8"		2	16
July 2006	General Service	5/8"		2	13
August 2006	General Service	5/8"		2	6
September 2006	General Service	5/8"		2	11
October 2006	General Service	5/8"		2	8
November 2006	General Service	5/8"		2	19
December 2006	General Service	5/8"		3	51
January 2007	General Service	5/8"		3	41
February 2007	General Service	5/8"		3	45
March 2007	General Service	5/8"		3	29
April 2007	General Service	5/8"		3	64
May 2007	General Service	5/8"		3	54
June 2007	General Service	5/8"		3	48
July 2007	General Service	5/8"		3	28
August 2007	General Service	5/8"		3	30
September 2007	General Service	5/8"		3	23
October 2007	General Service	5/8"		3	10
November 2007	General Service	5/8"		3	37
December 2007	General Service	5/8"		3	26
January 2008	General Service	5/8"		3	24
February 2008	General Service	5/8"		3	20
March 2008	General Service	5/8"		3	24
April 2008	General Service	5/8"		3	32
May 2008	General Service	5/8"		3	21
June 2008	General Service	5/8"		3	17
July 2008	General Service	5/8"		3	15
August 2008	General Service	5/8"		3	15
September 2008	General Service	5/8"		3	8
October 2008	General Service	5/8"		3	13
November 2008	General Service	5/8"		3	12
December 2008	General Service	5/8"		3	18
December 2006	General Service	510		3	10
January 2004	General Service	1"		1	65
February 2004	General Service	Ι"		1	57
March 2004	General Service	1"		1	60
April 2004	General Service	1"		1	65
May 2004	General Service	1"		1	46
June 2004	General Service	1"		1	61
July 2004	General Service	1"		1	92
August 2004	General Service	1"		1	68
September 2004	General Service	1"		1	54
October 2004	General Service	1"		1	71
November 2004	General Service	1"		1	65
December 2004	General Service	i"		1	61
January 2005	General Service	ī"		1	38
<b>3</b>					

Item 5: Wastewater System Data

				Monthly Wastewater Gallons Sold
Month/Yr	Customer Class	Meter Size	No of Bills	Gallons Sold
February 2005	General Service	1"		1 52
March 2005	General Service	1"		1 35
April 2005	General Service	1"		1 45
May 2005	General Service	]"		1 41
June 2005	General Service	1"		1 57
July 2005	General Service	1"		1 37
August 2005	General Service	1"		1 39
September 2005	General Service	1"		1 58
October 2005	General Service	1"		1 51
November 2005	General Service	1"		1 46
December 2005	General Service	1"		1 34
January 2006	General Service	1"		1 35
February 2006	General Service	1"		1 32
March 2006	General Service	1"		1 19
April 2006	General Service	1"		1 38
May 2006	General Service	1"		1 39
June 2006	General Service	1"		1 38
July 2006	General Service	1"		1 41
August 2006	General Service	1"		1 47
September 2006	General Service	1"		1 55
October 2006	General Service	1"		1 52
November 2006	General Service	1"		1 47
December 2006	General Service	1"		1 38
January 2007	General Service	1"		1 45
February 2007	General Service	1"		1 43
March 2007	General Service	1"		1 37
April 2007	General Service	1"		1 44
May 2007	General Service	1"		1 44
June 2007	General Service	1"		1 41
July 2007	General Service	1"		1 46
August 2007	General Service	1"		1 41
September 2007	General Service	1"		1 42
October 2007	General Service	]"		1 43
November 2007	General Service	1"		1 40
December 2007	General Service	1"		1 33
January 2008	General Service	1"		1 34
February 2008	General Service	1"		1 30
March 2008	General Service	1"		1 36
April 2008	General Service	1"		1 48
May 2008	General Service	1"		1 63
June 2008	General Service	1"		0 0
July 2008	General Service	1"		1 164
August 2008	General Service	1"		1 54
September 2008	General Service	<b>Ţ"</b>		1 44
October 2008	General Service	1"		1 45
November 2008	General Service	1"		1 37
December 2008	General Service	1"		1 37
January 2004	General Service	1.5"		2 83

Item 5: Wastewater System Data

Month/Yr	Customer Class	Meter Size	No of Bills	Monthly Wastewater Gallons Sold	
				Gallons Sold	$\neg$
February 2004	General Service	1.5"	<u> </u>	2	75
March 2004	General Service	1.5"		2	76
April 2004	General Service	1.5"		2	119
May 2004	General Service	1.5"		2	99
June 2004	General Service	1.5"		2	114
July 2004	General Service	1.5"		2	82
August 2004	General Service	1.5"		2	76
September 2004	General Service	1.5"		2	69
October 2004	General Service	1.5"		2	128
November 2004	General Service	1.5"		2	115
December 2004	General Service	1.5"		2	147
January 2005	General Service	1.5"		2	149
February 2005	General Service	1.5"		2	88
March 2005	General Service	1.5"		2	25
	General Service	1.5"		2	184
April 2005	=	1.5"			83
May 2005	General Service			2	66
June 2005	General Service	1.5"		2	
July 2005	General Service	1.5"		2	70
August 2005	General Service	1.5"		2	62
September 2005	General Service	1.5"		2	59 50
October 2005	General Service	1.5"		2	58
November 2005	General Service	1.5"		2	59
December 2005	General Service	1.5"		2	68
January 2006	General Service	1.5"		2	145
February 2006	General Service	1.5"		2	97
March 2006	General Service	1.5"		2	106
April 2006	General Service	1.5"		2	100
May 2006	General Service	1.5"		1	90
June 2006	General Service	1.5"		1	64
July 2006	General Service	1.5"		1	55
August 2006	General Service	1.5"		1	49
September 2006	General Service	1.5"		1	41
October 2006	General Service	1.5"		1	32
November 2006	General Service	1.5"		1	61
December 2006	General Service	1.5"		1	44
January 2007	General Service	1.5"		1	55
February 2007	General Service	1.5"		1	59
March 2007	General Service	1.5"		1	66
April 2007	General Service	1.5"		1	82
May 2007	General Service	1.5"		Ī	66
June 2007	General Service	1.5"		1	58
July 2007	General Service	1.5"		1	41
August 2007	General Service	1.5"		1	47
September 2007	General Service	1.5"		1	43
October 2007	General Service	1.5"		1	37
November 2007	General Service	1.5"		1	55
December 2007	General Service	1.5"		1	44
January 2008	General Service	1.5"		1	53
February 2008	General Service	1.5"		1	60

Item 5: Wastewater System Data

				Monthly Wastewater Gallons Sold	
Month/Yr	Customer Class	Meter Size	No of Bills	Gallons Sold	
March 2008	General Service	1.5"		1 71	
April 2008	General Service	1.5"		1 64	
May 2008	General Service	1.5"		1 67	
June 2008	General Service	1.5"		1 63	
July 2008	General Service	1.5"		1 52	
August 2008	General Service	1.5"		1 47	
September 2008	General Service	1.5"		1 53	
October 2008	General Service	1.5"		1 49	
November 2008	General Service	1.5"		1 46	
December 2008	General Service	1.5"		1 51	